Zoning and Development By-law

No. 3575

This By-law is printed under and by authority of the Council of the City of Vancouver

(Consolidated for convenience and effective March 12, 2024)



Contents

Administrative Sections

Administrative Sections

Section 1: Administration

Section 8: Building Lines

Section 9: Zoning Districts

Section 3: Authorities Section 10: General Regulations

Section 4: Development Permits Section 11: Use-Specific Regulations

Section 5: By-law Relaxations and Powers of Section 12: Enforcement

Discretion Section 13: Penalties

Section 6: Amendments to the By-law Section 14: Repeal of Previous By-laws

Section 7: General Prohibitions Section 15: Effective Date of By-law

District Schedules

Limited Agriculture

RA-1 District Schedule

Residential

FM-1 District Schedule RM-11 and RM-11N Districts Schedule

RM-1 and RM-1N Districts Schedule RM-12N District Schedule

RM-2 District Schedule

RM-3 District Schedule

RM-3A District Schedule

RM-3A District Schedule

RM-3A District Schedule

RM-4 and RM-4N Districts Schedule RT-4, RT-4A, RT-4N and RT-4AN Districts Schedule

RT-6 District Schedule

RM-5, RM-5A, RM-5B, RM-5C and RM-5D Districts

RT-5 and RT-5N Districts Schedule

Schedule

RM-6 District Schedule

RM-7, RM-7N and RM-7AN Districts Schedule

RT-7 District Schedule

RM-7, RM-7N and RM-7AN Districts Schedule RT-8 District Schedule RM-8, RM-8N, RM-8A and RM-8AN Districts Schedule RT-9 District Schedule

RM-9A and RM-9AN Districts Schedule RT-10 and RT-10N Districts Schedule

RM-9, RM-9N and RM-9BN Districts Schedule

RT-11 and RT-11N Districts Schedule

RM-10 and RM-10N Districts Schedule

Residential Inclusive

R1-1 District Schedule

City of Vancouver

Zoning and Development By-law

Page ii

Rental

RR-1 District Schedule

RR-2A, RR-2B and RR-2C Districts Schedule

RR-3A and RR-3B Districts Schedule

Commercial

C-1 District Schedule C-3A District Schedule

C-2 District Schedule C-5, C-5A and C-6 Districts Schedule

C-2B District Schedule C-7 and C-8 Districts Schedule

C-2C District Schedule FC-1 District Schedule
C-2C1 District Schedule FC-2 District Schedule

Industrial

I-1 District Schedule
I-1A District Schedule
I-1B District Schedule
I-1C District Schedule
I-1C District Schedule
I-2 District Schedule
I-3 District Schedule
I-3 District Schedule
I-4 District Schedule
I-5 District Schedule
I-6 District Schedule
I-7 District Schedule
I-8 District Schedule
I-9 District Schedule
I-10 District Schedule

I-4 District Schedule MC-1 and MC-2 Districts Schedule

IC-1 District Schedule

Historic Area

HA-1 and HA-1A Districts Schedule HA-3 District Schedule

HA-2 District Schedule

Comprehensive Development (CD districts)

CD-1 (Comprehensive Development) District Schedule Downtown Eastside/Oppenheimer District

BC Place/ Expo District False Creek Comprehensive Development District

Central Waterfront District First Shaughnessy District Schedule

Downtown District

General Regulations

General schedules

Schedule C: Streets Requiring Landscaped Setbacks Schedule G: Heritage Amenity Share Cost Schedule

Schedule D: Zoning District Plan Schedule H: Stipulated Rents at initial occupancy for

Schedule E: Building Lines secured market rental housing

Schedule F: Affordable Housing and Amenity Share

Cost Schedule

City of Vancouver

Zoning and Development By-law

Page iii

A by-law to regulate the use of land, and the density, floor area, form, placement and design of buildings in the City of Vancouver, to divide the city into districts of such number, shape and area as necessary to carry out these regulations, to provide for the granting or refusal of development permits including where necessary the imposition of conditions relative to the granting of such permits.

The Mayor and Council of the City of Vancouver, in open meeting hereby enact as follows:

Section 1

Administration

1.1 Short Title

1.1.1 The name of this by-law, for citation, is the "Zoning and Development By-law".

1.2 Interpretation

- 1.2.1 The following form part of this by-law:
 - (a) schedules attached to this by-law; and
 - (b) maps included in this by-law.
- 1.2.2 In addition to any items specifically mentioned in the by-law, the following are included in this by-law for convenient reference only and do not form part of this by-law:
 - (a) drawings or other visual representations that are labelled "diagram"; and
 - (b) any text in square brackets.

1.3 Severability

1.3.1 A decision by a court that any part of this by-law is illegal, void, or unenforceable severs that part from this by-law and is not to affect the balance of this by-law.

Section 2

Definitions

In this by-law, unless the context otherwise requires, the term in the left column of the table below has the meaning provided in the adjacent right column of the table below.

[Note: Individual land uses that fall within 1 of the 12 defined general land use categories, which are in bold below, are indicated with the corresponding letter and colour as follows:

| A Agricultural Uses | P Parking Uses |
|----------------------------------|-----------------------------------|
| C Cultural and Recreational Uses | R Retail Uses |
| D Dwelling Uses | S Service Uses |
| Institutional Uses | T Transportation and Storage Uses |
| M Manufacturing Uses | U Utility and Communication Uses |
| O Office Uses | W Wholesale Uses |

The letter and colour markers are for information purposes only and do not form part of this by-law. Any individual land use that is included in a general land use category and not separately defined will have the ordinary dictionary definition.]

[Note: The content in the right margin is for information purposes only and does not form part of this by-law.]

| Term | Definition |
|--------------------|--|
| Α | |
| Accessory Building | A building: (a) the use or intended use of which is ancillary to that of the principal building situated on the same site, but does not include an additional dwelling unit to a |

| Term | Definition | |
|-----------------------------|---|---|
| | dwelling unit already existing; or | |
| | (b) that is ancillary to the principal use being made of the site on which such accessory use is located. | |
| Accessory Use | A use that is: | |
| | (a) ancillary to the principal building, or use of the principal building, situated on the same site; or | |
| | (b) ancillary to the principal use being made of the site upon which such accessory use is located. | |
| Adult Magazine | Any pamphlet or magazine that: | |
| | (a) contains a visual image or representation of the pubic, perineal or perianal areas, the buttocks, or the female breast; or | |
| | (b) depicts sexual conduct or sadomasochistic behaviour. | |
| Adult Retail Store | The use of premises to display or retail either or both of the following: | R |
| | (a) a sex object; | |
| | (b) adult magazines using more than 3.0 linear metres of shelving, being a maximum of 0.6 m in depth. | |
| Affordable Housing Share | A financial contribution in an amount per share as specified in Schedule F: Affordable Housing and Amenity Share Schedule of this by-law, that is paid in exchange for a specified increase in the permitted floor area of a development and that is to be used for the provision of social housing. | |
| Agricultural Uses | Any or all of the following land uses: | A |
| | Greenhouse; | |
| | Nursery, Field Crop or Fruit Farm; | |
| | Stable; | |
| | Urban Farm - Class A; | |
| | Urban Farm - Class B. | |

| Term | Definition | |
|----------------------------|---|---|
| Aircraft Landing Place | The use of premises or an open area of water for the taking off or landing of aircraft where any license or permit issued pursuant to the provisions of the Aeronautics Act is conditional upon obtaining the approval of the City, or where the consent of the City is required prior to the issuance of the license or permit. | Т |
| Amenity Share | A financial contribution in an amount per share as specified in Schedule F: Affordable Housing and Amenity Share Schedule of this by-law, that is paid in exchange for a specified increase in the permitted floor area of a development, and that is to be used towards the conservation or provision of an amenity as specified in the applicable district schedule regulations. | |
| Animal Clinic | The use of premises for the care of birds, fish, or animals except horses, including veterinary treatment, grooming, training, breeding or boarding. | S |
| Animal Products Processing | The use of premises for the processing of hides, skins, tankage, feathers, bristles, human hair or other crude, inedible animal products, or for the tanning, curing, or dressing of furs, hides or skins. | M |
| Apartment | A building containing 4 or more principal dwelling units, all of which share at least 1 common entrance from the exterior of the building and, for the purposes of this by-law, a building that contains both Apartment and Townhouse will be considered an Apartment unless otherwise specified in a district schedule. | D |
| Arcade | The use of premises for 4 or more machines on which games are played for amusement or entertainment and for which a coin or token must be inserted or a fee is charged for use. | С |
| Artist Studio | Where used without a qualifier, both an Artist Studio - Class A and an Artist Studio - Class B. | С |
| Artist Studio - Class A | The use of premises for the production of dance, live music, creative writing, painting, drawings, pottery, sculpture, video, or moving or still photography, none of which involves amplified sound or 1 or more of the | С |

| Term | Definition | |
|--------------------------------|---|---|
| | materials or processes specified under Artist Studio - Class B. | |
| Artist Studio - Class B | The use of premises for the production of: | С |
| | (a) performing arts including drama, dance and live music involving electronically amplified sound; | |
| | (b) moving or still photography (excluding video) involving on-site film processing; or | |
| | (c) paintings, drawings, pottery, or sculpture involving the use of fibreglass, epoxy and other toxic or hazardous materials or 1 or more of the following processes: welding, woodworking, spray painting, silk screening or fired ceramics. | |
| Arts and Culture Event | An event of an artistic or cultural nature, including but not limited to visual, performing, media, literary, craft or interdisciplinary arts, which occurs not more than 6 days per month. | С |
| Auction Hall | The use of premises for the sale of goods where the purchasers are invited to make competitive bids for the goods offered for sale. | S |
| Awning | A semi-rigid or retractable framed structure that: | |
| | (a) projects from a building face; | |
| | (b) generally provides weather and shade protection; | |
| | (c) is covered in a flexible material; and | |
| | (d) is entirely supported by the building. | |
| В | | |
| Balcony | A platform providing useable outdoor space that: | |
| | (a) projects from a building or is recessed into a building; | |
| | (b) is only accessed from within the building; | |
| | (c) may be covered by a roof or floor above; and | |
| | (d) is not enclosed, except for a required guard, or where it is recessed between adjacent walls. | |
| Barber Shop or Beauty Salon | The use of premises for the styling, cutting or chemical treatment of hair. | S |

Also see definition for Enclosed Balcony

| Term | Definition | |
|------------------------------------|--|---|
| Base Surface | The hypothetical surface determined by joining the official established building grades at all corners of the site, except that if official established building grades cannot be obtained through application to the City Engineer, or if the Director of Planning determines that the official established building grades are incompatible with grades on adjoining sites, existing grades may be used to determine the base surface. | |
| Basement | A space between 2 floors, with the lower floor located less than 1.2 m below finished grade and the floor surface of the storey above located not more than 2.0 m above finished grade. | |
| Beauty and Wellness Centre | The use of premises to improve beauty and wellness through styling, cutting, or chemical treatment of hair and through skin and body treatments, including pedicures, manicures, facials, microdermabrasion, electrolysis, waxing, laser, hydrotherapy, anti-aging, skin rejuvenation therapy, aromatherapy, stone therapy massage and relaxation massage, but does not include Fitness Centre. | S |
| Bed and Breakfast Accommodation | The use of 1 or 2 bedrooms in a dwelling unit as temporary accommodation where the room rate includes breakfast provided on the premises, but does not include Short Term Rental Accommodation. | S |
| Bingo Hall | The use of premises for the purpose of playing bingo and where the operation is conducted and managed by, and the proceeds are distributed to, 1 or more charitable organizations, but does not include bingo where the player is not playing the same game and responding to the same caller as and with other players in the hall or the use of player-oriented video lottery terminals or slot machines. | С |
| Board of Variance | The Board of Variance appointed pursuant to the provisions of section 572 of the Vancouver Charter (British Columbia). | |
| Body-Rub Parlour | The use of premises for the practice of manipulating, touching or stimulating by any means of a person's body or part thereof but does not include: (a) medical, therapeutic or cosmetic massage treatment given by a person duly licensed or registered under | S |

Diagram: Base Surface

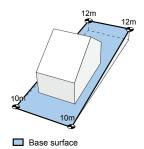
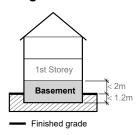


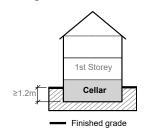
Diagram: Basement



| Term | Definition | |
|-----------------------------------|---|---|
| | any statute of the Province of British Columbia governing such activities other than the Vancouver Charter (British Columbia); or (b) Health Enhancement Centre. | |
| Booming Ground | The use of premises or an open area of water for the collection, sorting, booming, rafting or storage of logs. | Т |
| Brewing or Distilling | The use of premises for the brewing or distilling of alcoholic beverages or beverage products with alcoholic content exceeding 1% by volume, where the use may involve the milling of grain, rice or malt. | M |
| Building Envelope Professional | A member of the Architectural Institute of British Columbia or the Association of Professional Engineers and Geoscientists of British Columbia. | |
| Building Height | The vertical distance between the highest point or points of a building and the point on the base surface, as determined by interpolation, that is directly beneath the highest point or points of a building, unless otherwise specified in a district schedule. | |
| Building Width | The distance from a side exterior wall of a principal or accessory building, measured in a straight line to a point directly opposite on the exterior wall of the principal or accessory building facing the opposite side yard. | |
| Bulk Data Storage | The use of a wholly enclosed building for the storage of information on operating data servers. | Т |
| Bulk Fuel Depot | The use of premises to wholesale gasoline, fuel oil, heating oil, petroleum, propane, kerosene, coal, coke, fuel wood, natural gas or similar fuels. | W |
| С | | |
| Cabaret | The use of premises for dancing by customers and where entertainment may be provided. | S |
| Cannabis Store | The use of premises for the sale of cannabis, including any products containing cannabis, for consumption off premises, and includes a compassion club as defined in the License By-law. | R |

| Term | Definition | |
|---------------------------|---|---|
| Canopy | A rigid, roof-like structure that: (a) projects from a building face; (b) generally provides weather and shade protection; and (c) is entirely supported by the building. | |
| Cardlock Fuel Station | The use of premises for the sale of motor fuels for vehicles registered as commercial vehicles or the sale of electricity for electric motor vehicles, where motor fuel is dispensed by the customer who has been supplied with a card, key or other device for the operation of the fuel dispensing equipment and may include the retail sale of electricity dispensed by the customer for the purpose of charging motor vehicles. | W |
| Casino - Class 1 | The use of premises for the purpose of playing or operating games of chance or mixed chance and skill on which money may be wagered and for which authority has been given under the authority of the Gaming Control Act (British Columbia), but does not include player-operated video lottery terminals, slot machines, bingo halls, pari-mutuel betting, non-player- operated video lottery terminals, or Casino - Class 2. | С |
| Casino - Class 2 | The use of premises for the purpose of playing or operating games of chance or mixed chance and skill on which money may be wagered and for which authority has been given under the authority of the Gaming Control Act (British Columbia), and may include player-operated video lottery terminals or slot machines, but does not include bingo halls, pari-mutuel betting and non-player-operated video lottery terminals. | С |
| Catering Establishment | The use of premises for the preparation of food for consumption off premises but does not include a Retail Store or Restaurant selling food directly to the public. | S |
| Cellar | A space between 2 floors, with the lower floor located 1.2 m or more below finished grade. | |
| Character House | An existing building that, in the opinion of the Director of Planning, has sufficient heritage character to justify its conservation. | |

Diagram: Cellar



| Term | Definition | |
|---|--|---|
| Chemicals or Chemical Products Manufacturing - Class A | The use of premises for the manufacturing of chemicals, plastics, paints, fertilizers, synthetic rubber, synthetic resins or related chemical products, but does not include Linoleum or Coated Fabrics Manufacturing or Plastic Products Manufacturing. | M |
| Chemicals or Chemical Products Manufacturing - Class B | The use of premises for the manufacturing of cosmetics, toilet preparations, pharmaceuticals, medicines, disinfectants, deodorants, soaps, cleaning compounds, polishes, inks, adhesives, household tints or dyes, or similar products, but does not include Chemicals or Chemical Products Manufacturing - Class A. | M |
| Child Day Care Facility | The use of premises to provide care, supervision, social or educational training to children as defined by the Community Care and Assisted Living Act (British Columbia) and the Child Care Licensing Regulation made pursuant to that Act, including but not limited to group day care, preschool, special needs day care, out of school care, emergency care, child minding or overnight care, but does not include the provision of licensed care in premises where up to 8 children are cared for. | • |
| Church | The use of premises for religious worship, including a mosque, synagogue, temple, chapel or religious meeting room. | 1 |
| City Building Inspector | The City official appointed as such by Council or the Chief Building Official appointed as such by Council and includes the authorized representatives of the City Building Inspector. | |
| Clothing Manufacturing | The use of premises for the manufacturing of clothing or garments, including leather clothing, but does not include Plastic Products Manufacturing, Rubber Products Manufacturing, or Shoes or Boots Manufacturing. | M |
| Club | The use of premises by a non-profit society, association or corporation organized solely for the promotion of some common object and that is operated for club members and their guests only, but does not include Church, Hospital, Social Service Centre, Community Care Facility and | С |

| Term | Definition | |
|--------------------------------------|---|---|
| | Group Residence, or premises used for residential or administrative purposes | |
| Community Care Facility | Where used without a qualifier, both a Community Care Facility - Class A and a Community Care Facility - Class B. | 1 |
| Community Care Facility - Class A | The use of premises operated as a community care facility by a licensee under the Community Care and Assisted Living Act (British Columbia) to provide residential care to 6 or fewer persons not related by blood or marriage to the licensee or, if the licensee is a corporation, to any director, officer or member of the corporation. | 1 |
| Community Care Facility - Class B | The use of premises operated as a community care facility by a licensee under the Community Care and Assisted Living Act (British Columbia) to provide residential care to 7 or more persons not related by blood or marriage to the licensee or, if the licensee is a corporation, to any director, officer or member of the corporation. | 1 |
| Comprehensive Development | A development containing any number of buildings or uses or a combination of sites planned or developed in an integrated fashion and requiring special regulations with the approval of Council. | |
| Corner Site | A site located at the intersection or junction of 2 or more streets. | |
| Courtyard Configuration | 2 or more multiple dwelling buildings on a site where there is at least 1 rear building. | |
| Creative Products Manufacturing | The use of premises for the development, prototyping, testing and ancillary marketing of products to be produced in a physical form, although the product does not have to be produced on the premises, which can involve a customized design process, and includes clothing design, furniture design, industrial product design and similar uses, but does not include General Office. | M |

| Term | Definition | |
|-------------------|--|---|
| Cultural and | Any or all of the following land uses: | С |
| Recreational Uses | Arcade; | |
| | Artist Studio; | |
| | Artist Studio - Class A; | |
| | Artist Studio - Class B; | |
| | Arts and Culture Event; | |
| | Billiard Hall; | |
| | Bingo Hall; | |
| | Bowling Alley; | |
| | Casino - Class 1; | |
| | Casino - Class 2; | |
| | Club; | |
| | Community Centre or Neighbourhood House; | |
| | Fitness Centre; | |
| | Fitness Centre - Class 1; | |
| | Fitness Centre - Class 2; | |
| | Golf Course or Driving Range; | |
| | Hall; | |
| | Library; | |
| | Marina; | |
| | Museum or Archives; | |
| | Park or Playground; | |
| | Plaza; | |
| | Riding Ring; | |
| | Rink [Curling, Ice, Roller]; | |
| | Stadium or Arena; | |
| | Swimming Pool; | |
| | Theatre; | |
| | Zoo or Botanical Garden. | |
| D | | |

| Term | Definition |
|---|--|
| Deck | A platform providing useable outdoor space that: (a) projects from a building and is generally supported on posts; (b) is accessed from within the building, and may also be accessed from grade; (c) generally has a surface height, at any point, greater than 600 mm above grade; and (d) is not enclosed, except for a required guard. |
| Decorative Roof | An architecturally designed roof element that enhances the overall appearance of the building and screens and integrates mechanical equipment without adding to the floor area otherwise permitted. |
| Detoxification Centre | The use of premises for drug or alcohol detoxification or rehabilitation. |
| Development Permit Board | The Development Permit Board of the City established under the provisions of the Development Permit Board and Advisory Panel By-law. |
| Digital Entertainment and Information Communication Technology | The use, design or development of technology to process digital information, or deliver a broad range of digital products and services, or both, including business applications, data security, data storage, management and processing, entertainment and gaming, interactive educational, communications, e-commerce, social media, software and mobile applications, and may include the use of information technology and telecommunications infrastructure, for hosting, storing and processing digital media, information and applications. |
| Director of Planning | The City official appointed as such by Council and includes the authorized representatives of the Director of Planning. |
| Director of Licenses and Inspections | The City official appointed as such by Council and includes the authorized representatives of the Director of Licenses and Inspections. |
| Double Fronting Site | A site abutting 2 parallel or approximately parallel streets. |

| Term | Definition | |
|--------------------------------|---|---|
| Drive-Through Service | The use of premises where customers order and receive services, food or other goods in their motor vehicles via 1 or more designated drive-through lanes, but does not include uses which involve the fuelling, service, repair or washing of vehicles. | S |
| Duplex | A building containing only 2 principal dwelling units, but does not include a Multiple Conversion Dwelling. | D |
| Duplex with Secondary Suite | A building containing 2 principal dwelling units, 1 of which must contain and 1 of which may contain a Secondary Suite, but does not include a Multiple Conversion Dwelling. | D |
| Dwelling Unit | A self-contained housekeeping unit. | D |

[formerly Two-Family Dwelling]

[formerly Two-Family Dwelling with Secondary Suite]

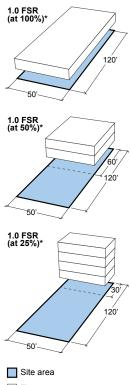
| Term | Definition | |
|---------------|--|---|
| Dwelling Uses | Any or all of the following land uses: | D |
| | Apartment; | |
| | Duplex; | |
| | Duplex with Secondary Suite ; | |
| | Dwelling Unit; | |
| | Freehold Rowhouse; | |
| | Infill; | |
| | Infill Duplex; | |
| | Infill Multiple Dwelling; | |
| | Infill Single Detached House; | |
| | Laneway House; | |
| | Lock-Off Unit; | |
| | Micro Dwelling; | |
| | Mixed-Use Residential Building; | |
| | Multiple Conversion Dwelling; | |
| | Multiple Dwelling; | |
| | Principal Dwelling Unit; | |
| | Principal Dwelling Unit with Lock-Off Unit; | |
| | Residential Unit associated with and forming an integral part of an Artist Studio; | |
| | Rooming House; | |
| | Secondary Suite; | |
| | Seniors Supportive or Assisted Housing; | |
| | Single Detached House; | |
| | Single Detached House with Secondary Suite; | |
| | Temporary Modular Housing; | |
| | Townhouse; | |
| | Triplex. | |
| Е | | |

| Term | Definition | |
|---|--|---|
| Electrical Products or Appliances Manufacturing | The use of premises for the manufacturing or remanufacturing of small electrical appliances, both electrical and non-electrical major household appliances, lighting fixtures, table or floor lamps, radios, televisions, small component electrical or electronic equipment, electric wire or cable, or transmission cable, but does not include Batteries Manufacturing and Motor Vehicle Parts Manufacturing. | M |
| Enclosed Balcony | A platform enclosed on all sides to provide protection from weather or noise that: (a) projects from a building or is recessed into a building; (b) is only accessed from within the building; and (c) is not conditioned by heat or air conditioning. | |
| Entry, Porch and Verandah | A platform located at an entrance to a building that: (a) projects from the building or is recessed into the building; (b) is covered by a roof or floor above to provide weather protection; (c) may be supported on posts; (d) is at grade or has stairs from grade; and (e) is open, other than with a required guard, on at least 1 side, except for covered porches above the first storey. | |
| Existing Grade | The elevation of the surface of the existing undisturbed ground at any point on a site. | |
| Exterior Side Yard | That portion of a corner site extending from the front yard to the rear yard and lying between the side property line adjacent to the flanking street and the closest side of the principal building. | |
| F | | |

| Term | Definition | |
|--------------------------|---|---|
| Family | Either: (a) 1 or more individuals all related to one another by blood, marriage or adoption; or (b) a maximum of 3 unrelated individuals living together as a household, and for the purposes of this definition, 2 people living together in a common-law relationship are deemed to be in a marriage relationship and each of the blood relatives of the parties to a common-law relationship are considered to be related to the partners and to the other blood relatives thereof. | |
| Farmers' Market | An open air or fully or partly covered market, for the sale directly by producers or by their representatives who are involved in production, of: local fresh, dried or frozen fruit and vegetables; local dried or frozen meat and seafood; local eggs; local dairy products; local plants; local prepared foods; local ready-to-eat foods; local artisan crafts; or local wine, cider, beer or spirits. | R |
| Financial Institution | The use of premises by banks, credit unions and trust companies. | 0 |
| Finished Grade | The elevation of the surface of the ground at any point on the site of a completed development between the site boundaries and the buildings, and for the purpose of determining a basement or cellar, finished grade means the average elevation of the surface of the ground adjoining a building at all exterior walls of a completed development, as determined by the City Building Inspector. | |
| Fitness Centre | Where used without a qualifier, both a Fitness Centre - Class 1 and a Fitness Centre - Class 2. | С |
| Fitness Centre - Class 1 | The use of premises, which do not exceed 200 m² of gross floor area, for the development, on a 1-to-1 basis or in a group session, of physical fitness including health centres, gymnasia, racket and ball courts, reducing salons, yoga, pilates, weight loss, dance, self-defence, and sports. | С |

| Term | Definition | |
|--|---|---|
| Fitness Centre - Class 2 | The use of premises, which exceed 200 m² of gross floor area, for the development, on a 1-to-1 basis or in a group session, of physical fitness including health centres, gymnasia, racket and ball courts, reducing salons, yoga, pilates, weight loss, dance, self-defence, and sports. | С |
| Floor Space Ratio | The figure obtained when the area of the floors of the buildings on a site is divided by the area of the site. | |
| Food or Beverage Products Manufacturing - Class A | The use of premises for the manufacturing of animal feed or the manufacturing of food or beverage products, but does not include Bakery Products Manufacturing, Brewing Or Distilling, or Dairy Products Manufacturing. | M |
| Food or Beverage Products Manufacturing - Class B | The use of premises for the manufacturing of animal feed or the manufacturing of food or beverage products, where the use does not involve the milling of grain, rice or malt, the refining of sugar, the canning of meat, fish or poultry, the pickling of fruits or vegetables, the refining of vegetable oil, the processing of fats, bones, hides, skins, offal or animal products of a like nature, the use of fish, or the use of live animals or live poultry, but does not include Bakery Products Manufacturing, Brewing Or Distilling, or Dairy Products Manufacturing. | M |
| Freehold Rowhouse | A principal dwelling unit, in a row of at least 3 side-by- side principal dwelling units, that shares a party wall with at least 1 of the adjoining principal dwelling units, and is located on its own lot which abuts a street and a lane. | D |
| Front Yard | That part of the site lying between the ultimate front property line and the front of the principal building, extending across the full width of the site. | |
| Furniture or Appliance Store | The use of premises with a floor area greater than 500 m ² to retail household furniture, major household appliances, or household furnishings such as carpets and draperies. | R |
| Furniture or Fixtures Manufacturing | The use of premises for the manufacturing of furniture, mattresses or related non-electrical fixtures such as mirrors, curtain rods, cabinets, counters or lampshades, but not stone, concrete or marble furniture. | M |
| G | | |

Diagram: Floor Space Ratio



Floor area

* Site area coverage %

| Term | Definition | |
|------------------------------------|---|---|
| Gasoline Station - Full Serve | The use of premises for the retail sale of motor fuels and lubricants that are dispensed by an attendant for the customer and where staff are available to provide other services such as checking tire pressure and fluid levels, cleaning windows and doing minor repairs and may include the retail sale of electricity dispensed by the customer or the attendant for the purpose of charging motor vehicles. | R |
| Gasoline Station - Split Island | The use of premises for the retail sale of motor fuels and lubricants that are dispensed by the customer, and which includes at least 1 pump island at which all types of gasoline and diesel fuels sold by the station are dispensed by an attendant for the customer at all times the station is open for business, and where staff are available to provide other services such as checking tire pressure and fluid levels, cleaning windows and doing minor repairs and may include the retail sale of electricity dispensed by the customer or the attendant for the purpose of charging motor vehicles. | R |
| General Office | The use of premises for any office use, including Digital Entertainment and Information Communication Technology, but does not include Financial Institution, Health Care Office, Health Enhancement Centre or Temporary Sales Office. | 0 |
| Grade | The elevation of the surface of the ground at any point on a site. | |
| Grocery or Drug Store | The use of premises to retail food or drugs, including food and drugs manufactured on the premises as an integral part of the retail operation, but does not include Neighbourhood Grocery Store or specialty shops such as bakeries, butchers, delicatessens, candy shops, and ice cream parlours that limit sales to a particular type of food. | R |
| Grocery Store with Liquor Store | A Grocery Store that has an area of at least 929 m², with a Liquor Store located within it. | R |
| Groundwater | Water occurring below the surface of the ground within voids in a rock or soil matrix. | |

Also see definitions for Existing Grade, Finished Grade and Official Established Building Grade.

| Term | Definition | |
|----------------------------------|---|---|
| Groundwater Management Plan | A written plan that sets out a comprehensive approach to the planning, design, implementation and operation of on-site groundwater management techniques to meet the requirements imposed on the development. | |
| Groundwater Management System | A system or technique for preventing the discharge of groundwater from a site into the City collection system. | |
| Group Residence | The use of premises operated as a facility to provide accommodation to 6 or more persons not related by blood or marriage to the operator of the facility or, if the operator is a corporation, to any director, officer or member of the corporation, where: | • |
| | (a) legislation other than the Community Care and Assisted Living Act (British Columbia) requires such persons to reside in the facility, but does not include a facility in a hospital; | |
| | (b) the facility provides a rehabilitation program in which all such persons, as a condition of residence, must participate; or | |
| | (c) the facility provides accommodation for fewer than 30 days, and may provide personal services, but does not include a Hotel, Rooming House or boarding house. | |
| Н | | |
| Health Care Office | The use of premises by professions in which persons exercise skill or judgement or provide service related to the preservation or improvement of the physical, mental, or emotional health of individuals, or the treatment or care of individuals who are injured, sick, disabled or infirm, including chiropractors, dentists, optometrists, physicians, surgeons, dental hygienists, dental technicians, denturists, dietitians, licensed practical nurses, massage therapists, midwives, naturopathic physicians, nurses (registered), nurse practitioners, occupational therapists, opticians, physical therapists, psychologists, registered psychiatric nurses, traditional Chinese medicine practitioners, acupuncturists, and other health care and social service practitioners including counsellors and herbalists, | 0 |

| Term | Definition | |
|------------------------------|--|---|
| | but does not include Beauty and Wellness Centre, Detoxification Centre, Health Enhancement Centre, Hospital, Laboratory, Social Service Centre, Community Care Facility, or Group Residence. | |
| Health Enhancement Centre | The use of premises to enhance health through therapeutic touch techniques including shiatsu, reflexology, bio kinesiology, hellework, polarity, reiki, rolfing, and trager, but does not include Fitness Centre and Beauty and Wellness Centre. | 0 |
| Hen | A domesticated female chicken that is at least 4 months old. | |
| Homecraft | A craft or occupation conducted as an accessory use subordinate to the principal residential use of a dwelling unit. | |
| Hotel | Premises providing temporary accommodation by way of furnished residential units, but does not include Bed and Breakfast Accommodation or Short Term Rental Accommodation. | S |
| Housekeeping Unit | A sleeping unit containing facilities for cooking. | |
| Hydrogeological Study | A written review, certified by a professional engineer or geoscientist, of the occurrence, distribution and effect of groundwater on a proposed development site and may include a groundwater management plan. | |
| I | | |
| Impact Assessment | A written report that sets out any potential or realized environmental impacts that may or will result from infiltration or extraction of groundwater on the development site. | |
| Impermeable Materials | The projected area of the outside of the outermost walls of all buildings, including carports, entries, porches and verandahs, asphalt, concrete, brick, stone, permeable pavers, and wood. | |

| Term | Definition | |
|---|--|---|
| Infill | When used by itself without reference to any other dwelling term, any or all of the following uses: (a) Infill Single Detached House; (b) Infill Duplex; | D |
| | (c) Infill Multiple Dwelling. | |
| Infill Duplex | A building consisting of only 2 dwelling units on a site already containing 1 or more existing buildings some or all of which are retained. | D |
| Infill Multiple Dwelling | A building containing only 3 or more dwelling units on a site already containing 1 or more existing buildings, some or all of which are retained. | D |
| Infill Single Detached House | A building consisting of 1 dwelling unit on a site already containing 1 or more existing buildings, some or all of which are retained, but does not include Laneway House. | D |
| Information Communication Technology Manufacturing | The production of electrical, electronic or communications equipment, including computer-enabled devices, computer hardware, infrastructure, semiconductors, fibre cables and telecommunications equipment. | M |
| Institutional Uses | Any or all of the following land uses: Ambulance Station; Child Day Care Facility; Church; Community Care Facility; Community Care Facility - Class A; Community Care Facility - Class B; Detoxification Centre; Group Residence; Hospital; Public Authority Use; School - Elementary or Secondary; School - University or College; | ' |
| | Social Service Centre | |

[formerly Infill One-Family Dwelling]

[formerly Infill Two-Family Dwelling]

| Term | Definition | |
|--|--|---|
| Jewellery Manufacturing | The use of premises for the manufacturing of jewellery, metal badges, silverware, or precious metal alloys or products, the cutting or polishing of industrial diamonds, plating with precious metals, lapidary work, or engraving on metals except for printing purposes. | M |
| Junk Yard or Shop | The use of premises for the sale of scrap or waste materials such as rubber, tires, metal, paper, sacks, wire, ropes, rags, machinery, or motor vehicle parts, including associated wrecking, dismantling, recycling or processing. | W |
| L | | |
| Laboratory | The use of premises not providing service directly to the public for the provision of analytical, research, or testing services, including biotechnologies and energy and environmental technologies, but does not include Photofinishing or Photography Laboratory. | S |
| Lane | A public thoroughfare or way not more than 10.1 m in width that affords only a secondary means of access to a site, at the side or rear. | |
| Laneway House | A detached dwelling unit constructed in the rear yard of a site on which is situated a Single Detached House or Single Detached House with Secondary Suite, but does not include Infill Single Detached House. | D |
| Laundromat or Dry Cleaning Establishment | The use of premises with a maximum floor area of 300 m² for the laundering or cleaning of clothing, draperies or related small household goods. | S |
| Laundry or Cleaning Plant | The use of premises for the laundering, cleaning or dying of textiles, knit goods, draperies, clothing, garments, or related goods, but does not include Laundromat or Dry Cleaning Establishment. | S |
| Leather Products Manufacturing | The use of premises for the manufacturing of luggage, handbags or small leather goods, but does not include Animal Products Processing, Clothing Manufacturing, or Shoes or Boots Manufacturing. | M |

| Term | Definition | |
|---|--|---|
| Linoleum or Coated Fabrics Manufacturing | The use of premises for the manufacturing of linoleum, oil cloth, artificial leather, asphalt-felt-base floor covering, pyroxylin or vinyl-coated fabrics or other similar coated fabrics. | M |
| Liquor Store | The use of premises for the sale of beer, wine, spirits, or other products that are intended for human consumption, containing more than 1% alcohol by volume, for consumption off premises. | R |
| Live-Work Use | The use of premises for: | |
| | (a) a dwelling unit;(b) General Office, Health Care Office, Barber Shop or Beauty Salon, Photofinishing or Photography Studio, or Artist Studio - Class A; or | |
| | (c) any use referred to in section (b) in combination with a dwelling unit, | |
| | but does not include: | |
| | (d) any dating service, entertainment service, exotic dancer business, social escort business, or other similar business, as determined by the Director of Planning in consultation with the Chief License Inspector; or | |
| | (e) any tattooing, piercing, branding, or other similar service, as determined by the Director of Planning in consultation with the Vancouver Coastal Health Authority. | |
| Lock-Off Unit | A smaller dwelling unit within a larger principal dwelling unit, which must have separate external access and shared internal access, and which can be locked off from the larger dwelling unit, but does not include a Secondary Suite. | D |
| Locked-In Lots | A lot or lots that, as a result of development of any adjoining lots, is or are unlikely to be consolidated with an adjoining lot to increase the site size. | |

| Term | Definition | |
|---|--|---|
| Low Operational Cost Housing | A building that is designed for certification under the Passive House standard or the International Living Future Institute's Zero Energy standard in order to lower energy use, reduce greenhouse gas emissions and energy costs, and is therefore considered to be a form of affordable housing under section 565.1(2)(b) of the Vancouver Charter (British Columbia). | |
| Lumber and Building Materials Establishment | The use of premises to wholesale and retail merchandise consisting primarily of lumber, plywood, millwork, and related building materials. | W |
| M | | |
| Machinery or Equipment Manufacturing | The use of premises for the manufacturing of machinery or equipment primarily intended for industrial or commercial use, including business or office equipment only secondarily intended for household use, but does not include Electrical Products or Appliances Manufacturing, Motor Vehicle Parts Manufacturing, or Transportation Equipment Manufacturing. | M |
| Manufacturing Uses | Any or all of the following land uses: | M |
| | Animal Products Processing; | |
| | Bakery Products Manufacturing; | |
| | Batteries Manufacturing; | |
| | Brewing or Distilling; | |
| | Chemicals or Chemical Products Manufacturing - Class A; | |
| | Chemicals or Chemical Products Manufacturing - Class B; | |
| | Clothing Manufacturing; | |
| | Creative Products Manufacturing; | |
| | Dairy Products Manufacturing; | |
| | Electrical Products or Appliances Manufacturing; | |
| | Food or Beverage Products Manufacturing - Class A; | |
| | Food or Beverage Products Manufacturing - Class B; | |
| | Furniture or Fixtures Manufacturing; | |
| | Ice Manufacturing; | |

| Term | Definition | | | |
|--------|--|---|--|--|
| | Information Communication Technology Manufacturing; | | | |
| | Jewellery Manufacturing; | | | |
| | Leather Products Manufacturing; | | | |
| | Linoleum or Coated Fabrics Manufacturing; | | | |
| | Machinery or Equipment Manufacturing; | | | |
| | Metal Products Manufacturing - Class A; | | | |
| | Metal Products Manufacturing - Class B; | | | |
| | Miscellaneous Products Manufacturing - Class A; | | | |
| | Miscellaneous Products Manufacturing - Class B; | | | |
| | Motor Vehicle Parts Manufacturing; | | | |
| | Non-Metallic Mineral Products Manufacturing - Class A; | | | |
| | Non-Metallic Mineral Products Manufacturing - Class B; | | | |
| | Paper Manufacturing; | | | |
| | Paper Products Manufacturing; | | | |
| | Petroleum Products or Coal Products Manufacturing; | | | |
| | Plastic Products Manufacturing; | | | |
| | Printing or Publishing; | | | |
| | Pulp Manufacturing; | | | |
| | Rubber Manufacturing; | | | |
| | Rubber Products Manufacturing; | | | |
| | Shoes or Boots Manufacturing; | | | |
| | Textiles or Knit Goods Manufacturing; | | | |
| | Tobacco Products Manufacturing; | | | |
| | Transportation Equipment Manufacturing; | | | |
| | Vegetable Oil Manufacturing; | | | |
| | Wood Products Manufacturing - Class A; | | | |
| | Wood Products Manufacturing - Class B. | | | |
| Marina | The use of premises for the mooring of pleasure craft, but does not include repairing or building boats. | M | | |

| Term | Definition | |
|--|---|--|
| Marine Terminal or Berth | The use of premises for the mooring of boats, ships, floa planes, ferries and other water vessels, but not including pleasure craft, for the land or water trans-shipment of goods or transfer of passengers, for the operations of a water taxi service, piloting service, boat rental or charter service, or for related marine services including stevedoring, salvaging, dredging or diving. | |
| Mass Timber Building | A building where the majority of structural members are made of wood with a minimum dimension of 96 mm. | |
| Metal Products Manufacturing - Class A | The use of premises for the manufacturing of metal ingots, shapes, pigs or powders from ore or scrap, for the alloying, extruding, casting or rolling of metals, or fo the manufacturing of metal structural shapes or metal castings, but does not include Jewellery Manufacturing. | |
| Metal Products Manufacturing - Class B | The use of premises for the manufacturing of boilers, metal tanks, fabricated structural metal products, non-electrical wire or wire products, hardware, tools, cutlery, heating equipment or other fabricated metal products, or for the machining, stamping, pressing, coating, welding or smithing of metal or metal products, but does not include Electrical Products or Appliances Manufacturing, Machinery or Equipment Manufacturing, Metal Products Manufacturing - Class A, Motor Vehicle Parts Manufacturing, or Transportation Equipment Manufacturing. | |
| Mezzanine | An intermediate level between the floor and ceiling of any room or storey, a portion of which may be enclosed, and includes an interior balcony. | |
| Micro Dwelling | A self-contained residential unit that measures no less than 23.2 m² and no more than 29.7 m². | |
| Mini-Storage Warehouse | The use of a wholly enclosed building for the storage of personal property in self-contained, self-storage units, each of which units has separate and exclusive access from either the exterior or interior of the building. | |

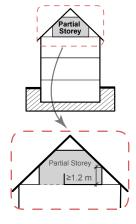
| Term | Definition | | | |
|---|--|--|--|--|
| Miscellaneous Products Manufacturing - Class A | The use of premises for the manufacturing of any product not included in any other manufacturing uses included in this Section 2. | | | |
| Miscellaneous Products Manufacturing - Class B | The use of premises for the manufacturing of toys, games bicycles, novelties, ornaments, decorations, brooms, brushes, scientific or professional equipment, dentures and dental supplies, eye glasses, contact lenses, orthopaedic and other health care devices, clocks, signs, displays, sporting goods, recreational equipment, musical instruments, office or artists' supplies other than paper products, marking devices, awnings, window shades, blinds, umbrellas, notions, or wax products not involving the manufacturing of wax. | | | |
| Mixed-Use Residential Building | A building containing at least 1 principal dwelling unit and at least 1 non-dwelling use. | | | |
| Motor Vehicle Parts Manufacturing | The use of premises for the manufacturing of parts for motor vehicles, but does not include Batteries Manufacturing, Rubber Manufacturing, or Rubber Products Manufacturing. | | | |
| Motor Vehicle Repair Shop | The use of premises for the repairing of motor vehicles or motor vehicle parts including tires, or for the painting or repairing of motor vehicle bodies. | | | |
| Motor Vehicle Wash | The use of premises for the washing of motor vehicles. | | | |
| Multiple Conversion Dwelling | An existing building converted to contain only 2 or more residential units, but does not include a Community Care Facility or Group Residence. | | | |
| Multiple Dwelling | Any or all of the following: (a) Apartment; (b) Townhouse; (c) Triplex. | | | |

[formerly referred to as "Dwelling units in conjunction with {a permitted use}" and "{A permitted use} in conjunction with a multiple dwelling]

| Term | Definition | | | |
|--|---|--|--|--|
| Mural | A use of land constituting a work of art or graphic depiction of any kind which is painted, inscribed, inlaid or otherwise placed on, affixed to, or formed as an element of the design of an exterior wall, roof, fence, or hoarding, but does not include a sign as defined in the Sign By-law. | | | |
| N | | | | |
| Neighbourhood Grocery Store | The use of premises in a residential district for the primary purpose of selling groceries and convenience goods, and may include selling and serving prepared food and beverages for consumption on or off the premises, but does not include the sale of beer, wine, spirits, or other products that are intended for human consumption, containing more than 1% alcohol by volume. | | | |
| Non-Metallic Mineral Products Manufacturing - Class A | The use of premises for the manufacturing of cement, clay, concrete, gypsum, glass, stone products, clay or concrete bricks, tiles or blocks, or other non-metallic mineral products. | | | |
| Non-Metallic Mineral Products Manufacturing - Class B | The use of premises for the manufacturing of china, crockery, porcelain products, stone or concrete furniture or monuments, statuary, glass or glass products other than within glassworks, or abrasives, but does not include Non-Metallic Mineral Products Manufacturing - Class A. | | | |
| Nursery, Field Crop or Fruit Farm | The use of land for the growing of plants, shrubs, trees, vegetables, field crops, berry or bush crops, or orchard crops. | | | |
| 0 | | | | |
| Office Uses | Any or all of the following land uses: Financial Institution; General Office; Health Care Office; Health Enhancement Centre; Temporary Sales Office. | | | |
| Official Established Building Grade | The intended elevations of the street or lane along the property line of the site related to City datum, as established by the City Engineer. | | | |

| Term | Definition | | |
|-------------------------------------|--|---|--|
| P | | | |
| Packaging Plant | The use of premises for the boxing, crating or related packaging of goods or material brought specifically to the premises for that purpose. | | |
| Paper Manufacturing | The use of premises for the manufacturing of paper. | M | |
| Paper Products Manufacturing | The use of premises for the manufacturing of paper products, but does not include Paper Manufacturing, Pulp Manufacturing, Petroleum Products or Coal Products Manufacturing, or Printing or Publishing. | | |
| Parking Area | An open area of land other than a street or lane, used or intended to be used to provide space for the parking or storage of motor vehicles, and includes parking spaces, loading spaces, manoeuvring aisles and other areas providing access to parking or loading spaces, but does not include an area providing 4 or fewer spaces accessory to a residential use and may include the retail sale of electricity for the purpose of charging motor vehicles. | | |
| Parking Garage | A structure or a portion of a structure which is principally used or intended to be used for the parking or storage of motor vehicles, but does not include a structure providing 4 or fewer spaces accessory to a residential use and may include the retail sale of electricity for the purpose of charging motor vehicles. | | |
| Parking Uses | Any or all of the following land uses: Parking Area; Parking Garage. | | |
| Partial Storey | The uppermost level of a building where the floor area, existing, proposed or as may be extended over open-to-below space, and having a minimum ceiling height of 1.2 m, is limited to a specified proportion of the storey immediately below. | | |
| Passive House Building Certifier | A person internationally accredited by the Passive House Institute in Darmstadt, Germany for the purpose of certifying buildings as being designed in accordance with its Passive House standards. | | |

Diagram: Partial Storey



| Term | Definition | | |
|---|--|---|--|
| Patio | A platform providing useable outdoor space that: (a) is not enclosed; and (b) generally has a surface height, at any point, no greater than 600 mm above finished grade. | | |
| Pawnshop | The use of premises for the retailing of goods and chattels in pawn. | R | |
| Permeable Materials | Materials including gravel, river rock less than 5 cm in size, wood chips, bark mulch, wood decking with spaced boards and other materials which, in the opinion of the Director of Planning, have fully permeable characteristics when placed or installed on grade with no associated layer of impermeable material, such as plastic sheeting, that would impede the movement of water directly to the soil below. | | |
| Petroleum Products or Coal Products Manufacturing | The use of premises for the manufacturing of petroleum products, coal products, tar products or derivatives, tarpaper or asphalt roofing or siding material, and for the recycling or re-refining of oil. | | |
| Photofinishing or Photography Laboratory | The use of premises for photofinishing or photography but does not include Photofinishing or Photography Studio. | | |
| Photofinishing or Photography Studio | The use of premises with a maximum floor area of 300 m ² for photofinishing or portrait photography. | | |
| Plastic Products Manufacturing | The use of premises for the manufacturing of plastic products, including plastic clothing and footwear, but does not include Chemicals or Chemical Products Manufacturing - Class A. | | |
| Plaza | An open space for use by the public, generally provided with amenities such as seating, drinking and ornamental fountains, weather-proofing, art, trees, and landscaping, which may support passive or active uses and may be publicly owned, or privately owned with a secured right-of-access for the public. | | |
| Porch | See definition for Entry, Porch and Verandah. | | |

| Term | Definition | | | |
|--|--|--|--|--|
| Principal Building | A building that contains the principal use being made of the site, but does not include Accessory Building, Infill or Laneway House. | | | |
| Principal Dwelling Unit with Lock-Off Unit | A larger principal dwelling unit, containing a smaller dwelling unit that must have separate external access and shared internal access, and that can be locked off from the larger principal dwelling unit. | | | |
| Print Shop | The use of premises with a maximum floor area of 300 m ² for printing or lithographing. | | | |
| Printing or Publishing | The use of premises for printing, lithographing or silkscreen printing; for platemaking or engraving as allied to the printing or publishing industries; for the publishing and printing of newspapers, magazines, periodicals, books, almanacs, maps, guidelines, pamphlets, flyers, or similar matter; or for book binding and associated binding operations as allied to the printing or publishing industries but does not include print shop. | | | |
| Production or Rehearsal Studio | The use of premises for the production of motion pictures videos, television or radio programs or sound recordings or for the rehearsal of dance, music or drama, but does not involve the presence of an audience and does not include Artist Studio - Class A, Artist Studio - Class B, or Theatre. | | | |
| Public Bike Share | A use of premises that provides the general public with an opportunity to rent bicycles through an automated system, on a short-term basis for use within the City as part of a network comprised of no fewer than 50 public bike share stations located on separate sites. | | | |
| Public Bike Share Station | A bicycle sharing facility where bicycles are stored and from which the general public may rent and return bicycles and other objects or equipment necessary for or appurtenant to the operation of a public bike share service. | | | |
| Pulp Manufacturing | The use of premises for the manufacturing of pulp, woodfibre, fibreboard or paperboard. | | | |
| R | | | | |

| Term | Definition | | |
|---------------------------------|---|---|--|
| Radiocommunication Station | The use of premises for the transmitting or receiving of radio, television, satellite, microwave or related communications, but not when used for domestic purposes. | | |
| Railway Station or Rail Yard | The use of premises as a depot or station for passengers awaiting use of rail transport (non-commuter), for the servicing, cleaning or live storage of railroad cars, engines and other rolling stock, for the marshalling of trains, and including related storage of goods pending transport. | | |
| Rear Building | An infill, a second principal building, or the rear building a courtyard configuration that is adjacent to the rear of the site. | | |
| Rear Yard | That part of the site lying between the ultimate rear property line and the rear of the principal building or rear building, extending across the full width of the site. | | |
| Recycling Depot | The use of premises for the collection and sorting of garbage, and the packaging of paper, newspapers, clothing, cans, bottles and similar domestic or commercial garbage, but does not include Animal Products Processing, Junk Yard or Shop, or Waste Disposal Facility. | U | |

| Term | Definition | | |
|---------------------|----------------------|---|--|
| Rental Housing Unit | For the p | urposes of section 4.3.9 of this by-law, and for oses of: | |
| | (a) sect | ion 2.2.8 of the RM-2 District Schedule; | |
| | (b) sect | ion 2.2.5 of RM-3 District Schedule; | |
| | (c) sect | ion 2.2.3 of RM-3A District Schedule; | |
| | ` ' | ion 2.2.2 of the RM-4 and RM-4N Districts edule; | |
| | ` ' | ion 2.2.7 of the RM-5, RM-5A, RM-5B, RM-5C RM-5D Districts Schedule; | |
| | (f) sect | ion 2.2.6 of the RM-6 District Schedule; | |
| | (g) sect | ion 2.2.2 of the FM-1 District Schedule; | |
| | (h) sect | ion 2.2.4 of the C-2 District Schedule; | |
| | (i) sect | ion 2.2.4 of the C-2B District Schedule; | |
| | (j) sect | ion 2.2.5 of the C-2C District Schedule; and | |
| | (k) sect | ion 2.2.4 of the C-2C1 District Schedule, | |
| | site that a | g unit, housekeeping unit, or sleeping unit on a a tenant rents, or has rented, for the purpose of commodation, but does not include: | |
| | ` ' | it rented by a not for profit housing cooperative member of the cooperative; | |
| | ` ' | it in a Community Care Facility or Group idence; | |
| | (n) a ur | uit in a Hotel; | |
| | rezo perr rezo | s in an equity co-op where, at the time of oning application, or at the time of development nit application for projects that do not require oning, the building was operated as an equity op within the last 3 years; or | |

| Term | Definition | |
|-----------------------|--|---|
| | (p) units in a strata titled building where, at the time of rezoning application, or at the time of development permit application for projects that do not require rezoning, the majority of the units were within the last 3 years individually owned and: | |
| | (i) for which a petition has been filed with the Supreme Court of BC to dissolve the strata corporation; or | |
| | (ii) for which all the strata lots within the corporation are now under single ownership. | |
| Repair Shop - Class A | The use of premises for the repairing of products or goods not included in Motor Vehicle Repair Shop or Repair Shop - Class B. | S |
| Repair Shop - Class B | The use of premises for the repairing of household goods, including the repairing of jewellery, leather goods, sporting goods, clothing, shoes, toys, bicycles, or other household items capable of being carried to the premises by the customer, or for the sharpening of blades, cutting of keys, or re-upholstering or mending of household furniture. | S |
| Residential Rental | Any building or part thereof that: | |
| Accommodation | (a) is being used; or | |
| | (b) having been used, has ceased to be used, | |
| | as habitable living accommodation on a landlord and tenant basis, but does not include any building that has been lawfully changed to any other use from such use prior to October 26, 1989. | |
| Residential Rental | Any of the following: | |
| Tenure | (a) a tenancy governed by a tenancy agreement as defined in the Residential Tenancy Act (British Columbia) or, in the event that the Act is repealed and not replaced, that contains the standard terms set out in the Residential Tenancy Regulation B.C. Reg. 477/2003; | |

| Term | Definition | |
|------------------------------|---|---|
| | (b) a tenancy in which the landlord is the City of Vancouver, the Metro Vancouver Housing Corporation, the City of Vancouver Public Housing Corporation, the B.C. Housing Management Commission, a non-profit society or association incorporated under the Societies Act (British Columbia) whose objects include the provision of affordable rental housing, or a partnership between any 2 or more such entities; | |
| | (c) an occupancy between a member and a non- profit housing co-operative incorporated under the Cooperative Association Act (British Columbia) whose objects include the provision of affordable rental housing. | |
| Residential Storage Space | Floor area within or accessory to a dwelling unit, used to store personal items such as recreation equipment, tires, barbecues, suitcases, miscellaneous household articles, and similar items, but does not include floor area for clothes closets, linen closets, or kitchen or bathroom cupboards. | |
| Residential Unit | A sleeping unit, housekeeping unit or dwelling unit. | |
| Restaurant | Where used without a qualifier, both a Restaurant - Class 1 and a Restaurant - Class 2. | S |
| Restaurant - Class 1 | The use of premises for the primary purpose of selling and serving prepared food to the public during all hours of operation, where the premises include at least 17 indoor or outdoor seats for customers consuming food purchased on the premises, and where live entertainment, including the use of non-amplified or amplified musical instruments and disc jockey mixing turntables, but excluding patron participation such as karaoke, dancing and open microphone performing, may be available. | S |

| Term | Definition | |
|-----------------------|--|---|
| Restaurant - Class 2 | The use of premises for the primary purpose of selling and serving prepared food to the public during all hours of operation, where the premises include at least 17 indoor or outdoor seats for customers consuming food purchased on the premises, and where live entertainment, including the use of non-amplified or amplified musical instruments and disc jockey mixing turntables and patron participation such as karaoke, dancing and open microphone performing, may be available. | S |
| Restaurant - Drive-In | The use of premises for the sale of prepared food to the public where parking is provided and customers are encouraged to eat in their motor vehicles on the site, but does not include drive-through service. | S |
| Retail | To offer to sell or rent, or to sell or rent, merchandise to a consumer who buys or rents the merchandise as the ultimate consumer or end user, being the last person in the chain of distribution, for personal consumption or use and not for further sale or rent. | |
| Retail Store | The use of premises to retail merchandise, including merchandise manufactured on the premises, if the total floor area used for manufacturing does not exceed 300 m², but which does not include any other retail uses listed in this Section 2 or included in a lumber and building materials establishment. | R |
| Retail Uses | Any or all of the following land uses: Adult Retail Store; Cannabis Store; Farmers' Market; Furniture or Appliance Store; Gasoline Station - Full Serve; Gasoline Station - Split Island; Grocery or Drug Store; Grocery Store with Liquor Store; Liquor Store; Neighbourhood Grocery Store; | R |

| Term | Definition | |
|--------------------------------------|---|---|
| | Pawnshop, Public Bike Share; Retail Store; Secondhand Store; Small-Scale Pharmacy; Vehicle Dealer | |
| Riding Ring | The use of a building for practising equestrian skills. | С |
| Roof Deck | A platform providing useable outdoor space that: (a) is located in such a way as to form a roof over an existing or proposed floor below; (b) is primarily accessed from within a building; (c) is not covered; (d) is not enclosed, except for a required guard, or where it is located next to a portion of the same building or an adjacent building; and (e) may include a garden or planted area. | |
| Rooming House | A building containing 3 or more sleeping units, but does not include a Multiple Conversion Dwelling. | D |
| Rubber Manufacturing | The use of premises for the manufacturing of rubber from raw material or for the manufacturing of tires. | M |
| Rubber Products Manufacturing | The use of premises for the manufacturing of rubber products, including rubber clothing and footwear, or for the retreading of tires, but does not include Rubber Manufacturing. | M |
| s | | |
| School - Arts or Self-Improvement | The use of premises for training or instruction other than as included in any other use in this by-law, including training or instruction in drama, music, art, driving, cooking, sewing, language, or similar forms of self-improvement. | S |

| Term | Definition | |
|---|---|---|
| School - Business | The use of premises for training or instruction in business skills, including secretarial, teller, bookkeeping, key punching, computer programming, business machine operating or general sales skills, but does not include School - Elementary or Secondary, or School - University or College. | S |
| School - Vocational or Trade | The use of premises for training or instruction in particular vocations or trades, including barbering, beauty culture, hairdressing, broadcasting, charm or modelling, salesmanship in a particular vocation, driving (commercial transport), piloting (commercial transport), woodworking, metalworking, construction or other trade or technical occupations or vocations, but does not include School - Elementary or Secondary, or School - University or College. | S |
| Secondary Suite | A smaller dwelling unit within a larger Single Detached House or Duplex, which must have separate external access and may have shared internal access, but does not include a Lock-Off Unit. | D |
| Secondhand Store | The use of more than 2.5 m² of floor area in premises for the retailing of: (a) used electronic equipment, including audio or video equipment or accessories, computers, printers or fax machines; or (b) 2 or more of the following types of used merchandise: bicycles, sports equipment, luggage, jewellery, cameras, musical equipment, or tools. | R |
| Secured Market Rental Housing | A development or part of a development, used only as market rental housing, which has a covenant or housing agreement registered against title restricting its use to market rental housing, for the longer of 60 years or the life of the building, or for such other term as may be agreed upon by the City and the owner. | |
| Seniors Supportive or Assisted Housing | The use of a building for residential units designed to accommodate seniors as they age including separate common areas for dining and socializing, and the provision of meals, housekeeping and personal care. | D |

| Term | Definition | |
|--------------|---|---|
| Service Uses | Any or all of the following land uses: | S |
| | Animal Clinic; | |
| | Auction Hall; | |
| | Barber Shop or Beauty Salon; | |
| | Beauty and Wellness Centre; | |
| | Bed and Breakfast Accommodation; | |
| | Body-Rub Parlour; | |
| | Cabaret; | |
| | Catering Establishment; | |
| | Drive-Through Service; | |
| | Funeral Home; | |
| | Hotel; | |
| | Laboratory; | |
| | Laundromat or Dry Cleaning Establishment; | |
| | Laundry or Cleaning Plant; | |
| | Motor Vehicle Repair Shop; | |
| | Motor Vehicle Wash; | |
| | Neighbourhood Public House; | |
| | Photofinishing or Photography Laboratory; | |
| | Photofinishing or Photography Studio; | |
| | Print Shop; | |
| | Production or Rehearsal Studio; | |
| | Repair Shop - Class A; | |
| | Repair Shop - Class B; | |
| | Restaurant; | |
| | Restaurant - Class 1; | |
| | Restaurant - Class 2; | |
| | Restaurant - Drive-In; | |
| | School - Arts or Self-Improvement; | |
| | School - Business; | |
| | School - Vocational or Trade; | |
| | Short Term Rental Accommodation; | |

| Term | Definition | |
|--|--|---|
| | Sign Painting Shop; Wedding Chapel; Work Shop. | |
| Sex Object | Any of the following: (a) a replica of a penis, vagina, buttocks, anus, or female breast; (b) a device, machine or instrument intended for the stimulation primarily of the penis, the vagina or the anus by vibration or suction; (c) a pill, lotion or other medication intended to prolong or enhance the erection of the penis or the desire for sex, except when dispensed by or under the direction of a pharmacist licensed by the College of Pharmacists of British Columbia; (d) a whip or implement intended for use in the enactment of human bondage or sadomasochistic activities when displayed in combination with or on the same premises as any of the objects referred to in sections (a), (b) or (c). | |
| Shoes or Boots Manufacturing | The use of premises for the manufacturing of shoes or boots, including leather footwear, but does not include Plastic Products Manufacturing or Rubber Products Manufacturing. | M |
| Short Term Rental Accommodation | The use of a dwelling unit, or 1 or more bedrooms in a dwelling unit, as temporary accommodation, but does not include Bed and Breakfast Accommodation or Hotel. | S |
| Side Yard | The part of the site extending from the front yard to the rear yard and lying between the ultimate side property line and the closest side of the principal building. | |
| Single Detached House | A building containing only 1 principal dwelling unit. | D |
| Single Detached House with Secondary Suite | A building containing 2 dwelling units, 1 of which is a principal dwelling unit and 1 of which is a Secondary Suite. | D |

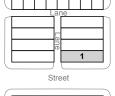
[formerly One-Family Dwelling]

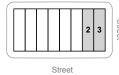
[formerly One-Family Dwelling with Secondary Suite]

| Term | Definition | |
|-------------------------|--|---|
| Site | An area of land consisting of 1 or more adjoining parcels or lots abutting on a street not being a lane, but does not include a strata lot or a leasehold parcel created under section 99(1)(k) of the Land Title Act (British Columbia). | |
| Sleeping Unit | 1 or more rooms equipped to be used for sleeping and sitting purposes. | |
| Small-Scale Pharmacy | A Drug Store that has a total gross store area of less than 600 m ² . | R |
| Social Housing | Rental housing: | |
| | (a) in which at least 30% of the dwelling units are occupied by households with incomes below housing income limits, as set out in the current "Housing Income Limits" table published by the British Columbia Housing Management Commission, or equivalent publication; | |
| | (b) which is owned by a non-profit corporation, by a non-profit co-operative association, or by or on behalf of the City, the Province of British Columbia, or Canada; and | |
| | (c) in respect of which the registered owner or ground lessee of the freehold or leasehold title to the land on which the housing is situated has granted to the City a section 219 covenant, housing agreement, or other security for the housing commitments required by the City, registered against the freehold or leasehold title, with such priority of registration as the City may require, | |
| | except that in the HA-2 district; in the area of the FC-1 district located north of National Avenue; in the area of the M-1, I-2, RT-3 and RM-3A districts located north of Venables Street, Malkin Avenue and Prior Street, south of Hastings Street, east of Gore Avenue and west of Clark Drive; in the Downtown Eastside Oppenheimer District; and in the area of the Downtown District denoted as C2 on Map 1 of the Downtown Official Development Plan; social housing means rental housing: | |

Also see definitions for Corner Site and Double Fronting Site

Diagram: Site Configurations





Site Configurations

- 1 Corner site
- 2 Double fronting site
- 3 Corner double fronting site

| Term | Definition | |
|-----------------------|---|---|
| | (d) in which at least one-third of the dwelling units are occupied by persons eligible for either Income Assistance or a combination of basic Old Age Security pension and Guaranteed Income Supplement and are rented at rates no higher than the shelter component of Income Assistance; | |
| | (e) which is owned by a non-profit corporation, by a non-profit co-operative association, or by or on behalf of the City, the Province of British Columbia, or Canada; and | |
| | (f) in respect of which the registered owner or ground lessee of the freehold or leasehold title to the land on which the housing is situated has granted to the City a section 219 covenant, housing agreement, or other security for the housing commitments required by the City, registered against the freehold or leasehold title, with such priority of registration as the City may require. | |
| Social Service Centre | The use of premises by a non-profit society: | ı |
| | (a) providing information, referral, counselling, advocacy or health care services; | |
| | (b) dispensing aid in the nature of food or clothing; or | |
| | (c) providing drop in or activity space, | |
| | but does not include premises used for residential purposes or Detoxification Centre. | |
| Stable | The use of premises for the keeping, breeding, raising, training or boarding of horses, but does not include a Riding Ring. | A |
| Storage Warehouse | The use of a wholly enclosed building, or portion thereof, for the storage of goods, material, machinery, or equipment, but not any storage that is ancillary to a principal use of premises, but does not include cold storage plant or grain elevator. | T |
| Storage Yard | The use of a partially enclosed building, or portion thereof, or an open area of land for the storage of goods, material, machinery or equipment, but not any storage that is ancillary to a principal use of the premises. | Т |

| Term | Definition | |
|---|---|---|
| Storey | The portion of a building that is situated between the surface of any floor and the surface of the floor next above it and, if there is no floor above it, that portion between the surface of such floor and the ceiling surface above it, but does not include a basement or cellar. | |
| Т | | |
| Taxicab or Limousine Station | The use of premises as a base of operations for a taxicab, limousine, charter bus, or other land-vehicle passenger transport service, or for a pilot car service. | Т |
| Temporary Modular Housing | Demountable structures, not permanently affixed to land, containing 3 or more residential units and accessory uses, but does not include a Multiple Conversion Dwelling, Community Care Facility, or Group Residence. | D |
| Temporary Sales Office | The use of a building in an R1 or RT district, for a period not exceeding 3 years, for the sole purpose of marketing and selling dwelling units associated with a residential development. | 0 |
| Textiles or Knit Goods Manufacturing | The use of premises for the manufacturing of textiles, textile products or knit goods, including carpets, mats, rugs, canvas products, cotton bags, jute bags, automobile fabrics, draperies, silk fabrics, linen fabrics, thread, cordage, twine, or similar products, but does not include Clothing Manufacturing, or Linoleum or Coated Fabrics Manufacturing. | M |
| Theatre | A facility for performing arts, motion pictures, other media arts or presentations before a live audience, but does not include Cabaret. | С |
| Townhouse | A building containing 4 or more principal dwelling units where each unit has its own entrance from the exterior of the building, unless otherwise specified in a district schedule. | D |

Also see definition for Partial Storey

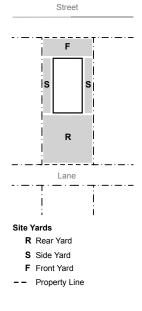
| Term | Definition | |
|--|---|---|
| Transportation and | Any or all of the following land uses: | Т |
| Storage Uses | Aircraft Landing Place; | |
| | Booming Ground; | |
| | Bulk Data Storage; | |
| | Cold Storage Plant; | |
| | Grain Elevator; | |
| | Marine Terminal or Berth; | |
| | Mini-Storage Warehouse; | |
| | Packaging Plant; | |
| | Railway Station or Rail Yard; | |
| | Stockyard; | |
| | Storage Warehouse; | |
| | Storage Yard; | |
| | Taxicab or Limousine Station; | |
| | Truck Terminal or Courier Depot; | |
| | Weighing or Inspection Station; | |
| | Works Yard. | |
| Transportation Equipment Manufacturing | The use of premises for the manufacturing of aircraft, railroad rolling stock, ships, boats, truck or bus bodies, truck trailers, snowmobiles or motor vehicles. | M |
| Triplex | A building containing 3 principal dwelling units, but does not include a Multiple Conversion Dwelling. | D |
| Truck Terminal or Courier Depot | The use of premises for the parking and servicing of trailers, containers, trucks, and other motor vehicles involved in commercial transport, cartage, moving, delivery, or related goods movement. | Т |
| U | | |
| Ultimate Property Line | The property line that results when an anticipated or partially dedicated lane or street abuts a site, and that becomes the property boundary for the purposes of measuring required yards. | |
| Urban Farm - Class A | The use of land, with or without a principal building, for the cultivation of fruits or vegetables for sale. | Α |

| Term | Definition | |
|--------------------------------------|---|---|
| Urban Farm - Class B | The use of land or premises for the cultivation of fruits or vegetables for sale, and of which part or all of the use may take place in a greenhouse or other structure, and may include on-site sales. | A |
| Under-Utilized Lots | A lot or lots in the RT-5, RT-5N and RT-6 districts under developed to less than 0.45 FSR on January 16, 2018, but excludes lots on the Council approved Vancouver Heritage Register. | |
| Unnecessary Hardship | Hardship that results from unique physical circumstances that are peculiar to the site and does not include mere inconvenience, preference for a more lenient standard or a more profitable use, or self-induced hardship resulting from the actions of the owner or applicant. | |
| Utility and Communication Uses | Any or all of the following land uses: Public Utility; Radiocommunication Station; Recycling Depot; Waste Disposal Facility. | U |
| v | | |
| Vehicle Dealer | The use of premises to retail motor vehicles, boats or recreational trailers. | R |
| Verandah | See definition for Entry, Porch and Verandah. | |
| w | | |
| Waste Disposal Facility | The use of premises for the treatment, reduction, recycling, incineration or disposal of refuse, garbage, sewage, or other waste material, but does not include Animal Products Processing, Junk Yard or Shop, or Recycling Depot. | U |
| Water Table | The level below which the ground is saturated with water at a pressure of 1 atmosphere or greater. | |
| Wedding Chapel | The use of premises for wedding ceremonies only. | S |

| Term | Definition | |
|---------------------------------------|---|---|
| Weighing or Inspection Station | The use of premises for the weighing or inspection of vehicles. | Т |
| Wholesale | To offer to sell or rent, or to sell or rent, merchandise other than at retail. | |
| Wholesale Uses | Any or all of the following land uses: Bulk Fuel Depot; Cardlock Fuel Station; Junk Yard or Shop; Lumber and Building Materials Establishment; Wholesaling - Class A; Wholesaling - Class B. | W |
| Wholesaling - Class A | The use of premises to wholesale merchandise where the operator of the premises keeps merchandise for sale or rent on the premises and the floor area for storage space exceeds the floor area for showroom or display space, but does not include any other wholesale uses included in this Section 2 . | W |
| Wholesaling - Class B | The use of premises to wholesale merchandise where the operator of the premises keeps merchandise for sale or rent on the premises and the floor area for showroom or display space exceeds the floor area for storage space, but does not include any other wholesale uses listed in this Section 2 and an office for an import agent or broker, manufacturer's agent or similar establishment. | W |
| Wood Products Manufacturing - Class A | The use of premises for the manufacturing of wood products that involves the use or milling of logs, including the operations of sawmills, planing mills, shingle mills, veneer mills or plywood mills, but does not include Paper Manufacturing or Pulp Manufacturing. | M |
| Wood Products Manufacturing - Class B | The use of premises for the manufacturing of wood products that does not involve the use or milling of logs, but does not include Furniture or Fixtures Manufacturing, Paper Manufacturing, Pulp Manufacturing, or Wood Products Manufacturing - Class A. | M |

| Term | Definition | |
|---------------|---|---|
| Work Shop | The use of wholly enclosed premises for the storing, maintenance, and assembly of equipment and material for audio, electrical, plumbing, construction, and related trades. | S |
| Works Yard | The use of a partially enclosed building or a portion thereof, or an open area of land, for the storing, repairing, or cleaning of supplies, materials, equipment, or vehicles of any business that conducts construction, installation, cleaning, repair, or other industrial trade services off-site. | Т |
| Y | | |
| Yard | See definitions for Exterior Side Yard, Front Yard, Rear Yard and Side Yard. | |
| z | | |
| Zero Emission | A building that has been designed to meet: | |
| Building (| (a) the Passive House or EnerPHit standard and achieve certification by the Passive House Institute of Darmstadt, Germany, as verified by a Passive House building certifier; | |
| | (b) the Zero Energy standard and achieve certification by the International Living Future Institute, as verified by an ILFI Auditor; or | |
| (| (c) an equivalent standard and verification acceptable to the Director of Planning. | |

Diagram: Yards (Front, Rear, Side)



Authorities

3.1 Authorities

- 3.1.1 Except as otherwise provided in this by-law, the Director of Planning, the City Building Inspector and the Director of Licenses and Inspections are authorized to:
 - (a) administer and enforce the provisions of this by-law; and
 - (b) ensure that all projects in respect of which a development permit is issued are carried out in conformity with the terms of such development permit.
- 3.1.2 The Development Permit Board is authorized to carry out those functions delegated to the Development Permit Board in this by-law.
- 3.1.3 The Director of Planning is authorized to keep copies of all development permit applications, correspondence, permits and orders issued, inspections and documents connected with the administration of this by-law.
- 3.1.4 The Director of Planning is authorized to provide plans and documents filed pursuant to the provisions of this by-law for inspection, subject to the provisions of the Freedom of Information and Protection of Privacy Act (British Columbia).
- 3.1.5 The Director of Planning may charge a fee as set out in the Miscellaneous Fees By-law, payable in advance, for the inspection of records referred to in section **3.1.4**.
- 3.1.6 The Director of Planning, the City Building Inspector or the Director of Licenses and Inspections may enter any building, land or premises at any reasonable time for the purpose of administering or enforcing this by-law.

Development Permits

4.1 Development Permit Applications

- 4.1.1 Every applicant for a development permit or an amendment to a development permit must submit to the Director of Planning a written application on forms furnished for such purpose, and the Director of Planning may require the correctness of the information supplied in that application to be verified by statutory declaration.
- 4.1.2 Every application for a development permit or an amendment to a development permit must include:
 - (a) the legal description and location of the site, and the purpose of the proposed development, together with such further or additional information as the Director of Planning may require; and
 - (b) no less than 3 sets of any plans or drawings or as many sets as may be required by the Director of Planning, sufficient to identify the site and to describe fully the proposed development, which will, other than 1 set, become the property of the City, except that the Director of Planning may:
 - (i) accept the submission of an application without plans or drawings if in the Director of Planning's opinion the development is of a minor nature,
 - (ii) require additional information to identify development within the immediate surroundings, and
 - (iii) if the Director of Planning deems it necessary, require the applicant to provide a survey plan of the site verified by a British Columbia Land Surveyor.
- 4.1.3 All plans or drawings submitted must be in metric or imperial measurements in a form satisfactory to the Director of Planning, to a scale of not less than 1:100 metric or imperial or such lesser scale as the Director of Planning may approve, and must be fully dimensioned, accurately figured, explicit and complete.
- 4.1.4 The Director of Planning may accept with any development permit application submitted in preliminary form, plans or drawings that are not in compliance with sections **4.1.2(b)** and **4.1.3**, provided that such plans or drawings are sufficient to identify the site and satisfactorily indicate preliminary development information.
- 4.1.5 No development permit may be issued without the prior submission of plans or drawings in compliance with the requirements of sections **4.1.2(b)**, **4.1.3** and **4.1.4**.

4.1.6 No development permit may be issued until plans or drawings have been submitted that show that the proposed development or change of use is in compliance with the provisions of any by-law regulating the provision of parking and loading within the City.

4.2 Development Permit Application Time Limits

- 4.2.1 Unless otherwise approved, refused or subject to limitations in time as may be imposed by the Director of Planning or Development Permit Board, any development permit application will be void 12 months from the date of application.
- 4.2.2 The Director of Planning may allow an extension or extensions of the time period specified in section 4.2.1 for additional periods, if warranted by the circumstances, but in no case may any extension or extensions exceed 12 months in total.
- 4.2.3 If no development permit has been issued to the applicant within 30 days from the date on which the applicant has furnished all the information and material required by the Director of Planning in accordance with section 4.1 of this by-law, or such longer period as may be agreed by the applicant, then the development permit must be deemed to have been refused, so as to enable the applicant to exercise their right to appeal, provided always that if Council has withheld or has authorized its proper officer to withhold the issuance of a development or building permit relative to the property in question under section 570 of the Vancouver Charter (British Columbia), then the issue of a development permit will not be deemed to have been refused for as long as the issuance of such development permit continues to be withheld.

4.3 Development Permit Approvals

- 4.3.1 In dealing with applications for development permits the Director of Planning or Development Permit Board may, in every case and in accordance with the provisions of this by-law, grant such permits either unconditionally or subject to conditions, including a limitation in time, or may refuse such applications.
- 4.3.2 In granting or refusing development permits, granting relaxations or imposing conditions, the Director of Planning must consider the intent and purposes of this by-law.
- 4.3.3 Despite any of the other provisions of this by-law, an application for a development permit may be refused if the development in respect of which application is made:
 - (a) does not conform to an amendment to this by-law for which a formal application has been made prior to the application for the development permit;
 - (b) refers to a site or a portion thereof required for any civic purpose, in which case the Director of Planning must refer the application to Council for authority to negotiate with the applicant or to issue the development permit;
 - (c) would prejudice the future subdivision of the property;
 - (d) refers to a site where adequate drainage, sanitary facilities or water supply are not available;
 - (e) would, in the opinion of the City Engineer, adversely impact public safety;

- (f) would, in the opinion of the Director of Planning or Development Permit Board, adversely affect public amenity, except that if matters of design are involved, the application may first be referred to the Urban Design Panel for consideration and advice; or
- (g) includes a conversion or demolition under the Single Room Accommodation By-law but Council has not approved issuance of a conversion or demolition permit for such conversion or demolition.
- 4.3.4 In making a determination regarding the adequacy of drainage under section 4.3.3(d) of this by-law, the Director of Planning or Development Permit Board may require any development permit applicant to submit a hydrogeological study and an impact assessment, and may consider drainage to be inadequate if the proposed development will result in any groundwater discharge from the site into the City collection system.
- 4.3.5 In order to address the inadequacy of drainage the Director of Planning or Development Permit Board may impose conditions on development requiring the applicant to develop the proposed site in accordance with a groundwater management plan designed to prevent groundwater discharge into the City collection system and limit or reduce environmental impacts, including stricter targets if the development is below the water table.
- 4.3.6 In order to ensure compliance with a groundwater management plan, the Director of Planning or Development Permit Board may refuse to issue the development permit until the property owner has entered into a groundwater management agreement, to the satisfaction of the Director of Legal Services and the City Engineer, to:
 - (a) construct a groundwater management system on the site that is designed and certified by a professional engineer to prevent groundwater discharge from entering the City's collection system;
 - (b) maintain the groundwater management system at the expense of the owner;
 - (c) grant a statutory right of way and equitable charge to the City; and
 - (d) release and indemnify the City from all liability related to the installation, operation and maintenance of the groundwater management system.
- 4.3.7 Where in this by-law a development permit application requires the consent of either the Director of Planning or Development Permit Board, the Director of Planning may approve, approve subject to conditions, or refuse any such development permit application unless, in the Director of Planning's opinion:
 - (a) the development would have a significant impact on the existing immediate environment;
 - (b) the development would create traffic implications that could affect the general environment;
 - (c) the height or density of any proposed building would not be in keeping with the general building heights or density in the immediate environment;
 - (d) there may be possible significant buildings of heritage value on the site or in the surrounding area that may be adversely affected by the development;

- (e) the design is not of an acceptable standard and may adversely affect public amenity, in which case the Director of Planning may first request advice from the Urban Design Panel;
- the development is such that special public amenities could be considered for additional density or other special advantages;
- (g) the proposed development could affect any public policy objectives, established or potential, including future transit locations and open space needs; or
- the public response to the application is such that review by the Development Permit Board is warranted,

in which case the Director of Planning must refer the development permit application to the Development Permit Board who may approve, approve subject to conditions, or refuse such application.

- 4.3.8 The Director of Planning or Development Permit Board may refer any application for a development permit to the Urban Design Panel for advice, and may notify such property owners and tenants the Director of Planning or Development Permit Board deems necessary.
- 4.3.9 Despite anything to the contrary in this by-law, the Director of Planning or Development Permit Board must not issue a development permit for:
 - (a) a multiple dwelling in the C-2, C-2B, C-2C1, RM-2, RM-3, RM-3A, RM-4, RM-4N, RM-5A, RM-5B, RM-5C, RM-5D, RM-6, or FM-1 districts;
 - (b) a multiple conversion dwelling with 3 or more dwelling units in the C-2, C-2B, C-2C, C-2C1, RM-2, RM-3, RM-3A, RM-4 and RM-4N, RM-5, RM-5A, RM-5B, RM-5C, RM-5D, or FM-1 districts;
 - (c) an infill multiple dwelling with 3 or more dwelling units in the RM-4, RM-4N, RM-5, RM-5A, RM-5B, RM-5C, RM-5D, or FM-1 districts; or
 - (d) a mixed-use residential building containing 3 or more dwelling units in the C-2, C-2B, C-2C, or C2-C1 districts.

unless the development permit is subject to conditions that comply with the requirements of the applicable districts schedule or district schedule.

4.4 Development Permit Issuance

- 4.4.1 When an application for a development permit and the terms of the proposed development conform to this by-law, the Director of Planning must issue a development permit and return 1 set of the approved plans and drawings to the applicant, and the City may retain any remaining sets of plans or drawings as required for its records.
- 4.4.2 The approval of plans or drawings and the issuing of a development permit and any inspection in connection therewith made by the Director of Planning does not in any way relieve the applicant from full responsibility for the carrying out of the development in accordance with this by-law.

- 4.4.3 The approval of any application and plans or drawings, or the issuing of a development permit, does not prevent the Director of Planning from thereafter requiring the correction of errors or from prohibiting a development from being carried out when it is in violation of this or any other by-law.
- 4.4.4 Save and except as provided in this by-law, it is unlawful for any person to erase, alter or modify any development permit including the application therefor or any plans or drawings accompanying the same.
- 4.4.5 The issue of a development permit does not absolve the applicant from complying with all City by-laws.
- 4.4.6 In the event of a discrepancy between any written description and the plans or drawings, the written description prevails.
- 4.4.7 The Director of Planning must, upon application being made therefor, issue a development permit in accordance with any decision of the Board of Variance.

4.5 Development Permit Amendment

4.5.1 If, at any time, it is desired to alter in any manner or to deviate from the particulars of the application or plans or drawings previously submitted for which a development permit has already been issued, a new application must be made, but if an amendment is of a minor nature whereby a new application is deemed to be unnecessary, the Director of Planning may waive this requirement and endorse any necessary amendment to the application, plans or drawings and development permit accordingly.

4.6 Development Permit Time Limits

- 4.6.1 Any development permit issued will be void 12 months after the date of issue of the permit unless:
 - (a) the development authorized thereunder has been commenced; or
 - (b) a building permit has been issued and is unexpired.
- 4.6.2 Any development permit issued will be void 24 months after the date it was issued unless the development authorized thereunder has been completed in compliance with all conditions attached thereto.
- 4.6.3 The Director of Planning may allow an extension or extensions of the periods specified in sections **4.6.1** and **4.6.2** for additional periods if warranted by the circumstances.
- 4.6.4 The Director of Planning may renew on 1 occasion only, and for a period not exceeding 12 months, a development permit that has become void, provided that at the time of such renewal the permit has not been void for a period of more than 12 months.
- 4.6.5 The Director of Planning may, in the case of a public utility, grant a development permit valid to such date as the Director of Planning may set but in no case for a period longer than 120 months after the date the permit was issued.

- 4.6.6 Where a building has been destroyed or demolished, any development permit authorizing its use or form of development will be deemed to be void and expired.
- 4.6.7 Where a building has been destroyed by fire, any conditional approval use of the building existing at the time of its destruction or demolition will be issued a development permit authorizing its continuance in the repaired or reconstructed building if:
 - (a) the use is configured in the same way as it lawfully existed immediately prior to the fire; and
 - (b) a development permit authorizing the repair and reconstruction of the building is issued within 90 days of the building's destruction or demolition.
- 4.6.8 The Director of Planning may renew a development permit issued with specified time limitations on more than 1 occasion if the conditions of approval have not changed.

4.7 Building Permit Validity

- 4.7.1 Unless issued in accordance with sections **4.7.2** and **4.7.3**, no building permit issued for any operation with respect to which a development permit is required under this by-law will be valid unless and until a development permit has been issued.
- 4.7.2 Despite section **4.7.1**, the Director of Planning may recommend the issuance of a building permit to the City Building Inspector, provided that:
 - (a) the Director of Planning has issued a "prior-to permit issuance" letter for the development;
 - (b) the Director of Planning, in consultation with the City Engineer and Director of Legal Services, is satisfied that the applicant has made substantial progress in satisfying the conditions imposed under section 4.7.2(a);
 - (c) the City Building Inspector, in consultation with the City Engineer, is satisfied that a building permit may be issued, and the building permit:
 - (i) application is submitted by a Certified Professional, and
 - (ii) is limited only to excavation and shoring associated with the proposed development permit for the same site; and
 - (d) the development must include 1 of the following uses:
 - (i) cultural and recreational uses, limited to artist studio, community centre or neighbourhood house, library, museum or archives, and park or playground,
 - (ii) dwelling uses, developed as social housing or secured market rental housing,
 - (iii) institutional uses, or
 - (iv) any other use which the Director of Planning reasonably considers to be similar to the foregoing.

- 4.7.3 If the Director of Planning recommends that a building permit be issued pursuant to section **4.7.2**, the City Building Inspector may issue a building permit, and in addition to any authority granted to the City Building Inspector under the Building By-law, may impose conditions on the building permit that require the owner to:
 - (a) provide the City with a certified Letter of Credit for an amount equal to the estimated cost of backfilling the excavation and shoring works to the satisfaction of the City Engineer; and
 - (b) register a covenant on the title of the site, pursuant to section 219 of the Land Title Act, that is satisfactory to the Director of Legal Services.

4.8 Exemptions from Development Permit Requirements

- 4.8.1 A person who complies in all other respects with this by-law, the Parking By-law, other City by-laws, any official development plan, and any development permit, to the extent any of them apply to that person's site, need not obtain a development permit for the following development and uses:
 - (a) the maintenance or minor repair of any building, structure or use, other than a building, structure, use or site designated under the Heritage By-law or located in an HA district, except that the Director of Planning may exempt an applicant from the requirement to obtain a development permit in an HA District where the Director of Planning is satisfied that the maintenance or minor repair does not contravene this by-law or any applicable official development plan, or Council approved policies or guidelines;
 - (b) the construction or use of an accessory building or an accessory use that is permitted as an outright approval use in the applicable district schedule and is located on the same site as the principal building or use;
 - (c) the construction or placing of tool sheds, construction shacks, scaffolding or similar temporary buildings required for a limited period of time, intended solely to serve a development or activity that is being carried out in compliance with this by-law, and is located on the same site or on an adjoining parcel;
 - (d) the installation, inspection, repair or renewal of sewers, mains, pipes, cables, wires or other similar apparatus required in connection with any lawful use of buildings or land;
 - (e) the construction and maintenance of that part of a public utility placed in or upon a public thoroughfare or public utility easement;
 - (f) the construction, widening, improvement, maintenance or repair of any highway, lane, street, bridge or other public thoroughfare;
 - (g) the demolition of any building, except for a building:
 - (i) used for residential rental accommodation,
 - (ii) listed on the Vancouver Heritage Register, or
 - (iii) used for residential accommodation in the R1-1 or First Shaughnessy districts,

except that this section 4.8.1(g) does not apply to any building that is residential rental accommodation subject to the provisions of section 10.14.3, subject to a demolition order, subject to demolition as a condition of subdivision approval, or used for residential accommodation in the R1-1 or First Shaughnessy districts, not listed on the Vancouver Heritage Register, and for which a building permit has been issued to demolish by deconstruction;

- (h) the placing or maintenance of any fence or similar enclosure structure except those requiring the permission of the Director of Planning or Development Permit Board;
- (i) the keeping of not more than 2 boarders or lodgers or the keeping of not more than 5 foster or 8 daycare children in each dwelling unit;
- the keeping of animals or birds for domestic purposes, except as otherwise prohibited or regulated by the Animal Control By-law;
- (k) the renting of no more than 1 off-street parking space accessory to a single detached house or a duplex, provided that the space is surplus to the minimum parking requirements of the dwelling;
- (I) the provision of recreation rooms or extra bedrooms in the basement of a single detached house or duplex;
- (m) the engaging in a homecraft;
- (n) the change in use from a lawfully existing use listed in Column A to a use listed opposite in Column B:

| Column A: From | | Column B: To | |
|----------------|--|---|--|
| (i) | Multiple conversion dwelling or rooming house. | Single detached house. | |
| | Multiple conversion dwelling. | Multiple conversion dwelling containing the same or fewer units in total, except in the RT-4, RT-4A, RT-4AN, RT-4N, RT-5, RT-5N, RT-6, RT-7, RT-8, RT-9, RT-10, RT-10N, RT-11, RT-11N, RM-1, RM-1N, RM-7, RM-7N, RM-7AN, RM-8, RM-8A, RM-8N, RM-8AN, RM-9, RM-9A, RM-9N, RM-9AN, RM-9BN, RM-10, RM-10N, RM-11, RM-11N, RM-12N or First Shaughnessy districts. | |
| (iii) | Except as provided in section 4.8.1(n)(iv), any use located in any district and listed in the applicable district schedule as an outright or conditional approval use, except for live-work. | Any outright use listed in the same district schedule. | |

| Column A: From | | Column B: To | |
|----------------|--|---|--|
| (iv) | Any use located in an industrial district and listed in the applicable district schedule as an outright or conditional approval use, but not including a storage warehouse or any use where the number of parking and loading spaces has been relaxed. | Any outright use listed in the same district schedule. | |
| (v) | 1 or more of the following outright or conditional approval uses in a district: general office, retail store, health care office, barber shop or beauty salon, and beauty and wellness centre; | Any of the other outright or conditional approval uses in a district listed in column A, provided the total floor space does not exceed 300m ² . | |

- (o) the construction of antennae, including satellite dishes, provided:
 - (i) they are located in the rear yard and are no higher than 1.9 m above the existing grade, or in the case of satellite dishes, comply with the height regulations of the district in which they are located and do not exceed 77 cm in diameter, and
 - (ii) if they are located in an R district, they are used for domestic purposes;
- (p) the installation of a mural on a hoarding where at least 50% of the hoarding is located on a street or lane:
- (q) the repair or alteration of any building, structure or use to rectify an unsafe condition if correction of such unsafe condition has been ordered by the City Building Inspector;
- (r) outside the projected area of the outermost walls of all principal or accessory buildings on the site, the installation, repair, or replacement of impermeable materials permitted in any of the R1 district schedules;
- (s) the installation and maintenance of a public bike share station as part of public bike share, provided that the public bike share station:
 - (i) does not include any enclosed structures,
 - (ii) is automated,
 - (iii) does not interfere with any public works, facilities or amenities, and
 - (iv) is part of a network comprised of no fewer than 50 public bike share stations;
- (t) an arts and culture event;
- (u) an urban farm class A, provided that the planting area of the parcel does not exceed 325 m²; and
- (v) short term rental accommodation.

By-law Relaxations and Powers of Discretion

5.1 Relaxation of By-law Provisions

- 5.1.1 Except as otherwise specified in this by-law, in any case where enforcement of this by-law would result in unnecessary hardship, the Director of Planning or Development Permit Board, in the exercise of their jurisdiction, may relax the provisions of this by-law to the extent necessary to relieve such hardship, except that before granting the relaxation, the Director of Planning or Development Permit Board must:
 - (a) consider whether the relaxation would result in any adverse impacts on adjacent properties; and
 - (b) have regard to the intent of this by-law, the regulations and policies of any official development plan, and all applicable Council policies and guidelines.
- 5.1.2 Except as otherwise specified in this by-law, in any case where Council determines that the proposed development would make a contribution to conserving a building or site designated by Council as protected heritage property or a building or site on the Heritage Register, the Director of Planning or Development Permit Board, in the exercise of their jurisdiction, may relax the provisions of this by-law, except that before granting the relaxation, the Director of Planning or Development Permit Board must:
 - (a) consider any advice from the Vancouver Heritage Commission or any other body established by Council for a similar purpose, defining the aspects of the building or site that give it heritage value and advising on the proposed conservation work;
 - (b) notify such adjacent property owners and tenants as deemed necessary, consider the responses received, and, if there is significant objection, refer the matter to Council for advice; and
 - (c) consider the provisions of this by-law and all applicable Council policies and guidelines,
 - and any development permit issued must specify the heritage aspects of the building or site that merit the relaxation authorized by this section.
- 5.1.3 Except as otherwise specified in this by-law, where the proposed development makes provision for low-cost housing for persons receiving assistance and is not in the R1-1, RT-1, RT-4, RT-4A, RT-4A, RT-4AN, RT-7, RT-9, RT-10, RT-10N, RT-11 or RT-11N districts or in any other district that permits single detached house but does not permit multiple dwelling, the Director of Planning or Development Permit Board, in the exercise of their jurisdiction, may relax the provisions of this by-law except that before granting the relaxation, the Director of Planning or Development Permit Board must consider:
 - (a) all applicable Council policies and guidelines; and

(b) the impact on the liveability of neighbouring residents,

and, for the purposes of this section, low-cost housing for persons receiving assistance means social housing, except that 70% of the dwelling units must be occupied by persons eligible for either Income Assistance or a combination of basic Old Age Security pension and Guaranteed Income Supplement and must be rented at rates no higher than the shelter component of Income Assistance, and the remainder of the dwelling units must be occupied by households with incomes below housing income limits, as set out in the current 'Housing Income Limits' table published by the British Columbia Housing Management Commission, or equivalent publication.

5.1.4 The authority of the Director of Planning or Development Permit Board to relax any provision of this by-law under this section **5.1** includes the authority to impose conditions, including time limitations.

5.2 Powers of Discretion Related to Zoning Matters

- 5.2.1 The Director of Planning may vary the provisions of this by-law relating to any of the following:
 - (a) alterations or additions to an existing building that lacks minimum yards required by the applicable district schedule, except that the Director of Planning may only vary yard requirements, and must consider the impact on neighbouring properties;
 - (b) placement of more than 1 principal building on 1 site, or structural alterations or additions to 2 or more principal buildings existing on the same site, located in a C, M, I or CD district;
 - (c) placement of more than 1 principal building on 1 site, or structural alterations or additions to 2 or more principal buildings existing on the same site, if such principal buildings consist of multiple dwellings located in any R district, except that the arrangement of such principal buildings must be satisfactory to the Director of Planning;
 - (d) retention of more than 1 principal building on 1 site where an application for a development permit
 has been made but the permit cannot be issued due to a requirement to consolidate or subdivide the
 site;
 - (e) placement of 1 or more portable classrooms on an elementary or secondary school site, if the existing
 or proposed development exceeds the permitted floor space ratio or site coverage, or lacks minimum
 yards or setbacks, as specified in the applicable district schedule or Section 11 of this by-law;
 - (f) construction of a new elementary or secondary school building, or alterations or additions to an existing elementary or secondary school building, if the existing or proposed development exceeds the permitted floor space ratio, site coverage, or building depth, or lacks minimum yards or setbacks, as specified in the applicable district schedule or Section 11 of this by-law;
 - (g) low operational cost housing containing 6 or more dwelling units that is not located in a CD district, except that the Director of Planning may not increase the permitted floor area or density of units above the maximum permitted in the applicable district schedule, and may only be granted after the Director of Planning has considered all applicable Council policies and guidelines, and this section 5.2.1(g) does not apply to applications made after December 31, 2025;

- (h) required setbacks to off-street parking areas where, in the opinion of the Director of Planning, the landscaping provided or to be provided is adequate to warrant such decrease, except that in the C-1 district or an R district, no decrease may be granted that has the effect of decreasing the front yard to less than the required depth of an adjoining front yard; and
- the maximum projection of balconies into required yards, horizontal daylight control angles, and limitations on building depth.
- 5.2.2 Despite anything to the contrary in this by-law, if
 - (a) the construction or alteration of, or addition to, a building is to include enhanced accessibility to and from the building by way of ramps, lifts, or other like means for persons facing barriers to access because they have a loss or reduction of functional ability or activity; and
 - (b) the Director of Planning considers all applicable Council guidelines and policies,

then the Director of Planning may vary the requirements in the applicable district schedule regarding yards, setbacks, site coverage, impermeability, building depth, and side door entrance to the extent necessary to allow such enhanced accessibility.

- 5.2.3 The Director of Planning may vary the provisions of this by-law regulating building placement if the placement of a building will accommodate the retention of an existing tree that, in the opinion of the Director of Planning, warrants retention, and the placement will not, in the opinion of the Director of Planning, result in unduly adverse impacts on adjacent properties.
- 5.2.4 If an owner applies to replicate a multiple conversion dwelling or infill damaged by fire to the extent of 60% or more of its value above its foundations, and the Director of Planning has previously given a bonus, relaxation or variation under the RT-3, RT-4, RT-4A, RT-4A and RT-4AN, RT-5 and RT-5N, RT-6, RT-7, RT-8, RT-9, RT-10 and RT-10N, RT-11 and RT-11N, RM-1 and RM-1N, RM-7, RM-7N and RM-7AN, RM-8, RM-8A, RM-8N and RM-8AN, RM-9, RM-9N and RM-9BN, RM-9A and RM-9AN, RM-10 and RM-10N, RM-11 and RM-11N, or RM-12N district schedules in respect of such use, and the proposed replication is in accordance with the most recently issued development or building permits for that use, the Director of Planning must vary the provisions of the applicable district schedule to the extent necessary to permit the replication.
- 5.2.5 The Director of Planning is authorized to determine whether or not a building is a character house and, in making that determination, may consider the age and architectural form and style of the building, in accordance with all applicable Council policies and guidelines.
- 5.2.6 Before exercising any power of discretion under this section **5.2**, the Director of Planning must be satisfied that any property owner likely to be adversely affected is notified, and such notification must be in a form appropriate in the circumstances.

Amendments to the By-law

6.1 Amendments to the By-law

- 6.1.1 No application for amendment to this by-law will be considered by Council where a similar application has, within the preceding 12 months, either been withdrawn by the applicant after being referred to a Public Hearing or has been refused.
- 6.1.2 Council may waive the provisions of section **6.1** in any case where it considers that due to extraordinary circumstances it would be in the public interest for the application to be considered.

General Prohibitions

7.1 General Prohibitions

- 7.1.1 No person may use or occupy any land or building in contravention of the provisions of this by-law.
- 7.1.2 No person may use or occupy any land or building in contravention of the conditions of a development permit.
- 7.1.3 No person may use or occupy any land or building within a designated district except in compliance with the regulations and provisions applicable to such district.
- 7.1.4 Except for the provisions of **Section 4** of this by-law, no person may:
 - (a) undertake any development on land or in any building;
 - (b) use or occupy any land or building on or in which a development has taken place since June 18, 1956; or
 - (c) continue to use or occupy any land or building on or in which a development has taken place since June 18, 1956,

unless a valid development permit has been issued therefor and has not expired.

- 7.1.5 Except as otherwise allowed by the Board of Variance, where there is a violation of the provisions of section 7.1.1, section 7.1.2, section 7.1.3 or section 7.1.4 by any person, the owner of the land or building will be deemed to be guilty of such violation and will incur the penalties provided in this by-law, provided that nothing in this clause relieves from liability the person by whom the violation was in fact committed.
- 7.1.6 A person must not carry out any development or engage in any uses described in **Section 4** in contravention of this by-law, the Parking By-law, other City by-laws, any official development plan, or any development permit, to the extent any of them apply to that person's site.
- 7.1.7 No person may fail to comply with the conditions of a development permit.
- 7.1.8 No person may fail to comply within the time prescribed with any order or direction given pursuant to sections 12.1.1 and 12.1.2 of this by-law.

- 7.1.9 A person who has not obtained a permit for the conversion or demolition of a designated room as required by the Single Room Accommodation By-law does not have the right to issuance of a development permit in connection with such conversion or demolition.
- 7.1.10 No person may refuse entry to the Director of Planning, the City Building Inspector or the Director of Licenses and Inspections onto any building, land or premises for the purposes of administering or enforcing this by-law.

Building Lines

8.1 Building Lines

- 8.1.1 Building lines are hereby prescribed on sites adjoining streets and lanes set forth in Part I and Part II of **Schedule E: Building Lines** of this by-law and are as described therein.
- 8.1.2 Building lines (for the purpose of preserving open space) are hereby prescribed in accordance with a description or map, as the case may be, being Part III of **Schedule E: Building Lines** of this by-law.
- 8.1.3 No development may be carried out upon, over or under any part of a site:
 - (a) between any building line established by Part I and Part II of **Schedule E: Building Lines** and the limit of the adjoining or projected street or lane;
 - (b) as described in Part III of Schedule E: Building Lines;

except any development described in sections 4.8.1(c), 4.8.1(d), 4.8.1(e), 4.8.1(f), 4.8.1(g) and 4.8.1(h) of this by-law.

Zoning Districts

9.1 Districts

9.1.1 For the purposes of this by-law, the territorial area of the City of Vancouver is hereby classified or divided into districts, and such districts are hereby designated and described by the following classifications:

| Limited Agriculture | | | |
|-------------------------------|--------|--------|--------|
| RA-1 | | | |
| Residential | | | |
| FM-1 | RM-5D | RM-10N | RT-5N |
| RM-1 | RM-6 | RM-11 | RT-6 |
| RM-1N | RM-7 | RM-11N | RT-7 |
| RM-2 | RM-7N | RM-12N | RT-8 |
| RM-3 | RM-7AN | RT-1 | RT-9 |
| RM-3A | RM-8 | RT-2 | RT-10 |
| RM-4 | RM-8N | RT-3 | RT-10N |
| RM-4N | RM-8AN | RT-4 | RT-11 |
| RM-5 | RM-9 | RT-4A | RT-11N |
| RM-5A | RM-9A | RT-4AN | |
| RM-5B | RM-9AN | RT-4N | |
| RM-5C | RM-10 | RT-5 | |
| Residential Inclusive R1-1 | | | |
| Residential Rental | | | |
| RR-1 | RR-2B | RR-3A | |
| RR-2A | RR-2C | RR-3B | |

| Commercial | | | |
|---------------------------|-------------------|----------------|-----------------|
| C-1 | C-2C1 | C-6 | FC-2 |
| C-2 | C-3A | C-7 | |
| C-2B | C-5 | C-8 | |
| C-2C | C-5A | FC-1 | |
| Industrial | | | |
| I-1 | I-2 | IC-2 | M-1B |
| I-1A | I-3 | IC-3 | M-2 |
| I-1B | 1-4 | M-1 | MC-1 |
| I-1C | IC-1 | M-1A | MC-2 |
| Historic Area | | | |
| HA-1 (Chinatown) | HA-1A (Chinatown) | HA-2 (Gastown) | HA-3 (Yaletown) |
| Comprehensive Development | | | |
| BCPED | CWD | DEOD | FSD |
| CD-1 | DD | FCCDD | |

9.2 Districts and Schedules

9.2.1 The district schedules and other schedules that contain the uses and regulations pertaining to the districts referred to above are annexed hereto and form an integral part of this by-law.

9.3 Plans

9.3.1 The boundaries of the districts referred to above, together with any explanatory legends, notations and references in respect thereof, are shown and described in Schedule D: Zoning District Plan and form an integral part of this by-law.

9.4 References

- 9.4.1 Wherever in this by-law letters and numbers are used in reference to any zoning district such reference means the following:
 - (a) RA includes any and all districts designated in section 9.1 commencing with the letters "RA" and followed by other letters or numbers or combination thereof;
 - (b) RR includes any and all districts designated in section **9.1** commencing with the letters "RR" and followed by other letters or numbers or combination thereof;

- (c) R1 includes any and all districts designated in section 9.1 commencing with the letters "RS" and followed by other letters or numbers or combination thereof;
- (d) RT includes any and all districts designated in section 9.1 commencing with the letters "RT" and followed by other letters or numbers or combination thereof;
- (e) RM includes any and all districts designated in section **9.1** commencing with the letters "RM" or "FM" and followed by other letters or numbers or combination thereof and RR-1, RR-2A, RR-2B and RR-2C:
- (f) R includes any and all districts commencing with the letters "RA", "RS", "RT", "RM", or "FM" and followed by other letters or numbers or combination thereof, and RR-1, RR-2A, RR-2B and RR-2C;
- (g) C includes any and all districts designated in section 9.1 commencing with the letters "C" or "FC" and followed by other letters or numbers or combination thereof, and RR-3A and RR-3B, but does not include any Comprehensive Development District;
- (h) M includes any and all districts designated in section **9.1** commencing with the letter "M" and followed by other letters or numbers or combination thereof;
- (i) HA includes any and all districts designated in section **9.1** commencing with the letters "HA" and followed by other letters or numbers or combination thereof; and
- (j) I includes any and all districts designated in section **9.1** commencing with the letter "I" and followed by other letters or numbers or combination thereof.

9.5 General Prohibition

9.5.1 No development may be carried out in any of the districts referred to above except in accordance with the regulations set out in the applicable district schedule.

General Regulations

The regulations below apply to all zoning districts, unless otherwise specified.

The index below is provided for convenience only and does not form part of this by-law.

Index

| Regulations | Section |
|---|---------|
| Acoustics | 10.2 |
| Animals and Birds | 10.29 |
| Antennae | 10.31 |
| Boats, Vehicles, Equipment or Materials in Residential and Commercial Districts | 10.28 |
| Building Height | 10.1 |
| Character House | 10.11 |
| Corner Site in Certain Districts | 10.4 |
| Daylight Access and Angle Controls Exclusions | 10.12 |
| Demolition of Building | 10.14 |
| Development in Yards | 10.13 |
| Double Fronting Site | 10.6 |
| Fence | 10.10 |
| Floor Area Exclusions | 10.9 |
| Floor Area Exclusions for Exterior Wall Thickness | 10.15 |
| Floor Area Exclusions for Kitchen Exhaust Shafts | 10.16 |
| Floor Area Exclusions for Roof-Top Access Structures | 10.36 |
| Floor Area Exclusions for Sites in a Designated Flood Plain in an R District | 10.17 |

| Regulations | Section |
|---|---------|
| Floor Area Exclusions for Zero Emissions Mechanical Equipment in Residential Buildings of 3 Storeys or Less | 10.18 |
| Floor Area Increase for Low Operational Cost Housing | 10.19 |
| Land not Abutting a Street | 10.25 |
| Landscape Setbacks in an M, I or CD-1 District | 10.7 |
| Living Accommodation Below Finished Grade | 10.20 |
| Mass Timber Building | 10.22 |
| Mezzanine | 10.35 |
| Mural | 10.30 |
| Nuclear Weapons Prohibition | 10.32 |
| Number of Building on Site | 10.34 |
| Principal Pedestrian Access | 10.21 |
| Projections into Yards | 10.8 |
| Relocation of a Building | 10.23 |
| Shallow Site in an RT District, or the C-1 District | 10.5 |
| Site Coverage for Buildings | 10.3 |
| Site Frontage Determination | 10.26 |
| Site with Building Lines | 10.24 |
| Vehicles on a Site | 10.27 |

| Regulations | Section |
|------------------------|---------|
| Zero Emission Building | 10.33 |

10.1 Building Height

- 10.1.1 The Director of Planning may permit the following items to exceed the maximum building height otherwise permitted in this by-law if, except for the items set out in sections 10.1.1(d), 10.1.1(f), 10.1.1(g), 10.1.1(h) they do not in total cover more than 10% of the roof area on which they are located as viewed from directly above, and if the Director of Planning considers the impact on building placement, massing, views, overlook, shadowing and noise:
 - (a) architectural features, if no additional floor area is created;
 - (b) mechanical equipment, including elevator machine rooms, and any related screening materials that the Director of Planning considers appropriate to reduce visual impacts;
 - (c) chimneys;
 - (d) roof mounted energy technologies, zero-emission mechanical equipment, and access and infrastructure required to maintain green roofs or urban agriculture;
 - (e) venting skylights and opening clerestory windows designed to reduce energy consumption or improve natural light and ventilation;
 - (f) roof-top access structures to private or common outdoor amenity space that do not exceed a height of 3.6 m;
 - (g) common roof-top amenity structures, contiguous with common outdoor amenity spaces, that do not exceed a height of 3.6 m;
 - (h) any required guards, if the Director of Planning considers the guard materials to be appropriate to reduce visual impacts; and
 - (i) items similar to any of the above.
- 10.1.2 For any building that exceeds 30.5 m in height, the Development Permit Board may permit a decorative roof to exceed the maximum building height otherwise permitted in this by-law, if:
 - (a) the Development Permit Board is satisfied that the roof enhances the overall appearance of the building and appropriately integrates mechanical appurtenances;
 - (b) the roof does not add to the floor area otherwise permitted; and
 - (c) the Development Permit Board considers all applicable Council policies and guidelines.
- 10.1.3 For residential buildings of 3 storeys or less, an additional 0.15 m in height is permitted if the roof contains at least 0.35 m of insulation.

10.2 Acoustics

10.2.1 In a district with an N suffix, or in the C-1, C-2, C-5, C-5A, C-6, C-7, C-8, FC-2, IC-3, MC-1, MC-2, RM-5A, RM-5B, RM-5C, RM-5D, RM-6, RR-2A, RR-2B, RR-2C, RR-3A, or RR-3B districts or a CD-1 district, unless otherwise specified in the district schedule, a development permit application for any dwelling use

must include evidence in the form of a report and recommendations prepared by a registered professional acoustical engineer, demonstrating that the noise levels in those portions of the dwelling units listed below do not exceed the noise levels expressed in decibels set opposite such portions of the dwelling units, and for the purposes of this section 10.2, the noise level is the A-weighted 24-hour equivalent (Leq) sound level and will be defined simply as the noise level in decibels.

| Portions of dwelling units | Noise levels |
|----------------------------------|--------------|
| Bedrooms | 35 decibels |
| Living, dining, recreation rooms | 40 decibels |
| Kitchen, bathrooms, hallways | 45 decibels |

10.3 Site Coverage for Buildings

10.3.1 Site coverage for buildings is measured using the projected area of the outside of the outermost walls of all buildings and includes carports, but excludes steps, eaves, balconies and decks.

10.4 Corner Site in Certain Districts

- 10.4.1 Development on a corner site in an RA or RT district, the C-1 district, or as required in other districts, that has a site at its rear that fronts on the flanking street, with or without the intervention of a lane, must provide:
 - (a) for the principal building, a setback from the flanking street of a distance at least half of the depth of the required front yard of the site at its rear, but that setback need not exceed the greater of 3.7 m or the minimum side yard of the applicable district schedule, or result in the reduction of the building width on the corner site to less than 7.9 m provided that the minimum side yards of the applicable district schedule are provided; and
 - (b) for any accessory building, a setback of 7.3 m from the flanking street or as otherwise approved by the Director of Planning.

10.5 Shallow Site in an RT District, or the C-1 District

- 10.5.1 For development on a site that is less than 36.6 m deep in an RT district, or the C-1 district:
 - (a) the front yard depth may be reduced by up to 20% of the average depth of the site, except that the front yard depth must not be less than 5.5 m; and
 - (b) the rear yard depth may be reduced by up to 30% of the average depth of the site, except that the rear yard depth must not be less than 8.2 m or, where the rear of a site abuts a lane, 8.2 m less the distance between the rear property line and the ultimate centre line of the lane.

10.6 Double Fronting Site

10.6.1 The building placement and design of all buildings on a double fronting site located in any district, other than an M or I district, requires the approval of the Director of Planning.

10.7 Landscape Setbacks in an M, I or CD-1 District

- 10.7.1 Development in an M, I or CD-1 district where the site abuts any portion of the streets, lanes or other areas set forth in **Schedule C** to this by-law, is subject to the following:
 - (a) a setback must be provided and maintained at a depth as set forth in Schedule C;
 - (b) no building or structure of any kind, or area for manoeuvring aisles, parking, loading or any other like purpose, is permitted within the setback area;
 - (c) except as provided for elsewhere in this section 10.7, the setback area must be fully graded and landscaped with trees, shrubs and lawn to the satisfaction of the Director of Planning; and
 - (d) the following may be permitted within the landscaped setback area by the Director of Planning:
 - (i) statuary, fountains and other objects of art,
 - (ii) open ornamental fences if necessary for the protection and preservation of landscaping or permitted objects of art, and
 - (iii) walks or driveways that, in the opinion of the Director of Planning, may be required to provide direct access to any building or use on the site.

10.8 Projections into Yards

- 10.8.1 The following features are permitted in any required yard:
 - (a) steps, except that no steps are permitted in any side yard except an exterior side yard;
 - (b) eaves, gutters, sills and chimneys or other similar features as determined by the Director of Planning, if they do not project more than 1.0 m into a required yard, measured horizontally, except that they must not be less than 0.7 m from a side property line;
 - (c) balconies on multiple dwellings, if:
 - (i) they do not project more than 1.8 m into a required yard and are no less than 2.1 m from an interior side property line, and
 - (ii) the safety railing does not extend more than 1.07 m above the floor of the balcony,
 - except that in the R1-1 district, this section **10.8.1(c)** only applies to multiple dwellings that are zero emission buildings;
 - (d) canopies, if:
 - (i) they are cantilevered,

- (ii) they do not project more than 1.2 m measured at right angles to the face of the building, and
- (iii) they are not located less than 0.3 m, measured horizontally, from any window of a habitable room where any part of such window is located below the level of the canopy;
- (e) bay windows, if:
 - (i) they do not project more than 0.54 m into a required yard,
 - (ii) the bottom outside edge of the bay is at least 0.3 m above the floor level, and
 - (iii) the area contained within the bay window projection is not used for any purpose other than to provide light and ventilation;
- (f) building projections, including shading devices, eaves, and overhangs, if:
 - (i) they are, in the opinion of the Director of Planning, suitably designed and located in a position that provides solar rejection,
 - (ii) they are cantilevered, and
 - (iii) they do not project more than 1.5 m measured at right angles to the face of the building;
- (g) demountable green walls, if:
 - (i) they do not project more than 254 mm into a required yard,
 - (ii) they comply with Building By-law requirements, and
 - (iii) they are, in the opinion of the Director of Planning, suitably designed and located to contribute to sustainable design performance; and
- (h) any other features that, in the opinion of the Director of Planning, are similar to any of the features listed above.
- 10.8.2 The following additional features may project into rear yards only:
 - (a) open fire escapes; and
 - (b) any other features that, in the opinion of the Director of Planning, are similar to any of the features listed above.
- 10.8.3 Entries, porches and verandahs complying with the regulations in the applicable district schedule may project up to 1.8 m into a required front yard.

10.9 Floor Area Exclusions

10.9.1 Floor area excluded from a computation of floor space ratio pursuant to this by-law must not be put to any use other than that which justified the exclusion.

10.10 Fence

- 10.10.1 For the purposes of this section **10.10**, the term "fence" includes arbors, archways, boundary fences, gates, pergolas, screens, trellises, walls and similar structures.
- 10.10.2 Height must be measured from any point on the ground level of the site at the structure or fence line.
- 10.10.3 A fence or similar structure is permitted in a required yard or on the boundaries of a required yard if it does not exceed 1.9 m in height.
- 10.10.4 Despite section 10.10.3, a fence or similar structure is permitted in a required front yard or on the boundaries of a required front yard located in the C-1 district or any R district if it does not exceed 1.2 m in height.
- 10.10.5 Where a fence is erected or placed above a common boundary retaining wall or within 1.0 m of a common boundary retaining wall, the maximum permitted height will be reduced by half of the height of the retaining wall.
- 10.10.6 The Director of Planning may permit a fence or similar structure that does not comply with sections 10.10.3, 10.10.4, and 10.10.5, however, in the case of a variation of the height limitations of this section 10.10, the Director of Planning must first notify such property owners as the Director of Planning deems necessary.

10.11 Character House

- 10.11.1 Where a character house is retained, the Director of Planning may vary the regulations in the applicable district schedule, other than uses or floor space ratio, if the Director of Planning considers the intent of the applicable district schedule and all applicable Council policies and guidelines.
- 10.11.2 Computation of floor area for a character house may exclude:
 - (a) existing covered porches that:
 - in the opinion of the Director of Planning, are original to the character house,
 - (ii) face a street, and
 - (iii) are open or protected by guards that do not exceed the required minimum height;
 - (b) areas of undeveloped floors with a ceiling height or height to the underside of joists of less than 2.0 m located below the floors of covered porches complying with section 10.11.2(a);
 - (c) floor areas under sloping roofs with a pitch of at least 7:12 if:
 - (i) the vertical distance from the floor to any part of the ceiling is 2.3 m or less, and
 - (ii) the ceiling attaches directly to the underside of the sloping roof rafter and follows its slope; and

(d) floors used for off-street parking, not exceeding 6.7 m in length, located in an infill building in combination with a retained character house, to a maximum of 42 m².

10.12 Daylight Access and Angle Controls Exclusions

- 10.12.1 The following features are excluded from daylight access and angle controls regulations:
 - (a) steps;
 - (b) eaves, gutters, sills and chimneys;
 - (c) open balconies, if:
 - (i) they do not project more than 1.8 m into the area controlled by daylight angles,
 - (ii) the safety railing does not extend more than 1.07 m above the floor of the balcony, and
 - (iii) any privacy screens consist of clear or partially obscure glazing that allows for the passage of daylight;
 - (d) canopies over entrances to buildings, subject to the same conditions as set out in section 10.8.1(d);
 - (e) safety railings that do not exceed 1.07 m in height;
 - (f) bay windows, if:
 - (i) they do not project more than 0.54 m into the area controlled by daylight angle, and
 - (ii) the bottom outside edge of the bay is at least 0.3 m above the floor level; and
 - (g) any other features, including vent shafts or mechanical equipment that, in the opinion of the Director of Planning, are similar to any of the features listed above

10.13 Development in Yards

- 10.13.1 No building or development is permitted in any required yard, except as otherwise provided for by this by-law or the Parking By-law.
- 10.13.2 No portion of required yard or required open space for any development may be provided from any yard or open space already required for any other development.
- 10.13.3 No development is permitted beneath the normal finished grades of a required yard without the prior approval of the Director of Planning who must consider:
 - (a) the impact on the amenity in the neighbourhood;
 - (b) the adjoining topography; and
 - (c) the design treatment of the open portions of the site,

- and must be satisfied that the proposed development is unlikely to adversely affect the possible widening or future development of streets and lanes.
- 10.13.4 No accessory building may be located less than 6.0 m from the ultimate rear property line of any site that adjoins, without the intervention of a lane, the front or side yards of a site in an R district, except that the Director of Planning may approve a lesser distance if, in the Director of Planning's opinion, no unduly adverse impact on adjoining sites is likely to be created.

10.14 Demolition of a Building

- 10.14.1 Except as exempted by the provisions of **Section 4** of this by-law, no person may carry out any construction, engineering or other operation in, on, over or under any land that will result in the demolition of a building without first obtaining a development permit for the demolition from the Director of Planning.
- 10.14.2 Except as set out in section 10.14.3, where development necessitates the demolition of existing residential rental accommodation, no development permit will be issued for the demolition unless and until a development permit for the new development has been issued, and the development permit for the new development will not be issued unless and until all building permits for the new development and a building permit for the demolition are issuable.
- 10.14.3 The following cases of residential rental accommodation are exempted from the provisions of section 10.14.2:
 - (a) where located in the RA-1 district, or any M or I district;
 - (b) where located in a building damaged or destroyed by fire to the extent of 60% or more of its value above the foundations, as determined by the City Building Inspector;
 - (c) where located above a commercial use and where the residential rental accommodation does not predominate in terms of floor space;
 - (d) where located in a building deemed by the City Building Inspector to be beyond re-use or rehabilitation for residential purposes;
 - (e) where located in a building deemed by the City Building Inspector to be appropriate for demolition because of hazard to public health or safety;
 - (f) where located in a multiple dwelling in which units are individually owned in accordance with the Strata Property Act (British Columbia) and no fewer than 75% of them are owner-occupied;
 - (g) where located in a multiple dwelling consisting of a co-operative tenure established prior to legislation permitting condominium ownership; and
 - (h) where located in a building deemed by Council to be appropriate for demolition because the premises are a nuisance.
- 10.14.4 Except as set out in sections 10.14.6, 10.14.7 and 10.14.8, where development necessitates the demolition of:

- (a) a building listed on the Heritage Register; or
- (b) a residential building located in the R1-1 or First Shaughnessy districts,

no development permit will be issued for the demolition unless the Director of Planning is satisfied that all applicable Council policies and guidelines have been met, and until a development permit for the new development has been issued, and the development permit for the new development will not be issued unless and until all building permits for the new development and a building permit for the demolition are issuable.

- 10.14.5 Except as provided in sections 10.14.6 and 10.14.7, where development necessitates demolition of a building listed in the Heritage Register as an "A" Evaluation Group heritage building and located in the RM-5, RM-5A, RM-5B, RM-5C, RM-5D, RM-6 or Downtown districts, a development permit will not be issued for the new development unless the applicant has complied with the provisions of section 10.14.4, except that the Director of Planning may also require that the applicant submit a calculation of density bonus to the City, to the satisfaction of the Director of Planning, before a development permit may be issued.
- 10.14.6 A building deemed by the City Building Inspector to be appropriate for demolition because of hazards to public health or safety is exempt from the provisions of sections 10.14.4 and 10.14.5.
- 10.14.7 A building deemed by Council to be appropriate for demolition because the premises are a nuisance is exempt from the provisions of sections 10.14.4 and 10.14.5.
- 10.14.8 A building that is a single detached house, single detached house with secondary suite, or duplex located in the R1-1 or First Shaughnessy districts, which is not listed on the Heritage Register, and for which a building permit has been issued to demolish by deconstruction, is exempt from the provisions of section 10.14.4.

10.15 Floor Area Exclusions for Exterior Wall Thickness

- 10.15.1 For residential buildings not exceeding 7 storeys in building height, computation of floor area must exclude 2% of the total area in buildings of 3 storeys or less if the majority of the exterior wall space contain at least 175 mm of thermal insulation in total thickness, or 1% of total area in buildings of 4 to 6 storeys where the majority of exterior wall space contain at least 100 mm of thermal insulation in total thickness.
- 10.15.2 The Director of Planning may exclude an area equal to the area occupied by the insulation thickness that exceeds the applicable thermal performance value for exterior walls in the Building By-law, as verified by a building envelope professional, to a maximum exclusion of 330 mm of thickness for buildings of 6 storeys or less, and a maximum exclusion of 179 mm of thickness for all other buildings.
- 10.15.3 Computation of floor area must exclude an area equal to the area occupied by a rain screen system in a wall that exceeds 203 mm in thickness, as verified by a building envelope professional, to a maximum exclusion of 152 mm of thickness, except that this exclusion does not apply to laneway houses or to single detached houses or duplexes of 3 storeys or less with or without a secondary suite.

10.16 Floor Area Exclusions for Kitchen Exhaust Shafts

10.16.1 In buildings with commercial, retail or service use at grade, computation of floor area may exclude the area occupied by interior commercial kitchen exhaust shafts, to a maximum exclusion of 3.7 m² for each floor above the commercial, retail or service use.

10.17 Floor Area Exclusions for Sites in a Designated Flood Plain in an R District

10.17.1 The Director of Planning may exclude floors located at or below finished grade with a ceiling height that does not exceed 1.5 m from the computation of floor area, in order to achieve flood construction levels on sites located in a designated flood plain in an R district.

10.18 Floor Area Exclusions for Zero Emissions Mechanical Equipment in Residential Buildings of 3 Storeys or Less

10.18.1 For residential buildings of 3 storeys or less, the Director of Planning may exclude up to 2.3 m² per dwelling unit from the computation of floor area to accommodate zero emissions mechanical equipment for heating or hot water, except where an application is made for any similar exclusion under the provisions of a district schedule.

10.19 Floor Area Increase for Low Operational Cost Housing

10.19.1 Despite the maximum permitted floor area regulation in any district schedule, the Director of Planning may approve an addition of up to 5% of the floor space ratio for low operational cost housing containing 6 or more dwelling units, excluding sites that contain rental housing units in the RM-3 district, if the Director of Planning considers all applicable Council policies and guidelines, except that this section 10.19 does not apply to applications made after December 31, 2025.

10.20 Living Accommodation Below Finished Grade

- 10.20.1 In the case of multiple dwellings:
 - (a) living accommodation may be located below finished grade provided the floor is no more than 0.8 m below the finished grade of the adjoining ground, except that the Director of Planning may increase this dimension to 1.2 m subject to applicable Council policies and guidelines; and
 - (b) where existing utility, recreational or storage areas are located below finished grade, a minimum of 20% of the floor area below finished grade must be retained for such uses, except that the Director of Planning may allow a lesser amount if the Director of Planning is satisfied that adequate utility, recreational and storage space is provided elsewhere in the building.
- 10.20.2 Storage rooms are excluded from the provisions of section 10.20.1.
- 10.20.3 In the case of a single detached house, single detached house with secondary suite, duplex with secondary suite, or duplex with lock-off unit:

- (a) a secondary suite, lock-off unit or bedroom may be located in a basement; and
- (b) no portion of a living room, kitchen, dining room or bedroom may be located 1.2 m or more below the finished grade of the adjoining ground.
- 10.20.4 In the case of a single detached house or a single detached house with secondary suite existing prior to June 23, 2020, a secondary suite, lock-off unit or bedroom may be located in a cellar, if the cellar is no more than 1.83 m below the average finished grade.

10.21 Principal Pedestrian Access

10.21.1 Except in the case of an approval pursuant to section **10.25**, the principal pedestrian access to every principal building and separate use must be directly from a street.

10.22 Mass Timber Building

- 10.22.1 For a mass timber building that is 7 storeys or more, the maximum building height is the maximum building height set out in the applicable district schedule, plus an additional 10%, except that this section shall not apply to a CD-1 district.
- 10.22.2 For a mass timber building that is 7 storeys or more, the Director of Planning may vary the yards, setbacks, site coverage, building depth and external design regulations in the applicable district schedule, if the Director of Planning considers the intent of the district schedule and all applicable Council policies and guidelines.

10.23 Relocation of a Building

- 10.23.1 Where an existing building is:
 - (a) relocated onto a different site; or
 - (b) located elsewhere within the same site,

it must conform with all the regulations of the district in which it is located.

10.24 Site with Building Lines

- 10.24.1 Where a building line has been established pursuant to section **8.1** of this by-law, the following measurements and calculations will be made using the building line instead of the site boundaries:
 - (a) width or depth of a required yard;
 - (b) depth of required setbacks for pump islands and canopies in gasoline station full serve and gasoline station split island; and
 - (c) depth of a site for the purpose of yard reductions pursuant to section 10.5.

10.25 Land not Abutting a Street

10.25.1 Where an area of land does not abut a street and therefore is not defined as a site, development may be permitted by the Director of Planning if, in the Director of Planning's opinion, the land is, or is likely to be, satisfactorily provided with the public utilities and services necessary for the development.

10.26 Site Frontage Determination

- 10.26.1 The frontage of any site having more than 1 boundary on a street is:
 - (a) where street boundary lengths are equal, as determined by the Director of Planning;
 - (b) in the case of a corner site, the shortest boundary abutting on a street, or as otherwise determined by the Director of Planning; and
 - (c) where a site is composed of more than 1 lot, the shortest boundary abutting on a street, or as otherwise determined by the Director of Planning.

10.27 Vehicles on a Site

10.27.1 Where a provision of the Parking By-law prescribes a maximum number of off-street parking spaces for a site, no person may park or place, or permit to be parked or placed, a greater number of vehicles on that site than the maximum number of off-street parking spaces prescribed, except that this section 10.27 does not apply to businesses licensed for the sale or rental of motor vehicles.

10.28 Boats, Vehicles, Equipment or Materials in Residential and Commercial Districts

- 10.28.1 No boat, boat trailer, truck, bus or similar vehicle may be placed or parked on any site in an R district except for the following:
 - (a) 1 truck with a registered gross vehicle weight not exceeding 4,550 kg;
 - (b) 1 boat not exceeding 4.9 m in length, together with its accessory boat trailer;
 - (c) trucks temporarily involved in servicing the premises; or
 - (d) such boats or vehicles as may be approved by the Director of Planning, if the Director of Planning is satisfied that they will not have an unduly detrimental impact on the site or adjacent properties.
- 10.28.2 No equipment or materials may be stored in an R or C district unless:
 - (a) otherwise permitted by section 11.8.5 of this by-law or as an accessory use pursuant to this by-law;
 - (b) temporarily required for the construction, repair, servicing or maintenance of the premises; or
 - (c) approved by the Director of Planning, if the Director of Planning is satisfied that they will not have an unduly detrimental impact on the site or adjacent properties.

10.29 Animals and Birds

- 10.29.1 Buildings or runs for the shelter or accommodation of animals or birds in any district except RA-1 must be at least 9.1 m from any dwelling and 18.3 m from the front line of the site and, as accessory buildings, must conform with all other applicable provisions of this by-law.
- 10.29.2 Despite section 10.29.1, a building or other enclosure for keeping 1 or more hens:
 - (a) must not exceed 9.2 m² in floor area;
 - (b) must not exceed 2.0 m in building height;
 - (c) must be at least 3.0 m from any door or window of any dwelling;
 - (d) must be located only in a rear yard or a side yard;
 - (e) may be anywhere in a rear yard;
 - (f) must, on a corner flanking lot, be at least the greater of a distance equal to:
 - (i) the existing setback of the principal building, and
 - (ii) the required setback for a principal building under this by-law,
 - from the property line adjacent to the flanking street;
 - (g) must be at grade level;
 - (h) must be at least 1.0 m from any property line; and
 - (i) may be located only in the RA, R1, RT, RM, FM, and First Shaughnessy districts.

10.30 Mural

10.30.1 The Director of Planning may permit a mural in any district, if the Director of Planning considers all applicable Council policies and guidelines and the submission of any advisory group, property owner or tenant.

10.31 Antennae

- 10.31.1 Except as exempted by the provisions of section **4.8.1(o)** of this by-law, no person may erect an antenna, including a satellite dish, without first obtaining a development permit from the Director of Planning.
- 10.31.2 The Director of Planning may permit in any district, antennae including satellite dishes used for the transmission or reception of radio, television, satellite, microwave or related communications together with related masts, mechanical equipment and mechanical rooms, whether or not they are ancillary to the principal use on the site, and may permit such antennae at a greater height than otherwise permitted by this by-law if:

- (a) the Director of Planning is satisfied the antennae will not have an unduly detrimental impact on the site or adjacent properties, having particular regard to visual impact; and
- (b) before granting approval the Director of Planning notifies such adjacent property owners or persons the Director of Planning deems necessary.

10.32 Nuclear Weapons Prohibition

10.32.1 No person may use or occupy land and no development permit will be issued for the manufacture, distribution or storage of a nuclear weapon or any component thereof.

10.33 Zero Emission Building

- 10.33.1 For a zero emission building with 1 to 8 dwelling units in an RA, R1 or RT district:
 - (a) the permitted building height is increased by 0.6 m;
 - (b) the permitted building depth is increased by 0.6 m;
 - (c) the required rear yard is decreased by 0.6 m;
 - (d) the required building separation is decreased by 0.6 m;
 - (e) the computation of floor area must exclude 19% of the permitted floor area except that this exclusion does not apply if:
 - (i) an exclusion is provided under section 10.15 or 10.33.3,
 - (ii) a floor area increase is provided under section 10.19.1,
 - (iii) the zero emission building is a single detached house, a single detached house with secondary suite, an infill single detached house, a duplex, a duplex with secondary suite, a multiple conversion dwelling with 2 units or an infill duplex, with a floor area that exceeds 465 m², or
 - (iv) the application is made after December 31, 2025; and
 - (f) if the Director of Planning first considers the intent of the applicable district schedule and all applicable Council policies and guidelines, the Director of Planning may vary the external design regulations in the applicable district schedule to accommodate building features designed to reduce energy consumption.
- 10.33.2 For any building not included in section 10.33.1, the Director of Planning may vary any height, yard, or building depth regulation by a maximum of 1.25 m to accommodate building features designed to reduce energy consumption in a zero emission building, if the Director of Planning considers the intent of the applicable district schedule and all applicable Council policies and guidelines.
- 10.33.3 The Director of Planning may exclude from the computation of floor area any floor area occupied by heat recovery ventilators and connected shafts in a zero emission building that exceeds the floor area required

in order for these features to meet the requirements of the Building By-law, to a maximum exclusion of 2% of permitted floor area.

10.34 Number of Buildings on Site

10.34.1 No more than 1 principal building may be placed on any 1 site unless otherwise permitted in this by-law.

10.35 Mezzanine

- 10.35.1 A mezzanine is not counted as a storey if the mezzanine covers no more than 40% of the horizontal plane separating the mezzanine from the floor space below.
- 10.35.2 Despite section **10.35.1**, if a mezzanine larger than 40% is required to meet the floor area regulations for uses on the ground floor in an I district, the Director of Planning may determine that the mezzanine is not to be counted as a storey.

10.36 Floor Area Exclusions for Roof-Top Access Structures

10.36.1 Despite the computation of floor area regulations in any district schedule, the computation of floor area must exclude the area of roof-top access structures, including open or enclosed stairways or elevators, at the roof level only, if they provide access to private or common outdoor amenity space.

Section 11

Use-Specific Regulations

Whenever any of the following uses are permitted in any district pursuant to any provisions of this by-law, the following additional regulations apply unless otherwise specified.

The index below is provided for convenience only and does not form part of this by-law.

Index

| | Section |
|-----------------------------------|---------|
| Adult Datail Ctara | |
| Adult Retail Store | 11.8.10 |
| Arts and Culture Event | 11.2.2 |
| Bed and Breakfast Accommodation | 11.9.2 |
| Bingo Hall | 11.2.3 |
| Body-Rub Parlour | 11.9.3 |
| Cannabis Store | 11.8.6 |
| Casino | 11.2.3 |
| Church | 11.4.4 |
| Community Care Facility - Class B | 11.4.1 |
| Dwelling Unit | 11.3.1 |
| Farmers' Market | 11.8.1 |
| Freehold Rowhouse | 11.3.7 |
| Gasoline Station - Full Serve | 11.8.5 |
| Gasoline Station - Split Island | 11.8.5 |
| Group Residence | 11.4.1 |
| Homecraft | 11.13.1 |
| Hospital | 11.4.2 |
| Housekeeping Unit | 11.13.2 |
| Laneway House | 11.3.8 |
| Liquor Store | 11.8.7 |
| Live-Work Use | 11.13.4 |
| Lock-Off Unit | 11.3.3 |
| Lounge | 11.13.5 |

| Regulations | Section |
|---|---------|
| Marine Terminal or Berth | 11.10.1 |
| Micro Dwelling | 11.3.2 |
| Mini-Storage Warehouse | 11.10.2 |
| Neighbourhood Grocery Store | 11.8.2 |
| Pawnshop | 11.8.8 |
| Public Bike Share | 11.8.4 |
| Residential Unit associated with and forming an integral part of an Artist Studio | 11.3.5 |
| Retailing Used Merchandise | 11.8.9 |
| Riding Ring | 11.2.1 |
| School - Elementary or Secondary | 11.4.3 |
| Secondary Suite | 11.3.3 |
| Secondhand Store | 11.8.8 |
| Seniors Supportive or Assisted Housing | 11.3.6 |
| Short Term Rental Accommodation | 11.9.1 |
| Sleeping Unit | 11.13.3 |
| Small-Scale Pharmacy | 11.8.3 |
| Temporary Modular Housing | 11.3.4 |
| Temporary Sales Office | 11.6.1 |
| Urban Farm - Class A | 11.1.1 |
| Urban Farm - Class B | 11.1.2 |
| Wedding Chapel | 11.9.4 |
| Wine on Shelf | 11.8.11 |

11.1 Agricultural Uses

11.1.1 Urban Farm - Class A

- 11.1.1.1 The planting area must not exceed 325 m² on any single parcel unless the primary use of the parcel is park or playground, or institutional, in which case the Director of Planning may permit an increase in planting area to a maximum of 7,000 m².
- 11.1.1.2 If 2 or more parcels are operated jointly as an urban farm class A, the combined planting area for all parcels must not exceed 7,000 m².
- 11.1.1.3 No on-site processing of fruits and vegetables or manufacturing of food products is permitted.
- 11.1.1.4 No mechanical equipment may be used other than that designed for household use, including lawnmowers, rototillers, garden hoses and pruners.
- 11.1.1.5 Herbicides and pesticides may not be used on the site.
- 11.1.1.6 No on-site sales are permitted, unless the primary use of the parcel is institutional.
- 11.1.1.7 No urban farm class A operated on a single parcel may generate revenue exceeding \$9,999 in any calendar year, unless the primary use of the parcel is park or playground, or institutional.
- 11.1.1.8 If an urban farm class A is operated, in whole or in part, by a person other than an owner or full-time resident of the parcel, the planting area must be subject to a lease authorizing the operation of the farm.
- 11.1.1.9 No offensive noise, odour, light, smoke, or vibration or other objectionable impact may be produced.
- 11.1.1.10 No mechanical equipment may be stored outside.
- 11.1.1.11 Any development permit or waiver of a development permit for an urban farm class A is time limited to 1 year.

11.1.2 Urban Farm - Class B

- 11.1.2.1 The planting area for a single parcel or the combined planting area for all parcels operated jointly as an urban farm class B, may not exceed 7,000 m², unless relaxed by the Director of Planning due to unnecessary hardship associated with the location, shape or size of the parcel or parcels.
- 11.1.2.2 If located within 30.0 m of a dwelling use, no mechanical equipment may be used other than that designed for household use including lawnmowers, rototillers, garden hoses and pruners.
- 11.1.2.3 Herbicides and pesticides may not be used on the site.
- 11.1.2.4 No offensive noise, odour, light, smoke, or vibration or other objectionable impact may be produced.

- 11.1.2.5 If an urban farm class B is operated, in whole or in part, by a person other than an owner or full-time resident of the parcel during the farm operation, the planting area must be subject to a lease authorizing the operation of the farm.
- 11.1.2.6 Any development permit for an urban farm class B is time limited to 1 year.

11.2 Cultural and Recreational Uses

11.2.1 Riding Ring

- 11.2.1.1 No riding ring may be used for the sale of horses or other animals, whether by auction or otherwise.
- 11.2.1.2 Before granting a development permit, the Director of Planning must have regard to the size, siting and location of the proposed development, the type and hours of operation, whether operated privately or open to the public with or without payment, generation of traffic, parking facilities and any impact upon adjacent property and the amenity of the neighbourhood, and must notify such owners of adjoining property as the Director of Planning deems necessary.

11.2.2 Arts and Culture Event

11.2.2.1 An arts and culture event is not permitted in a dwelling unit.

11.2.3 Casino and Bingo Halls

- 11.2.3.1 Wherever the words "commercial", "commercial uses", "social, recreational and cultural" and "cultural and recreational uses" appear in this by-law or any other by-law passed pursuant to this by-law, such permitted uses must not include a casino class 1 or a bingo hall unless otherwise specifically permitted by this by-law or any other by-law passed pursuant to this by-law.
- 11.2.3.2 No person may use or occupy land for the purpose of, and no development permit will be issued for, a casino class 2 except as expressly permitted under this by-law.

11.3 Dwelling Uses

11.3.1 Dwelling Unit

- 11.3.1.1 Except when used for short term rental accommodation, no dwelling unit may be used or occupied by more than 1 family, but it may be used to keep a maximum of 2 boarders or lodgers, or a maximum of 5 foster or 8 daycare children.
- 11.3.1.2 Subject to the provisions of section 11.3.1.7, the floor area of each:
 - (a) dwelling unit, except for a lock-off unit, must be at least 37 m²; and
 - (b) lock-off unit must be at least 26 m²,

measured from the inside of all outer walls, except that if the Director of Planning is satisfied that the design and location of the unit provides satisfactory living accommodation with regard to the type of occupancy proposed, the Director of Planning may reduce the required floor area to a minimum of 29.7 m² for dwelling units except lock-off units and 19 m² for lock-off units.

- 11.3.1.3 The maximum floor area of a lock-off unit is 29.7 m².
- 11.3.1.4 There must be at least 1 complete bathroom unit, comprising 1 water closet, 1 hand wash basin and 1 bathtub or shower, contained within each dwelling unit.
- 11.3.1.5 There must not be more than 1 kitchen contained within a dwelling unit.
- 11.3.1.6 All rooms of a dwelling unit must remain accessible from within that dwelling unit.
- 11.3.1.7 No person may use or permit to be used any dwelling unit for a period of less than 30 days unless such unit forms part of a hotel, or is used for bed and breakfast accommodation or short term rental accommodation.
- 11.3.1.8 The minimum requirements regarding floor area in section 11.3.1.2 do not apply to the conversion or demolition of a room designated under the Single Room Accommodation By-law, if the conversion or demolition adds bathroom and cooking facilities to the designated room.
- 11.3.1.9 The minimum requirements regarding floor area in section **11.3.1.2** do not apply to a dwelling unit contained in temporary modular housing.

11.3.2 Micro Dwelling

- 11.3.2.1 A micro dwelling must be part of a development that has a covenant or housing agreement registered against title restricting its use to secured market rental housing or social housing for the longer of 60 years or the life of the building.
- 11.3.2.2 The floor area of a micro dwelling must be at least 29.7 m², except that the Director of Planning or the Development Permit Board may decrease the permitted floor area of a micro dwelling to a minimum of 23.2 m² if:
 - (a) the Director of Planning or the Development Permit Board considers all applicable Council policies and guidelines; and
 - (b) the micro dwelling is part of a development that has a covenant or housing agreement registered against title restricting its use to secured market rental housing or social housing for the longer of 60 years or the life of the building.
- 11.3.2.3 A micro dwelling is only permitted in:
 - (a) the area of the FC-1 district north of National Avenue;

- (b) the area of the RT-3 and RM-3A districts located north of Venables Street, Malkin Avenue and Prior Street, south of Hastings Street, east of Gore Avenue and west of Clark Drive;
- (c) the HA-1 and HA-1A districts;
- (d) the HA-2 district:
- (e) the Downtown Eastside Oppenheimer district;
- (f) the area of the Downtown district denoted as C-2 on Map 1: Sub-Area 1 Main/Hastings of the Downtown Official Development Plan;
- (g) the FC-2 district; and
- (h) the area of the IC-3 district north of East 2nd Avenue.
- 11.3.2.4 No more than 1 person may occupy a micro dwelling.

11.3.3 Lock-Off Unit and Secondary Suite

- 11.3.3.1 Lock-off units and secondary suites must include at least 1 complete bathroom unit, comprising 1 water closet, 1 hand wash basin, and 1 bathtub or shower.
- 11.3.3.2 Lock-off units and secondary suites may not include more than 1 kitchen.

11.3.4 Temporary Modular Housing

- 11.3.4.1 Temporary modular housing must be used as social housing.
- 11.3.4.2 Before granting a development permit for temporary modular housing, the Director of Planning must:
 - (a) be satisfied that the landscaping and open space provision is appropriate for the size and nature of the development;
 - (b) consider the impact on the liveability of neighbouring residents;
 - (c) notify adjacent property owners and any others that Director of Planning deems necessary; and
 - (d) consider all applicable Council policies and guidelines.
- 11.3.4.3 A development permit for temporary modular housing must be limited in time to a maximum of 5 years, unless otherwise extended in writing for up to an additional 5 years by the Director of Planning.

11.3.5 Residential Unit associated with and forming an integral part of an Artist Studio

11.3.5.1 Where an artist studio is combined with a residential unit, the studio may only be used by the individuals residing in the residential unit associated with and forming an integral part of the artist studio.

11.3.5.2 The total minimum and maximum size of an artist studio when combined with a residential unit associated with and forming an integral part of an artist studio is 47 m² and 500 m², respectively.

11.3.6 Seniors Supportive or Assisted Housing

- 11.3.6.1 Before granting a development permit, the Director of Planning must:
 - (a) be satisfied that the landscaping and open space provision is appropriate for the size and nature of the development;
 - (b) be satisfied the site is suitable for the proposed facility, and must consider:
 - (i) the overall character of the development within the neighbourhood context,
 - (ii) the impact of the provision and location of off-street parking and loading on the amenity of the neighbourhood, and
 - (iii) the nature of the proposed facility in terms of service provided and the number of residents;
 - (c) notify adjacent property owners and any others that the Director of Planning deems necessary; and
 - (d) consider all applicable Council policies and guidelines.
- 11.3.6.2 In addition to the requirements of section 11.3.6.1, before granting a development permit for the conversion of an existing building to seniors supportive or assisted housing, the Director of Planning must also be satisfied that the building is suitable for the conversion, and must consider:
 - (a) the size of the site and the building; and
 - (b) the proximity of adjacent buildings.
- 11.3.6.3 The Director of Planning may vary any of the requirements of the applicable district schedule, other than permitted floor space ratio, in order to facilitate a seniors supportive or assisted housing development, if the Director of Planning has regard to the considerations in sections 11.3.6.1 and 11.3.6.2.
- 11.3.6.4 All residential units must contain a 3-piece bathroom.
- 11.3.6.5 All seniors supportive or assisted housing must provide meal service and 24-hour on-site emergency response assistance.
- 11.3.6.6 For the purposes of calculating floor space ratio, common areas, such as the communal dining room and lounges, are included in floor area, except that any floor area for common space that exceeds 4 m² per unit, may be excluded to a maximum of 10% of permitted floor area.

11.3.7 Freehold Rowhouse

11.3.7.1 Computation of floor area, floor space ratio, yards, site coverage, impermeability, number of buildings on site and dwelling unit density must be based on the site width and area at the time of development, prior to any subdivision into individual freehold rowhouse parcels.

11.3.7.2 For the purpose of fee simple subdivision, the minimum site width and frontage for each freehold rowhouse parcel is 5.0 m.

11.3.8 Laneway House

- 11.3.8.1 A laneway house is only permitted in combination with a single detached house or single detached house with secondary suite, and only on a site that provides vehicular access from the rear of the site.
- 11.3.8.2 The floor area for a laneway house must not exceed the lesser of:
 - (a) 0.25 multiplied by the site area; and
 - (b) 186 m².
- 11.3.8.3 The minimum site width for a laneway house is 9.8 m, except that the Director of Planning may reduce the minimum site width if:
 - (a) the site is at least 7.3 m in width; and
 - (b) the Director of Planning considers massing, overlook and impact on neighbourhood privacy and all applicable Council policies and guidelines.
- 11.3.8.4 The building height for a laneway house must not exceed 8.5 m.
- 11.3.8.5 Despite the maximum permitted site coverage in an applicable district schedule, for a site with a laneway house, the maximum site coverage is 50% of the site area.
- 11.3.8.6 A laneway house must be at least:
 - (a) 4.9 m, measured across the width of the site, from the single detached house or single detached house with secondary suite on the site;
 - (b) 0.9 m from the ultimate rear property line; and
 - (c) 1.2 m from each side property line, except that the Director of Planning may reduce this requirement for sites less than 10.1 m in width.
- 11.3.8.7 Except for a laneway house with no separate bedrooms, a laneway house must include:
 - (a) 1 main habitable room that is not a bedroom, with a minimum size of 16.7 m² and a minimum dimension of 2.1 m measured between finished wall surfaces; and
 - (b) at least 1 bedroom with a minimum size of 8.4 m² and a minimum dimension of 2.1 m measured between finished wall surfaces.
- 11.3.8.8 Computation of floor area for a laneway house must include:
 - (a) all floors, including earthen floor, measured to the extreme outer limits of the building;

- (b) stairways, fire escapes, elevator shafts and other features that the Director of Planning considers similar, measured by their gross cross-sectional areas and included in the measurements for each floor at which they are located; and
- (c) where the distance from a floor to the floor above or, where there is no floor above, to the top of the roof joists, exceeds 3.7 m, an amount equal to the area of the floor below the excess height.
- 11.3.8.9 Computation of floor area for a laneway house must exclude:
 - (a) floors or portions thereof that are used for off-street parking, provided that each parking space is open on at least 2 sides and does not exceed 7.3 m in length;
 - (b) balconies and decks, and any other appurtenances that the Director of Planning considers similar to the foregoing, provided that the total area of these exclusions does not exceed 8% of the permitted floor area:
 - (c) entries, porches and verandahs, if:
 - (i) they are open or protected by guard rails that do not exceed the required minimum height,
 - (ii) the total area of these exclusions, when combined with the balcony and deck exclusions under section 11.3.8.9(b) above, does not exceed 13% of the permitted floor area, and
 - (iii) the ceiling height, excluding roof structure, of the total area being excluded does not exceed 3.1 m measured from the entry, porch or verandah floor;
 - (d) areas of floors existing, proposed or as may be extended over open-to-below space located directly below sloping roof rafters or a sloping ceiling where the ceiling is directly attached to the underside of sloping roof rafters, and where the roof joists have a minimum 7:12 pitch and the related ceiling maintains the same pitch as the roof joists, if:
 - (i) the distance from the floor to any part of the roof rafters or ceiling is no higher than 2.3 m and no lower than 1.2 m, both measured vertically, and
 - (ii) the excluded floor area does not exceed 10% of the permitted total floor area;
 - (e) areas of undeveloped floors that are located:
 - (i) above the highest storey or partial storey and to which there is no permanent means of access other than a hatch, or
 - (ii) adjacent to a storey or partial storey with a ceiling height of less than 1.2 m; and
 - (f) floors located at or below finished grade with a ceiling height of less than 1.2 m.
- 11.3.8.10 Decks and roof decks are not permitted above the uppermost level of a laneway house.

11.4 Institutional Uses

11.4.1 Community Care Facility - Class B or Group Residence

- 11.4.1.1 Before granting a development permit, the Director of Planning must:
 - (a) be satisfied that the landscaping and open space to be provided is appropriate for the size and nature of the development;
 - (b) be satisfied that the site is suitable for the proposed community care facility class B or group residence, and must consider:
 - (i) the overall character of the development within the neighbourhood context,
 - (ii) the impact of the provision and location of off-street parking and loading on the amenity of the neighbourhood, and
 - (iii) the nature of the proposed community care facility class B or group residence in terms of the service provided and the number of residents;
 - (c) notify adjacent property owners and any others that the Director of Planning deems necessary; and
 - (d) consider all applicable Council policies and guidelines.
- 11.4.1.2 In addition to the requirements of section 11.4.1.1, before granting a development permit for the conversion of an existing building to a community care facility class B or group residence, the Director of Planning must also be satisfied that the building is suitable for the conversion, and must consider:
 - (a) the size of the site and building; and
 - (b) the proximity of adjacent buildings.

11.4.2 Hospital

- 11.4.2.1 Before granting a development permit, the Director of Planning must:
 - (a) be satisfied that the landscaping and open space provision is appropriate for the size and nature of the development;
 - (b) have due regard to the design of all buildings, to the location and provision of off-street parking and loading, and to their impact on the amenity of the neighbourhood; and
 - (c) notify adjacent property owners and any others that the Director of Planning deems necessary.
- 11.4.2.2 In the case of a specifically designed facility not being a conversion:
 - (a) the site area must be at least 3,700 m² except as provided in section 11.4.2.2(b);
 - (b) the Director of Planning may increase the building height permitted by the applicable district schedule if the Director of Planning considers the impact of the additional height on the amenity of the neighbourhood, and if an increase in height is permitted, the Director of Planning may require a site area of larger than 3,700 m²; and
 - (c) the floor space ratio must not exceed the maximum permitted for any residential use in the applicable district schedule.

11.4.2.3 In the case of a hospital resulting from the conversion of an existing building, before granting a development permit the Director of Planning must be satisfied that the building is suitable for the conversion, having regard to the size of the site and building, open space on the site and the proximity of adjacent buildings.

11.4.3 School - Elementary or Secondary

- 11.4.3.1 The site must have a minimum frontage of 20.1 m.
- 11.4.3.2 The Director of Planning may permit a greater height than permitted by the applicable district schedule, if the Director of Planning considers the impact of the additional height on the amenity of the neighbourhood.
- 11.4.3.3 Yards must be provided in accordance with the applicable district schedule except that side yards must have a minimum width of 6.0 m plus an additional 0.3 m for every 0.6 m by which the height of the building exceeds 10.7 m.

11.4.4 Church

- 11.4.4.1 The site must have a minimum frontage of 20.1 m.
- 11.4.4.2 The Director of Planning may increase the building height permitted by the applicable district schedule for a church, if the Director of Planning considers the impact of the additional height on the amenity of the neighbourhood.
- 11.4.4.3 Yards must be provided in accordance with the applicable district schedule, except that interior side yards must have a minimum width of 4.5 m plus an additional 0.3 m for every 0.6 m by which the height of the building exceeds 10.7 m.

11.5 Manufacturing Uses

11.5.1 [reserved]

11.6 Office Uses

11.6.1 Temporary Sales Office

- 11.6.1.1 The site area must be at least 2,000 m², except that the Director of Planning may permit a smaller site if all parking required by the Parking By-law is provided on site.
- 11.6.1.2 The site must be within 100.0 m of the development project to which the temporary sales office relates.

- 11.6.1.3 The site must be located on an arterial or major street, which generally have 2 or more lanes of travel in each direction and are usually designated as truck and bus routes.
- 11.6.1.4 The site must be more than 800.0 m from a commercial district, except that the Director of Planning may permit a temporary sales office closer to a commercial district if the applicant can demonstrate that suitable commercial vacancy opportunities are not available.
- 11.6.1.5 Before permitting a temporary sales office, the Director of Planning must consider the submission of any advisory group, property owner or tenant and all applicable Council policies and guidelines.
- 11.6.1.6 The site must be fully restored to its original condition immediately following the expiration of the development permit.

11.7 Parking Uses

11.7.1 [reserved]

11.8 Retail Uses

11.8.1 Farmers' Market

- 11.8.1.1 A farmers' market must be in:
 - (a) open air stalls or booths;
 - (b) stalls or booths partially or totally covered by tents or similar temporary structures; or
 - (c) stalls or booths in a building approved for use as a farmers' market.
- 11.8.1.2 A farmers' market must have at least 11 stalls or booths, except that the Director of Planning may permit a lesser number of stalls or booths, if the Director of Planning considers all applicable Council policies and guidelines.
- 11.8.1.3 The site area of a farmers' market must not exceed 2,323 m², except that the Director of Planning may permit an increase in site area, if the Director of Planning considers all applicable Council policies and guidelines.
- 11.8.1.4 A vendor at a farmers' market must only sell: local fresh, dried or frozen fruit and vegetables; local dried or frozen meat and seafood; local eggs; local dairy products; local plants; local prepared foods; local ready-to-eat foods; local artisan crafts; or local wine, cider, beer or spirits.
- 11.8.1.5 No more than 40% of the total number of stalls or booths in a farmers' market may be used for the sale of local ready-to-eat foods and local artisan crafts.
- 11.8.1.6 There must be no more than 3 vendors selling or providing samples of local wine, cider, beer or spirits at a farmers' market.

11.8.2 Neighbourhood Grocery Store

- 11.8.2.1 Neighbourhood grocery stores are permitted in any R district except the FM-1 and RA-1 districts.
- 11.8.2.2 The maximum permitted frontage for a site is 15.3 m.
- 11.8.2.3 The maximum permitted floor area for all retail and storage space is 110 m².
- 11.8.2.4 The maximum permitted number of indoor and outdoor seats is 16.
- 11.8.2.5 Live entertainment is not permitted.
- 11.8.2.6 Before granting a development permit, the Director of Planning must:
 - (a) notify surrounding property owners and residents; and
 - (b) consider:
 - (i) the design of any proposed building addition,
 - (ii) the proposed solid waste program for collecting, storing and disposal of garbage and recycling,
 - (iii) the proposed delivery, loading and goods movement program, and
 - (iv) the impact on adjacent property owners and residents of a proposed building addition or solid waste program.
- 11.8.2.7 The Director of Planning may vary the provisions of this section 11.8.2 with regards to maximum frontage and the applicable district schedules with regard to setbacks, floor space ratio or site coverage in order to facilitate the rehabilitation of an existing neighbourhood grocery store.

11.8.3 Small-Scale Pharmacy

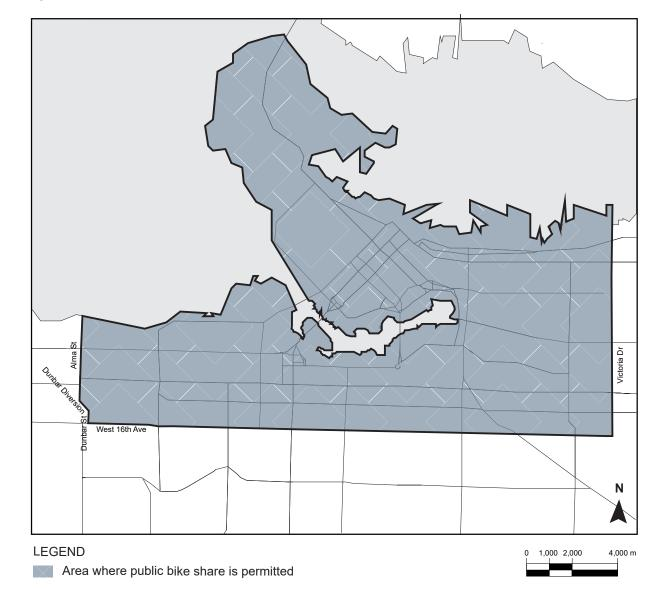
- 11.8.3.1 A small-scale pharmacy must include at least 25 m² of publicly accessible space except that if the Director of Planning considers all applicable Council policies and guidelines and potential impacts on the site and the surrounding properties, the Director of Planning may decrease the amount of space required.
- 11.8.3.2 Any development permit for a small-scale pharmacy must be limited in time to 2 years.

11.8.4 Public Bike Share

- 11.8.4.1 Despite anything to the contrary in this by-law, public bike share is only a permitted use on lands that fall within the area identified in Map 1: Area Where Public Bike Share is Permitted below.
- 11.8.4.2 The Director of Planning may approve a public bike share use, if the Director of Planning considers:
 - (a) all applicable Council policies and guidelines; and
 - (b) the submission of any advisory group, property owner or tenant,

but no development permit approving the use will be required if the use complies with section **4.8.1(s)** of this by-law.

11.8.4.3 Floor area necessary for public bike share or a public bike share station must be excluded from the calculation of floor space ratio on any site.



Map 1: Area Where Public Bike Share is Permitted

11.8.5 Gasoline Station - Full Serve and Gasoline Station - Split Island

- 11.8.5.1 Despite section 10.4 of this by-law and the front, side and rear yard regulations as set out in the C-1

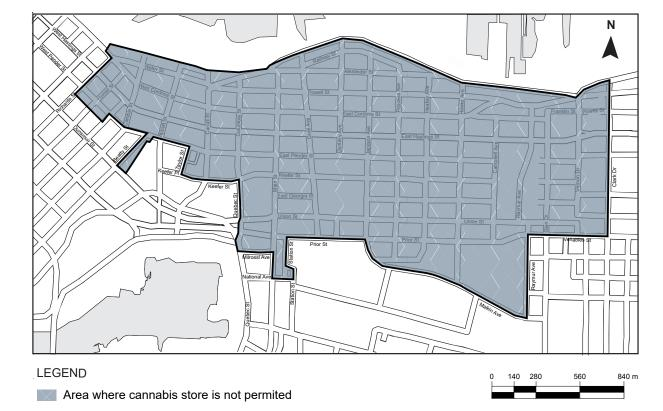
 District Schedule, in the case of a gasoline station full serve or gasoline station split island located in the C-1 district:
 - (a) the minimum width of the side yard on a street that flanks a corner site is 4.5 m;
 - (b) a rear yard with a minimum depth of 4.5 m must be provided, except that where the rear property line of the site adjoins a dedicated lane, the minimum depth of the rear yard may be decreased by the width of that portion of the lane equal to the distance from the ultimate centre line of the lane to the rear line of the site;

- (c) pump islands are permitted in the front yard if they are set back a minimum of 4.5 m from the front property line; and
- (d) canopies over the pump islands may be located to the satisfaction of the Director of Planning in the front and side yards as long as all such canopies are set back at least 1.5 m from the front or side property line of the site, as the case may be, and no canopy is longer than 33% of the length of the street boundary of the yard in which it is located, to a maximum of 12.2 m.
- 11.8.5.2 Despite any other provisions of this by-law, no merchandise may be displayed outdoors on any gasoline station full serve or gasoline station split island site except for the following:
 - (a) if located at a pump island, a small sample display of new tires, lubricating oils and automotive accessories;
 - (b) if located adjacent to the principal building, tires and vending machines; and
 - (c) if located within an accessory building approved by the Director of Planning, merchandise including fireplace logs, garden equipment, garden furniture and similar items.
- 11.8.5.3 No truck, bus, utility or camper trailer, camper or similar vehicle may be stored or parked at any time, other than the necessary waiting period for service, on a gasoline station full serve or gasoline station split island site in a C district except for the following:
 - (a) in the C-1 district, trucks with a registered gross vehicle weight not exceeding 4,550 kg;
 - (b) in all other C districts, trucks and small buses with a registered gross vehicle weight not exceeding 6,825 kg;
 - (c) 5 utility trailers, if they do not exceed 1.5 m in width and 3.1 m in length and are located in the rear or side yards;
 - (d) 1 service truck operated by the gasoline station full serve or gasoline station split island; and
 - (e) trucks or equipment temporarily required for the construction, repair, servicing or maintenance of the premises.
- 11.8.5.4 Gasoline station full serve or gasoline station split island in all districts are subject to the following:
 - (a) except for points of access to and from the perimeter, every gasoline station full serve or gasoline station - split island site must be screened to the satisfaction of the Director of Planning along those boundaries that adjoin or are across the lane from any R district or any dwelling use in a C, M or I district; and
 - (b) the site of every gasoline station full serve or gasoline station split island must be properly landscaped and maintained with lawns, shrubs, trees or other suitable landscaping of a type and location to the satisfaction of the Director of Planning, such landscaping to constitute a minimum of 5% of the site subject to such minor variations as the Director of Planning may approve.

11.8.5.5 The total width of vehicular access to a gasoline station - full serve or gasoline station - split island from a lane in a C, M or I district must not exceed an amount equal to 15% of the total length of the lane abutting the site, except that the total width of vehicular access need not be less than 3.7 m.

11.8.6 Cannabis Store

- 11.8.6.1 Before granting a development permit for a cannabis store, the Director of Planning must:
 - (a) notify surrounding property owners and residents and consider their opinions;
 - (b) consider the liveability of neighbouring residents; and
 - (c) consider all applicable Council policies and guidelines.
- 11.8.6.2 A cannabis store is not permitted:
 - (a) within 300.0 m of the nearest property line of a site on which another cannabis store is located;
 - (b) within 300.0 m of the nearest property line of a site containing a school elementary or secondary, or community centre or neighbourhood house;
 - (c) within the area identified in Map 2: Area Where Cannabis Store is Not Permitted below, except for sites with a property line on Hastings Street or Main Street;
 - (d) on any site with a property line on Granville Street between Robson Street and Pacific Boulevard;
 - (e) on any site other than a site located on a block where all or part of the street in that block has a painted centre line;
 - (f) in combination with any other use; or
 - (g) in combination with an automated banking machine.



Map 2: Area Where Cannabis Store is Not Permitted

11.8.7 Liquor Store

- 11.8.7.1 Wherever the words "retail store", "retail or business establishment", "retailing", "convenience commercial", or similar use descriptions that imply the sale of merchandise as a permitted use appear in this by-law or in any by-law passed pursuant to this by-law, such permitted use must not include a liquor store without the approval of the Director of Planning or the Development Permit Board, as the case may be.
- 11.8.7.2 Wherever "commercial", "commercial uses", "retail", "retail uses", or "drive-through service" appear in this by-law or in any by-law passed pursuant to this by-law, such permitted use must not include a liquor store unless otherwise specifically provided by this by-law.

11.8.8 Pawnshop and Secondhand Store

11.8.8.1 Any development permit issued for a pawnshop or secondhand store will be limited in time to 1 year.

11.8.9 Retailing Used Merchandise

11.8.9.1 Any retail store is be permitted to use up to a maximum of 2.5 m² of floor area of premises for the retailing of:

- (a) used electronic equipment, including, but not limited to, audio or video equipment or accessories, computers or printers; or
- (b) 2 or more of the following types of used merchandise: bicycles, sports equipment, luggage, jewellery, cameras, musical equipment or tools,

if this floor area is clearly demarcated and readily visible and accessible to the public.

11.8.10 Adult Retail Store

- 11.8.10.1 Premises used as an adult retail store will not be issued a permit for an arcade and premises used as an arcade will not be issued a permit for an adult retail store.
- 11.8.10.2 Adult retail stores must not exceed a maximum floor area of 278 m² and a maximum premise frontage of 7.6 m.
- 11.8.10.3 Any development permit issued for an adult retail store will be limited in time to 3 years.

11.8.11 Wine on Shelf

- 11.8.11.1 Whenever Grocery Store with Liquor Store is permitted, instead of a Liquor Store within the Grocery Store the use may include the sale of wine products including cider, mead and sake for off-site consumption, with a wine-on-the-shelf model, as licensed by the Liquor and Cannabis Regulation Branch (LCRB).
- 11.8.11.2 Whenever Grocery Store is permitted, the use may include the sale of wine products including cider, mead and sake for off-site consumption, with a wine-on-the-shelf model, as licensed by the Liquor and Cannabis Regulation Branch (LCRB).

11.9 Service Uses

11.9.1 Short Term Rental Accommodation

11.9.1.1 In this section 11.9.1:

- (a) "principal residence unit" means the dwelling where an individual lives, makes their home and conducts their daily affairs, including, without limitation, paying bills and receiving mail, and is generally the dwelling unit with the residential address used on documentation related to billing, identification, taxation and insurance purposes, including, without limitation, income tax returns, Medical Services Plan documentation, driver's licenses, personal identification, vehicle registration and utility bills; and
- (b) "booking" means a confirmed reservation of the dwelling unit, or of 1 or more bedrooms, as short term rental accommodation.
- 11.9.1.2 Short term rental accommodation is only permitted in a lawful dwelling unit, secondary suite, laneway house, or lock-off unit that is a principal residence unit.

- 11.9.1.3 Short term rental accommodation is not permitted in an accessory building or vehicle.
- 11.9.1.4 Short term rental accommodation is not permitted in a dwelling unit in combination with bed and breakfast accommodation.
- 11.9.1.5 No more than 2 adults may occupy each bedroom used as short term rental accommodation.
- 11.9.1.6 Short term rental accommodation is only permitted in dwelling units that comply with all applicable occupancy limits as set out in the Fire By-law.
- 11.9.1.7 No more than 1 booking may be permitted as short term rental accommodation in each dwelling unit at 1 time.
- 11.9.1.8 Short term rental accommodation is permitted in all CD-1 districts where dwelling uses are permitted.
- 11.9.1.9 Any development permit or exemption from a development permit for a short term rental accommodation must be limited in time to 2 years.

11.9.2 Bed and Breakfast Accommodation

- 11.9.2.1 A maximum of 2 bedrooms accommodating a maximum of 4 bed and breakfast guests may be permitted in a dwelling unit.
- 11.9.2.2 The provision of bed and breakfast accommodation must not be permitted coincidentally with the keeping of boarders and lodgers.
- 11.9.2.3 The operator of the bed and breakfast accommodation must reside in the dwelling unit.

11.9.3 Body-Rub Parlour

11.9.3.1 Wherever "commercial", "commercial uses", or "service uses" appear in this by-law or in any by-law passed pursuant to this by-law, such permitted use must not include a body-rub parlour unless otherwise specifically permitted by this by-law.

11.9.4 Wedding Chapel

11.9.4.1 The floor area of a wedding chapel must not exceed 140 m², except that the Director of Planning may increase the floor area if the Director of Planning considers the siting and location of the proposed development, the type and hours of operation, generation of traffic, parking facilities, and any impact on adjacent property and the amenity of the neighbourhood, and will notify such owners of adjoining property as the Director of Planning deems necessary.

11.10 Transportation and Storage Uses

11.10.1 Marine Terminal or Berth

11.10.1.1 A marine terminal or berth must not be used for the bulk storage and handling and trans-shipment of coal.

11.10.2 Mini-Storage Warehouse

- 11.10.2.1 Mini-storage warehouse is not permitted:
 - (a) on the first storey, or on any storey with its floor level within 2.0 m above finished grade, in any I or M districts, except for entrances;
 - (b) in the following areas of the I-2 district:
 - (i) east of Ash Street, north of West Kent Avenue North, west of Manitoba Street, and south of Southwest Marine Drive,
 - (ii) east of Slocan Street, north of Grandview Highway, west of Boundary Road, and south of East Broadway and Lougheed Highway, and
 - (iii) east of Clark Drive, north of East 7th Avenue, west of McLean Drive, and south of East 6th Avenue:
 - (c) in the area of the I-1 district west of Columbia Street, south of West 5th Avenue, and south of East 5th Avenue; or
 - (d) in the area of the IC-1 district south of East 5th Avenue and north of East 6th Avenue.

11.11 Utility and Communication Uses

11.11.1 [reserved]

11.12 Wholesale Uses

11.12.1 [reserved]

11.13 Uncategorized

11.13.1 Homecraft

- 11.13.1.1 No person other than 1 resident member of the family occupying the dwelling may be engaged in the homecraft on the premises.
- 11.13.1.2 Where located in an R district, there must be nothing to indicate from the exterior of the dwelling unit or building that it is being used for any purpose other than its principal or approved use.
- 11.13.1.3 No products or material may be sold from or within the dwelling unit.
- 11.13.1.4 No products or materials may be stored outside of the dwelling unit, building or accessory building.

11.13.1.5 No offensive noise, odour, vibration, smoke, heat or other objectionable impact may be produced.

11.13.2 Housekeeping Unit

- 11.13.2.1 No housekeeping unit may be used or occupied by more than 1 family.
- 11.13.2.2 Every housekeeping unit must have a floor area of at least 13.4 m², or a floor area of at least 11.1 m² if the unit is occupied by only 1 person and adequate lounge facilities are provided on the premises.
- 11.13.2.3 There must be a separate and properly ventilated kitchen or kitchenette equipped with a sink and cooking facilities provided within the housekeeping unit.
- 11.13.2.4 There must be at least 1 complete bathroom unit for every 3 housekeeping units, except that where the housekeeping units have single occupancy the provisions of section 11.13.3.3 of this by-law apply.
- 11.13.2.5 No person may use or permit to be used any housekeeping unit for a period of less than 1 month unless such unit forms part of a hotel.

11.13.3 Sleeping Unit

- 11.13.3.1 No sleeping unit may contain a sink or cooking facilities.
- 11.13.3.2 Every sleeping unit must include a main habitable room with a floor area of not less than 9.7 m².
- 11.13.3.3 There must not be:
 - (a) less than 1 hand basin provided for every 3 sleeping units, and such basins may not be located in public hallways;
 - (b) at least 1 water closet for every 10 sleeping units; and
 - (c) at least 1 bathing unit for every 12 sleeping units.
- 11.13.3.4 No person may use or permit to be used any sleeping unit for a period of less than 1 month unless such unit forms part of a hotel.

11.13.4 Live-Work Use

11.13.4.1 The floor area of a live-work unit must be at least 47 m².

11.13.5 Lounge

11.13.5.1 Wherever "restaurant" appears in this by-law or in any by-law passed pursuant to this by-law, such permitted use must not include a lounge as defined in the Liquor Control and Licensing Regulation under the Liquor Control and Licensing Act (British Columbia) unless otherwise specifically provided by this by-law.

Section 12

Enforcement

12.1 Enforcement

- 12.1.1 The Director of Planning, the City Building Inspector or the Director of Licenses and Inspections may issue in writing such notices or orders as may be necessary to inform the owner of a contravention of this by-law, in the manner set out in this by-law.
- 12.1.2 The Director of Planning, the City Building Inspector or the Director of Licenses and Inspections may order:
 - (a) a person who contravenes this by-law, to comply with the by-law within a specified time;
 - (b) a person to allow the Director of Planning, the City Building Inspector or the Director of Licenses and Inspections to enter any building, land or premises at any reasonable time for the purpose of administering and enforcing this by-law;
 - (c) work to stop on a building, land or premises or any part thereof, if such work is proceeding in contravention of a provision of this by-law;
 - (d) the removal of any building, land or premises or part thereof that is in contravention of this by-law; and
 - (e) the cessation of any use or occupancy in contravention of this by-law.
- 12.1.3 The Director of Planning, the City Building Inspector or the Director of Licenses and Inspections may order a person to comply with any term or condition prescribed by:
 - (a) a development permit;
 - (b) the Board of Variance; or
 - (c) the Development Permit Board.
- 12.1.4 A notice or order issued under this by-law will be sufficiently served:
 - (a) by mailing it by registered mail to the owner at the owner's address as it appears on the records of the Assessment Authority of British Columbia;

- (b) by sending it by electronic mail to the electronic mail address of the owner or a representative of the owner; or
- (c) by delivery by hand to the owner or a representative of the owner.

Section 13

Penalties

13.1 Penalties

- 13.1.1 Every person who violates any of the provisions of this by-law or who suffers or permits any act or thing to be done in contravention or in violation of any of the provisions of this by-law, or who neglects to do or refrains from doing anything required to be done by any of the provisions of this by-law, or who does any act that violates any of the provisions of this by-law, or who fails to comply with any order, direction or notice given under this by-law, is guilty of an offence against this by-law and liable to the penalties hereby imposed, and each day that a violation is permitted to exist will constitute a separate offence.
- 13.1.2 Every person who commits an offence against this by-law is liable to a fine of not more than \$10,000.00 and not less than \$250.00 for each offence except for failing to comply with section **7.1.8** of this by-law in which case the fine is to be not less than \$500.00.
- 13.1.3 Every person who commits an offence of a continuing nature against this by-law is liable to a fine not less than \$250.00 and not more than \$10,000.00 for each day such offence continues.

Section 14

Repeal of Previous By-laws

By-laws Nos. 41*, 61*, 19*, 727* and 931* of the former Municipality of Point Grey; By-laws Nos. 1714*, 1735*, 1741*, 1746*, 1769* and 1968* of the original City of Vancouver; By-laws Nos. 1339*, 1383*, 1612* and 1933* of the former Municipality of South Vancouver; By-laws Nos. 2074*, 2105, 2173, 2215*, 2216, 2252*, 2285, 2299, 2323*, 2324, 2359, 2371, 2376, 2386, 2389, 2415, 2420*, 2421*, 2466, 2468, 2496*, 2497, 2512, 2516, 2703*, 2951*, 3039*, 3058*, 3059*, 3122*, 3142*, 3143*, 3164*, 3188*, 3189*, 3226*, 3236*, 3282*, 3410*, 3534* and 3567* of the City of Vancouver are repealed but not so as to revive any provision not contained herein, and in any case where development was carried out prior to the passing of this By-law in contravention of any zoning or street widening By-law repealed hereby, then the provisions of this By-law respecting enforcement shall apply thereto as if such development had been carried out after the operative date of this By-law and in contravention thereof.

*Building Line By-laws

Section 15

| Endouve Bate of By law | Effective | Date | of | By- | law |
|------------------------|-----------|------|----|-----|-----|
|------------------------|-----------|------|----|-----|-----|

This By-law shall come into force and take effect on and after June 18, 1956.

DONE AND PASSED in open Council this 17th day of May, 1956.

| (Signed) F.J. Hume |
|-----------------------|
| Mayor |
| (Signed) R. Thompson |
| Citv Clerk (Seal) |

(This By-law is printed under and by authority of the Council of the City of Vancouver.)

RA-1

District Schedule

1 INTENT AND OVERVIEW

1.1 Intent

The intent of this schedule is to maintain and encourage the semi-rural, equestrian and limited agricultural nature of the area, and to permit single detached houses and, in specific circumstances, infill single detached houses.

Without limitation, applicable Council policies and guidelines for consideration include the **Southlands RA-1 Guidelines**.

1.2 Overview

The table below provides an overview of the outright and conditional approval uses in the RA-1 district, categorized by the minimum site area required, where applicable. Applicable density, form and placement regulations in section 3 of this schedule are cross-referenced in the third column.

| Minimum Site Area | Use | Density, Form and Placement Regulations |
|----------------------|--|---|
| 9,100 m ² | All uses in section 2.1 of this schedule | 3.1 |

2 USE REGULATIONS

2.1 Outright and Conditional Approval Uses

All outright and conditional approval uses are subject to all other provisions of this by-law, including **Section 2**, **Section 10** and **Section 11**, and compliance with the regulations of this schedule including section **2.2**.

The uses identified in the table below as outright approval uses are permitted in this district and will be issued a permit.

The uses identified in the table below as conditional approval uses may be approved in this district by the Director of Planning, with or without conditions, if the Director of Planning considers:

- (a) the intent of this schedule and all applicable Council policies and guidelines; and
- (b) the submission of any advisory group, property owner or tenant.

Uses are listed under their general land use category. Applicable use-specific regulations in section 2.2 of this schedule are cross-referenced in the third column. Cross-references to applicable use-specific regulations are provided for information purposes only and do not form part of this by-law.

| Use | Approval | Use-Specific Regulations |
|--|-------------|--------------------------|
| Agricultural Uses | | |
| Greenhouse | Conditional | |
| Nursery, Field Crop or Fruit Farm | Outright | |
| Stable | Conditional | 2.2.1, 2.2.2 |
| Cultural and Recreational Uses | | |
| Golf Course or Driving Range | Conditional | |
| Marina | Conditional | |
| Park or Playground | Conditional | |
| Riding Ring | Conditional | 2.2.3 |
| Dwelling Uses | | |
| Dwelling Unit, in combination with a Single Detached House | Conditional | 2.2.4 |
| Infill Single Detached House | Conditional | 2.2.5 |
| Seniors Supportive or Assisted Housing | Conditional | |
| Single Detached House | Outright | 2.2.6 |
| Single Detached House, not permitted as an outright approval use | Conditional | 2.2.7 |
| Institutional Uses | | |
| Community Care Facility - Class A | Outright | 2.2.8 |
| Community Care Facility - Class B | Conditional | |
| Group Residence | Conditional | |
| Public Authority Use, essential in this district | Conditional | |
| Parking Uses | | |
| Parking Area, ancillary to a principal use on an adjacent site | Conditional | |
| Retail Uses | | |
| Farmers' Market | Conditional | 2.2.9 |
| Public Bike Share | Conditional | |
| Retail Store, in combination with Greenhouse, Nursery, Field Crop or Fruit Farm, or Stable | Conditional | 2.2.10, 2.2.11 |
| Service Uses | | |
| Bed and Breakfast Accommodation | Conditional | |

| Use | Approval | Use-Specific Regulations |
|--|-------------|-----------------------------|
| Short Term Rental Accommodation | Conditional | |
| Utility and Communication Uses | | |
| Public Utility | Conditional | |
| uncategorized | | |
| Accessory Buildings, customarily ancillary to any use listed in this section 2.1 | Outright | 2.2.12 |
| Accessory Buildings, customarily ancillary to any use listed in this section 2.1 and not permitted as an outright approval use | Conditional | |
| Accessory Uses, customarily ancillary to any outright approval use listed in this section 2.1 | Outright | |
| Accessory Uses, customarily ancillary to any conditional approval use listed in this section 2.1 | Conditional | |
| Deposition or extraction of material which alters the configuration of the land | Conditional | |

2.2 Use-Specific Regulations

- 2.2.1 An additional principal building may be permitted in combination with stable.
- 2.2.2 The stabling of horses is limited to a maximum of 1 horse for every 232 m² of site area, excluding the site area of dwelling uses and yard areas within 6.4 m of dwelling uses, community care facilities or group residences, open swimming pools and tennis courts, parking spaces, manoeuvring aisles and driveways accessory to dwelling uses.
- 2.2.3 In addition to riding ring, the Director of Planning may permit any use similar to riding ring.
- 2.2.4 A dwelling unit in combination with a single detached house may be permitted if:
 - (a) it is for the person whose occupation is a full-time caretaker on the subject site;
 - (b) the site area is at least 2,020 m²;
 - (c) the size of the single detached house or site, or the nature of uses on the site, warrants the need for a caretaker's unit;
 - (d) there is only 1 caretaker's dwelling unit on a site;
 - (e) on sites with a site area:
 - (i) at least 2,020 m² but does not exceed 4,045 m², the floor area of the caretaker's dwelling unit does not exceed 70 m², and

- (ii) that exceeds 4,045 m², the floor area of the caretaker's dwelling unit does not exceed 140 m²; and
- (f) a covenant is registered ensuring that the dwelling unit will be occupied and maintained as a caretaker's quarters for a person whose occupation is a full-time caretaker on the subject site.
- 2.2.5 An infill single detached house may be permitted:
 - (a) if it is for a person whose occupation is a full-time caretaker on the subject site, and:
 - (i) the site area is at least 2,020 m².
 - (ii) the size of the single detached house or site, or the nature of uses on the site, warrants the need for a caretaker's unit,
 - (iii) there is only 1 caretaker's dwelling unit on the site,
 - (iv) on sites with a site area:
 - (A) at least 2,020 m² but not exceeding 4,045 m², the floor area of the caretaker's dwelling unit does not exceed 70 m², or
 - (B) that exceeds 4,045 m², the floor area of the caretaker's dwelling unit does not exceed 140 m².
 - a covenant is registered ensuring that the dwelling unit will be occupied and maintained as a caretaker's quarters for a person whose occupation is a full-time caretaker on the subject site, and
 - (vi) on sites less than 9,100 m², the caretaker's unit is within 6.1 m of the single detached house; or
 - (b) if:
 - (i) the site area is at least 9,100 m²,
 - (ii) the maximum number of dwelling units on a site, including a dwelling unit for a caretaker, does not exceed 2.
 - (iii) the floor area of the infill single detached house does not exceed 186 m², and
 - (iv) boarding facilities for at least 10 horses are maintained on the site and those facilities include the provision of 1 stall for each horse and storage areas for feed, tack, bedding and manure.
- 2.2.6 Single detached house, not permitted as an outright approval use, may be permitted as an outright approval use if the floor area does not exceed 280 m².
- 2.2.7 Single detached house may be permitted as a conditional approval use if the floor area exceeds 280 m².
- 2.2.8 Community care facility class A is subject to the regulations, variations and relaxations that apply to single detached house.

- 2.2.9 Farmers' market may be permitted if the Director of Planning considers the appropriateness of the use with respect to compatibility with nearby sites, parking, traffic, noise, hours of operation, size of facility and pedestrian amenity.
- 2.2.10 Retail store in combination with greenhouse or nursery, field crop or fruit farm may be permitted if:
 - (a) it is limited to the display and sale of plants, fertilizers, insecticides, herbicides, seeds, soils and small garden tools; and
 - (b) the floor area, including covered outdoor storage areas and ancillary office areas, does not exceed 186 m².
- 2.2.11 Retail store in combination with stable may be permitted if:
 - (a) it is limited to a tack shop serving the day-to-day equestrian needs of the local community;
 - (b) the retail floor area does not exceed 93 m²;
 - (c) there are no outdoor displays or display windows; and
 - (d) it does not include the sale of feed or bedding products.
- 2.2.12 Accessory buildings customarily ancillary to any use listed in section **2.1** of this schedule are permitted as an outright approval use if:
 - (a) no accessory building exceeds 3.7 m in height, measured to:
 - (i) the highest point of a flat roof,
 - (ii) the deck line of a mansard roof, or
 - (iii) the mean height between the eaves and the ridge of a gable, hip or gambrel roof, provided that no portion of an accessory building exceeds 4.6 m in building height; and
 - (b) the total floor area of all accessory buildings, measured to the extreme outer limits of the building, does not exceed 48 m².

3 DENSITY, FORM AND PLACEMENT REGULATIONS

This section contains density, form and placement regulations organized by use.

3.1 All Uses

All uses in this district are subject to the following regulations.

3.1.1 Density and Floor Area

- 3.1.1.1 The maximum floor space ratio and floor area is:
 - (a) the greater of 0.10 or 334 m², but in no case to exceed 836 m², for dwelling uses, community care facility or group residence; and
 - (b) 0.12 for all other uses.

3.1.2 Building Form and Placement

| | Regulations | RA-1 |
|---------|---|--|
| 3.1.2.1 | Minimum site area | 9,100 m² |
| 3.1.2.2 | Maximum building height | 9.2 m and 3 storeys |
| 3.1.2.3 | Minimum front yard depth | 7.3 m |
| 3.1.2.4 | Minimum side yard width | 4.5 m |
| 3.1.2.5 | Minimum rear yard depth | 4.5 m |
| 3.1.2.6 | Maximum site coverage for all buildings for: | |
| | (a) dwelling uses, community care facility or group residence | the greater of 8% of the site area or 242 m ² |
| | (b) all other uses | 12% of the site area |
| 3.1.2.7 | Maximum building depth for all buildings used for dwelling uses, community care facility or group residence | the lesser of 36.6 m or 65% of the site depth |
| 3.1.2.8 | Maximum building width for all buildings used for dwelling uses, community care facility or group residence | the lesser of 30.5 m or 75% of the site width |

Site Area

3.1.2.9 The Director of Planning may decrease the minimum site area if the lot was on record in the Land Title Office prior to October 4, 1955.

Side yard width

Building Height

- 3.1.2.10 Despite the maximum building height in section 3.1.2.2 above, the third storey must be a partial storey not exceeding 50% of the storey immediately below.
- 3.1.2.11 Despite the maximum building height in section 3.1.2.2 above, no portion of the building may extend above an envelope formed by a vertical line measuring 6.4 m in height at the required side yard and then extending inward and upward at an angle of 135 degrees from the vertical to the line where the planes intersect.
- 3.1.2.12 The Director of Planning may increase the permitted building height to a maximum of 10.7 m if the Director of Planning considers:

6.4 m

Diagram: Maximum building height envelope

♣ - - Property line- - - Building height envelopeMaximum building height

L Side yard width

- (a) the intent of this schedule and all applicable Council policies and guidelines; and
- (b) the submission of any advisory group, property owner or tenant.

Site Coverage

- 3.1.2.13 Despite the maximum site coverage in section 3.1.2.6(a) above, the maximum aggregate site coverage for all dwelling uses and yard areas within 6.4 m of dwelling uses, community care facilities or group residences, open swimming pools and tennis courts, parking spaces, manoeuvring aisles and driveways accessory to dwelling uses, must not exceed:
 - (a) 30% of the site area for sites with a site area at least 9,070 m²;
 - (b) 40% of the site area for sites with a site area at least 4,045 m² but not exceeding 9,070 m²; and
 - (c) 50% of the site area for sites with a site area not exceeding 4,045 m².

4 GENERAL REGULATIONS

All uses in this district are subject to the following regulations.

4.1 Computation of Floor Area

4.1.1 Computation of floor area must include:

- (a) all floors, including earthen floor, measured to the extreme outer limits of the building including accessory buildings, which, for dwelling uses, community care facility and group residence, includes garages, covered swimming pools and covered tennis courts; and
- (b) stairways, fire escapes, elevator shafts, and other features that the Director of Planning considers similar to the foregoing, measured by their gross cross-sectional areas and included in the measurements for each floor at which they are located.

4.1.2 Computation of floor area must exclude:

- (a) balconies and decks, and any other appurtenances that the Director of Planning considers similar to the foregoing, provided that the total area of these exclusions does not exceed 8% of the permitted floor area:
- (b) patios and roof decks, if the Director of Planning considers the impact on privacy and overlook;
- (c) areas of undeveloped floors that are located:
 - (i) above the highest storey or partial storey, and to which there is no permanent means of access other than a hatch, or
 - (ii) adjacent to a storey or partial storey with a ceiling height of less than 1.2 m;
- (d) floors located at or below finished grade with a ceiling height of less than 1.2 m;
- (e) entries, porches and verandahs, and covered porches above the first storey, if:
 - (i) they face a street or a rear property line and entries, porches and verandahs are located at the basement or first storey,
 - (ii) the side facing the street or rear property line is open or protected by guards that do not exceed the required minimum height,
 - (iii) the total area of these exclusions, when combined with the balcony and deck exclusions under section **4.1.2(a)** above, does not exceed 13% of the permitted floor area, and
 - (iv) the ceiling height, excluding roof structure, of the total area being excluded does not exceed 3.1 m measured from the entry, porch or verandah floor; and
- (f) unconditioned floor areas with a ceiling height or height to the underside of joists of less than 2.0 m, located below the floors of entries, porches and verandahs complying with section 4.1.2(e) above, to which there is no access from the interior of the building.

4.2 Site Coverage: Measurement

4.2.1 Site coverage for dwelling uses, community care facility, or group residence includes accessory buildings customarily ancillary to these uses, including but not limited to garages, covered swimming pools and covered tennis courts.

4.3 Building Depth and Width: Measurement

- 4.3.1 Building depth and width for dwelling uses, community care facility or group residence includes accessory buildings customarily ancillary to these uses, including but not limited to garages, covered swimming pools and covered tennis courts.
- 4.3.2 The maximum building depth is measured as viewed from and projected upon the side property lines.
- 4.3.3 The maximum building width is measured as viewed from and projected upon the front property line.

5 RELAXATIONS

The Director of Planning may relax the front yard, side yard and rear yard regulations prescribed in this schedule, where, due to conditions peculiar either to the site or to the proposed development, literal enforcement would result in unnecessary hardship, provided that the Director of Planning considers the intent of this schedule and all applicable Council policies and guidelines and the submission of any advisory group, property owner or tenant.

RT-1

District Schedule

1 INTENT AND OVERVIEW

1.1 Intent

The intent of this schedule is primarily to permit side-by-side duplexes.

Without limitation, applicable Council policies and guidelines for consideration include the **Multiple Conversion Dwelling Guidelines (RT-1 and RT-2 Districts)**.

1.2 Overview

The table below provides an overview of the outright and conditional approval uses in the RT-1 district, categorized by the minimum site area required, where applicable. Applicable density, form and placement regulations in section 3 of this schedule are cross-referenced in the third column.

| Minimum Site Area | Use | Density, Form and Placement Regulations |
|----------------------|---|---|
| 780 m² | Duplex | 3.1 |
| 445 m² | Single Detached House or Single Detached House with Secondary Suite | 3.1 |
| | Other uses in section 2.1 of this schedule | 3.1 |

2 USE REGULATIONS

2.1 Outright and Conditional Approval Uses

All outright and conditional approval uses are subject to all other provisions of this by-law, including Section 2, Section 10 and Section 11, and compliance with the regulations of this schedule including section 2.2.

The uses identified in the table below as outright approval uses are permitted in this district and will be issued a permit.

The uses identified in the table below as conditional approval uses may be approved in this district by the Director of Planning, with or without conditions, if the Director of Planning considers:

- (a) the intent of this schedule and all applicable Council policies and guidelines; and
- (b) the submission of any advisory group, property owner or tenant.

Uses are listed under their general land use category. Applicable use-specific regulations in section 2.2 of this schedule are cross-referenced in the third column. Cross-references to applicable use-specific regulations are provided for information purposes only and do not form part of this by-law.

| Use | Approval | Use-Specific Regulations |
|--|-------------|--------------------------|
| Agricultural Uses | | |
| Urban Farm - Class A | Conditional | |
| Cultural and Recreational Uses | | |
| Community Centre or Neighbourhood House | Conditional | |
| Library, in combination with Community Centre | Conditional | |
| Park or Playground | Conditional | |
| Dwelling Uses | | |
| Duplex | Outright | 2.2.1 |
| Mixed-Use Residential Building | Conditional | 2.2.2 |
| Multiple Conversion Dwelling, containing 2 dwelling units | Outright | 2.2.3 |
| Multiple Conversion Dwelling, not permitted as an outright approval use and resulting from the conversion of a building existing on the site as of June 18, 1956 | Conditional | 2.2.4 |
| Seniors Supportive or Assisted Housing | Conditional | |
| Single Detached House | Outright | |
| Single Detached House with Secondary Suite | Conditional | |
| Institutional Uses | | |
| Ambulance Station | Conditional | |
| Child Day Care Facility | Conditional | |
| Church | Conditional | |
| Community Care Facility - Class A | Outright | 2.2.5 |
| Community Care Facility - Class B | Conditional | |
| Group Residence | Conditional | |
| Hospital | Conditional | |
| Public Authority Use, essential in this district | Conditional | |
| School - Elementary or Secondary | Conditional | |
| Social Service Centre | Conditional | |

| Use | Approval | Use-Specific Regulations |
|--|-------------|--------------------------|
| Office Uses | | |
| Temporary Sales Office | Conditional | |
| Parking Uses | | |
| Parking Area, ancillary to a principal use on an adjacent site | Conditional | |
| Retail Uses | | |
| Farmers' Market | Conditional | 2.2.6 |
| Neighbourhood Grocery Store | Conditional | |
| Public Bike Share | Conditional | |
| Service Uses | | |
| Bed and Breakfast Accommodation | Conditional | |
| Short Term Rental Accommodation | Conditional | |
| Utility and Communication Uses | | |
| Public Utility | Conditional | |
| uncategorized | | |
| Accessory Buildings, customarily ancillary to any use listed in this section 2.1 | Outright | 2.2.7 |
| Accessory Buildings, customarily ancillary to any use listed in this section 2.1 and not permitted as an outright approval use | Conditional | |
| Accessory Uses, customarily ancillary to any outright approval use listed in this section 2.1 | Outright | |
| Accessory Uses, customarily ancillary to any conditional approval use listed in this section 2.1 | Conditional | |
| Deposition or extraction of material, which alters the configuration of the land | Conditional | |

2.2 Use-Specific Regulations

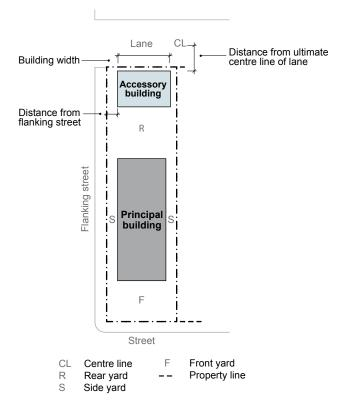
- 2.2.1 Duplex units must be in a side-by-side configuration.
- 2.2.2 The only non-dwelling use permitted in a mixed-use residential building is neighbourhood grocery store.
- 2.2.3 Multiple conversion dwelling containing 2 dwelling units is permitted as an outright approval use, if:
 - (a) there are no additions to the building;
 - (b) no housekeeping or sleeping units are created; and
 - (c) no development permit is issued until the requisite permits required by other by-laws that relate to design, construction and safety of buildings are issuable.

- 2.2.4 Multiple conversion dwelling that is not permitted as an outright approval use, resulting from the conversion of a building existing on the site as of June 18, 1956, may be permitted as a conditional approval use if:
 - (a) the Director of Planning considers the quality and liveability of the resulting units, the suitability of the building for conversion in terms of age and size, and the impact of the conversion on adjacent properties and the character of the area;
 - (b) where the multiple conversion dwelling contains more than 2 dwelling units, no additions are permitted; and
 - (c) no housekeeping or sleeping units are created.
- 2.2.5 Community care facility class A is subject to the regulations, variations and relaxations that apply to single detached house.
- 2.2.6 Farmers' market may be permitted if the Director of Planning considers the appropriateness of the use with respect to compatibility with nearby sites, parking, traffic, noise, hours of operation, size of facility and pedestrian amenity.
- 2.2.7 Accessory buildings customarily ancillary to any use listed in section 2.1 of this schedule, are permitted as an outright approval use if:
 - (a) no accessory building exceeds 3.7 m in height, measured to:
 - (i) the highest point of a flat roof,
 - (ii) the deck line of a mansard roof, or
 - (iii) the mean height between the eaves and the ridge of a gable, hip or gambrel roof,

provided that no portion of an accessory building exceeds 4.6 m in building height;

- (b) all accessory buildings are located:
 - (i) in the rear yard,
 - (ii) at least 3.1 m from the ultimate centre line of any rear or flanking lane, and
 - (iii) at least 1.5 m from a flanking street;

Diagram: Building placement for accessory building



- (c) the total floor area of all accessory buildings, measured to the extreme outer limits of the building, does not exceed 35% of the required minimum rear yard, or 48 m², whichever is the greater; and
- (d) the combined building width for all accessory buildings does not exceed 80% of the width of the site at the rear property line.

3 DENSITY, FORM AND PLACEMENT REGULATIONS

This section contains density, form and placement regulations organized by use.

3.1 All Uses

Duplex, single detached house, single detached house with secondary suite, and all other uses in this district are subject to the following regulations.

3.1.1 Density and Floor Area

3.1.1.1 The maximum floor space ratio is 0.60.

3.1.2 Building Form and Placement

| | Regulations | RT-1 |
|---------|---|-----------------------|
| 3.1.2.1 | Minimum site area for: | |
| | (a) duplex | 780 m² |
| | (b) single detached house or single detached house with secondary suite | 445 m² |
| 3.1.2.2 | Maximum building height | 6.1 m and 1 storey |
| 3.1.2.3 | Minimum front yard depth | 7.3 m |
| 3.1.2.4 | Minimum side yard width where the site width: | |
| | (a) does not exceed 15.0 m | 10% of the site width |
| | (b) exceeds 15.0 m | 1.5 m |
| 3.1.2.5 | Minimum rear yard depth | 10.7 m |
| 3.1.2.6 | Maximum site coverage for all buildings | 45% of the site area |

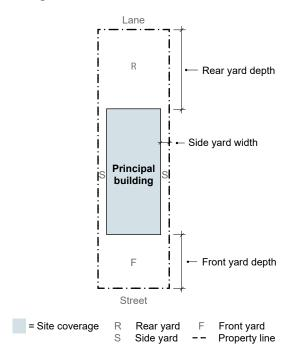
Site Area

3.1.2.7 The Director of Planning may decrease the minimum site area if the existing lot is of lesser site area on record in the Land Title Office.

Rear Yard

3.1.2.8 Despite the minimum rear yard depth in section 3.1.2.5 above, where the rear of a site abuts a lane, the required minimum rear yard depth will be decreased by the distance between the rear property line and the ultimate centre line of the lane.

Diagram: Building placement for principal building



4 GENERAL REGULATIONS

All uses in this district are subject to the following regulations.

4.1 Computation of Floor Area

- 4.1.1 Computation of floor area must include:
 - (a) all floors, including earthen floor, measured to the extreme outer limits of the building including accessory buildings; and
 - (b) stairways, fire escapes, elevator shafts, and other features that the Director of Planning considers similar to the foregoing, measured by their gross cross-sectional areas and included in the measurements for each floor at which they are located.
- 4.1.2 Computation of floor area must exclude:
 - (a) balconies and decks, and any other appurtenances that the Director of Planning considers similar to the foregoing, provided that the total area of these exclusions does not exceed 8% of the permitted floor area:
 - (b) patios and roof decks, if the Director of Planning considers the impact on privacy and overlook;
 - (c) where floors are used for off-street parking and loading, the taking on or discharging of passengers, bicycle storage in multiple conversion dwellings containing 3 or more dwelling units, or uses that the Director of Planning considers similar to the foregoing, those floors or portions thereof, which are located:
 - (i) at or below base surface, provided that the maximum exclusion for a parking space does not exceed 7.3 m in length, or
 - above base surface and where developed as off-street parking are contained in an accessory building located in the rear yard, provided that the maximum exclusion for a parking space does not exceed 7.3 m in length;
 - (d) child day care facilities to a maximum floor area of 10% of the permitted floor area, if the Director of Planning is satisfied that there is a need for a child day care facility in the immediate neighbourhood;
 - (e) areas of undeveloped floors that are located:
 - (i) above the highest storey or partial storey, and to which there is no permanent means of access other than a hatch, or
 - (ii) adjacent to a storey or partial storey with a ceiling height of less than 1.2 m;
 - (f) floors located at or below finished grade with a ceiling height of less than 1.2 m;
 - (g) entries, porches and verandahs, and covered porches above the first storey, if:
 - (i) the side facing the street or rear property line is open or protected by guards that do not exceed the required minimum height, and

- (ii) the total area of these exclusions, when combined with the balcony and deck exclusions under section **4.1.2(a)** above, does not exceed 13% of the permitted floor area; and
- (h) unconditioned floor areas with a ceiling height or height to the underside of joists of less than 2.0 m, located below the floors of entries, porches and verandahs complying with section **4.1.2(g)** above, to which there is no access from the interior of the building.

4.2 Site Coverage

4.2.1 The maximum site coverage for any portion of the site used as parking area is 30% except where the principal use of the site is a parking area.

RT-2

District Schedule

1 INTENT AND OVERVIEW

1.1 Intent

The intent of this schedule is primarily to permit duplexes and to conditionally permit low density multiple dwelling development.

Without limitation, applicable Council policies and guidelines for consideration include the RT-2 Multiple Dwelling Guidelines and Multiple Conversion Dwelling Guidelines (RT-1 and RT-2 Districts).

1.2 Overview

The table below provides an overview of the outright and conditional approval uses in the RT-2 district, categorized by the minimum site area required, where applicable. Applicable density, form and placement regulations in section 3 of this schedule are cross-referenced in the third column.

| Minimum Site Area | Use | Density, Form and Placement Regulations |
|----------------------|--|---|
| 668 m² | Multiple Dwelling | 3.1 |
| 445 m² | Duplex | 3.2 |
| | Seniors Supportive or Assisted Housing | 3.1 |
| | Other uses in section 2.1 of this schedule | 3.2 |

2 USE REGULATIONS

2.1 Outright and Conditional Approval Uses

All outright and conditional approval uses are subject to all other provisions of this by-law, including **Section 2**, **Section 10** and **Section 11**, and compliance with the regulations of this schedule including section **2.2**.

The uses identified in the table below as outright approval uses are permitted in this district and will be issued a permit.

The uses identified in the table below as conditional approval uses may be approved in this district by the Director of Planning, with or without conditions, if the Director of Planning considers:

- (a) the intent of this schedule and all applicable Council policies and guidelines; and
- (b) the submission of any advisory group, property owner or tenant.

Uses are listed under their general land use category. Applicable use-specific regulations in section 2.2 of this schedule are cross-referenced in the third column. Cross-references to applicable use-specific regulations are provided for information purposes only and do not form part of this by-law.

| Use | Approval | Use-Specific Regulations |
|--|-------------|-----------------------------|
| Agricultural Uses | | |
| Urban Farm - Class A | Conditional | |
| Cultural and Recreational Uses | | |
| Club | Conditional | 2.2.1 |
| Community Centre or Neighbourhood House | Conditional | |
| Library, in combination with Community Centre | Conditional | |
| Park or Playground | Conditional | |
| Dwelling Uses | | |
| Duplex | Outright | |
| Mixed-Use Residential Building | Conditional | 2.2.2 |
| Multiple Conversion Dwelling, containing 2 dwelling units | Outright | 2.2.3 |
| Multiple Conversion Dwelling, not permitted as an outright approval use and resulting from the conversion of a building existing on the site as of June 18, 1956 | Conditional | 2.2.4 |
| Multiple Dwelling | Conditional | |
| Seniors Supportive or Assisted Housing | Conditional | |
| Single Detached House | Outright | |
| Single Detached House with Secondary Suite | Conditional | |
| Institutional Uses | | |
| Ambulance Station | Conditional | |
| Child Day Care Facility | Conditional | |
| Church | Conditional | |
| Community Care Facility - Class A | Outright | 2.2.5 |
| Community Care Facility - Class B | Conditional | |
| Group Residence | Conditional | |
| Hospital | Conditional | |
| Public Authority Use, essential in this district | Conditional | |

| Use | Approval | Use-Specific Regulations |
|--|-------------|-----------------------------|
| School - Elementary or Secondary | Conditional | |
| Office Uses | | |
| Temporary Sales Office | Conditional | |
| Parking Uses | | |
| Parking Area, ancillary to a principal use on an adjacent site | Conditional | |
| Retail Uses | | |
| Farmers' Market | Conditional | 2.2.6 |
| Neighbourhood Grocery Store | Conditional | |
| Public Bike Share | Conditional | |
| Service Uses | | |
| Bed and Breakfast Accommodation | Conditional | |
| Short Term Rental Accommodation | Conditional | |
| Utility and Communication Uses | | |
| Public Utility | Conditional | |
| uncategorized | | |
| Accessory Buildings, customarily ancillary to any use listed in this section 2.1 | Outright | 2.2.7 |
| Accessory Buildings, customarily ancillary to any use listed in this section 2.1 and not permitted as an outright approval use | Conditional | |
| Accessory Uses, customarily ancillary to any outright approval use listed in this section 2.1 | Outright | |
| Accessory Uses, customarily ancillary to any conditional approval use listed in this section 2.1 | Conditional | |
| Deposition or extraction of material, which alters the configuration of the land | Conditional | |

2.2 Use-Specific Regulations

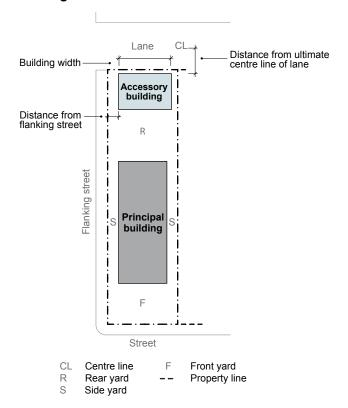
- 2.2.1 Club may be permitted if no commercial activities are carried on and the use does not adversely impact adjacent dwelling uses.
- 2.2.2 The only non-dwelling use permitted in a mixed-use residential building is neighbourhood grocery store.
- 2.2.3 Multiple conversion dwelling containing 2 dwelling units is permitted as an outright approval use if:
 - (a) there are no additions to the building;
 - (b) no housekeeping or sleeping units are created; and

- (c) no development permit is issued until the requisite permits required by other by-laws that relate to design, construction and safety of buildings are issuable.
- 2.2.4 Multiple conversion dwelling that is not permitted as an outright approval use, resulting from the conversion of a building existing on the site as of June 18, 1956, may be permitted as a conditional approval use if:
 - (a) the Director of Planning considers the quality and liveability of the resulting units, the suitability of the building for conversion in terms of age and size, and the impact of the conversion on adjacent properties and the character of the area; and
 - (b) where the multiple conversion dwelling contains more than 2 dwelling units, there are no additions to the building.
- 2.2.5 Community care facility class A is subject to the regulations, variations and relaxations that apply to single detached house.
- 2.2.6 Farmers' market may be permitted if the Director of Planning considers the appropriateness of the use with respect to compatibility with nearby sites, parking, traffic, noise, hours of operation, size of facility and pedestrian amenity.
- 2.2.7 Accessory buildings customarily ancillary to any use listed in section 2.1 of this schedule, are permitted as an outright approval use if:
 - (a) no accessory building exceeds 3.7 m in height, measured to:
 - (i) the highest point of a flat roof,
 - (ii) the deck line of a mansard roof, or
 - (iii) the mean height between the eaves and the ridge of a gable, hip or gambrel roof,

provided that no portion of an accessory building exceeds 4.6 m in building height;

- (b) all accessory buildings are located:
 - (i) in the rear yard,
 - (ii) at least 3.1 m from the ultimate centre line of any rear or flanking lane, and
 - (iii) at least 1.5 m from a flanking street;

Diagram: Building placement for accessory building



- (c) the total floor area of all accessory buildings, measured to the extreme outer limits of the building, does not exceed 35% of the required minimum rear yard, or 48 m², whichever is the greater; and
- (d) the combined building width for all accessory buildings does not exceed 80% of the width of the site at the rear property line.

3 DENSITY, FORM AND PLACEMENT REGULATIONS

This section contains density, form and placement regulations organized by use.

3.1 Multiple Dwelling and Seniors Supportive or Assisted Housing

Multiple dwelling and seniors supportive or assisted housing are subject to the following regulations.

3.1.1 Density and Floor Area

3.1.1.1 The maximum floor space ratio is 0.75.

3.1.2 Building Form and Placement

| | Regulations | RT-2 |
|---------|---|-----------------------|
| 3.1.2.1 | Minimum site area for multiple dwelling | 668 m² |
| 3.1.2.2 | Maximum building height | 9.2 m |
| 3.1.2.3 | Minimum front yard depth | 7.3 m |
| 3.1.2.4 | Minimum side yard width where the site width: | |
| | (a) does not exceed 15.0 m | 10% of the site width |
| | (b) exceeds 15.0 m | 1.5 m |
| 3.1.2.5 | Minimum rear yard depth | 10.7 m |
| 3.1.2.6 | Maximum site coverage for all buildings | 40% of the site area |

Building Height

3.1.2.7 Despite the maximum building height in section **3.1.2.2** above, a building must not have more than 2 storeys plus a cellar or 1 storey plus a basement.

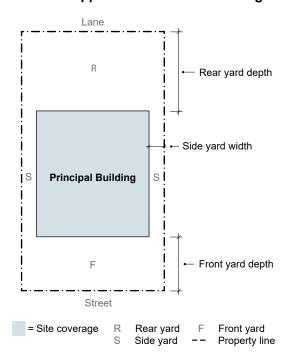
Rear Yard

3.1.2.8 Despite the minimum rear yard depth in section **3.1.2.5** above, where the rear of a site abuts a lane, the required minimum rear yard depth will be decreased by the distance between the rear property line and the ultimate centre line of the lane.

Site Coverage

- 3.1.2.9 Despite the maximum site coverage in section 3.1.2.6 above, where no principal building exceeds 6.1 m or 1 storey plus a cellar in building height, the maximum site coverage is 55% of the site area.
- 3.1.2.10 Maximum site coverage includes coverage of the site by all buildings, surface parking, manoeuvring aisles, driveways, loading areas and other vehicular facilities.

Diagram: Building placement for multiple dwelling and senior supportive or assisted housing



3.2 Other Uses

Duplex and all other uses not regulated by section 3.1 of this schedule are subject to the following regulations.

3.2.1 Density and Floor Area

3.2.1.1 The maximum floor space ratio is 0.60.

3.2.2 Building Form and Placement

| | Regulations | RT-2 |
|---------|---|-----------------------|
| 3.2.2.1 | Minimum site area for duplex | 445 m² |
| 3.2.2.2 | Maximum building height | 9.2 m |
| 3.2.2.3 | Minimum front yard depth | 7.3 m |
| 3.2.2.4 | Minimum side yard width where the site width: | |
| | (a) does not exceed 15.0 m | 10% of the site width |
| | (b) exceeds 15.0 m | 1.5 m |
| 3.2.2.5 | Minimum rear yard depth | 10.7 m |
| 3.2.2.6 | Maximum site coverage for all buildings | 45% of the site area |

Site Area

3.2.2.7 The Director of Planning may decrease the minimum site area if the lot was on record in the Land Title Office prior to September 7, 1965, and has a site area of not less than 353 m².

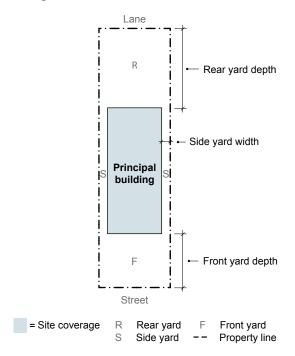
Building Height

3.2.2.8 Despite the maximum building height in section **3.2.2.2** above, a building must not have more than 2 storeys plus a cellar or 1 storey plus a basement.

Rear Yard

3.2.2.9 Despite the minimum rear yard depth in section 3.2.2.5 above, where the rear of a site abuts a lane, the minimum required rear yard depth will be decreased by the distance between the rear property line and the ultimate centre line of the lane.

Diagram: Building placement for principal building



4 GENERAL REGULATIONS

All uses in this district are subject to the following regulations.

4.1 Computation of Floor Area

- 4.1.1 Computation of floor area must include:
 - (a) all floors, including earthen floor, measured to the extreme outer limits of the building including accessory buildings; and
 - (b) stairways, fire escapes, elevator shafts, and other features that the Director of Planning considers similar to the foregoing, measured by their gross cross-sectional areas and included in the measurements for each floor at which they are located.
- 4.1.2 Computation of floor area must exclude:
 - (a) balconies and decks, and any other appurtenances that the Director of Planning considers similar to the foregoing, provided that the total area of these exclusions does not exceed 8% of the permitted floor area:
 - (b) patios and roof decks, if the Director of Planning considers the impact on privacy and overlook;
 - (c) where floors are used for off-street parking and loading, the taking on or discharging of passengers, bicycle storage in multiple conversion dwellings containing 3 or more dwelling units or in multiple dwellings, or uses that the Director of Planning considers similar to the foregoing, those floors or portions thereof, which are located:
 - (i) at or below base surface, provided that the maximum exclusion for a parking space does not exceed 7.3 m in length, or
 - above base surface and where developed as off-street parking are contained in an accessory building located in the rear yard, provided that the maximum exclusion for a parking space does not exceed 7.3 m in length;
 - (d) child day care facilities to a maximum floor area of 10% of the permitted floor area, if the Director of Planning is satisfied that there is a need for a child day care facility in the immediate neighbourhood;
 - (e) areas of undeveloped floors that are located:
 - (i) above the highest storey or partial storey, and to which there is no permanent means of access other than a hatch, or
 - (ii) adjacent to a storey or partial storey with a ceiling height of less than 1.2 m;
 - (f) floors located at or below finished grade with a ceiling height of less than 1.2 m;
 - (g) entries, porches and verandahs, and covered porches above the first storey, if:
 - (i) the side facing the street or rear property line is open or protected by guards that do not exceed the required minimum height, and

- (ii) the total area of these exclusions, when combined with the balcony and deck exclusions under section **4.1.2(a)** above, does not exceed 13% of the permitted floor area; and
- (h) unconditioned floor areas with a ceiling height or height to the underside of joists of less than 2.0 m, located below the floors of entries, porches and verandahs complying with section 4.1.2(g) above, to which there is no access from the interior of the building.

4.2 Yards: Measurement

4.2.1 Where a building line has been established pursuant to section **8.1.2** of this by-law, such building line will be deemed to be the southerly boundary of any required rear yard on lands described in "Plan A" of Part III of **Schedule E** of this by-law, despite any dimension contained herein.

4.3 Site Coverage

4.3.1 The maximum site coverage for any portion of the site used as parking area is 30% except where the principal use of the site is a parking area.

4.4 Horizontal Angle of Daylight

- 4.4.1 Each habitable room must have at least 1 window on an exterior wall of a building.
- 4.4.2 For the purposes of section 4.4.1 above, habitable room means any room except a bathroom or kitchen.
- 4.4.3 Each exterior window must be located so that a plane or planes extending from the window and formed by an angle of 50 degrees, or 2 angles with a sum of 70 degrees, will encounter no obstruction over a distance of 24.0 m.
- 4.4.4 The plane or planes referred to in section **4.4.3** above must be measured horizontally from the centre of the bottom of each window.
- 4.4.5 An obstruction referred to in section **4.4.3** above means:
 - (a) any part of the same building excluding permitted projections; or
 - (b) the largest building permitted on any adjoining site.
- 4.4.6 The Director of Planning may vary the horizontal angle of daylight requirement if:
 - (a) the Director of Planning considers all applicable Council policies and guidelines; and
 - (b) the minimum distance of unobstructed view is not less than 3.7 m.

RT-3

District Schedule

1 INTENT AND OVERVIEW

1.1 Intent

The intent of this schedule is to encourage the retention of neighbourhood and streetscape character, particularly through the retention, renovation and restoration of existing character buildings. Redevelopment is encouraged on sites with existing buildings of style and form that are inconsistent with the area's pre-1920 architecture. Emphasis is placed on the external design of additions to existing buildings and new buildings to encourage the preservation of the historic architectural character of the area. Floor area incentives are included to achieve the creation of affordable housing and the rehabilitation of original buildings that are important to the neighbourhood's character.

Without limitation, applicable Council policies and guidelines for consideration include the **Strathcona**/ **Kiwassa RT-3 Guidelines**.

1.2 Overview

The table below provides an overview of the outright and conditional approval uses in the RT-3 district, categorized by the minimum site area required, where applicable. Applicable density, form and placement regulations in section 3 of this schedule are cross-referenced in the third column.

| Minimum Site Area | Use | Density, Form and Placement Regulations |
|----------------------|--|---|
| 1,850 m² | Hospital, in the case of a specifically designed facility not being a conversion | 3.1 |
| 510 m² | Multiple Dwelling | 3.1 |
| 510 m² | Rooming House | 3.1 |
| 418 m² | Infill | 3.1 |
| | Duplex | 3.1 |
| 260 m² | Single Detached House or Single Detached House with Secondary Suite | 3.1 |
| | Other uses in section 2.1 of this schedule | 3.1 |

2 USE REGULATIONS

2.1 Outright and Conditional Approval Uses

All outright and conditional approval uses are subject to all other provisions of this by-law, including **Section 2**, **Section 10** and **Section 11**, and compliance with the regulations of this schedule including section **2.2**.

The uses identified in the table below as outright approval uses are permitted in this district and will be issued a permit.

The uses identified in the table below as conditional approval uses may be approved in this district by the Director of Planning, with or without conditions, if the Director of Planning considers:

- (a) the intent of this schedule and all applicable Council policies and guidelines; and
- (b) the submission of any advisory group, property owner or tenant.

Uses are listed under their general land use category. Applicable use-specific regulations in section 2.2 of this schedule are cross-referenced in the third column. Cross-references to applicable use-specific regulations are provided for information purposes only and do not form part of this by-law.

| Use | Approval | Use-Specific Regulations |
|---|-------------|-----------------------------|
| Agricultural Uses | | |
| Urban Farm - Class A | Conditional | |
| Cultural and Recreational Uses | | |
| Artist Studio | Conditional | |
| Club | Conditional | 2.2.1 |
| Community Centre or Neighbourhood House | Conditional | |
| Library, in combination with Community Centre | Conditional | |
| Park or Playground | Conditional | |
| Dwelling Uses | | |
| Duplex | Conditional | |
| Duplex, in combination with another principal building | Conditional | 2.2.2 |
| Infill | Conditional | |
| Micro Dwelling | Conditional | |
| Mixed-Use Residential Building | Conditional | 2.2.3 |
| Multiple Conversion Dwelling, containing 2 dwelling units | Outright | 2.2.4 |
| Multiple Conversion Dwelling, not permitted as an outright approval use and resulting from the conversion of a building existing on the site as of November 3, 1992 | Conditional | 2.2.5 |
| Multiple Dwelling | Conditional | |

| Use | Approval | Use-Specific Regulations |
|--|-------------|--------------------------|
| Multiple Dwelling, in combination with another principal building | Conditional | 2.2.2 |
| Residential Unit associated with and forming an integral part of an Artist Studio | Conditional | |
| Rooming House | Conditional | |
| Seniors Supportive or Assisted Housing | Conditional | |
| Single Detached House | Conditional | |
| Single Detached House, in combination with another principal building | Conditional | 2.2.2 |
| Single Detached House with Secondary Suite | Conditional | |
| Single Detached House with Secondary Suite, in combination with another principal building | Conditional | 2.2.2 |
| Institutional Uses | | |
| Ambulance Station | Conditional | |
| Child Day Care Facility | Conditional | |
| Church | Conditional | |
| Community Care Facility - Class A | Conditional | 2.2.6 |
| Community Care Facility - Class B | Conditional | |
| Group Residence | Conditional | |
| Hospital | Conditional | |
| Public Authority Use, essential in this district | Conditional | |
| School - Elementary or Secondary | Conditional | |
| Social Service Centre | Conditional | |
| Office Uses | | |
| Temporary Sales Office | Conditional | |
| Parking Uses | | |
| Parking Area, ancillary to a principal use on an adjacent site | Conditional | |
| Retail Uses | | |
| Farmers' Market | Conditional | 2.2.7 |
| Neighbourhood Grocery Store | Conditional | |
| Public Bike Share | Conditional | |
| Service Uses | | |
| Bed and Breakfast Accommodation | Conditional | |
| Short Term Rental Accommodation | Conditional | |
| Utility and Communication Uses | | |
| Public Utility | Conditional | |

| Use | Approval | Use-Specific Regulations |
|---|-------------|-----------------------------|
| uncategorized | | |
| Accessory Buildings, customarily ancillary to any use listed in this section 2.1 | Outright | 2.2.8, 2.2.9 |
| Accessory Buildings, customarily ancillary to any use listed in this section 2.1 and not permitted as an outright approval use | Conditional | |
| Accessory Uses, customarily ancillary to any outright approval use listed in this section 2.1 | Outright | |
| Accessory Uses, customarily ancillary to any conditional approval use listed in this section 2.1 | Conditional | |
| Any other use that is not specifically listed in this section 2.1 but which was existing as of November 3, 1992, and either has a valid development permit or existed prior to June 18, 1956 | Conditional | |
| Deposition or extraction of material, which alters the configuration of the land | Conditional | |

2.2 Use-Specific Regulations

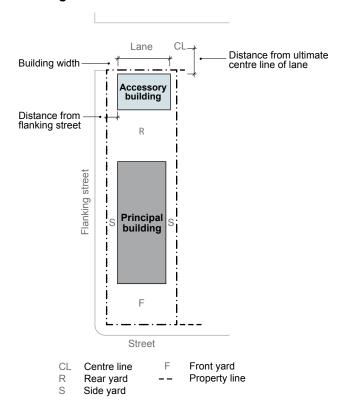
- 2.2.1 Club may be permitted if no commercial activities are carried on and the use does not adversely impact adjacent dwelling uses.
- 2.2.2 The Director of Planning may permit more than 1 principal building on a site if the Director of Planning considers:
 - (a) the height, bulk, location and overall design of the building or buildings and their impact on the site, surrounding buildings, streets and existing views;
 - (b) the amount of open space;
 - (c) the preservation of the character and general amenity desired for the area; and
 - (d) the intent of this schedule and all applicable Council policies and guidelines.
- 2.2.3 The only non-dwelling use permitted in a mixed-use residential building is neighbourhood grocery store.
- 2.2.4 Multiple conversion dwelling containing 2 dwelling units is permitted as an outright approval use if:
 - (a) there are no additions or exterior alterations to the building, except as required under section 2.2.4(b) below; and
 - (b) no development permit is issued until the requisite permits required by other by-laws that relate to design, construction and safety of buildings are issuable.

- 2.2.5 Multiple conversion dwelling that is not permitted as an outright approval use, resulting from the conversion of a building existing on the site as of November 3, 1992, may be permitted as a conditional approval use if the Director of Planning considers the quality and liveability of the resulting units, the suitability of the building for conversion in terms of age and size, and the impact of the conversion on adjacent properties and the character of the area.
- 2.2.6 Community care facility class A is subject to the regulations, variations and relaxations that apply to single detached house.
- 2.2.7 Farmers' market may be permitted if the Director of Planning considers the appropriateness of the use with respect to compatibility with nearby sites, parking, traffic, noise, hours of operation, size of facility and pedestrian amenity.
- 2.2.8 Accessory buildings customarily ancillary to any use listed in section 2.1 of this schedule, are permitted as an outright approval use if:
 - (a) no accessory building exceeds 3.7 m in height, measured to:
 - (i) the highest point of a flat roof,
 - (ii) the deck line of a mansard roof, or
 - (iii) the mean height between the eaves and the ridge of a gable, hip or gambrel roof,

provided that no portion of an accessory building exceeds 4.6 m in building height;

- (b) all accessory buildings are located:
 - (i) in the rear yard,
 - (ii) at least 3.1 m from the ultimate centre line of any rear or flanking lane, and
 - (iii) at least 1.5 m from a flanking street;

Diagram: Building placement for accessory building



- (c) the total floor area of all accessory buildings, measured to the extreme outer limits of the building, does not exceed 35% of the required minimum rear yard, or 48 m², whichever is the greater; and
- (d) the combined building width for all accessory buildings does not exceed 80% of the width of the site at the rear property line.



2.2.9 The Director of Planning may vary the floor area and site coverage regulations for accessory buildings provided that in developments with a carport or garage, the Director of Planning considers the impact on neighbouring sites of building height, shadow, open space and landscaping.

3 DENSITY, FORM AND PLACEMENT REGULATIONS

This section contains density, form and placement regulations organized by use.

3.1 All Uses

Multiple dwelling, rooming house, infill, duplex, single detached house, single detached house with secondary suite, and all other uses in this district are subject to the following regulations.

3.1.1 Density and Floor Area

- 3.1.1.1 The maximum floor space ratio is 0.60, except that:
 - (a) for multiple dwelling, duplex, single detached house, single detached house with secondary suite, multiple conversion dwelling, seniors supportive or assisted housing, rooming house, or a development with more than 1 principal building, the Director of Planning may increase the permitted floor space ratio to 0.75; and
 - (b) for infill, the Director of Planning may increase the permitted floor space ratio to 0.95 for the overall site,

if the Director of Planning considers: the height, bulk, location and overall design of the building or buildings and their impact on the site, surrounding buildings, streets and existing views; the amount of open space; the preservation of the character and general amenity desired for the area; and the intent of this schedule and all applicable Council policies and guidelines.

- 3.1.1.2 The Director of Planning may also increase the permitted floor space ratio in accordance with section **3.1.2.21** of this schedule.
- 3.1.1.3 Despite section **3.1.1.1** above and **Section 11** of this by-law, the maximum floor space ratio is 0.75 for a hospital that is a specifically designed facility not being a conversion.

3.1.2 Building Form and Placement

| | Regulations | RT-3 |
|---------|---|--------|
| 3.1.2.1 | Minimum site area for: | |
| | (a) multiple dwelling | 510 m² |
| | (b) duplex | 260 m² |
| | (c) single detached house or single detached house with secondary suite | 260 m² |
| | (d) infill | 418 m² |

| | Regulations | RT-3 |
|---------|---|---|
| | (e) rooming house | 510 m² |
| | (f) hospital that is a specifically designed facility not being a conversion, despite Section 11 of this by-law | 1,850 m² |
| 3.1.2.2 | Maximum site frontage for: | |
| | (a) multiple dwelling | a single lot or 2 adjoining lots on record in the Land Title Office prior to |
| | (b) community care facility - class B | November 3, 1992 |
| | (c) group residence | |
| 3.1.2.3 | Maximum building height | 10.7 m and 3 storeys |
| 3.1.2.4 | Minimum front yard depth | the average depth of the front yards of the 2 adjacent sites on each side of the site |
| 3.1.2.5 | Maximum front yard depth | 3.7 m |
| 3.1.2.6 | Minimum side yard width where the site width: | |
| | (a) does not exceed 15.0 m | 10% of the site width |
| | (b) exceeds 15.0 m | 1.5 m |
| 3.1.2.7 | Minimum rear yard depth | 20.0 m |
| 3.1.2.8 | Maximum site coverage for all buildings | 45% of the site area |

Site Area

3.1.2.9 The Director of Planning may decrease the minimum site area in sections 3.1.2.1(b) and 3.1.2.1(c) above if the lot was on record in the Land Title Office prior to November 3, 1992.

Site Frontage

3.1.2.10 Despite the maximum site frontage in section **3.1.2.2** above, the combined frontage of adjoining lots must not exceed 15.3 m.

Building Height

3.1.2.11 Despite the maximum building height in section **3.1.2.3** above, the third storey must be a partial storey not exceeding 50% of the storey immediately below.

- 3.1.2.12 The Director of Planning may increase the maximum building height where:
 - (a) the height of the adjacent building on each side of the site exceeds the maximum building height, provided that the maximum building height does not exceed the average of the 2 adjacent buildings; or
 - (b) the natural grade is substantially below the grade of the street or the lane adjoining the site, provided that the maximum building height is the lesser of 11.9 m or 3 storeys where the third storey is a partial storey not exceeding 50% of the storey immediately below.
- 3.1.2.13 Despite the maximum building height in section 3.1.2.3 above, where more than 1 principal building is permitted on a site, any of those buildings or any portion thereof that will be situated closer to the rear property line than the distance of the rear yard required by section 3.1.2.7 above must have a height not exceeding the lesser of:
 - (a) 8.5 m and 3 storeys, not including a basement, where the third storey is a partial storey not exceeding 50% of the storey immediately below; or
 - (b) 8.5 m and 2 storeys, including a basement, where the second storey is a partial storey not exceeding 50% of the storey immediately below.

Front Yard

- 3.1.2.14 Despite the minimum front yard depth in section **3.1.2.4** above:
 - (a) where an adjacent site is vacant, it is deemed to have a front yard depth of 3.7 m;
 - (b) if 1 or more of the adjacent sites front on a street other than that of the

Diagram: Building placement for multiple dwelling

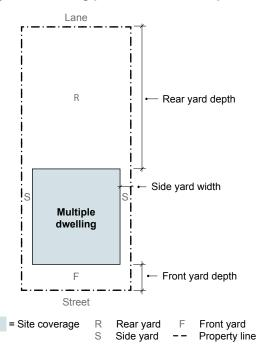
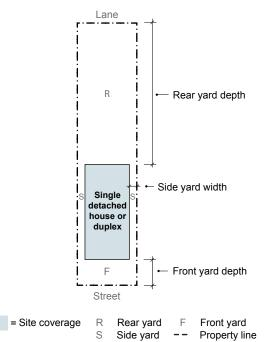


Diagram: Building placement for duplex, single detached house or single detached house with secondary suite



- development site or the adjacent sites are separated by a street or lane, then such adjacent sites will not be used in computing the average; and
- (c) where the site is adjacent to a flanking street or lane, the average depth will be computed using the remainder of the adjacent sites.
- 3.1.2.15 The Director of Planning may increase the maximum front yard depth where existing buildings on adjoining sites already exceed the maximum front yard depth in section 3.1.2.5 above and the increase would provide for a consistent front yard.

Side Yard

- 3.1.2.16 In the case of multiple conversion dwelling, infill, and a development with more than 1 principal building on a site, the Director of Planning may vary the minimum side yard width, if the Director of Planning considers:
 - (a) the height, bulk, location and overall design of the building or buildings and their impact on the site, surrounding buildings, streets and existing views;
 - (b) the amount of open space;
 - (c) the preservation of the character and general amenity desired for the area; and
 - (d) the intent of this schedule and all applicable Council policies and guidelines.

Rear Yard

- 3.1.2.17 Despite the minimum rear yard depth in section **3.1.2.7** above, where the rear of a site abuts a lane, the required minimum rear yard depth will be decreased by the distance between the rear property line and the ultimate centre line of the lane.
- 3.1.2.18 The Director of Planning may reduce the required minimum rear yard depth where adjoining existing buildings do not meet the minimum rear yard in section **3.1.2.7** above.
- 3.1.2.19 In the case of multiple conversion dwelling, infill, and a development with more than 1 principal building on a site, the Director of Planning may vary the minimum rear yard depth if the Director of Planning considers:
 - (a) the height, bulk, location and overall design of the building or buildings and their impact on the site, surrounding buildings, streets and existing views;

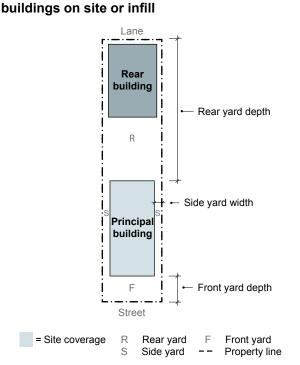


Diagram: Building placement for 2 principal

- (b) the amount of open space;
- (c) the preservation of the character and general amenity desired for the area; and
- (d) the intent of this schedule and all applicable Council policies and guidelines.

Site Coverage

3.1.2.20 In the case of infill and a development with more than 1 principal building on a site, the Director of Planning may increase the maximum site coverage to a maximum of 50% of the site area.

Additional Discretion to Vary Regulations

- 3.1.2.21 If the Director of Planning considers the intent of this schedule and all applicable Council policies and guidelines, the Director of Planning may vary any regulation in this section **3.1** and any regulation in section **4.4** of this schedule:
 - (a) for multiple dwelling or seniors supportive or assisted housing, provided that:
 - (i) it is demonstrated that the variation will serve to accomplish the provision of affordable housing,
 - (ii) a minimum of 25% of total dwelling units within any building must be owned or leased by a government or non-profit housing society, for housing persons with disabilities or individuals or families of low income or providing housing for mixed-income groups, and
 - (iii) the maximum floor space ratio does not exceed 1.00;
 - (b) for multiple conversion dwelling or infill on a corner site, for the purpose of preserving pre-1920 buildings important to the character of the neighbourhood;
 - (c) for an existing single detached house, single detached house with secondary suite, or duplex, provided that the building:
 - (i) is consistent with the pre-1920 character of the neighbourhood, and
 - (ii) replicates a previously existing or existing building on the site, including restoration of a building's original form, features, materials and decoration; and
 - (d) for any existing building to allow for minor alterations to provide increased efficiency and liveability of the building in order to maintain the pre-1920 building character of the neighbourhood and to recognize that some existing buildings exceed regulations established under this schedule.

4 GENERAL REGULATIONS

All uses in this district are subject to the following regulations except section **4.4**, which only applies to conditional approval uses in this district.

4.1 Computation of Floor Area

- 4.1.1 Computation of floor area must include:
 - (a) all floors, including earthen floor, measured to the extreme outer limits of the building including accessory buildings; and
 - (b) stairways, fire escapes, elevator shafts, and other features that the Director of Planning considers similar to the foregoing, measured by their gross cross-sectional areas and included in the measurements for each floor at which they are located.
- 4.1.2 Computation of floor area must exclude:
 - balconies and decks, and any other appurtenances that the Director of Planning considers similar to the foregoing, provided that the total area of these exclusions does not exceed 8% of the permitted floor area;
 - (b) patios and roof decks, if the Director of Planning considers the impact on privacy and overlook;
 - (c) where floors are used for off-street parking and loading, the taking on or discharging of passengers, bicycle storage in multiple conversion dwellings containing 3 or more dwelling units, or in multiple dwellings, artist studios, residential units associated with and forming an integral part of an artist studio, or uses that the Director of Planning considers similar to the foregoing, those floors or portions thereof, which are located:
 - (i) at or below base surface, provided that the maximum exclusion for a parking space does not exceed 7.3 m in length, or
 - (ii) above base surface and where developed as off-street parking are contained in an accessory building located in the rear yard, provided that the maximum exclusion for a parking space does not exceed 7.3 m in length;
 - (d) child day care facilities to a maximum floor area of 10% of the permitted floor area, if the Director of Planning is satisfied that there is a need for a child day care facility in the immediate neighbourhood;
 - (e) areas of undeveloped floors that are located:
 - (i) above the highest storey or partial storey, and to which there is no permanent means of access other than a hatch, or
 - (ii) adjacent to a storey or partial storey with a ceiling height of less than 1.2 m;
 - (f) floors located at or below finished grade with a ceiling height of less than 1.2 m;

- (g) entries, porches and verandahs, and covered porches above the first storey, if the side facing the street or rear property line is open or protected by guards that do not exceed the required minimum height;
- (h) fire escapes, on a building existing on the site as of November 3, 1992, which are designed to meet City requirements for secondary egress; and
- (i) unconditioned floor areas with a ceiling height or height to the underside of joists of less than 2.0 m, located below the floors of entries, porches and verandahs complying with section **4.1.2(g)** above, to which there is no access from the interior of the building.

4.2 Building Height: Measurement

4.2.1 Building height in this district must be measured from a hypothetical surface determined by joining the existing grades at the intersections of the hypothetical lines defining the front and rear yards and the side property lines, except that if the Director of Planning is of the opinion that the hypothetical surface determined by joining the existing grades is not compatible with the existing grades of adjoining sites or general topography of the area, the Director of Planning may instead require that height be measured from base surface.

4.3 Site Coverage

4.3.1 The maximum site coverage for any portion of the site used as parking area is 30%, except where the principal use of the site is a parking area.

4.4 External Design

- 4.4.1 This section 4.4 only applies to conditional approval uses in this district.
- 4.4.2 For the purpose of sections **4.4.3** and **4.4.4** below, the principal facade means the building face that is situated closest to the front property line.
- 4.4.3 The principal facade must have:
 - (a) a maximum width of 6.1 m;
 - (b) a principal access by means of a straight staircase at right angles to the street, leading to a firststorey entry, porch or verandah; and
 - (c) a single principal entrance with single or double doors.
- 4.4.4 Except for the principal facade, all facades facing the front property line must be set back at least 3.0 m from the required front yard.
- 4.4.5 Exterior design, materials and details are subject to the following considerations:

- (a) all building facades must be characterized by the following:
 - (i) the style and form of architecture, external finishes and details to be consistent with those residential buildings in this district listed in the Vancouver Heritage Register, and
 - (ii) the floor of the first storey to be a minimum of 0.9 m and a maximum of 2.0 m above grade;
- (b) the Director of Planning may vary the requirements in this section **4.4.5** where a facade is not visible from a street or a lane; and
- (c) the Director of Planning may vary the requirements in this section **4.4.5** for additions and new construction involving a rear facade, to allow for decks, roof decks, solariums and similar building features, provided the overall design, materials and detail are compatible with the principal building and consistent with the intent of this schedule.
- 4.4.6 For renovations or additions to existing buildings and for new construction, window openings and proportions and doors must approximate windows and doors on the majority of residential buildings in this district listed in the Vancouver Heritage Register.
- 4.4.7 Roofs must be characterized by the following:
 - (a) gable, multiple gable, hip-on-gable or "classic box" low-pitch hipped style; and
 - (b) shingle finish.
- 4.4.8 The Director of Planning may vary the requirements of sections 4.4.3 to 4.4.7 above provided that:
 - (a) the development is consistent with residential buildings in this district listed in the Vancouver Heritage Register;
 - (b) a consistent form is achieved for every building on the site; and
 - (c) the development reflects the character of the streetscape or lane and is compatible with the design of buildings on adjoining sites.
- 4.4.9 The Director of Planning may require the retention of any 1 or more of the following architectural or ornamental features involving existing buildings:
 - (a) window, door and roof decoration;
 - (b) bay windows;
 - (c) tower and turret features;
 - (d) hand rails and balusters; and
 - (e) wood tracery and bargeboard.
- 4.4.10 The Director of Planning may vary any regulation in this section **4.4** in accordance with section **3.1.2.21** of this schedule.

RT-4, RT-4A, RT-4N and RT-4AN

Districts Schedule

1 INTENT AND OVERVIEW

1.1 Intent

The intent of this schedule is to encourage the retention of existing residential structures and to maintain a residential neighbourhood character. In the RT-4 and RT-4N districts, emphasis is placed on the external design of all new buildings and additions being compatible with the historical character of the area, and on being neighbourly in scale and placement. In the RT-4 and RT-4N districts, this emphasis is limited to certain uses.

In the RT-4N and RT-4AN districts, acoustic regulations in **Section 10** of this by-law apply to dwelling units close to arterial streets.

Without limitation, applicable Council policies and guidelines for consideration include the RT-4, RT-4A, RT-4A, RT-4AN, RT-5, RT-5N and RT-6 Guidelines.

1.2 Overview

The table below provides an overview of the outright and conditional approval uses in the RT-4, RT-4A, RT-4N and RT-4AN districts, categorized by the minimum site area required, where applicable. Applicable density, form and placement regulations in section 3 of this schedule are cross-referenced in the third column.

| Minimum Site Area | Use | Density, Form and Placement Regulations |
|----------------------|---|---|
| | Duplex | 3.1 |
| 306 m² | Single Detached House or Single Detached House with Secondary Suite | 3.1 |
| | Other uses in section 2.1 of this schedule | 3.1 |

2 USE REGULATIONS

2.1 Outright and Conditional Approval Uses

All outright and conditional approval uses are subject to all other provisions of this by-law, including **Section 2**, **Section 10** and **Section 11**, and compliance with the regulations of this schedule including section **2.2**.

The uses identified in the table below as outright approval uses are permitted in these districts and will be issued a permit.

The uses identified in the table below as conditional approval uses may be approved in these districts by the Director of Planning, with or without conditions, if the Director of Planning considers:

- (a) the intent of this schedule and all applicable Council policies and guidelines; and
- (b) the submission of any advisory group, property owner or tenant.

Uses are listed under their general land use category. Applicable use-specific regulations in section 2.2 of this schedule are cross-referenced in the third column. Cross-references to applicable use-specific regulations are provided for information purposes only and do not form part of this by-law.

| Use | Approval | Use-Specific Regulations |
|---|-------------|-----------------------------|
| Agricultural Uses | | |
| Urban Farm - Class A | Conditional | |
| Cultural and Recreational Uses | | |
| Community Centre or Neighbourhood House | Conditional | |
| Library, in combination with Community Centre | Conditional | |
| Park or Playground | Conditional | |
| Dwelling Uses | | |
| Duplex, only in the RT-4A and RT-4AN districts | Outright | |
| Duplex, only in the RT-4 and RT-4N districts | Conditional | |
| Infill | Conditional | |
| Mixed-Use Residential Building | Conditional | 2.2.1 |
| Multiple Conversion Dwelling, containing 2 dwelling units | Outright | 2.2.2 |
| Multiple Conversion Dwelling, not permitted as an outright approval use and resulting from the conversion of a building existing on the site as of December 6, 1977 | Conditional | 2.2.3 |
| Seniors Supportive or Assisted Housing | Conditional | |
| Single Detached House, only in the RT-4A and RT-4AN districts | Outright | |
| Single Detached House, only in the RT-4 and RT-4N districts | Conditional | |
| Single Detached House with Secondary Suite | Conditional | |

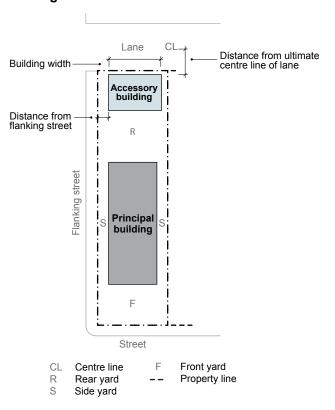
| Use | Approval | Use-Specific Regulations |
|--|-------------|-----------------------------|
| Institutional Uses | | |
| Ambulance Station | Conditional | |
| Child Day Care Facility | Conditional | |
| Church | Conditional | |
| Community Care Facility - Class A | Outright | 2.2.4 |
| Community Care Facility - Class B | Conditional | |
| Group Residence | Conditional | |
| Hospital | Conditional | |
| Public Authority Use, essential in these districts | Conditional | |
| School - Elementary or Secondary | Conditional | |
| Social Service Centre | Conditional | |
| Office Uses | | |
| Temporary Sales Office | Conditional | |
| Retail Uses | | |
| Farmers' Market | Conditional | 2.2.5 |
| Neighbourhood Grocery Store | Conditional | |
| Public Bike Share | Conditional | |
| Service Uses | | |
| Bed and Breakfast Accommodation | Conditional | |
| Short Term Rental Accommodation | Conditional | |
| Utility and Communication Uses | | |
| Public Utility | Conditional | |
| uncategorized | | |
| Accessory Buildings, customarily ancillary to any use listed in this section 2.1 | Outright | 2.2.6, 2.2.7 |
| Accessory Buildings, customarily ancillary to any use listed in this section 2.1 and not permitted as an outright approval use | Conditional | |
| Accessory Uses, customarily ancillary to any outright approval use listed in this section 2.1 | Outright | |
| Accessory Uses, customarily ancillary to any conditional approval use listed in this section 2.1 | Conditional | |
| Deposition or extraction of material, which alters the configuration of the land | Conditional | |

2.2 Use-Specific Regulations

- 2.2.1 The only non-dwelling use permitted in a mixed-use residential building is neighbourhood grocery store.
- 2.2.2 Multiple conversion dwelling containing 2 dwelling units is permitted as an outright approval use if:
 - (a) there are no additions to the building;
 - (b) no housekeeping or sleeping units are created; and
 - (c) no development permit is issued until the requisite permits required by other by-laws that relate to design, construction and safety of buildings are issuable.
- 2.2.3 Multiple conversion dwelling that is not permitted as an outright approval use, resulting from the conversion of a building existing on the site as of December 6, 1977, may be permitted as a conditional approval use if:
 - (a) the Director of Planning considers the quality and liveability of the resulting units, the suitability of the building for conversion in terms of age and size, and the impact of the conversion on adjacent properties and the character of the area;
 - (b) building additions are in keeping with the character of the building; and
 - (c) no housekeeping or sleeping units are created.
- 2.2.4 Community care facility class A is subject to the regulations, variations and relaxations that apply to single detached house.
- 2.2.5 Farmers' market may be permitted if the Director of Planning considers the appropriateness of the use with respect to compatibility with nearby sites, parking, traffic, noise, hours of operation, size of facility and pedestrian amenity.
- 2.2.6 Accessory buildings customarily ancillary to any use listed in section **2.1** of this schedule, are permitted as an outright approval use if:
 - (a) no accessory building exceeds 3.7 m in height, measured to:
 - (i) the highest point of a flat roof,
 - (ii) the deck line of a mansard roof, or
 - (iii) the mean height between the eaves and the ridge of a gable, hip or gambrel roof,
 - provided that no portion of an accessory building exceeds 4.6 m in building height;
 - (b) all accessory buildings are located:
 - (i) in the rear yard,
 - (ii) at least 3.1 m from the ultimate centre line of any rear or flanking lane, and

- (iii) at least 1.5 m from a flanking street;
- (c) the total floor area of all accessory buildings, measured to the extreme outer limits of the building, does not exceed 35% of the required minimum rear yard, or 48 m², whichever is the greater;
- (d) the combined building width for all accessory buildings does not exceed 80% of the width of the site at the rear property line; and
- (e) roof decks and decks are not located on an accessory building.
- 2.2.7 The Director of Planning may vary the floor area and site coverage regulations for accessory buildings and sections 4.7 and 4.8 of the Parking By-law provided that:
 - the Director of Planning is satisfied that adequate off-street parking on any site less than 36.6 m in depth cannot otherwise be accommodated; and
 - (b) in developments with a carport or garage, the Director of Planning considers the impact on neighbouring sites of building height, shadow, open space and landscaping.

Diagram: Building placement for accessory building



3 DENSITY, FORM AND PLACEMENT REGULATIONS

This section contains density, form and placement regulations organized by use.

3.1 All Uses

Duplex, single detached house, single detached house with secondary suite, uses involving character house retention, and all other uses in these districts are subject to the following regulations.

3.1.1 Density and Floor Area

3.1.1.1 The maximum floor space ratio is 0.60.

3.1.2 Building Form and Placement

| | Regulations | RT-4, RT-4A, RT-4N and RT-4AN |
|---------|---|-------------------------------|
| 3.1.2.1 | Minimum site area for: | |
| | (a) duplex | 306 m² |
| | (b) single detached house or single detached house with secondary suite | |
| 3.1.2.2 | Maximum building height | 10.7 m and 3 storeys |
| 3.1.2.3 | Minimum front yard depth | 7.3 m |
| 3.1.2.4 | Minimum side yard width where the site width: | |
| | (a) does not exceed 15.0 m | 10% of the site width |
| | (b) exceeds 15.0 m | 1.5 m |
| 3.1.2.5 | Minimum rear yard depth | 10.7 m |
| 3.1.2.6 | Maximum site coverage for all buildings | 45% of the site area |

Site Area

- 3.1.2.7 The Director of Planning may decrease the minimum site area if:
 - (a) the lot was on record in the Land Title Office prior to August 10, 1976; or
 - (b) the lot is consistent in width and area with parcels in the established blockface and development would be consistent with established lawful development in the blockface.

Building Height

3.1.2.8 Despite the maximum building height in section 3.1.2.2 above, the third storey must be a partial storey not exceeding 50% of the storey immediately below.

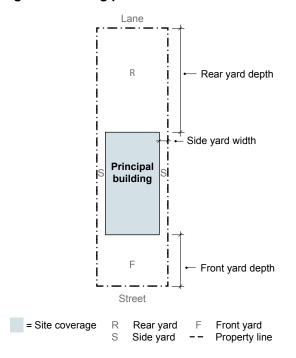
Front Yard

3.1.2.9 The Director of Planning may decrease the minimum front yard depth if the Director of Planning considers the depths of the adjacent front yards, the intent of this schedule and all applicable Council policies and guidelines.

Side Yard

3.1.2.10 For infill, the Director of Planning may decrease the minimum side yard width in order to maintain the character of the neighbourhood, including where possible the retention of existing buildings, if the Director of Planning considers the intent of this schedule and all applicable Council policies and guidelines.

Diagram: Building placement for all uses



Rear Yard

- 3.1.2.11 Despite the minimum rear yard depth in section 3.1.2.5 above, where the rear of a site abuts a lane, the required minimum rear yard depth will be decreased by the distance between the rear property line and the ultimate centre line of the lane.
- 3.1.2.12 For infill, the Director of Planning may decrease the minimum rear yard depth in order to maintain the character of the neighbourhood, including where possible the retention of existing buildings, if the Director of Planning considers the intent of this schedule and all applicable Council policies and guidelines.

4 GENERAL REGULATIONS

All uses in these districts are subject to the following regulations.

4.1 Computation of Floor Area

- 4.1.1 Computation of floor area must include:
 - (a) all floors, including earthen floor, measured to the extreme outer limits of the building including accessory buildings; and
 - (b) stairways, fire escapes, elevator shafts and other features that the Director of Planning considers similar to the foregoing, measured by their gross cross-sectional areas and included in the measurements for each floor at which they are located.
- 4.1.2 Computation of floor area must exclude:
 - (a) balconies and decks, and any other appurtenances that the Director of Planning considers similar to the foregoing, provided that the total area of these exclusions does not exceed 8% of the permitted floor area:
 - (b) patios and roof decks, if the Director of Planning considers the impact on privacy and overlook;
 - (c) where floors are used for off-street parking and loading, the taking on or discharging of passengers, bicycle storage in multiple conversion dwellings containing 3 or more dwelling units, or uses that the Director of Planning considers similar to the foregoing, those floors or portions thereof, which are located:
 - (i) at or below base surface, provided that the maximum exclusion for a parking space does not exceed 7.3 m in length, or
 - (ii) above base surface and where developed as off-street parking are contained in an accessory building located in the rear yard, provided that the maximum exclusion for a parking space does not exceed 7.3 m in length;
 - (d) child day care facilities to a maximum floor area of 10% of the permitted floor area, if the Director of Planning is satisfied that there is a need for a child day care facility in the immediate neighbourhood;
 - (e) areas of undeveloped floors that are located:
 - (i) above the highest storey or partial storey, and to which there is no permanent means of access other than a hatch, or
 - (ii) adjacent to a storey or partial storey with a ceiling height of less than 1.2 m;
 - (f) floors located at or below finished grade with a ceiling height of less than 1.2 m;
 - (g) entries, porches and verandahs, and covered porches above the first storey, if:
 - (i) the side facing the street or rear property line is open or protected by guards that do not exceed the required minimum height, and

- (ii) the total area of these exclusions, when combined with the balcony and deck exclusions under section **4.1.2(a)** above, does not exceed 13% of the permitted floor area; and
- (h) unconditioned floor areas with a ceiling height or height to the underside of joists of less than 2.0 m, located below the floors of entries, porches and verandahs complying with section **4.1.2(g)** above, to which there is no access from the interior of the building.

4.2 Site Coverage

4.2.1 The maximum site coverage for any portion of the site used as parking area is 30%.

RT-5 and RT-5N

Districts Schedule

1 INTENT AND OVERVIEW

1.1 Intent

The intent of this schedule is to strongly encourage the retention and renovation of existing character houses by providing incentives such as increased floor area, additional dwelling units, and additional relaxation provisions. New development has an emphasis on preserving consistency with existing lot patterns, and compatibility with neighbourhood character while also providing variety in housing choices.

In the RT-5N district, acoustic regulations in **Section 10** of this by-law apply to dwelling units close to arterial streets.

Without limitation, applicable Council policies and guidelines for consideration include the RT-4, RT-4A, RT-4AN, RT-5N and RT-6 Guidelines.

1.2 Overview

The table below provides an overview of the outright and conditional approval uses in the RT-5 and RT-5N districts, categorized by the minimum site area required, where applicable. Applicable density, form and placement regulations in section 3 of this schedule are cross-referenced in the third column.

| Minimum Site Area | Use | Density, Form and Placement Regulations |
|----------------------|--|---|
| 338 m² | Multiple Dwelling | 3.1 |
| 330 111 | Multiple Dwelling, in combination with another principal building | 3.1 |
| 306 m² | Duplex or Duplex with Secondary Suite | 3.2 |
| | Single Detached House or a Single Detached House with Secondary Suite | 3.2 |
| 300 111 | Single Detached House, in combination with another Single Detached House or a Single Detached House with Secondary Suite | 3.2 |
| | Other uses in section 2.1 of this schedule | 3.2 |

2 USE REGULATIONS

2.1 Outright and Conditional Approval Uses

All outright and conditional approval uses are subject to all other provisions of this by-law, including **Section 2**, **Section 10** and **Section 11**, and compliance with the regulations of this schedule including section **2.2**.

The uses identified in the table below as outright approval uses are permitted in these districts and will be issued a permit.

The uses identified in the table below as conditional approval uses may be approved in these districts by the Director of Planning, with or without conditions, if the Director of Planning considers:

- (a) the intent of this schedule and all applicable Council policies and guidelines; and
- (b) the submission of any advisory group, property owner or tenant.

Uses are listed under their general land use category. Applicable use-specific regulations in section 2.2 of this schedule are cross-referenced in the third column. Cross-references to applicable use-specific regulations are provided for information purposes only and do not form part of this by-law.

| Use | Approval | Use-Specific Regulations |
|--|-------------|--------------------------|
| Agricultural Uses | | |
| Urban Farm - Class A | Conditional | 2.2.1 |
| Cultural and Recreational Uses | | |
| Club | Conditional | 2.2.1, 2.2.2 |
| Community Centre or Neighbourhood House | Conditional | 2.2.1 |
| Library, in combination with Community Centre | Conditional | 2.2.1 |
| Park or Playground | Conditional | 2.2.1 |
| Dwelling Uses | | |
| Duplex | Outright | 2.2.1 |
| Duplex with Secondary Suite | Conditional | 2.2.1, 2.2.3 |
| Infill, in combination with the retention of a character house existing on the site as of January 16, 2018 | Conditional | 2.2.1 |
| Infill, existing on the site as of January 16, 2018 | Conditional | 2.2.1 |
| Laneway House | Conditional | 2.2.1, 2.2.4 |
| Mixed-Use Residential Building | Conditional | 2.2.1, 2.2.5 |
| Multiple Conversion Dwelling, containing 2 dwelling units | Outright | 2.2.1, 2.2.6 |
| Multiple Conversion Dwelling, not permitted as an outright approval use and resulting from the conversion of a character house existing on the site as of January 16, 2018 | Conditional | 2.2.1, 2.2.7 |

| Use | Approval | Use-Specific Regulations |
|--|-------------|--------------------------|
| Multiple Conversion Dwelling, not permitted as an outright approval use and existing on the site as of January 16, 2018 | Conditional | 2.2.1, 2.2.8 |
| Multiple Dwelling | Conditional | 2.2.1 |
| Multiple Dwelling, in combination with another principal building | Conditional | 2.2.1, 2.2.9, 2.2.10 |
| Principal Dwelling Unit with Lock-off Unit | Conditional | 2.2.1, 2.2.11 |
| Seniors Supportive or Assisted Housing | Conditional | 2.2.1 |
| Single Detached House | Outright | 2.2.1 |
| Single Detached House with Secondary Suite | Conditional | 2.2.1 |
| Single Detached House, in combination with another Single Detached House or a Single Detached House with Secondary Suite | Conditional | 2.2.1, 2.2.9, 2.2.10 |
| Institutional Uses | | |
| Ambulance Station | Conditional | 2.2.1 |
| Child Day Care Facility | Conditional | 2.2.1 |
| Church | Conditional | 2.2.1 |
| Community Care Facility - Class A | Outright | 2.2.1, 2.2.12 |
| Community Care Facility - Class B | Conditional | 2.2.1 |
| Group Residence | Conditional | 2.2.1 |
| Hospital | Conditional | 2.2.1 |
| Public Authority Use, essential in these districts | Conditional | 2.2.1 |
| School - Elementary or Secondary | Conditional | 2.2.1 |
| Social Service Centre | Conditional | 2.2.1 |
| Office Uses | | |
| Temporary Sales Office | Conditional | 2.2.1 |
| Retail Uses | | |
| Farmers' Market | Conditional | 2.2.1, 2.2.13 |
| Neighbourhood Grocery Store | Conditional | 2.2.1 |
| Public Bike Share | Conditional | 2.2.1 |
| Service Uses | | |
| Bed and Breakfast Accommodation | Conditional | 2.2.1 |
| Short Term Rental Accommodation | Conditional | 2.2.1 |
| Utility and Communication Uses | | |
| Public Utility | Conditional | 2.2.1 |

| Use | Approval | Use-Specific Regulations |
|--|-------------|-----------------------------|
| uncategorized | | |
| Accessory Buildings, customarily ancillary to any use listed in this section 2.1 | Outright | 2.2.14, 2.2.15 |
| Accessory Buildings, customarily ancillary to any use listed in this section 2.1 and not permitted as an outright approval use | Conditional | |
| Accessory Uses, customarily ancillary to any outright approval use listed in this section 2.1 | Outright | |
| Accessory Uses, customarily ancillary to any conditional approval use listed in this section 2.1 | Conditional | |
| Deposition or extraction of material, which alters the configuration of the land | Conditional | |

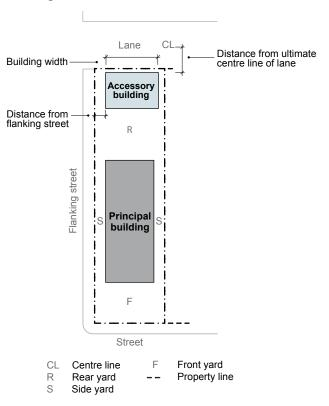
2.2 Use-Specific Regulations

- 2.2.1 Where an existing character house is demolished in order to allow for new development, the use is limited to single detached house or single detached house with secondary suite, and laneway house, unless the character house is demolished in order to allow for new development on an under-utilized lot.
- 2.2.2 Club may be permitted if no commercial activities are carried on and the use does not adversely impact dwelling uses.
- 2.2.3 Duplex with secondary suite must have no more than 1 secondary suite for each dwelling unit.
- 2.2.4 Laneway house must be in combination with a single detached house or single detached house with secondary suite, which is the only principal building on the site. Laneway house is regulated by Section 11 of this by-law and sections 3 and 4 of this schedule do not apply.
- 2.2.5 The only non-dwelling use permitted in a mixed-use residential building is neighbourhood grocery store.
- 2.2.6 Multiple conversion dwelling containing 2 dwelling units is permitted as an outright approval use if:
 - (a) there are no additions to the building;
 - (b) no housekeeping or sleeping units are created; and
 - (c) no development permit is issued until the requisite permits required by other by-laws that relate to design, construction and safety of buildings are issuable.
- 2.2.7 Multiple conversion dwelling that is not permitted as an outright approval use, resulting from the conversion of a character house existing on the site as of January 16, 2018, may be permitted as a conditional approval use if it contains no housekeeping or sleeping units.

- 2.2.8 Multiple conversion dwelling that is not permitted as an outright approval use, and that was existing on the site as of January 16, 2018, may be permitted as a conditional approval use if:
 - (a) additions are in keeping with the character of the building; and
 - (b) no housekeeping or sleeping units are created.
- 2.2.9 The Director of Planning may permit more than 1 principal building on a site with a multiple dwelling or single detached house, if the Director of Planning considers:
 - (a) the building height, bulk, location and overall design of the buildings and their impact on the site, surrounding buildings, streets and existing views;
 - (b) the amount of open space and the impact of the overall design on the general amenity of the area;
 - (c) the preservation of the character and general amenity desired for the area; and
 - (d) the intent of this schedule and all applicable Council policies and guidelines.
- 2.2.10 Where there is more than 1 principal building on a site, at least 1 principal building must be located in the rear yard.
- 2.2.11 Principal dwelling unit with lock-off unit may be permitted only in:
 - (a) a duplex or single detached house and there may be no more than 1 lock-off unit for each dwelling unit; and
 - (b) a duplex with secondary suite if there is only 1 secondary suite and only 1 lock-off unit, and the lock-off unit is in the dwelling unit without a secondary suite.
- 2.2.12 Community care facility class A is subject to the regulations, variations and relaxations that apply to single detached house.
- 2.2.13 Farmers' market may be permitted if the Director of Planning considers the appropriateness of the use with respect to compatibility with nearby sites, parking, traffic, noise, hours of operation, size of facility and pedestrian amenity.
- 2.2.14 Accessory buildings customarily ancillary to any use listed in section **2.1** of this schedule, are permitted as an outright approval use if:
 - (a) no accessory building exceeds 3.7 m in height, measured to:
 - (i) the highest point of a flat roof,
 - (ii) the deck line of a mansard roof, or
 - (iii) the mean height between the eaves and the ridge of a gable, hip or gambrel roof,
 - provided that no portion of an accessory building exceeds 4.6 m in building height;
 - (b) all accessory buildings are located:

- (i) in the rear yard,
- (ii) at least 3.1 m from the ultimate centre line of any rear or flanking lane, and
- (iii) at least 1.5 m from a flanking street;
- (c) the total floor area of all accessory buildings, measured to the extreme outer limits of the building, does not exceed:
 - (i) 48 m² for duplex and duplex with secondary suite, and
 - (ii) 35% of the required minimum rear yard, or 48 m², whichever is the greater, for all other uses;
- (d) the combined building width for all accessory buildings does not exceed 80% of the width of the site at the rear property line; and
- (e) roof decks and decks are not located on an accessory building.

Diagram: Building placement for accessory building



- 2.2.15 The Director of Planning may vary the floor area and site coverage regulations for accessory buildings and sections 4.7 and 4.8 of the **Parking By-law** provided that:
 - (a) the Director of Planning is satisfied that adequate off-street parking on any site less than 36.6 m in depth cannot otherwise be accommodated; and
 - (b) in developments with a carport or garage, the Director of Planning considers the impact on neighbouring sites of building height, shadow, open space and landscaping.

3 DENSITY, FORM AND PLACEMENT REGULATIONS

This section contains density, form and placement regulations organized by use.

3.1 Multiple Dwelling, and Multiple Dwelling in Combination with Another Principal Building

Multiple dwelling, and multiple dwelling in combination with another principal building, are subject to the following regulations.

3.1.1 Density and Floor Area

3.1.1.1 On a site:

- (a) without an existing character house; or
- (b) where an existing character house is demolished in order to allow for new development on an under-utilized lot,

the maximum floor space ratio is 0.60, except that the Director of Planning may increase the permitted floor space ratio to a maximum of 0.75 if the Director of Planning considers the intent of this schedule and all applicable Council policies and guidelines.

3.1.1.2 The total number of dwelling units on a site, including lock-off units and secondary suites, must not exceed 74 units per hectare.

3.1.2 Building Form and Placement

| | Regulations | RT-5 and RT-5N |
|---------|---|---|
| 3.1.2.1 | Minimum site area | 338 m² |
| 3.1.2.2 | Maximum site frontage | a single lot or 2 adjoining lots on record in the Land Title Office prior to January 16, 2018 |
| 3.1.2.3 | Maximum building height for: | |
| | (a) a building other than a rear building | 10.7 m and 3 storeys |
| | (b) a rear building | 7.7 m and 2 storeys |
| 3.1.2.4 | Minimum front yard depth | 7.3 m |
| 3.1.2.5 | Minimum side yard width where the site width: | |
| | (a) does not exceed 15.0 m | 10% of the site width |

| | Regulations | RT-5 and RT-5N |
|---------|---|-----------------------|
| | (b) exceeds 15.0 m | 1.5 m |
| 3.1.2.6 | Minimum rear yard depth where the average site depth: | |
| | (a) does not exceed 36.6 m | 10.7 m |
| | (b) exceeds 36.6 m | 30% of the site depth |
| 3.1.2.7 | Maximum site coverage for all buildings | 45% of the site area |
| 3.1.2.8 | Maximum building depth | 45% of the site depth |

Site Frontage

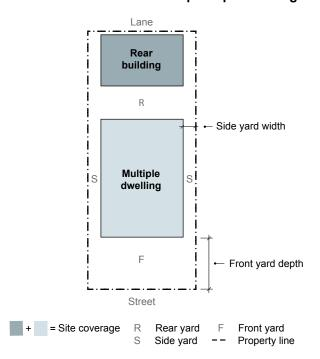
3.1.2.9 Despite the maximum site frontage in section3.1.2.2 above, the combined frontage of adjoining lots must not exceed 15.6 m.

Building Height

- 3.1.2.10 Despite the maximum building height:
 - (a) in section 3.1.2.3(a) above, the third storey of a building other than a rear building must be a partial storey not exceeding 50% of the storey immediately below; and
 - (b) in section 3.1.2.3(b) above, the second storey of a rear building must be a partial storey not exceeding 50% of the storey immediately below,

except that the Director of Planning may vary this requirement for a partial storey if the Director of Planning considers the intent of this schedule and all applicable Council policies and guidelines.

Diagram: Building placement for multiple dwelling in combination with another principal building



Rear Yard

3.1.2.11 Despite the minimum rear yard depth in section **3.1.2.6** above, where the rear of a site abuts a lane, the required minimum rear yard depth will be decreased by the distance between the rear property line and the ultimate centre line of the lane.

- 3.1.2.12 The Director of Planning may decrease the minimum rear yard depth if:
 - (a) at least 50% of the dwelling units within any building contain 2 or more bedrooms; and
 - (b) the Director of Planning considers the intent of this schedule and all applicable Council policies and guidelines.

Discretion to Vary Other Regulations

- 3.1.2.13 If the Director of Planning considers the intent of this schedule and all applicable Council policies and guidelines, the Director of Planning may vary:
 - (a) the minimum site area;
 - (b) the minimum front yard depth, provided that consideration is given to the depths of the adjacent front yards;
 - (c) the minimum side yard depth, provided that at least 50% of the dwelling units within any building contain 2 or more bedrooms; and
 - (d) the maximum building depth.

3.2 Other Uses

Duplex, duplex with secondary suite, single detached house, single detached house with secondary suite, uses involving character retention, and all other uses not regulated by section 3.1 of this schedule are subject to the following regulations.

3.2.1 Density and Floor Area

- 3.2.1.1 On a site with an existing character house that is retained, the Director of Planning may permit a maximum floor space ratio of:
 - (a) 0.75 to facilitate an addition to that character house; or
 - (b) 0.85 for infill in combination with the retention of that character house,

if the Director of Planning considers the intent of this schedule and all applicable Council policies and guidelines.

- 3.2.1.2 On a site where an existing character house is demolished in order to allow for construction of a new single detached house or single detached house with secondary suite, the maximum floor space ratio is 0.50, subject to section 3.2.1.3 below.
- 3.2.1.3 On a site without an existing character house, or a site where an existing character house is demolished in order to allow for new development on an under-utilized lot, the maximum floor space ratio is:
 - (a) 0.75 for duplex and duplex with secondary suite; and
 - (b) 0.60 for all other uses, except that if the Director of Planning considers the intent of this schedule and all applicable Council policies and guidelines, the Director of Planning may increase in the permitted floor space ratio to a maximum of:
 - (i) 0.75 for seniors supportive or assisted housing, or
 - (ii) 0.75 for single detached house in combination with another single detached house or a single detached house with secondary suite, provided that the floor space ratio for the principal building located in the rear yard does not exceed 0.25.
- 3.2.1.4 The total number of dwelling units on a site must not exceed:
 - (a) 74 units per hectare, including lock-off units and secondary suites, on a site with a site area of 338 m² or more, or a site with a character house; or
 - (b) 2 units, excluding lock-off units and secondary suites, for all other sites.

3.2.2 Building Form and Placement

| | Regulations | RT-5 and RT-5N |
|---------|--|-----------------------|
| 3.2.2.1 | Minimum site area for: | |
| | (a) duplex and duplex with secondary suite | |
| | (b) single detached house and single detached house with secondary suite | 306 m² |
| | (c) single detached house in combination with another single detached house or a single detached house with secondary suite | |
| 3.2.2.2 | Maximum building height for: | |
| | (a) a building other than a rear building | 10.7 m and 3 storeys |
| | (b) a rear building | 7.7 m and 2 storeys |
| 3.2.2.3 | Minimum front yard depth | 7.3 m |
| 3.2.2.4 | Minimum side yard width where the site width: | |
| | (a) does not exceed 15.0 m | 10% of the site width |
| | (b) exceeds 15.0 m | 1.5 m |
| 3.2.2.5 | Minimum rear yard depth where the average site depth: | |
| | (a) does not exceed 36.6 m | 10.7 m |
| | (b) exceeds 36.6 m | 30% of the site depth |
| 3.2.2.6 | Maximum site coverage for all buildings | 45% of the site area |
| 3.2.2.7 | Maximum building depth for: | |
| | (a) single detached house in combination with either another single detached house or a single detached house with secondary suite | no maximum |
| | (b) single detached house or single detached house with secondary suite | 35% of the site depth |
| | (c) all other uses | 45% of the site depth |

Site Area

3.2.2.8 The Director of Planning may decrease the minimum site area if:

- (a) the lot was on record in the Land Title Office prior to August 10, 1976; or
- (b) the lot is consistent in width and area with parcels in the established blockface and development would be consistent with established lawful development in the blockface.

Building Height

- 3.2.2.9 Despite the maximum building height:
 - in section 3.2.2.2(a) above, the third storey of a building other than a rear building must be a partial storey not exceeding 50% of the storey immediately below; and
 - (b) in section 3.2.2.2(b) above, the second storey of a rear building must be a partial storey not exceeding 50% of the storey immediately below,

except that the Director of Planning may vary this requirement for a partial storey if the Director of Planning considers the intent of this schedule and all applicable Council policies and guidelines.

Rear Yard

- 3.2.2.10 Despite the minimum rear yard depth in section 3.2.2.5 above, where the rear of a site abuts a lane, the required minimum rear yard depth will be decreased by the distance between the rear property line and the ultimate centre line of the lane.
- 3.2.2.11 For seniors supportive or assisted housing, the Director of Planning may decrease the minimum rear yard depth if the Director of Planning considers the intent of this schedule and all Council policies and guidelines.

Diagram: Building placement for single detached house in combination with another single detached house or single detached house with secondary suite

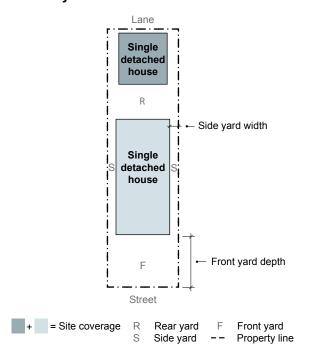
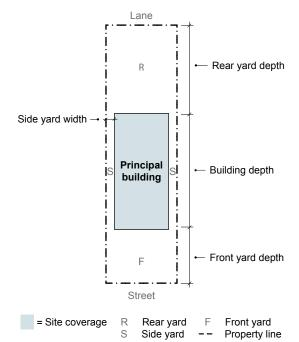


Diagram: Building placement for principal building



Discretion to Vary Other Regulations

- 3.2.2.12 If the Director of Planning considers the intent of this schedule and all applicable Council policies and guidelines, the Director of Planning may vary:
 - (a) the minimum front yard depth provided that consideration is given to the depths of the adjacent front yards;
 - (b) the minimum side yard width for seniors supportive or assisted housing; and
 - (c) the maximum building depth.

4 GENERAL REGULATIONS

All uses in these districts are subject to the following regulations.

4.1 Computation of Floor Area

- 4.1.1 Computation of floor area must include:
 - (a) all floors, including earthen floor, measured to the extreme outer limits of the building including accessory buildings; and
 - (b) stairways, fire escapes, elevator shafts and other features that the Director of Planning considers similar to the foregoing, measured by their gross cross-sectional areas and included in the measurements for each floor at which they are located.
- 4.1.2 Computation of floor area must exclude:
 - (a) balconies and decks, and any other appurtenances that the Director of Planning considers similar to the foregoing, provided that the total area of these exclusions does not exceed 8% of the permitted floor area:
 - (b) patios and roof decks, if the Director of Planning considers the impact on privacy and overlook;
 - (c) where floors are used for off-street parking and loading, the taking on or discharging of passengers, bicycle storage in multiple conversion dwellings containing 3 or more dwelling units or in multiple dwellings, or uses that the Director of Planning considers similar to the foregoing, those floors or portions thereof, which are located:
 - (i) at or below base surface, provided that the maximum exclusion for a parking space does not exceed 7.3 m in length, or
 - (ii) above base surface and where developed as off-street parking are contained in an accessory building or second principal building located in the rear of the site, provided that the maximum exclusion does not exceed 42 m² and 7.3 m in length;
 - (d) areas of undeveloped floors that are located:
 - (i) above the highest storey or partial storey, and to which there is no permanent means of access other than a hatch, or
 - (ii) adjacent to a storey or partial storey with a ceiling height of less than 1.2 m;
 - (e) floors located at or below finished grade with a ceiling height of less than 1.2 m;
 - (f) entries, porches and verandahs, and covered porches above the first storey if:
 - (i) the side facing the street or rear property line is open or protected by guards that do not exceed the required minimum height,
 - (ii) the total area of these exclusions, when combined with the balcony and deck exclusions under section **4.1.2(a)** above, does not exceed 13% of the permitted floor area,

- (iii) the ceiling height, excluding roof structure, of the total area being excluded does not exceed 3.1 m measured from the entry, porch or verandah floor, and
- (iv) for duplex and duplex with secondary suite, the depth of the total area being excluded for covered porches above the first storey does not exceed 1.8 m;
- (g) for duplex and duplex with secondary suite, areas of floors existing, proposed or as may be extended over open-to-below space located directly below sloping roof rafters or a sloping ceiling where the ceiling is directly attached to the underside of sloping roof rafters, and where the roof joists have a minimum 7:12 pitch and the related ceiling maintains the same pitch as the roof joists if:
 - (i) the distance from the floor to any part of the roof rafters or ceiling is no higher than 2.3 m and no lower than 1.2 m, both measured vertically, and
 - (ii) the excluded floor area does not exceed 10% of the permitted total floor area,
 - and despite the definition of "partial storey" in **Section 2** of this by-law, for the purposes of this schedule the maximum permitted floor area contained in a partial storey must not include floor area excluded in this section **4.1.2(g)**; and
- (h) unconditioned floor areas with a ceiling height or height to the underside of joists of less than 2.0 m, located below the floors of entries, porches and verandahs complying with section 4.1.2(f) above, to which there is no access from the interior of the building.

4.2 Dwelling Unit Density: Calculation

4.2.1 Where the calculation of dwelling units per hectare results in a fractional number, the number must be rounded to the nearest whole number and one-half must be rounded up.

4.3 Site Coverage

4.3.1 The maximum site coverage for any portion of the site used as parking area is 30%.

4.4 Building Depth: Measurement

4.4.1 Maximum building depth means the maximum distance between the required minimum front yard and the rear of a principal building.

4.5 External Design

- 4.5.1 For the purpose of this section **4.5**, "main entrance" means a door facing a street not being a lane, which is visible from the street and is located at or within 1.8 m of grade, or connected to grade by stairs or a ramp.
- 4.5.2 In a duplex or duplex with secondary suite:
 - (a) there must be 2 main entrances, 1 to each principal dwelling unit;

- (b) on a corner site, 1 main entrance must face the front street and 1 main entrance must face the flanking street; and
- (c) there must be an entry, porch or verandah at each main entrance, with a minimum width and depth of 1.8 m.
- 4.5.3 In a single detached house or single detached house with secondary suite, the roof design must comply with the following provisions:
 - (a) all roofs except for dormer roofs must be hip, gable or a combination of both forms, and must have a minimum slope of 7:12;
 - (b) dormer roofs must be gable, hip or shed in form and have a minimum slope of 4:12; and
 - (c) the maximum total width of dormer roofs provided on a partial storey above the second storey must not exceed:
 - (i) 50% of the width of the elevation of the storey below, for dormers oriented to the rear yard, street or flanking lane, and
 - (ii) 25% of the width of the elevation of the storey below, for dormers oriented to the interior side yard.
- 4.5.4 In a duplex or duplex with secondary suite, roof design must comply with the following provisions:
 - (a) all roofs except for dormer roofs must:
 - (i) have a slope not less than 7:12 and not more than 12:12,
 - (ii) be either hip or gable or a combination of both, and
 - (iii) intersect at its lower portion with the exterior wall face of the building or the vertical projection thereof at a line no higher than the lesser of 7.9 m above the base surface or the floor level of a partial storey or attic above the second storey;
 - (b) dormer roofs must be gable, hip or shed in form and must have a minimum slope of 4:12;
 - (c) the maximum total width of dormers provided on a partial storey above the second storey must not exceed 50% of the width of the elevation of the storey below;
 - (d) all exterior dormer walls must be set back a minimum of 0.6 m from the exterior face of the wall of the storey below; and
 - (e) despite section 4.5.4(d) above, 1 dormer, which faces an interior side yard and which provides headroom over a stair and any intermediate and top landings that provide access from the second storey to the partial storey above may have its face wall flush or continuous with the second storey exterior wall face below.
- 4.5.5 Exterior windows in a secondary suite or lock-off unit must have a minimum total glazing area of:
 - (a) 10% of the total floor area of the room, in each of the kitchen, living room and dining room; and

- (b) 5% of the total floor area of the room, in all other rooms, except bathrooms and laundry rooms.
- 4.5.6 The Director of Planning may vary the requirements of sections **4.5.2**, **4.5.4** and **4.5.5** above for a duplex or duplex with secondary suite if, in the opinion of the Director of Planning, the design meets the intent of the regulations for quality and durability of design and architectural expression.
- 4.5.7 The Director of Planning may vary any of the external design regulations in this section **4.5** if the Director of Planning considers the intent of this schedule and all applicable Council policies and guidelines, and the submission of any advisory group, property owner or tenant.

5 RELAXATIONS

- In the case of the placement of more than 1 principal building on a site, the Director of Planning may relax the minimum side yard requirements, the minimum rear yard requirements, and the requirements relating to the location of additional principal buildings prescribed in this schedule, where the literal enforcement of those regulations would result in unnecessary hardship, if the Director of Planning considers:
 - (a) the height, bulk, location and overall design of the building or buildings and their impact on the site, surrounding buildings, streets and existing views;
 - (b) the amount of open space and the impact of overall design on the general amenity of the area;
 - (c) the preservation of the character and general amenity desired for the area; and
 - (d) the intent of this schedule and all applicable Council policies and guidelines.

RT-6

District Schedule

1 INTENT AND OVERVIEW

1.1 Intent

The intent of this schedule is to encourage the retention, renovation and restoration of existing residential buildings that maintain the historic architectural style and building form consistent with the area. New development has an emphasis on preserving consistency with existing lot patterns and compatibility with neighbourhood character, while also providing variety in housing choices. Emphasis is placed on requiring the external design of buildings and additions to buildings to follow the proportions, rhythm and details of historic architectural features of the area.

Without limitation, applicable Council policies and guidelines for consideration include the RT-4, RT-4A, RT-4A, RT-4AN, RT-5, RT-5N and RT-6 Guidelines.

1.2 Overview

The table below provides an overview of the outright and conditional approval uses in the RT-6 district, categorized by the minimum site area required, where applicable. Applicable density, form and placement regulations in section 3 of this schedule are cross-referenced in the third column.

| Minimum Site Area | Use | Density, Form and Placement Regulations |
|----------------------|--|---|
| 220 m² | Multiple Dwelling | 3.1 |
| 338 m² | Multiple Dwelling, in combination with another principal building | 3.1 |
| | Duplex or Duplex with Secondary Suite | 3.2 |
| 306 m² | Single Detached House or a Single Detached House with Secondary Suite | 3.2 |
| 300 111 | Single Detached House, in combination with another Single Detached House or a Single Detached House with Secondary Suite | 3.2 |
| | Other uses in section 2.1 of this schedule | 3.2 |

2 USE REGULATIONS

2.1 Outright and Conditional Approval Uses

All outright and conditional approval uses are subject to all other provisions of this by-law, including **Section 2**, **Section 10** and **Section 11**, and compliance with the regulations of this schedule including section **2.2**.

The uses identified in the table below as outright approval uses are permitted in this district and will be issued a permit.

The uses identified in the table below as conditional approval uses may be approved in this district by the Director of Planning, with or without conditions, if the Director of Planning considers:

- (a) the intent of this schedule and all applicable Council policies and guidelines; and
- (b) the submission of any advisory group, property owner or tenant.

Uses are listed under their general land use category. Applicable use-specific regulations in section 2.2 of this schedule are cross-referenced in the third column. Cross-references to applicable use-specific regulations are provided for information purposes only and do not form part of this by-law.

| Use | Approval | Use-Specific Regulations |
|--|-------------|-----------------------------|
| Agricultural Uses | | |
| Urban Farm - Class A | Conditional | 2.2.1 |
| Cultural and Recreational Uses | | |
| Community Centre or Neighbourhood House | Conditional | 2.2.1 |
| Library, in combination with Community Centre | Conditional | 2.2.1 |
| Park or Playground | Conditional | 2.2.1 |
| Dwelling Uses | | |
| Duplex | Conditional | 2.2.1 |
| Duplex with Secondary Suite | Conditional | 2.2.1, 2.2.2 |
| Infill, in combination with the retention of a character house existing on the site as of January 16, 2018 | Conditional | 2.2.1 |
| Infill, existing on the site as of January 16, 2018 | Conditional | 2.2.1 |
| Laneway House | Conditional | 2.2.1, 2.2.3 |
| Mixed-Use Residential Building | Conditional | 2.2.1, 2.2.4 |
| Multiple Conversion Dwelling, containing 2 dwelling units | Outright | 2.2.1, 2.2.5 |
| Multiple Conversion Dwelling, not permitted as an outright approval use and resulting from the conversion of a character house existing on the site as of January 16, 2018 | Conditional | 2.2.1, 2.2.6 |

| Use | Approval | Use-Specific |
|--|-------------|------------------------|
| | | Regulations |
| Multiple Conversion Dwelling, not permitted as an outright approval use and existing on the site as of January 16, 2018 | Conditional | 2.2.1, 2.2.7 |
| Multiple Dwelling | Conditional | 2.2.1 |
| Multiple Dwelling, in combination with another principal building | Conditional | 2.2.1, 2.2.8, 2.2.9 |
| Principal Dwelling Unit with Lock-off Unit | Conditional | 2.2.1, 2.2.10 |
| Seniors Supportive or Assisted Housing | Conditional | 2.2.1 |
| Single Detached House | Conditional | 2.2.1 |
| Single Detached House with Secondary Suite | Conditional | 2.2.1 |
| Single Detached House, in combination with another Single Detached House or a Single Detached House with Secondary Suite | Conditional | 2.2.1, 2.2.8, 2.2.9 |
| Institutional Uses | | |
| Child Day Care Facility | Conditional | 2.2.1 |
| Church | Conditional | 2.2.1 |
| Community Care Facility - Class A | Conditional | 2.2.1, 2.2.11 |
| Community Care Facility - Class B | Conditional | 2.2.1 |
| Group Residence | Conditional | 2.2.1 |
| Public Authority Use, essential in this district | Conditional | 2.2.1 |
| School - Elementary or Secondary | Conditional | 2.2.1 |
| Social Service Centre | Conditional | 2.2.1 |
| Office Uses | | |
| Temporary Sales Office | Conditional | 2.2.1 |
| Retail Uses | | |
| Farmers' Market | Conditional | 2.2.1, 2.2.12 |
| Neighbourhood Grocery Store | Conditional | 2.2.1 |
| Public Bike Share | Conditional | 2.2.1 |
| Service Uses | | |
| Bed and Breakfast Accommodation | Conditional | 2.2.1 |
| Short Term Rental Accommodation | Conditional | 2.2.1 |
| Utility and Communication Uses | | |
| Public Utility | Conditional | 2.2.1 |
| uncategorized | | |
| Accessory Buildings, customarily ancillary to any use listed in this section 2.1 | Outright | 2.2.13, 2.2.14 |
| Accessory Buildings, customarily ancillary to any use listed in this section 2.1 and not permitted as an outright approval use | Conditional | |

| Use | Approval | Use-Specific Regulations |
|--|-------------|-----------------------------|
| Accessory Uses, customarily ancillary to any outright approval use listed in this section 2.1 | Outright | |
| Accessory Uses, customarily ancillary to any conditional approval use listed in this section 2.1 | Conditional | |
| Deposition or extraction of material, which alters the configuration of the land | Conditional | |

2.2 Use-Specific Regulations

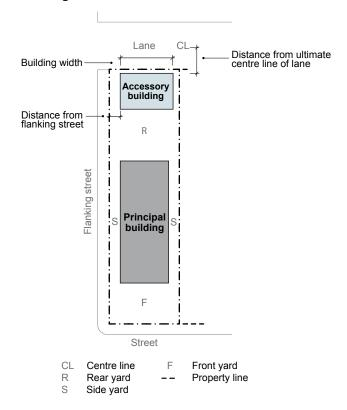
- 2.2.1 Where an existing character house is demolished in order to allow for new development, the use is limited to single detached house or single detached house with secondary suite, and laneway house, unless the character house is demolished in order to allow for new development on an under-utilized lot.
- 2.2.2 Duplex with secondary suite must have no more than 1 secondary suite for each dwelling unit.
- 2.2.3 Laneway house must be in combination with a single detached house or single detached house with secondary suite, which is the only principal building on the site. Laneway house is regulated by **Section 11** of this by-law and sections **3** and **4** of this schedule do not apply.
- 2.2.4 The only non-dwelling use permitted in a mixed-use residential building is neighbourhood grocery store.
- 2.2.5 Multiple conversion dwelling containing 2 dwelling units is permitted as an outright approval use if:
 - (a) there are no additions to the building; and
 - (b) no housekeeping or sleeping units are created.
- 2.2.6 Multiple conversion dwelling that is not permitted as an outright approval use, resulting from the conversion of a character house existing on the site as of January 16, 2018, may be permitted as a conditional approval use if it contains no housekeeping or sleeping units.
- 2.2.7 Multiple conversion dwelling that is not permitted as an outright approval use, and that was existing on the site as of January 16, 2018, may be permitted as a conditional approval use if:
 - (a) additions are in keeping with the character of the building; and
 - (b) no housekeeping or sleeping units are created.
- 2.2.8 The Director of Planning may permit more than 1 principal building on a site with a multiple dwelling or single detached house, if the Director of Planning considers:
 - (a) the building height, bulk, location and overall design of the buildings and their impact on the site, surrounding buildings, streets and existing views;

- (b) the amount of open space and the impact of the overall design on the general amenity of the area;
- (c) the preservation of the character and general amenity desired for the area; and
- (d) the intent of this schedule and all applicable Council policies and guidelines.
- 2.2.9 Where there is more than 1 principal building on a site, at least 1 principal building must be located in the rear yard.
- 2.2.10 Principal dwelling unit with lock-off unit may be permitted only in:
 - (a) a duplex or single detached house and there may be no more than 1 lock-off unit for each dwelling unit; and
 - (b) a duplex with secondary suite if there is only 1 secondary suite and only 1 lock-off unit, and the lock-off unit is in the dwelling unit without a secondary suite.
- 2.2.11 Community care facility class A is subject to the regulations, variations and relaxations that apply to single detached house.
- 2.2.12 Farmers' market may be permitted if the Director of Planning considers the appropriateness of the use with respect to compatibility with nearby sites, parking, traffic, noise, hours of operation, size of facility and pedestrian amenity.
- 2.2.13 Accessory buildings customarily ancillary to any use listed in section 2.1 of this schedule, are permitted as an outright approval use if:
 - (a) no accessory building exceeds 3.7 m in height, measured to:
 - (i) the highest point of a flat roof,
 - (ii) the deck line of a mansard roof, or
 - (iii) the mean height between the eaves and the ridge of a gable, hip or gambrel roof,

provided that no portion of an accessory building exceeds 4.6 m in building height;

- (b) all accessory buildings are located:
 - (i) in the rear yard,
 - (ii) at least 3.1 m from the ultimate centre line of any rear or flanking lane, and

Diagram: Building placement for accessory building



- (iii) at least 1.5 m from a flanking street;
- (c) the total floor area of all accessory buildings, measured to the extreme outer limits of the building, does not exceed 35% of the required minimum rear yard, or 48 m², whichever is the greater;
- (d) the combined building width for all accessory buildings does not exceed 80% of the width of the site at the rear property line; and
- (e) roof decks and decks are not located on an accessory building.
- 2.2.14 The Director of Planning may vary the floor area and site coverage regulations for accessory buildings and sections 4.7 and 4.8 of the **Parking By-law** provided that:
 - (a) the Director of Planning is satisfied that adequate off-street parking on any site less than 36.6 m in depth cannot otherwise be accommodated; and
 - (b) in developments with a carport or garage, the Director of Planning considers the impact on neighbouring sites of building height, shadow, open space and landscaping.

3 DENSITY, FORM AND PLACEMENT REGULATIONS

This section contains density, form and placement regulations organized by use.

3.1 Multiple Dwelling, and Multiple Dwelling in Combination with Another Principal Building

Multiple dwelling, and multiple dwelling in combination with another principal building, are subject to the following regulations.

3.1.1 Density and Floor Area

3.1.1.1 On a site:

- (a) without an existing character house; or
- (b) where an existing character house is demolished in order to allow for new development on an under-utilized lot,

the maximum floor space ratio is 0.60, except that the Director of Planning may increase the permitted floor space ratio to a maximum of 0.75 if the Director of Planning considers the intent of this schedule and all applicable Council policies and guidelines.

3.1.1.2 The total number of dwelling units on a site, including lock-off units and secondary suites, must not exceed 74 units per hectare.

3.1.2 Building Form and Placement

| | Regulations | RT-6 |
|---------|---|---|
| 3.1.2.1 | Minimum site area | 338 m² |
| 3.1.2.2 | Maximum site frontage | a single lot or 2 adjoining lots on record in the Land Title Office prior to January 16, 2018 |
| 3.1.2.3 | Maximum building height for: | |
| | (a) a building other than a rear building | 10.7 m and 3 storeys |
| | (b) a rear building | 7.7 m and 2 storeys |
| 3.1.2.4 | Minimum front yard depth | 7.3 m |
| 3.1.2.5 | Minimum side yard width where the site width: | |
| | (a) does not exceed 15.0 m | 10% of the site width |

| | Regulations | RT-6 |
|---------|---|-----------------------|
| | (b) exceeds 15.0 m | 1.5 m |
| 3.1.2.6 | Minimum rear yard depth | 10.7 m |
| 3.1.2.7 | Maximum site coverage for all buildings | 45% of the site area |
| 3.1.2.8 | Maximum building depth | 45% of the site depth |

Site Frontage

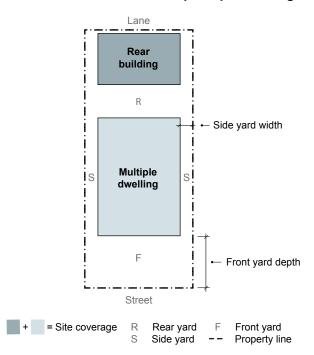
3.1.2.9 Despite the maximum site frontage in section3.1.2.2 above, the combined frontage of adjoining lots must not exceed 15.6 m.

Building Height

- 3.1.2.10 Despite the maximum building height:
 - (a) in section 3.1.2.3(a) above, the third storey of a building other than a rear building must be a partial storey not exceeding 50% of the storey immediately below; and
 - (b) in section 3.1.2.3(b) above, the second storey of a rear building must be a partial storey not exceeding 50% of the storey immediately below,

except that the Director of Planning may vary this requirement for a partial storey if the Director of Planning considers the intent of this schedule and all applicable Council policies and guidelines.

Diagram: Building placement for multiple dwelling in combination with another principal building



Rear Yard

- 3.1.2.11 Despite the minimum rear yard depth in section **3.1.2.6** above, where the rear of a site abuts a lane, the required minimum rear yard depth will be decreased by the distance between the rear property line and the ultimate centre line of the lane.
- 3.1.2.12 The Director of Planning may decrease the minimum rear yard depth if the Director of Planning considers the intent of this schedule and all applicable Council policies and guidelines.

Discretion to Vary Other Regulations

- 3.1.2.13 If the Director of Planning considers the intent of this schedule and all applicable Council policies and guidelines, the Director of Planning may vary:
 - (a) the minimum site area;
 - (b) the minimum front yard depth, provided that consideration is given to the depths of the adjacent front yards;
 - (c) the minimum side yard depth; and
 - (d) the maximum building depth.

3.2 Other Uses

Duplex, duplex with secondary suite, single detached house, single detached house with secondary suite, uses involving character house retention, and all other uses not regulated by section 3.1 of this schedule are subject to the following regulations.

3.2.1 Density and Floor Area

- 3.2.1.1 On a site with an existing character house that is retained, the Director of Planning may permit a maximum floor space ratio of:
 - (a) 0.75 to facilitate an addition to that character house; or
 - (b) 0.85 for infill in combination with the retention of that character house,

if the Director of Planning considers the intent of this schedule and all applicable Council policies and guidelines.

- 3.2.1.2 On a site where an existing character house is demolished in order to allow for construction of a new single detached house or single detached house with secondary suite, the maximum floor space ratio is 0.50, subject to section 3.2.1.3 below.
- 3.2.1.3 On a site without an existing character house, or a site where an existing character house is demolished in order to allow for new development on an under-utilized lot, the maximum floor space ratio is 0.60, except that the Director of Planning may increase the permitted floor space ratio to a maximum of:
 - (a) 0.75 for duplex or duplex with secondary suite; or
 - (b) 0.75 for single detached house in combination with another single detached house or a single detached house with secondary suite, provided that the floor space ratio for the principal building located in the rear yard does not exceed 0.25,

if the Director of Planning considers the intent of this schedule and all applicable Council policies and guidelines.

- 3.2.1.4 The total number of dwelling units on a site must not exceed:
 - (a) 74 units per hectare, including lock-off units and secondary suites, on a site with a site area of 338 m² or more, or a site with a character house; or
 - (b) 2 units, excluding lock-off units and secondary suites, for all other sites.

3.2.2 Building Form and Placement

| | Regulations | RT-6 |
|---------|--|-----------------------|
| 3.2.2.1 | Minimum site area for: | |
| | (a) duplex and duplex with secondary suite | |
| | (b) single detached house and single detached house with secondary suite | 306 m² |
| | (c) single detached house in combination with either another single detached house or a single detached house with secondary suite | |
| 3.2.2.2 | Maximum building height for: | |
| | (a) a building other than a rear building | 10.7 m and 3 storeys |
| | (b) a rear building | 7.7 m and 2 storeys |
| 3.2.2.3 | Minimum front yard depth | 7.3 m |
| 3.2.2.4 | Minimum side yard width where the site width: | |
| | (a) does not exceed 15.0 m | 10% of the site width |
| | (b) exceeds 15.0 m | 1.5 m |
| 3.2.2.5 | Minimum rear yard depth | 10.7 m |
| 3.2.2.6 | Maximum site coverage for all buildings | 45% of the site area |
| 3.2.2.7 | Maximum building depth for: | |
| | (a) single detached house and single detached house with secondary suite | 35% of the site depth |
| | (b) single detached house in combination with either another single detached house or a single detached house with secondary suite | no maximum |
| | (c) all other uses | 45% of the site depth |

Site Area

3.2.2.8 The Director of Planning may decrease the minimum site area if the lot was on record in the Land Title Office prior to August 10, 1976.

Building Height

- 3.2.2.9 Despite the maximum building height:
 - (a) in section 3.2.2.2(a) above, the third storey of a building other than a rear building must be a partial storey not exceeding 50% of the storey immediately below; and
 - (b) in section 3.2.2.2(b) above, the second storey of a rear building must be a partial storey not exceeding 50% of the storey immediately below,

except that the Director of Planning may vary this requirement for a partial storey if the Director of Planning considers the intent of this schedule and all applicable Council policies and guidelines.

Rear Yard

- 3.2.2.10 Despite the minimum rear yard depth in section 3.2.2.5 above, where the rear of a site abuts a lane, the required minimum rear yard depth will be decreased by the distance between the rear property line and the ultimate centre line of the lane.
- 3.2.2.11 For seniors supportive or assisted housing, the Director of Planning may decrease the minimum rear yard depth if the Director of Planning considers the intent of this schedule and all Council policies and guidelines.

Discretion to Vary Other Regulations

- 3.2.2.12 If the Director of Planning considers the intent of this schedule and all applicable Council policies and guidelines, the Director of Planning may vary:
 - (a) the minimum front yard depth provided that consideration is given to the depths of the adjacent front yards;

Diagram: Building placement for single detached house in combination with another single detached house or single detached house with secondary suite

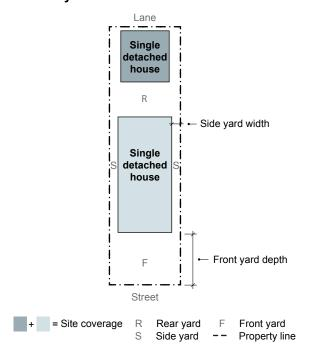
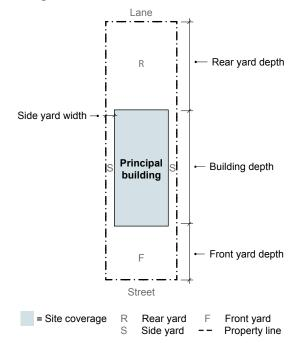


Diagram: Building placement for principal building



- (b) the minimum side yard width for seniors supportive or assisted housing; and
- (c) the maximum building depth.

4 GENERAL REGULATIONS

All uses in this district are subject to the following regulations except section **4.5**, which only applies to conditional approval uses in this district.

4.1 Computation of Floor Area

- 4.1.1 Computation of floor area must include:
 - (a) all floors, including earthen floor, measured to the extreme outer limits of the building including accessory buildings; and
 - (b) stairways, elevator shafts and other features that the Director of Planning considers similar to the foregoing, measured by their gross cross-sectional areas and included in the measurements for each floor at which they are located.
- 4.1.2 Computation of floor area must exclude:
 - (a) balconies and decks, and any other appurtenances that the Director of Planning considers similar to the foregoing, provided that the total area of these exclusions does not exceed 8% of the permitted floor area:
 - (b) entries, porches and verandahs, and covered porches above the first storey if:
 - (i) the side facing the street or rear property line is open or protected by guards that do not exceed the required minimum height, and
 - (ii) the total area of these exclusions, when combined with the balcony and deck exclusions under section **4.1.2(a)** above, does not exceed 13% of the permitted floor area;
 - (c) patios and roof decks, if the Director of Planning considers the impact on privacy and overlook;
 - (d) where floors are used for off-street parking and loading, the taking on or discharging of passengers, bicycle storage in multiple conversion dwellings containing 3 or more dwelling units or in multiple dwellings, or uses that the Director of Planning considers similar to the foregoing, those floors or portions thereof, which are located:
 - (i) at or below base surface, provided that the maximum exclusion for a parking space does not exceed 7.3 m in length, or
 - (ii) above base surface and where developed as off-street parking are contained in an accessory building or second principal building located in the rear of the site, provided that the maximum exclusion does not exceed 42 m² and 7.3 m in length;
 - (e) areas of undeveloped floors that are located:
 - (i) above the highest storey or partial storey, and to which there is no permanent means of access other than a hatch, or
 - (ii) adjacent to a storey or partial storey with a ceiling height of less than 1.2 m;

- (f) floors located at or below finished grade with a ceiling height of less than 1.2 m;
- (g) fire escapes that are designed to meet City requirements for secondary egress;
- (h) for duplex and duplex with secondary suite, areas of floors existing, proposed or as may be extended over open-to-below space located directly below sloping roof rafters or a sloping ceiling where the ceiling is directly attached to the underside of sloping roof rafters, and where the roof joists have a minimum 7:12 pitch and the related ceiling maintains the same pitch as the roof joists, if:
 - (i) the distance from the floor to any part of the roof rafters or ceiling is no higher than 2.3 m and no lower than 1.2 m, both measured vertically, and
 - (ii) the excluded floor area does not exceed 10% of the permitted total floor area,
 - and despite the definition of "partial storey" in **Section 2** of this by-law, for the purposes of this schedule the maximum permitted floor area contained in a partial storey must not include floor area excluded in this section **4.1.2(h)**; and
- (i) unconditioned floor areas with a ceiling height or height to the underside of joists of less than 2.0 m, located below the floors of entries, porches and verandahs complying with section 4.1.2(b) above, to which there is no access from the interior of the building.

4.2 Dwelling Unit Density: Calculation

4.2.1 Where the calculation of dwelling units per hectare results in a fractional number, the number must be rounded to the nearest whole number and one-half must be rounded up.

4.3 Site Coverage

4.3.1 The maximum site coverage for any portion of the site used as parking area is 30%.

4.4 Building Depth: Measurement

4.4.1 Maximum building depth means the maximum distance between the required minimum front yard and the rear of a principal building.

4.5 External Design

- 4.5.1 This section 4.5 only applies to conditional approval uses in this district.
- 4.5.2 For the purpose of sections **4.5.3** and **4.5.4** below, the principal facade means the building face that is situated closest to the front property line.
- 4.5.3 The principal facade must have:

- (a) a maximum height computed on a ratio of 1.3 to 1 with the width of the principal facade;
- (b) a maximum width of 9.2 m;
- (c) a principal access by means of a straight staircase at right angle to the street, leading to a first-storey porch or open-sided verandah; and
- (d) a single principal entrance with single or double doors.
- 4.5.4 Except for the principal facade, all facades facing the front property line must be set back at least 3.0 m from the front yard.
- 4.5.5 All building facades must be characterized by the following:
 - (a) the style and form of architecture and exterior finishes must be consistent with those residential buildings in this district listed in the Vancouver Heritage Register; and
 - (b) the floor of the first storey must be a minimum of 0.9 m and a maximum of 2.0 m above grade.
- 4.5.6 For renovations or additions to existing buildings and for new construction, windows must approximately replicate windows on the residential buildings in this district listed in the Vancouver Heritage Register.
- 4.5.7 Roofs must be characterized by the following:
 - (a) gable or hip-on-gable style; and
 - (b) shingle finish.
- 4.5.8 The Director of Planning may vary the requirements of sections 4.5.3 to 4.5.7 above if:
 - (a) the development is consistent with residential buildings in this district listed in the Vancouver Heritage Register;
 - (b) a consistent architectural style and form is achieved for every building on the site; and
 - (c) the development reflects the character of the streetscape and is compatible with the design of buildings on adjoining sites.
- 4.5.9 The Director of Planning may require the retention of any 1 or more of the following architectural or ornamental features:
 - (a) window, door and roof decoration;
 - (b) bay windows;
 - (c) tower and turret features;
 - (d) hand rails and balusters; and

- (e) wood tracery and bargeboard.
- 4.5.10 The Director of Planning may vary any of the external design regulations in this section **4.5** if the Director of Planning considers the intent of this schedule and all applicable Council policies and guidelines, and the submission of any advisory group, property owner or tenant.

5 RELAXATIONS

- In the case of the placement of more than 1 principal building on a site, the Director of Planning may relax the minimum side yard requirements, the minimum rear yard requirements, and the requirements relating to the location of additional principal buildings prescribed in this schedule, where the literal enforcement of those regulations would result in unnecessary hardship, if the Director of Planning considers:
 - (a) the height, bulk, location and overall design of the building or buildings and their impact on the site, surrounding buildings, streets and existing views;
 - (b) the amount of open space and the impact of overall design on the general amenity of the area;
 - (c) the preservation of the character and general amenity desired for the area; and
 - (d) the intent of this schedule and all applicable Council policies and guidelines.

RT-7

District Schedule

1 INTENT AND OVERVIEW

1.1 Intent

The intent of this schedule is to encourage the retention and renovation of existing buildings that maintain an architectural style and building form consistent with the historical character of the area. Redevelopment is encouraged on sites where existing buildings are smaller or do not contribute to this character. For renovations and additions, emphasis is placed on maintaining existing external architectural character; for new development, on compatibility in external character. In all cases, neighbourly building scale and placement is emphasized. The regulations reflect the smaller size of buildings relative to surrounding districts.

Without limitation, applicable Council policies and guidelines for consideration include the **Kitsilano RT-7** and RT-8 Guidelines.

1.2 Overview

The table below provides an overview of the outright and conditional approval uses in the RT-7 district, categorized by the minimum site area required, where applicable. Applicable density, form and placement regulations in section 3 of this schedule are cross-referenced in the third column.

| Minimum Site Area | Use | Density, Form and Placement Regulations |
|----------------------|---|---|
| | Duplex | 3.1 |
| 306 m ² | Single Detached House or Single Detached House with Secondary Suite | 3.1 |
| | Other uses in section 2.1 of this schedule | 3.1 |

2 USE REGULATIONS

2.1 Outright and Conditional Approval Uses

All outright and conditional approval uses are subject to all other provisions of this by-law, including **Section 2**, **Section 10** and **Section 11**, and compliance with the regulations of this schedule including section **2.2**.

The uses identified in the table below as outright approval uses are permitted in this district and will be issued a permit.

The uses identified in the table below as conditional approval uses may be approved in this district by the Director of Planning, with or without conditions, if the Director of Planning considers:

- (a) the intent of this schedule and all applicable Council policies and guidelines; and
- (b) the submission of any advisory group, property owner or tenant.

Uses are listed under their general land use category. Applicable use-specific regulations in section 2.2 of this schedule are cross-referenced in the third column. Cross-references to applicable use-specific regulations are provided for information purposes only and do not form part of this by-law.

| Use | Approval | Use-Specific Regulations |
|---|-------------|-----------------------------|
| Agricultural Uses | | |
| Urban Farm - Class A | Conditional | |
| Cultural and Recreational Uses | | |
| Community Centre or Neighbourhood House | Conditional | |
| Library, in combination with Community Centre | Conditional | |
| Park or Playground | Conditional | |
| Dwelling Uses | | |
| Duplex | Conditional | |
| Infill | Conditional | |
| Mixed-Use Residential Building | Conditional | 2.2.1 |
| Multiple Conversion Dwelling, containing 2 dwelling units | Outright | 2.2.2 |
| Multiple Conversion Dwelling, not permitted as an outright approval use and resulting from the conversion of a building existing on the site as of May 17, 1994 | Conditional | 2.2.3 |
| Seniors Supportive or Assisted Housing | Conditional | |
| Single Detached House | Conditional | |
| Single Detached House with Secondary Suite | Conditional | |
| Institutional Uses | | |
| Ambulance Station | Conditional | |

| Use | Approval | Use-Specific Regulations |
|--|-------------|--------------------------|
| Child Day Care Facility | Conditional | |
| Church | Conditional | |
| Community Care Facility - Class A | Conditional | 2.2.4 |
| Community Care Facility - Class B | Conditional | |
| Group Residence | Conditional | |
| Hospital | Conditional | |
| Public Authority Use, essential in this district | Conditional | |
| School - Elementary or Secondary | Conditional | |
| Social Service Centre | Conditional | |
| Office Uses | | |
| Temporary Sales Office | Conditional | |
| Retail Uses | | |
| Farmers' Market | Conditional | 2.2.5 |
| Neighbourhood Grocery Store | Conditional | |
| Public Bike Share | Conditional | |
| Service Uses | | |
| Bed and Breakfast Accommodation | Conditional | |
| Short Term Rental Accommodation | Conditional | |
| Utility and Communication Uses | | |
| Public Utility | Conditional | |
| uncategorized | | |
| Accessory Buildings, customarily ancillary to any use listed in this section 2.1 | Outright | 2.2.6, 2.2.7 |
| Accessory Buildings, customarily ancillary to any use listed in this section 2.1 and not permitted as an outright approval use | Conditional | |
| Accessory Uses, customarily ancillary to any outright approval use listed in this section 2.1 | Outright | |
| Accessory Uses, customarily ancillary to any conditional approval use listed in this section 2.1 | Conditional | |
| Deposition or extraction of material, which alters the configuration of the land | Conditional | |

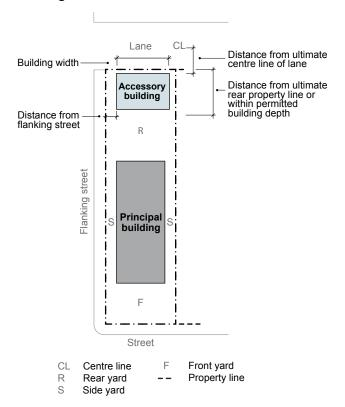
2.2 Use-Specific Regulations

2.2.1 The only non-dwelling use permitted in a mixed-use residential building is neighbourhood grocery store.

- 2.2.2 Multiple conversion dwelling containing 2 dwelling units is permitted as an outright approval use if:
 - (a) there are no additions to the building;
 - (b) no housekeeping or sleeping units are created; and
 - (c) no development permit is issued until the requisite permits required by other by-laws that relate to design, construction and safety of buildings are issuable.
- 2.2.3 Multiple conversion dwelling that is not permitted as an outright approval use, resulting from the conversion of a building existing on the site as of May 17, 1994, may be permitted as a conditional approval use if:
 - (a) the Director of Planning considers the quality and liveability of the resulting units, the suitability of the building for conversion in terms of age and size, and the impact of the conversion on adjacent properties and the character of the area;
 - (b) building additions are in keeping with the character of the building; and
 - (c) no housekeeping or sleeping units are created.
- 2.2.4 Community care facility class A is subject to the regulations, variations and relaxations that apply to single detached house.
- 2.2.5 Farmers' market may be permitted if the Director of Planning considers the appropriateness of the use with respect to compatibility with nearby sites, parking, traffic, noise, hours of operation, size of facility and pedestrian amenity.
- 2.2.6 Accessory buildings customarily ancillary to any use listed in section 2.1 of this schedule, are permitted as an outright approval use if:
 - (a) no accessory building exceeds:
 - (i) 3.1 m in height, measured to the highest point of a flat roof, or
 - (ii) 3.5 m in height, measured to the deck line of a mansard roof or to the mean height between the eaves and the ridge of a gable, hip or gambrel roof,

provided that no portion of an accessory building exceeds 4.0 m in building height;

Diagram: Building placement for accessory building



- (b) all accessory buildings are located:
 - (i) within 6.7 m of the ultimate rear property line or within the permitted building depth,
 - (ii) at least 3.1 m from the ultimate centre line of any rear or flanking lane, and
 - (iii) at least 1.5 m from a flanking street;
- (c) the total floor area of all accessory buildings, measured to the extreme outer limits of the building, does not exceed 42 m², except that the Director of Planning may increase the permitted floor area to a maximum of 48 m² for accessory buildings ancillary to multiple conversion dwellings containing 3 or more units, if the Director of Planning considers the intent of this schedule and all applicable Council policies and guidelines;
- (d) the combined building width for all accessory buildings does not exceed 80% of the width of the site at the rear property line; and
- (e) in the case of a site:
 - (i) more than 30.5 m in depth, roof decks and decks are not located on an accessory building, or
 - (ii) less than or equal to 30.5 m in depth, a roof deck or deck may be located on an accessory building and the Director of Planning may permit an increase in building height to allow guards that do not exceed the required minimum height.
- 2.2.7 The Director of Planning may vary the floor area and site coverage regulations for accessory buildings and sections 4.7 and 4.8 of the **Parking By-law** provided that:
 - (a) the Director of Planning is satisfied that adequate off-street parking on any site less than 36.6 m in depth cannot otherwise be accommodated; and
 - (b) in developments with a carport or garage, the Director of Planning considers the impact on neighbouring sites of building height, shadow, open space and landscaping.

3 DENSITY, FORM AND PLACEMENT REGULATIONS

This section contains density, form and placement regulations organized by use.

3.1 All Uses

Duplex, single detached house, single detached house with secondary suite, uses involving character house retention, and all other uses in this district are subject to the following regulations.

3.1.1 Density and Floor Area

- 3.1.1.1 The maximum floor space ratio is 0.40, except that:
 - (a) for single detached house, single detached house with secondary suite, duplex, infill and multiple conversion dwelling the Director of Planning may increase:
 - (i) the permitted floor space ratio to a maximum of 0.60,
 - (ii) the permitted floor space ratio beyond 0.60 provided that:
 - (A) there are no building additions, and
 - (B) the additional floor area to be permitted is within the lowest floor, walls and roof of a building existing on the site as of July 24, 1990, except for floor area additions up to a maximum of 5 m², which may be the result of meeting the exiting requirements of the Building By-law or providing additional daylight into existing attic space,
 - (iii) the floor area by up to 5 m² more than the floor space ratio permitted in sections 3.1.1.1(a)(i) and 3.1.1.1(a)(ii) above, where the proposed development includes the retention of an existing building and the Director of Planning is satisfied the increase will assist in the retention, and
 - (iv) the permitted floor space ratio to achieve 185 m² of floor area on sites where the floor space ratio permitted in sections 3.1.1.1(a)(i), 3.1.1.1(a)(ii) and 3.1.1.1(a)(iii) above results in less than 185 m² of floor area; and
 - (b) for all other uses, the Director of Planning may increase the permitted floor space ratio to a maximum of 0.60,

if the Director of Planning considers the intent of this schedule, all applicable Council policies and guidelines and the submission of any advisory group, property owner or tenant.

- 3.1.1.2 The total number of dwelling units on a site must not exceed:
 - (a) for infill, 62 units per hectare; and
 - (b) for multiple conversion dwelling, 74 units per hectare.

3.1.2 Building Form and Placement

| | Regulations | RT-7 |
|---------|---|--|
| 3.1.2.1 | Minimum site area for: | |
| | (a) duplex | 306 m² |
| | (b) single detached house or single detached house with secondary suite | |
| 3.1.2.2 | Maximum building height for: | |
| | (a) all buildings other than infill | 10.7 m and 2 storeys |
| | (b) infill | 7.7 m and 2 storeys |
| 3.1.2.3 | Minimum front yard depth | the average of the minimum front yard depths of the 2 adjacent sites |
| 3.1.2.4 | Minimum side yard width where the site width: | |
| | (a) does not exceed 15.0 m | 10% of the site width |
| | (b) exceeds 15.0 m | 1.5 m |
| 3.1.2.5 | Maximum site coverage for all buildings | 45% of the site area |
| 3.1.2.6 | Maximum building depth | 35% of the site depth |

Site Area

3.1.2.7 The Director of Planning may decrease the minimum site area if the lot was on record in the Land Title Office prior to August 10, 1976.

Building Height

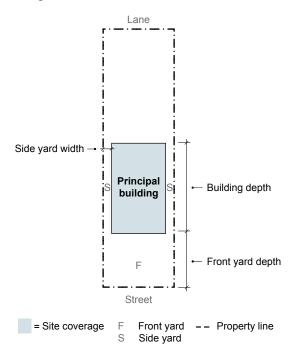
- 3.1.2.8 The Director of Planning may increase the maximum building height in section 3.1.2.2(a) above to exceed 2 storeys if the Director of Planning considers the intent of this schedule and all applicable Council policies and guidelines.
- 3.1.2.9 Despite the maximum building height in section 3.1.2.2(b) above, the second storey of an infill building must be a partial storey not exceeding 60% of the storey immediately below, except that the Director of Planning may vary this requirement for a partial storey.

Front Yard

3.1.2.10 Despite the minimum front yard depth in section 3.1.2.3 above:

- (a) where an adjacent site is vacant, the next adjacent site that is not vacant will be used to determine the average;
- (b) if 1 or more of the adjacent sites front on a street other than that of the development site, or the adjacent sites are separated by a street or lane, or the Director of Planning is satisfied that 1 or more of the adjacent sites is an anomaly, then such adjacent sites will not be used in computing the average; and
- (c) where the site is adjacent to a flanking street or lane, the depth must equal the single adjacent site.
- 3.1.2.11 The Director of Planning may decrease the minimum front yard if the Director of Planning considers the intent of this schedule and all applicable Council policies and guidelines.

Diagram: Building placement for principal building



Discretion to Vary Other Regulations

- 3.1.2.12 If the Director of Planning considers the intent of this schedule and all applicable Council policies and guidelines, the Director of Planning may vary:
 - (a) the minimum side yard width to no less than 60% of the required side yards for infill or where the retention of an existing building is proposed; and
 - (b) the maximum building depth, including for the purpose of allowing an infill in the rear yard.

4 GENERAL REGULATIONS

All uses in this district are subject to the following regulations.

4.1 Computation of Floor Area

- 4.1.1 Computation of floor area must include:
 - (a) all floors, including earthen floor, measured to the extreme outer limits of the building including accessory buildings; and
 - (b) stairways, fire escapes, elevator shafts, and other features that the Director of Planning considers similar to the foregoing, measured by their gross cross-sectional areas and included in the measurements for each floor at which they are located.
- 4.1.2 Computation of floor area must exclude:
 - balconies and decks, and any other appurtenances that the Director of Planning considers similar to the foregoing, provided that the total area of these exclusions does not exceed 8% of the permitted floor area;
 - (b) patios and roof decks, if the Director of Planning considers the impact on privacy and overlook;
 - (c) where floors are used for off-street parking and loading, the taking on or discharging of passengers, bicycle storage in multiple conversion dwellings containing 3 or more dwelling units, or uses that the Director of Planning considers similar to the foregoing, those floors or portions thereof not exceeding 6.7 m in length, which are:
 - (i) located in an accessory building located on the site in accordance with sections 2.2.6 and 2.2.7 of this schedule or in an infill building, up to a maximum of 42 m², and
 - (ii) where a site has no developed secondary access, located in a principal building, or in an accessory building located within the building depth prescribed in this schedule, up to a maximum floor area that the Director of Planning may determine, if the Director of Planning considers the intent of this schedule and all applicable Council policies and guidelines;
 - (d) child day care facilities to a maximum floor area of 10% of the permitted floor area, provided the
 Director of Planning is satisfied that there is a need for a child day care facility in the immediate
 neighbourhood;
 - (e) areas of undeveloped floors that are located:
 - (i) above the highest storey or partial storey, and to which there is no permanent means of access other than a hatch, or
 - (ii) adjacent to a storey or partial storey with a ceiling height of less than 1.2 m;
 - (f) floors located at or below finished grade with a ceiling height of less than 1.2 m;
 - (g) entries, porches and verandahs, and covered porches above the first storey, if:

- (i) the side facing the street or rear property line is open or protected by guards that do not exceed the required minimum height, and
- (ii) the total area of these exclusions, when combined with the balcony and deck exclusions under section **4.1.2(a)** above, does not exceed 13% of the permitted floor area; and
- (h) unconditioned floor areas with a ceiling height or height to the underside of joists of less than 2.0 m, located below the floors of entries, porches and verandahs complying with section 4.1.2(g) above, to which there is no access from the interior of the building.
- 4.1.3 If the rear property line of a corner site adjoins the side yard of a site in an R district, without the intervention of a lane, the Director of Planning may vary section **4.1.2** of this schedule to permit the exclusion of floor area used for off-street parking in the principal building up to a maximum of 42 m².
- 4.1.4 For multiple conversion dwellings containing 3 or more dwelling units, the Director of Planning may increase the excluded parking floor area of an accessory building permitted under section 4.1.2 of this schedule to a maximum of 48 m², if the Director of Planning considers the intent of this schedule and all applicable Council policies and guidelines.
- 4.1.5 For infill, the Director of Planning may increase the excluded parking floor space permitted under section 4.1.2 of this schedule to a maximum of 48 m², if the Director of Planning considers the intent of this schedule and all applicable Council policies and guidelines.

4.2 Dwelling Unit Density: Calculation

4.2.1 Where the calculation of dwelling units per hectare results in a fractional number, the number must be rounded down to the nearest whole number.

4.3 Site Coverage

4.3.1 The maximum site coverage for any portion of the site used as parking area is 30%.

4.4 Building Depth: Measurement

4.4.1 Maximum building depth means the maximum distance between the required minimum front yard and the rear of a building, measured prior to any required lane dedication.

4.5 External Design

- 4.5.1 A portion of the surface of the ground adjoining a building may be lowered and excluded from the average elevation for the purpose of calculating finished grade, if:
 - (a) the purpose is to provide light or access to a basement or cellar;
 - (b) the lowered surface does not extend more than 3.1 m into the required front or rear yard; and

- (c) that portion of the building abutting the lowered surface:
 - (i) faces either the front street or the rear property line, and
 - (ii) does not exceed half the width of the building, or 4.6 m, whichever is the lesser.

RT-8

District Schedule

1 INTENT AND OVERVIEW

1.1 Intent

The intent of this schedule is to encourage the retention and renovation of existing buildings that maintain an architectural style and building form consistent with the historical character of the area. Redevelopment is encouraged on sites where existing buildings are smaller or do not contribute to this character. For renovations and additions, emphasis is placed on maintaining existing external architectural character; for new development, on compatibility in external character. In all cases, neighbourly building scale and placement is emphasized.

Without limitation, applicable Council policies and guidelines for consideration include the **Kitsilano RT-7** and RT-8 Guidelines.

1.2 Overview

The table below provides an overview of the outright and conditional approval uses in the RT-8 district, categorized by the minimum site area required, where applicable. Applicable density, form and placement regulations in section 3 of this schedule are cross-referenced in the third column.

| Minimum Site Area | Use | Density, Form and Placement Regulations |
|----------------------|---|---|
| | Duplex | 3.1 |
| 306 m ² | Single Detached House or Single Detached House with Secondary Suite | 3.1 |
| | Other uses in section 2.1 of this schedule | 3.1 |

2 USE REGULATIONS

2.1 Outright and Conditional Approval Uses

All outright and conditional approval uses are subject to all other provisions of this by-law, including **Section 2**, **Section 10** and **Section 11**, and compliance with the regulations of this schedule including section **2.2**.

The uses identified in the table below as outright approval uses are permitted in this district and will be issued a permit.

The uses identified in the table below as conditional approval uses may be approved in this district by the Director of Planning, with or without conditions, if the Director of Planning considers:

- (a) the intent of this schedule and all applicable Council policies and guidelines; and
- (b) the submission of any advisory group, property owner or tenant.

Uses are listed under their general land use category. Applicable use-specific regulations in section 2.2 of this schedule are cross-referenced in the third column. Cross-references to applicable use-specific regulations are provided for information purposes only and do not form part of this by-law.

| Use | Approval | Use-Specific Regulations |
|---|-------------|-----------------------------|
| Agricultural Uses | | |
| Urban Farm - Class A | Conditional | |
| Cultural and Recreational Uses | | |
| Club | Conditional | 2.2.1 |
| Community Centre or Neighbourhood House | Conditional | |
| Library, in combination with Community Centre | Conditional | |
| Park or Playground | Conditional | |
| Dwelling Uses | | |
| Duplex | Conditional | |
| Infill | Conditional | |
| Mixed-Use Residential Building | Conditional | 2.2.2 |
| Multiple Conversion Dwelling, containing 2 dwelling units | Outright | 2.2.3 |
| Multiple Conversion Dwelling, not permitted as an outright approval use and resulting from the conversion of a building existing on the site as of May 17, 1994 | Conditional | 2.2.4 |
| Multiple Dwelling | Conditional | 2.2.5 |
| Seniors Supportive or Assisted Housing | Conditional | |
| Single Detached House | Conditional | |
| Single Detached House with Secondary Suite | Conditional | |

| Use | Approval | Use-Specific Regulations | | |
|--|-------------|-----------------------------|--|--|
| Institutional Uses | | Regulations | | |
| Ambulance Station | Conditional | | | |
| Child Day Care Facility | Conditional | | | |
| Church | Conditional | | | |
| Community Care Facility - Class A | Conditional | 2.2.6 | | |
| Community Care Facility - Class B | Conditional | | | |
| Group Residence | Conditional | | | |
| Hospital | Conditional | | | |
| Public Authority Use, essential in this district | Conditional | | | |
| School - Elementary or Secondary | Conditional | | | |
| Social Service Centre | Conditional | | | |
| Office Uses | | | | |
| Temporary Sales Office | Conditional | | | |
| Retail Uses | | | | |
| Farmers' Market | Conditional | 2.2.7 | | |
| Neighbourhood Grocery Store | Conditional | | | |
| Public Bike Share | Conditional | | | |
| Service Uses | | | | |
| Bed and Breakfast Accommodation | Conditional | | | |
| Short Term Rental Accommodation | Conditional | | | |
| Utility and Communication Uses | | | | |
| Public Utility | Conditional | | | |
| uncategorized | 1 | | | |
| Accessory Buildings, customarily ancillary to any use listed in this section 2.1 | Outright | 2.2.8, 2.2.9 | | |
| Accessory Buildings, customarily ancillary to any use listed in this section 2.1 and not permitted as an outright approval use | Conditional | | | |
| Accessory Uses, customarily ancillary to any outright approval use listed in this section 2.1 | Outright | | | |
| Accessory Uses, customarily ancillary to any conditional approval use listed in this section 2.1 | Conditional | | | |
| Deposition or extraction of material, which alters the configuration of the land | Conditional | | | |

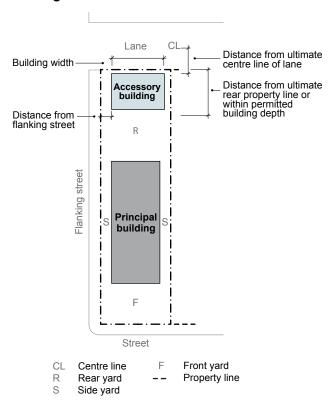
2.2 Use-Specific Regulations

- 2.2.1 Club may be permitted if no commercial activities are carried on and the use does not adversely impact dwelling uses.
- 2.2.2 The only non-dwelling use permitted in a mixed-use residential building is neighbourhood grocery store.
- 2.2.3 Multiple conversion dwelling containing 2 dwelling units is permitted as an outright approval use if:
 - (a) there are no additions to the building;
 - (b) no housekeeping or sleeping units are created; and
 - (c) no development permit is issued until the requisite permits required by other by-laws that relate to design, construction and safety of buildings are issuable.
- 2.2.4 Multiple conversion dwelling that is not permitted as an outright approval use, resulting from the conversion of a building existing on the site as of May 17, 1994, may be permitted as a conditional approval use if:
 - (a) the Director of Planning considers the quality and liveability of the resulting units, the suitability of the building for conversion in terms of age and size, and the impact of the conversion on adjacent properties and the character of the area;
 - (b) building additions are in keeping with the character of the building; and
 - (c) no housekeeping or sleeping units are created.
- 2.2.5 Multiple dwelling may be permitted if a minimum of 50% of the dwelling units within any building contain 2 or more bedrooms.
- 2.2.6 Community care facility class A is subject to the regulations, variations and relaxations that apply to single detached house.
- 2.2.7 Farmers' market may be permitted if the Director of Planning considers the appropriateness of the use with respect to compatibility with nearby sites, parking, traffic, noise, hours of operation, size of facility and pedestrian amenity.
- 2.2.8 Accessory buildings customarily ancillary to any use listed in section **2.1** of this schedule, are permitted as an outright approval use if:
 - (a) no accessory building exceeds:
 - (i) 3.1 m in height, measured to the highest point of a flat roof, or
 - (ii) 3.5 m in height, measured to the deck line of a mansard roof or to the mean height between the eaves and the ridge of a gable, hip or gambrel roof,

provided that no portion of an accessory building exceeds 4.0 m in building height;

- (b) all accessory buildings are located:
 - within 6.7 m of the ultimate rear property line or within the permitted building depth,
 - (ii) at least 3.1 m from the ultimate centre line of any rear or flanking lane, and
 - (iii) at least 1.5 m from a flanking street;
- buildings, measured to the extreme outer limits of the building, does not exceed 42 m², except that the Director of Planning may increase the permitted floor area to a maximum of 48 m² for accessory buildings ancillary to multiple conversion dwellings containing 3 or more dwelling units, if the Director of Planning considers the intent of this schedule and all applicable Council policies and guidelines;

Diagram: Building placement for accessory building



- (d) the combined building width for all accessory buildings does not exceed 80% of the width of the site at the rear property line; and
- (e) in the case of a site:
 - (i) more than 30.5 m in depth, roof decks and decks are not located on an accessory building, or
 - (ii) less than or equal to 30.5 m in depth, a roof deck or deck may be located on an accessory building and the Director of Planning may permit an increase in building height to allow guards that do not exceed the required minimum height.
- 2.2.9 The Director of Planning may vary the floor area and site coverage regulations for accessory buildings and sections 4.7 and 4.8 of the **Parking By-law** provided that:
 - (a) the Director of Planning is satisfied that adequate off-street parking on any site less than 36.6 m in depth cannot otherwise be accommodated; and
 - (b) in developments with a carport or garage, the Director of Planning considers the impact on neighbouring sites of building height, shadow, open space and landscaping.

3 DENSITY, FORM AND PLACEMENT REGULATIONS

This section contains density, form and placement regulations organized by use.

3.1 All Uses

Duplex, single detached house, single detached house with secondary suite, uses involving character house retention, and all other uses in this district are subject to the following regulations.

3.1.1 Density and Floor Area

- 3.1.1.1 The maximum floor space ratio is 0.50, except that:
 - (a) for single detached house, single detached house with secondary suite, duplex, infill, multiple conversion dwelling, multiple dwelling and seniors supportive or assisted housing the Director of Planning may increase:
 - (i) the permitted floor space ratio to a maximum of 0.75,
 - (ii) the permitted floor space ratio beyond 0.75, provided that:
 - (A) there are no building additions, and
 - (B) the additional floor area to be permitted is within the lowest floor, walls and roof of a building existing on the site as of July 24, 1990, except for floor area additions up to a maximum of 5 m², which may be the result of meeting the exiting requirements of the Building By-law or providing additional daylight into existing attic space,
 - (iii) the floor area by up to 5 m² more than the floor space ratio permitted in sections 3.1.1.1(a)(i) and 3.1.1.1(a)(ii) above, where the proposed development includes the retention of an existing building and the Director of Planning is satisfied the increase will assist in the retention, and
 - (iv) the permitted floor space ratio to achieve 185 m² of floor area on sites where the floor space ratio permitted in sections 3.1.1.1(a)(i) and 3.1.1.1(a)(ii) above results in less than 185 m² of floor area; and
 - (b) for all other uses, the Director of Planning may increase the permitted floor space ratio to a maximum of 0.60,

if the Director of Planning considers the intent of this schedule, all applicable Council policies and guidelines and the submission of any advisory group, property owner, or tenant.

- 3.1.1.2 The total number of dwelling units on a site must not exceed:
 - (a) for infill and multiple conversion dwelling, 74 units per hectare; and
 - (b) for multiple dwelling, 62 units per hectare.

3.1.2 Building Form and Placement

| | Regulations | RT-8 | |
|---------|---|--|--|
| 3.1.2.1 | Minimum site area for: | | |
| | (a) duplex | 306 m² | |
| | (b) single detached house or single detached house with secondary suite | | |
| 3.1.2.2 | Minimum site frontage for multiple dwelling | existing frontage of a single lot on record in the Land Title Office prior to May 17, 1994 | |
| 3.1.2.3 | Maximum building height for: | | |
| | (a) all buildings other than infill | 10.7 m and 2 storeys | |
| | (b) infill | 7.7 m or 2 storeys | |
| 3.1.2.4 | Minimum front yard depth | the average of the minimum front yard depths of the 2 adjacent sites | |
| 3.1.2.5 | Minimum side yard width where the site width: | | |
| | (a) does not exceed 15.0 m | 10% of the site width | |
| | (b) exceeds 15.0 m | 1.5 m | |
| 3.1.2.6 | Maximum site coverage for all buildings | 45% of the site area | |
| 3.1.2.7 | Maximum building depth | 35% of the site depth | |

Site Area

3.1.2.8 The Director of Planning may reduce the minimum site area if the lot was on record in the Land Title Office prior to August 10, 1976.

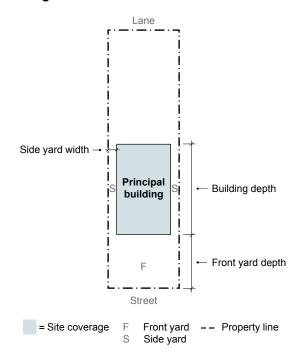
Building Height

- 3.1.2.9 The Director of Planning may vary the maximum building height in section **3.1.2.3(a)** above to exceed 2 storeys if the Director of Planning considers the intent of this schedule and all applicable Council policies and guidelines.
- 3.1.2.10 Despite the maximum building height in section 3.1.2.3(b) above, the second storey of an infill building must be a partial storey not exceeding 60% of the storey immediately below, except that the Director of Planning may vary this requirement for a partial storey.

Front Yard

- 3.1.2.11 Despite the minimum front yard depth in section **3.1.2.4** above:
 - (a) where an adjacent site is vacant, the next adjacent site that is not vacant will be used to determine the average;
 - (b) if 1 or more of the adjacent sites front on a street other than that of the development site, or the adjacent sites are separated by a street or lane, or the Director of Planning is satisfied that 1 or more of the adjacent sites is an anomaly, then such adjacent sites will not be used in computing the average; and
 - (c) where the site is adjacent to a flanking street or lane, the depth must equal the single adjacent site.

Diagram: Building placement for principal building



3.1.2.12 The Director of Planning may vary the minimum front yard depth if the Director of Planning considers the intent of this schedule and all applicable Council policies and guidelines.

Side Yard

- 3.1.2.13 The Director of Planning may decrease the minimum side yard width to no less than 60% of the minimum side yard width, if the Director of Planning considers the intent of this schedule and all applicable Council policies and guidelines, in the case of:
 - (a) infill;
 - (b) multiple dwellings, provided that no fewer than 50% of the dwelling units within any building contain 2 or more bedrooms;
 - (c) seniors supportive or assisted housing; or
 - (d) where the proposed development includes the retention of an existing building.

Building Depth

3.1.2.14 The Director of Planning may increase the maximum building depth, including for the purpose of allowing an infill in the rear yard, if the Director of Planning considers the intent of this schedule and all applicable Council policies and guidelines.

4 GENERAL REGULATIONS

All uses in this district are subject to the following regulations.

4.1 Computation of Floor Area

- 4.1.1 Computation of floor area must include:
 - (a) all floors, including earthen floor, measured to the extreme outer limits of the building including accessory buildings; and
 - (b) stairways, fire escapes, elevator shafts, and other features that the Director of Planning considers similar to the foregoing, measured by their gross cross-sectional areas and included in the measurements for each floor at which they are located.
- 4.1.2 Computation of floor area must exclude:
 - (a) balconies and decks, and any other appurtenances that the Director of Planning considers similar to the foregoing, provided that the total area of these exclusions does not exceed 8% of the permitted floor area:
 - (b) patios and roof decks, if the Director of Planning considers the impact on privacy and overlook;
 - (c) where floors are used for off-street parking and loading, the taking on or discharging of passengers, bicycle storage in multiple conversion dwellings containing 3 or more dwelling units or in multiple dwellings, or uses that the Director of Planning considers similar to the foregoing, those floors or portions thereof not exceeding 6.7 m in length, which are:
 - (i) located in an accessory building located on the site in accordance with sections 2.2.8 and 2.2.9 of this schedule or in an infill building, up to a maximum of 42 m², and
 - (ii) where a site has no developed secondary access, located in a principal building, or in an accessory building located within the building depth prescribed in this schedule, up to a maximum floor area that the Director of Planning may determine, if the Director of Planning considers the intent of this schedule and all applicable Council policies and guidelines;
 - (d) amenity areas in multiple conversion dwellings containing 3 or more dwelling units or in multiple dwellings, including child day care facilities, recreation facilities and meeting rooms, provided that:
 - (i) the total area being excluded does not exceed 10% of the total permitted floor area, and
 - (ii) in the case of child day care facilities, the Director of Planning is satisfied that there is a need for a child day care facility in the immediate neighbourhood;
 - (e) areas of undeveloped floors that are located:
 - (i) above the highest storey or partial storey, and to which there is no permanent means of access other than a hatch, or
 - (ii) adjacent to a storey or partial storey with a ceiling height of less than 1.2 m;

- (f) floors located at or below finished grade with a ceiling height of less than 1.2 m;
- (g) entries, porches and verandahs, and covered porches above the first storey, if:
 - (i) the side facing the street or rear property line is open or protected by guards that do not exceed the required minimum height, and
 - (ii) the total area of these exclusions, when combined with the balcony and deck exclusions under section **4.1.2(a)** above, does not exceed 13% of the permitted floor area; and
- (h) unconditioned floor areas with a ceiling height or height to the underside of joists of less than 2.0 m, located below the floors of entries, porches and verandahs complying with section **4.1.2(g)** above, to which there is no access from the interior of the building.
- 4.1.3 If the rear property line of a corner site adjoins the side yard of a site in an R district, without the intervention of a lane, the Director of Planning may vary section **4.1.2** of this schedule to permit the exclusion of floor area used for off-street parking in the principal building up to a maximum of 42 m².
- 4.1.4 For multiple conversion dwellings containing 3 or more dwelling units, the Director of Planning may increase the excluded parking floor area of an accessory building permitted under section 4.1.2 of this schedule to a maximum of 48 m², if the Director of Planning considers the intent of this schedule and all applicable Council policies and guidelines.
- 4.1.5 For infill, the Director of Planning may increase the excluded parking floor space permitted under section 4.1.2 of this schedule to a maximum of 48 m², if the Director of Planning considers the intent of this schedule and all applicable Council policies and guidelines.

4.2 Dwelling Unit Density: Calculation

4.2.1 Where the calculation of dwelling units per hectare results in a fractional number, the number must be rounded to the nearest whole number and one-half must be rounded up.

4.3 Site Coverage

4.3.1 The maximum site coverage for any portion of the site used as parking area is 30%.

4.4 Building Depth: Measurement

4.4.1 Maximum building depth means the maximum distance between the required minimum front yard and the rear of a building, measured prior to any required lane dedication.

4.5 External Design

- 4.5.1 A portion of the surface of the ground adjoining a building may be lowered and excluded from the average elevation for the purpose of calculating finished grade, if:
 - (a) the purpose is to provide light or access to a basement or cellar;
 - (b) the lowered surface does not extend more than 3.1 m into the required front or rear yard; and
 - (c) that portion of the building abutting the lowered surface:
 - (i) faces either the front street or the rear property line, and
 - (ii) does not exceed half the width of the building, or 4.6 m, whichever is the lesser.

RT-9

District Schedule

1 INTENT AND OVERVIEW

1.1 Intent

The intent of this schedule is to encourage new development with a diversity of character and neighbourly building scale and placement. The retention and renovation of existing buildings is also permitted on sites where buildings have historical or architectural merit.

Without limitation, applicable Council policies and guidelines for consideration include the **Kitsilano Point RT-9 Guidelines**.

1.2 Overview

The table below provides an overview of the outright and conditional approval uses in the RT-9 district, categorized by the minimum site area required, where applicable. Applicable density, form and placement regulations in section 3 of this schedule are cross-referenced in the third column.

| Minimum Site Area | Use | Density, Form and Placement Regulations |
|----------------------|---|---|
| | Duplex | 3.1 |
| 306 m ² | Single Detached House or Single Detached House with Secondary Suite | 3.1 |
| | Other uses in section 2.1 of this schedule | 3.1 |

2 USE REGULATIONS

2.1 Outright and Conditional Approval Uses

All outright and conditional approval uses are subject to all other provisions of this by-law, including **Section 2**, **Section 10** and **Section 11**, and compliance with the regulations of this schedule including section **2.2**.

The uses identified in the table below as outright approval uses are permitted in this district and will be issued a permit.

The uses identified in the table below as conditional approval uses may be approved in this district by the Director of Planning, with or without conditions, if the Director of Planning considers:

- (a) the intent of this schedule and all applicable Council policies and guidelines; and
- (b) the submission of any advisory group, property owner or tenant.

Uses are listed under their general land use category. Applicable use-specific regulations in section 2.2 of this schedule are cross-referenced in the third column. Cross-references to applicable use-specific regulations are provided for information purposes only and do not form part of this by-law.

| Use | Approval | Use-Specific Regulations |
|---|-------------|-----------------------------|
| Agricultural Uses | | |
| Urban Farm - Class A | Conditional | |
| Cultural and Recreational Uses | | |
| Club | Conditional | 2.2.1 |
| Community Centre or Neighbourhood House | Conditional | |
| Library, in combination with Community Centre | Conditional | |
| Park or Playground | Conditional | |
| Dwelling Uses | | |
| Duplex | Outright | |
| Mixed-Use Residential Building | Conditional | 2.2.2 |
| Multiple Conversion Dwelling, containing 2 dwelling units | Outright | 2.2.3 |
| Multiple Conversion Dwelling, not permitted as an outright approval use and resulting from the conversion of a building existing on the site as of December 6, 1977 | Conditional | 2.2.4 |
| Seniors Supportive or Assisted Housing | Conditional | |
| Single Detached House | Outright | |
| Single Detached House with Secondary Suite | Conditional | |
| Institutional Uses | | |
| Ambulance Station | Conditional | |
| Child Day Care Facility | Conditional | |
| Church | Conditional | |
| Community Care Facility - Class A | Outright | 2.2.5 |
| Community Care Facility - Class B | Conditional | |
| Group Residence | Conditional | |
| Hospital | Conditional | |

| Use | Approval | Use-Specific Regulations |
|--|-------------|-----------------------------|
| Public Authority Use, essential in this district | Conditional | |
| School - Elementary or Secondary | Conditional | |
| Social Service Centre | Conditional | |
| Office Uses | | |
| Temporary Sales Office | Conditional | |
| Retail Uses | | |
| Farmers' Market | Conditional | 2.2.6 |
| Neighbourhood Grocery Store | Conditional | |
| Public Bike Share | Conditional | |
| Service Uses | | |
| Bed and Breakfast Accommodation | Conditional | |
| Short Term Rental Accommodation | Conditional | |
| Utility and Communication Uses | | |
| Public Utility | Conditional | |
| uncategorized | | |
| Accessory Buildings, customarily ancillary to any use listed in this section 2.1 | Outright | 2.2.7, 2.2.8 |
| Accessory Buildings, customarily ancillary to any use listed in this section 2.1 and not permitted as an outright approval use | Conditional | |
| Accessory Uses, customarily ancillary to any outright approval use listed in this section 2.1 | Outright | |
| Accessory Uses, customarily ancillary to any conditional approval use listed in this section 2.1 | Conditional | |
| Deposition or extraction of material, which alters the configuration of the land | Conditional | |

2.2 Use-Specific Regulations

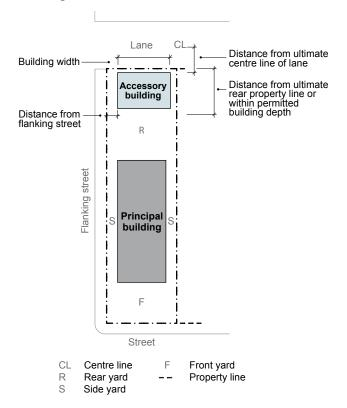
- 2.2.1 Club may be permitted if no commercial activities are carried on and the use does not adversely impact dwelling uses.
- 2.2.2 The only non-dwelling use permitted in a mixed-use residential building is neighbourhood grocery store.
- 2.2.3 Multiple conversion dwelling containing 2 dwelling units is permitted as an outright approval use if:
 - (a) there are no additions to the building;
 - (b) no housekeeping or sleeping units are created; and

- (c) no development permit is issued until the requisite permits required by other by-laws that relate to design, construction and safety of buildings are issuable.
- 2.2.4 Multiple conversion dwelling that is not permitted as an outright approval use, resulting from the conversion of a building existing on the site as of December 6, 1977, may be permitted as a conditional approval use if:
 - (a) the Director of Planning considers the quality and liveability of the resulting units, the suitability of the building for conversion in terms of age and size, and the impact of the conversion on adjacent properties and the character of the area;
 - (b) building additions are in keeping with the character of the building; and
 - (c) no housekeeping or sleeping units are created.
- 2.2.5 Community care facility class A is subject to the regulations, variations and relaxations that apply to single detached house.
- 2.2.6 Farmers' market may be permitted if the Director of Planning considers the appropriateness of the use with respect to compatibility with nearby sites, parking, traffic, noise, hours of operation, size of facility and pedestrian amenity.
- 2.2.7 Accessory buildings customarily ancillary to any use listed in section 2.1 of this schedule, are permitted as an outright approval use if:
 - (a) no accessory building exceeds:
 - (i) 3.1 m in height, measured to the highest point of a flat roof, or
 - (ii) 3.7 m in height, measured to the deck line of a mansard roof or to the mean height between the eaves and the ridge of a gable, hip or gambrel roof,

provided that no portion of an accessory building exceeds 4.6 m in building height;

- (b) all accessory buildings are located:
 - (i) within 6.7 m of the ultimate rear property line or within the permitted building depth,

Diagram: Building placement for accessory building



- (ii) at least 3.1 m from the ultimate centre line of any rear or flanking lane, and
- (iii) at least 1.5 m from a flanking street;
- (c) the total floor area of all accessory buildings, measured to the extreme outer limits of the building, does not exceed 48 m²:
- (d) the combined building width for all accessory buildings does not exceed 80% of the width of the site at the rear property line; and
- (e) in the case of a site:
 - (i) more than 30.5 m in depth, roof decks and decks are not located on an accessory building, or
 - (ii) less than or equal to 30.5 m in depth, a roof deck or deck may be located on an accessory building and the Director of Planning may permit an increase in building height where there is a flat roof to allow guards that do not exceed the required minimum height.
- 2.2.8 The Director of Planning may vary the floor area and site coverage regulations for accessory buildings and sections 4.7 and 4.8 of the **Parking By-law** provided that:
 - (a) the Director of Planning is satisfied that adequate off-street parking on any site less than 36.6 m in depth cannot otherwise be accommodated; and
 - (b) in developments with a carport or garage, the Director of Planning considers the impact on neighbouring sites of building height, shadow, open space and landscaping.

3 DENSITY, FORM AND PLACEMENT REGULATIONS

This section contains density, form and placement regulations organized by use.

3.1 All Uses

Duplex, single detached house, single detached house with secondary suite, and all other uses in this district are subject to the following regulations.

3.1.1 Density and Floor Area

- 3.1.1.1 The maximum floor space ratio is 0.60, except that for single detached house, single detached house with secondary suite, duplex, and multiple conversion dwelling, the Director of Planning may increase:
 - (a) the permitted floor space ratio to a maximum of 0.75; or
 - (b) the permitted floor space ratio beyond 0.75, provided that:
 - (i) there are no building additions, and
 - (ii) the additional floor area to be permitted is within the walls and roof of a building existing as of November 2, 1993, except for floor area additions that may be the result of meeting the exiting requirements of the Building By-law or providing additional daylight into existing attic space,

if the Director of Planning considers the intent of this schedule, all applicable Council policies and guidelines and the submission of any advisory group, property owner or tenant.

3.1.1.2 In the case of a multiple conversion dwelling, the total number of dwelling units on a site must not exceed 74 units per hectare.

3.1.2 Building Form and Placement

| | Regulations | RT-9 |
|---------|---|--|
| 3.1.2.1 | Minimum site area for: | |
| | (a) duplex | 306 m² |
| | (b) single detached house or single detached house with secondary suite | |
| 3.1.2.2 | Maximum building height | 10.7 m and 3 storeys |
| 3.1.2.3 | Minimum front yard depth | the average of the minimum front yard depths of the 2 adjacent sites |
| 3.1.2.4 | Minimum side yard width where the site width: | |
| | (a) does not exceed 15.0 m | 10% of the site width |

| | Regulations | RT-9 |
|---------|---|-----------------------|
| | (b) exceeds 15.0 m | 1.5 m |
| 3.1.2.5 | Maximum site coverage for all buildings | 45% of the site area |
| 3.1.2.6 | Maximum building depth | 40% of the site depth |

Site Area

3.1.2.7 The Director of Planning may reduce the minimum site area if the lot was on record in the Land Title Office prior to August 10, 1976.

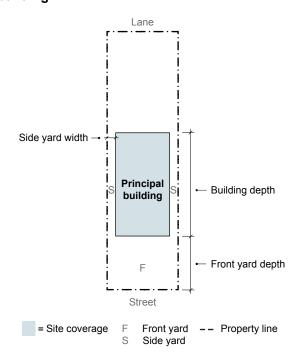
Building Height

3.1.2.8 Despite the maximum building height in section **3.1.2.2** above, the third storey must be a partial storey not exceeding 50% of the storey immediately below.

Front Yard

- 3.1.2.9 Despite the minimum front yard depth in section **3.1.2.3** above:
 - (a) where an adjacent site is vacant, the next adjacent site that is not vacant will be used to determine the average;
 - (b) if 1 or more of the adjacent sites front on a street other than that of the development site, or the adjacent sites are separated by a street or lane, then such adjacent sites will not be used in computing the average; and

Diagram: Building placement for principal building



- (c) where the site is adjacent to a flanking street or lane, the depth must equal the single adjacent site.
- 3.1.2.10 The Director of Planning may vary the minimum front yard depth if the Director of Planning considers the intent of this schedule and all applicable Council policies and guidelines.

Building Depth

3.1.2.11 The Director of Planning may increase the maximum building depth if the Director of Planning considers the intent of this schedule and all applicable Council policies and guidelines.

4 GENERAL REGULATIONS

All uses in this district are subject to the following regulations.

4.1 Computation of Floor Area

- 4.1.1 Computation of floor area must include:
 - (a) all floors, including earthen floor, measured to the extreme outer limits of the building including accessory buildings; and
 - (b) stairways, fire escapes, elevator shafts, and other features that the Director of Planning considers similar to the foregoing, measured by their gross cross-sectional areas and included in the measurements for each floor at which they are located.
- 4.1.2 Computation of floor area must exclude:
 - (a) balconies and decks, and any other appurtenances that the Director of Planning considers similar to the foregoing, provided that the total area of these exclusions does not exceed 8% of the permitted floor area:
 - (b) patios and roof decks, if the Director of Planning considers the impact on privacy and overlook;
 - (c) where floors are used for off-street parking and loading, the taking on or discharging of passengers, bicycle storage in multiple conversion dwellings containing 3 or more dwelling units, or uses that the Director of Planning considers similar to the foregoing, those floors or portions thereof, which are:
 - (i) at or below base surface, provided that the maximum exclusion for a parking space does not exceed 6.7 m in length, or
 - (ii) above base surface and where developed as off-street parking are contained in an accessory building situated on a site in accordance with sections 2.2.7 and 2.2.8 of this schedule, provided that the maximum exclusion for a parking space does not exceed 6.7 m in length;
 - (d) amenity areas in multiple conversion dwellings containing 3 or more dwelling units, including child day care facilities, recreation facilities and meeting rooms, provided that:
 - (i) the total area being excluded does not exceed 10% of the permitted floor area, and
 - (ii) in the case of child day care facilities, the Director of Planning is satisfied that there is a need for a child day care facility in the immediate neighbourhood;
 - (e) areas of undeveloped floors that are located:
 - (i) above the highest storey or partial storey, and to which there is no permanent means of access other than a hatch, or
 - (ii) adjacent to a storey or partial storey with a ceiling height of less than 1.2 m;
 - (f) floors located at or below finished grade with a ceiling height of less than 1.2 m;

- (g) entries, porches and verandahs, and covered porches above the first storey, if:
 - (i) the side facing the street or rear property line is open or protected by guards that do not exceed the required minimum height, and
 - (ii) the total area of these exclusions, when combined with the balcony and deck exclusions under section **4.1.2(a)** above, does not exceed 13% of the permitted floor area; and
- (h) unconditioned floor areas with a ceiling height or height to the underside of joists of less than 2.0 m, located below the floors of entries, porches and verandahs complying with section **4.1.2(g)** above, to which there is no access from the interior of the building.

4.2 Dwelling Unit Density: Calculation

4.2.1 Where the calculation of dwelling units per hectare results in a fractional number, the number must be rounded down.

4.3 Site Coverage

4.3.1 The maximum site coverage for any portion of the site used as parking area is 30%.

4.4 Building Depth: Measurement

4.4.1 Maximum building depth must be measured prior to any required lane dedication.

RT-10 and RT-10N

Districts Schedule

1 INTENT AND OVERVIEW

1.1 Intent

The intent of this schedule is to encourage development of multiple small houses and duplexes on large lots and assembled sites, while continuing to permit lower intensity development on smaller sites. Siting and massing is intended to be compatible with, but not the same as, pre-existing single detached house development. Retention of older character buildings is encouraged. In the RT-10N district, acoustic regulations in **Section 10** of this by-law apply to dwelling units close to arterial streets.

Without limitation, applicable Council policies and guidelines for consideration include the RT-10 and RT-10N Small House/Duplex Guidelines.

1.2 Overview

The table below provides an overview of the outright and conditional approval uses in the RT-10 and RT-10N districts, categorized by the minimum site area required, where applicable. Applicable density, form and placement regulations in section 3 of this schedule are cross-referenced in the third column.

| Minimum Site Area | Use | Density, Form and Placement Regulations |
|----------------------|---|---|
| 511 m ² | Development with more than 1 principal building | 3.1 |
| | Duplex | 3.1 |
| 306 m ² | Single Detached House or Single Detached House with Secondary Suite | 3.1 |
| | Multiple Conversion Dwelling | 3.1 |
| | Infill Single Detached House or Infill Duplex | 3.1 |
| | Other uses in section 2.1 of this schedule | 3.1 |

2 USE REGULATIONS

2.1 Outright and Conditional Approval Uses

All outright and conditional approval uses are subject to all other provisions of this by-law, including **Section 2**, **Section 10** and **Section 11**, and compliance with the regulations of this schedule including section **2.2**.

The uses identified in the table below as outright approval uses are permitted in these districts and will be issued a permit.

The uses identified in the table below as conditional approval uses may be approved in these districts by the Director of Planning, with or without conditions, if the Director of Planning considers:

- (a) the intent of this schedule and all applicable Council policies and guidelines; and
- (b) the submission of any advisory group, property owner or tenant.

Uses are listed under their general land use category. Applicable use-specific regulations in section 2.2 of this schedule are cross-referenced in the third column. Cross-references to applicable use-specific regulations are provided for information purposes only and do not form part of this by-law.

| Use | Approval | Use-Specific Regulations |
|--|-------------|-----------------------------|
| Agricultural Uses | | |
| Urban Farm - Class A | Conditional | |
| Cultural and Recreational Uses | | |
| Club | Conditional | 2.2.1 |
| Community Centre or Neighbourhood House | Conditional | |
| Library, in combination with Community Centre | Conditional | |
| Park or Playground | Conditional | |
| Dwelling Uses | | |
| Duplex | Conditional | |
| Infill Duplex | Conditional | |
| Infill Single Detached House | Conditional | |
| Mixed-Use Residential Building | Conditional | 2.2.2 |
| Multiple Conversion Dwelling, containing 2 dwelling units | Outright | 2.2.3 |
| Multiple Conversion Dwelling, not permitted as an outright approval use and resulting from the conversion of a building existing on the site as of November 23, 2005 | Conditional | |
| Seniors Supportive or Assisted Housing | Conditional | |
| Single Detached House | Outright | |
| Single Detached House with Secondary Suite | Conditional | |

| Use | Approval | Use-Specific Regulations |
|--|-------------|-----------------------------|
| Institutional Uses | | Regulations |
| Ambulance Station | Conditional | |
| Child Day Care Facility | Conditional | |
| Church | Conditional | |
| Community Care Facility - Class A | Outright | 2.2.4 |
| Community Care Facility - Class B | Conditional | |
| Group Residence | Conditional | |
| Hospital | Conditional | |
| Public Authority Use, essential in these districts | Conditional | |
| School - Elementary or Secondary | Conditional | |
| Social Service Centre | Conditional | |
| Office Uses | | |
| Temporary Sales Office | Conditional | |
| Retail Uses | | |
| Farmers' Market | Conditional | 2.2.5 |
| Neighbourhood Grocery Store | Conditional | |
| Public Bike Share | Conditional | |
| Service Uses | | |
| Bed and Breakfast Accommodation | Conditional | |
| Short Term Rental Accommodation | Conditional | |
| Utility and Communication Uses | | |
| Public Utility | Conditional | |
| uncategorized | | |
| Accessory Buildings, customarily ancillary to any use listed in this section 2.1 | Outright | 2.2.6, 2.2.7 |
| Accessory Buildings, customarily ancillary to any use listed in this section 2.1 and not permitted as an outright approval use | Conditional | |
| Accessory Uses, customarily ancillary to any outright approval use listed in this section 2.1 | Outright | |
| Accessory Uses, customarily ancillary to any conditional approval use listed in this section 2.1 | Conditional | |
| Deposition or extraction of material, which alters the configuration of the land | Conditional | |

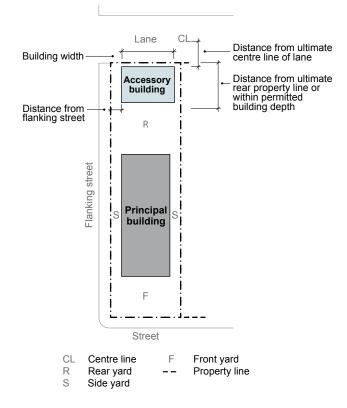
2.2 Use-Specific Regulations

- 2.2.1 Club may be permitted if no commercial activities are carried on and the use does not adversely impact dwelling uses.
- 2.2.2 The only non-dwelling use permitted in a mixed-use residential building is neighbourhood grocery store.
- 2.2.3 Multiple conversion dwelling containing 2 dwelling units is permitted as an outright approval use if:
 - (a) there are no additions to the building;
 - (b) no housekeeping or sleeping units are created; and
 - (c) no development permit is issued until the requisite permits required by other by-laws that relate to design, construction and safety of buildings are issuable.
- 2.2.4 Community care facility class A is subject to the regulations, variations and relaxations that apply to single detached house.
- 2.2.5 Farmers' market may be permitted if the Director of Planning considers the appropriateness of the use with respect to compatibility with nearby sites, parking, traffic, noise, hours of operation, size of facility and pedestrian amenity.
- 2.2.6 Accessory buildings customarily ancillary to any use listed in section 2.1 of this schedule, are permitted as an outright approval use if:
 - (a) no accessory building exceeds 3.7 m in height, measured to:
 - (i) the highest point of a flat roof,
 - (ii) the deck line of a mansard roof, or
 - (iii) the mean height between the eaves and the ridge of a gable, hip or gambrel roof,

provided that no portion of an accessory building exceeds 4.6 m in building height;

- (b) all accessory buildings are located:
 - (i) within 7.1 m of the ultimate rear property line,

Diagram: Building placement for accessory building



- (ii) at least 3.6 m from the ultimate centre line of any rear or flanking lane, and
- (iii) at least 1.5 m from a flanking street;
- (c) the total floor area of all accessory buildings, measured to the extreme outer limits of the building, does not exceed 48 m²;
- (d) the combined building width for all accessory buildings does not exceed 80% of the width of the site at the rear property line; and
- (e) roof decks and decks are not located on an accessory building.
- 2.2.7 The Director of Planning may vary the floor area and site coverage regulations for accessory buildings and sections 4.7 and 4.8 of the **Parking By-law** provided that:
 - (a) the Director of Planning is satisfied that adequate off-street parking on any site less than 36.6 m in depth cannot otherwise be accommodated; and
 - (b) in developments with a carport or garage, the Director of Planning considers the impact on neighbouring sites of building height, shadow, open space and landscaping.

3 DENSITY, FORM AND PLACEMENT REGULATIONS

This section contains density, form and placement regulations organized by use.

3.1 All Uses

Duplex, single detached house, single detached house with secondary suite, multiple conversion dwelling, infill, dwelling uses on a site with more than 1 principal building, and all other uses in these districts are subject to the following regulations.

3.1.1 Density and Floor Area

- 3.1.1.1 The maximum floor space ratio is 0.40, except that the Director of Planning may increase the permitted floor space ratio to a maximum of:
 - (a) 0.80 for dwelling uses; and
 - (b) 0.60 for all other uses combined,

if the Director of Planning considers the intent of this schedule, all applicable Council policies and guidelines and the submission of any advisory group, property owner or tenant.

- 3.1.1.2 The total number of dwelling units on a site must not exceed:
 - (a) 74 units per hectare on sites with a site frontage of 18.3 m or more;
 - (b) 3 dwelling units on sites with a site frontage that is equal to or greater than 15.0 m but is less than 18.3 m; and
 - (c) 2 dwelling units on sites with a frontage less than 15.0 m,

except that the Director of Planning may vary the permitted number of dwelling units on a site if the Director of Planning considers the intent of this schedule and all applicable Council policies and guidelines, but the Director of Planning may not increase the number of dwelling units to more than 3 for section **3.1.1.2(c)** above.

3.1.2 Building Form and Placement

| | Regulations | RT-10 and RT-10N |
|---------|---|------------------|
| 3.1.2.1 | Minimum site area for: | |
| | (a) duplex | 2002 |
| | (b) single detached house or single detached house with secondary suite | 306 m² |
| | (c) multiple conversion dwelling | |

| | Regulations | RT-10 and RT-10N |
|---------|--|--|
| | (d) infill duplex and infill single detached house | 306 m² |
| 3.1.2.2 | Maximum building height for a building located: | |
| | (a) in the front 60% of the site depth | 10.7 m and 2 storeys |
| | (b) in the rear 40% of the site depth | 7.7 m and 2 storeys |
| 3.1.2.3 | Minimum front yard depth on: | |
| | (a) sites with a frontage greater than 18.3 m and with more than 1 principal building | 4.9 m |
| | (b) other sites | the average of the minimum front yard depths of the 2 adjacent sites |
| 3.1.2.4 | Minimum side yard width where the site width: | |
| | (a) does not exceed 12.0 m | 10% of the site width |
| | (b) exceeds 12.0 m | 1.2 m |
| 3.1.2.5 | Minimum rear yard depth | 0.6 m |
| 3.1.2.6 | Maximum site coverage for all buildings | 45% of the site area |
| 3.1.2.7 | Maximum area of impermeable materials | 70% of the site area |
| 3.1.2.8 | Maximum building depth for sites where there is 1 principal building or 1 principal building with infill | 40% of the site depth |

Number of Principal Buildings on a Site

3.1.2.9 The Director of Planning may permit more than 1 principal building on sites with a minimum site area of 511 m² and a minimum site frontage of 15.0 m, if the Director of Planning considers the intent of this schedule and all applicable Council policies and guidelines.

Site Area

3.1.2.10 The Director of Planning may reduce the minimum site area in sections 3.1.2.1(a) and 3.1.2.1(b) above if the lot was on record in the Land Title Office prior to November 23, 2005.

Building Height

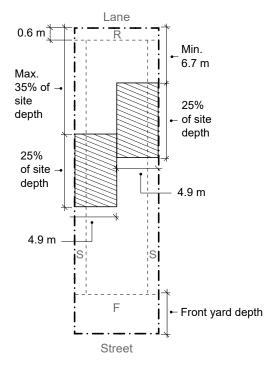
3.1.2.11 Despite the maximum building height in section 3.1.2.2(b) above, the second storey of a building located in the rear 40% of the site depth must be a partial storey not exceeding 50% of the storey immediately below.

3.1.2.12 The Director of Planning may increase the maximum building height, if the Director of Planning considers the intent of this schedule and all applicable Council policies and guidelines.

Front Yard

- 3.1.2.13 Despite the minimum front yard depth in section 3.1.2.3(b) above:
 - (a) where an adjacent site is vacant, the next adjacent site that is not vacant will be used to determine the average;
 - (b) if 1 or more of the adjacent sites front on a street other than that of the development site, or the adjacent sites are separated by a street or lane, or the Director of Planning is satisfied that 1 or more of the adjacent sites is an anomaly, then such adjacent sites will not be used in computing the average; and





- Additional side F Front yard -- Property line yard S Side yard
- (c) where the site is adjacent to a flanking street or lane, the depth must equal the single adjacent site.
- 3.1.2.14 The Director of Planning may vary the required front yard depth on:
 - (a) a corner site:
 - (b) a double fronting site;
 - (c) a site where a building line has been established pursuant to section 8.1.1 of this by-law; and
 - (d) other sites,

if the Director of Planning considers the intent of this schedule and all applicable Council policies and guidelines.

Side Yard

- 3.1.2.15 Despite the minimum side yard width in section 3.1.2.4 above, in the case of a corner site that has located at its rear, with or without the intervention of a lane, a site that fronts on the street flanking the corner site, the required minimum width of an exterior side yard is 2.4 m.
- 3.1.2.16 Despite the minimum side yard width in section **3.1.2.4** above, an additional side yard with a minimum width of 4.9 m and minimum length equal to 25% of the site depth must also be provided on each side of

the site, and each of these side yards must be located so that its rear boundary is not less than 6.7 m, and not more than a distance equal to 35% of the site depth, from the ultimate rear property line.

- 3.1.2.17 The Director of Planning may vary the required side yard width on:
 - (a) a corner site;
 - (b) a double fronting site;
 - (c) a site where a building line has been established pursuant to section 8.1.1 of this by-law; and
 - (d) other sites,

if the Director of Planning considers the intent of this schedule and all applicable Council policies and guidelines.

Rear Yard

3.1.2.18 Despite the minimum rear yard depth in section 3.1.2.5 above, where the rear property line does not abut a lane and a lane dedication is not required, a rear yard with a minimum depth of 1.2 m must be provided, except that the Director of Planning may increase the required rear yard if the Director of Planning considers the intent of this schedule and all applicable Council policies and guidelines.

Building Depth

3.1.2.19 The Director of Planning may increase the maximum building depth if the Director of Planning considers the intent of this schedule and all applicable Council policies and guidelines.

4 GENERAL REGULATIONS

All uses in these districts are subject to the following regulations.

4.1 Computation of Floor Area

4.1.1 Computation of floor area must include:

- (a) all floors, including earthen floor, measured to the extreme outer limits of the building including accessory buildings;
- (b) stairways, fire escapes, elevator shafts, and other features that the Director of Planning considers similar to the foregoing, measured by their gross cross-sectional areas and included in the measurements for each floor at which they are located; and
- (c) where the distance from a floor to the floor above, or where there is no floor above, to the top of the roof joists, exceeds 3.7 m, an amount equal to the area of the floor below the excess height.

4.1.2 Computation of floor area must exclude:

- (a) balconies and decks, and any other appurtenances that the Director of Planning considers similar to the foregoing, provided that the total area of these exclusions does not exceed 8% of the permitted floor area;
- (b) patios and roof decks, if the Director of Planning considers the impact on privacy and overlook;
- (c) where floors are used for off-street parking and loading, bicycle storage in multiple conversion dwellings containing 3 or more dwelling units, or uses that the Director of Planning considers similar to the foregoing, those floors or portions thereof not exceeding 7.3 m in length, which:
 - (i) for dwelling uses:
 - (A) on sites with only 1 principal building, are located in an accessory building located on the site in accordance with sections 2.2.6 and 2.2.7 of this schedule or in an infill building up to a maximum of 48 m².
 - (B) on sites with no developed secondary access and with only 1 principal building, are located in a principal building, an accessory building, or an infill building up to a maximum area that the Director of Planning may determine, provided the Director of Planning considers the intent of this schedule and all applicable Council policies and guidelines,
 - (C) on sites with more than 1 principal building, are located in a principal building or an accessory building up to a maximum area of 24 m² per dwelling unit, and
 - (D) on sites with no developed secondary access and with more than 1 principal building, are located in a principal building, or an accessory building up to a maximum area that the Director of Planning may determine, if the Director of Planning considers the intent of this schedule and all applicable Council polices and guidelines, and
 - (ii) for non-dwelling uses, are located at or below base surface;

- (d) areas of undeveloped floors that are located:
 - (i) above the highest storey or partial storey, and to which there is no permanent means of access other than a hatch, or
 - (ii) adjacent to a storey or partial storey with a ceiling height of less than 1.2 m;
- (e) floors located at or below finished grade with a ceiling height of less than 1.2 m;
- (f) entries, porches and verandahs, and covered porches above the first storey, if:
 - (i) the side facing the street, rear property line or common open space is open or protected by guards that do not exceed the required minimum height,
 - (ii) the total area of these exclusions, when combined with the balcony and deck exclusions under section **4.1.2(a)** above, does not exceed 13% of the permitted floor area,
 - (iii) the ceiling height, excluding roof structures, of the total area being excluded does not exceed 3.1 m measured from the entry, porch or verandah floor; and
- (g) unconditioned floor areas with a ceiling height or height to the underside of joists of less than 2.0 m, located below the floors of entries, porches and verandahs complying with section 4.1.2(f) above, to which there is no access from the interior of the building.

4.2 Dwelling Unit Density: Calculation

4.2.1 On sites with a frontage of 18.3 m or more, where the calculation of dwelling units per hectare results in a fractional number, the number must be rounded down.

4.3 Site Coverage and Impermeability

- 4.3.1 The maximum site coverage for any portion of the site used as parking area is 30%.
- 4.3.2 The maximum area of impermeable materials includes site coverage for all buildings.

4.4 Yards: Projections

- 4.4.1 Despite section 10.8 of this by-law:
 - (a) entries, porches and verandahs complying with section 4.1.2(f) of this schedule may project up to 1.2 m into the required side yards, where a side yard of at least 2.4 m in width has been provided; and
 - (b) the Director of Planning may permit other projections in the required side yards if the Director of Planning considers the intent of this schedule and all applicable Council policies and guidelines.

4.5 Building Depth: Measurement

4.5.1 Maximum building depth means the maximum distance between the required minimum front yard and the rear of the principal building, measured prior to any required lane dedication.

4.6 External Design

- 4.6.1 A portion of the surface of the ground adjoining a building may be lowered and excluded from the average elevation for the purpose of calculating finished grade, if:
 - (a) the purpose is to provide light or access to a basement or cellar;
 - (b) the lowered surface does not extend more than 3.1 m from the building;
 - (c) that portion of the building abutting the lowered surface does not exceed half the width of the building, or 4.6 m, whichever is the lesser; and
 - (d) the lowered surface does not extend into the side yard required in sections 3.1.2.4.

RT-11 and RT-11N

Districts Schedule

1 INTENT AND OVERVIEW

1.1 Intent

The intent of this schedule is to allow a variety of housing options by encouraging development of multiple small single detached houses and duplexes on larger lots and assembled sites, while continuing to permit lower intensity development on smaller sites. Siting and massing are intended to be compatible with, but not the same as, pre-existing single detached development. Laneway houses, secondary suites, and lock-off units are permitted, within limits, to provide flexible housing choices. Retention of character buildings is encouraged. In the RT-11N district, acoustic regulations in **Section 10** of this by-law apply to dwelling units close to arterial streets.

Without limitation, applicable Council policies and guidelines for consideration include the RT-11 and RT-11N Guidelines.

1.2 Overview

The table below provides an overview of the outright and conditional approval uses in the RT-11 and RT-11N districts, categorized by the minimum site area required, where applicable. Applicable density, form and placement regulations in section 3 of this schedule are cross-referenced in the third column.

| Minimum Site Area | Use | Density, Form and Placement Regulations | |
|----------------------|---|---|--|
| 511 m ² | Duplex or Duplex with Secondary Suite on a site with more than 1 principal building | 3.1 | |
| 5111115 | Single Detached House or Single Detached House with Secondary Suite on a site with more than 1 principal building | 3.1 | |
| | Infill Single Detached House or Infill Duplex | 3.1 | |
| 334 m² | Duplex with Secondary Suite | 3.1 | |
| | Multiple Conversion Dwelling, containing 3 dwelling units | 3.1 | |
| 303 m ² | Duplex | 3.1 | |
| 303 111 | Multiple Conversion Dwelling, containing 2 dwelling units | 3.1 | |
| | Other uses in section 2.1 of this schedule | 3.1 | |

| Minimum Site Area | Use | Density, Form and Placement Regulations |
|---|---|---|
| Regulated by the R1-1 District Schedule | Single Detached House or Single Detached House with Secondary Suite | Regulated by the R1-1 District Schedule |
| | Laneway House | Regulated by the R1-1 District Schedule |

2 USE REGULATIONS

2.1 Outright and Conditional Approval Uses

All outright and conditional approval uses are subject to all other provisions of this by-law, including **Section 2**, **Section 10** and **Section 11**, and compliance with the regulations of this schedule including section **2.2**.

The uses identified in the table below as outright approval uses are permitted in these districts and will be issued a permit.

The uses identified in the table below as conditional approval uses may be approved in these districts by the Director of Planning, with or without conditions, if the Director of Planning considers:

- (a) the intent of this schedule and all applicable Council policies and guidelines; and
- (b) the submission of any advisory group, property owner or tenant.

Uses are listed under their general land use category. Applicable use-specific regulations in section 2.2 of this schedule are cross-referenced in the third column. Cross-references to applicable use-specific regulations are provided for information purposes only and do not form part of this by-law.

| Use | Approval | Use-Specific Regulations |
|---|-------------|-----------------------------|
| Agricultural Uses | | |
| Urban Farm - Class A | Conditional | |
| Cultural and Recreational Uses | | |
| Club | Conditional | |
| Community Centre or Neighbourhood House | Conditional | |
| Library, in combination with Community Centre | Conditional | |
| Park or Playground | Conditional | |

| Use | Approval | Use-Specific Regulations | | |
|---|-------------|--------------------------|--|--|
| Dwelling Uses | | | | |
| Duplex | Outright | | | |
| Duplex with Secondary Suite | Conditional | 2.2.1 | | |
| Duplex, on a site with more than 1 principal building | Conditional | 2.2.2 | | |
| Duplex with Secondary Suite, on a site with more than 1 principal building | Conditional | 2.2.2 | | |
| Infill Duplex, in combination with the retention of a building existing on the site prior to January 1, 1940 | Conditional | | | |
| Infill Single Detached House | Conditional | 2.2.3 | | |
| Laneway House | Conditional | 2.2.4 | | |
| Mixed-Use Residential Building | Conditional | 2.2.5 | | |
| Multiple Conversion Dwelling, containing 2 dwelling units | Outright | 2.2.6 | | |
| Multiple Conversion Dwelling, not permitted as an outright approval use and resulting from the conversion of a building existing on the site as of May 15, 2013 | Conditional | 2.2.7 | | |
| Principal Dwelling Unit with a Lock-Off Unit | Conditional | 2.2.8 | | |
| Seniors Supportive or Assisted Housing | Conditional | | | |
| Single Detached House | Outright | 2.2.9 | | |
| Single Detached House with Secondary Suite | Conditional | 2.2.9 | | |
| Single Detached House, on a site with more than 1 principal building | Conditional | 2.2.2 | | |
| Single Detached House with Secondary Suite, on a site with more than 1 principal building | Conditional | 2.2.2 | | |
| Institutional Uses | | | | |
| Ambulance Station | Conditional | | | |
| Child Day Care Facility | Conditional | | | |
| Church | Conditional | | | |
| Community Care Facility - Class A | Outright | 2.2.10 | | |
| Community Care Facility - Class B | Conditional | | | |
| Group Residence | Conditional | | | |
| Hospital | Conditional | | | |
| Public Authority Use, essential in these districts | Conditional | | | |
| School - Elementary or Secondary | Conditional | | | |
| Social Service Centre | Conditional | | | |
| Office Uses | | | | |
| Temporary Sales Office | Conditional | | | |

| Use | Approval | Use-Specific Regulations | |
|--|-------------|-----------------------------|--|
| Retail Uses | | | |
| Farmers' Market | Conditional | 2.2.11 | |
| Neighbourhood Grocery Store | Conditional | | |
| Service Uses | | | |
| Bed and Breakfast Accommodation | Conditional | | |
| Short Term Rental Accommodation | Conditional | | |
| Utility and Communication Uses | | | |
| Public Utility | Conditional | | |
| uncategorized | | | |
| Accessory Buildings, customarily ancillary to any use listed in this section 2.1 | Outright | 2.2.12, 2.2.13 | |
| Accessory Buildings, customarily ancillary to any use listed in this section 2.1 and not permitted as an outright approval use | Conditional | | |
| Accessory Uses, customarily ancillary to any outright approval use listed in this section 2.1 | Outright | 2.2.14 | |
| Accessory Uses, customarily ancillary to any conditional approval use listed in this section 2.1 | Conditional | | |
| Deposition or extraction of material, which alters the configuration of the land | Conditional | | |

2.2 Use-Specific Regulations

- 2.2.1 Duplex with secondary suite must have no more than 1 secondary suite for each dwelling unit.
- 2.2.2 The Director of Planning may permit:
 - (a) 2 principal buildings on a site with a minimum site area of 334 m² if:
 - (i) the site meets at least 1 of the following criteria:
 - (A) the rear or side property line of the site abuts a park or school site, with or without the intervention of a lane,
 - (B) the site is a corner site, or
 - (C) the site is double fronting,
 - (ii) on sites other than double fronting sites, 1 of the principal buildings is located within the rear 40% of the ultimate site depth, and that building is a single detached house, and
 - (iii) the Director of Planning considers the intent of this schedule and all applicable Council policies and guidelines; and

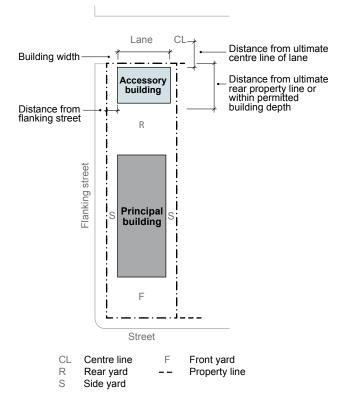
- (b) more than 1 principal building on a site with a minimum site area of 511 m² if the Director of Planning considers the intent of this schedule and all applicable Council policies and guidelines.
- 2.2.3 Infill single detached house may be permitted if:
 - (a) it is in combination with the retention of a building existing on the site prior to January 1, 1940; or
 - (b) the site meets at least 1 of the following criteria:
 - (i) the rear or side property line of the site abuts a park or school site, with or without the intervention of a lane.
 - (ii) the site is a corner site, or
 - (iii) the site is a double fronting site.
- 2.2.4 Laneway house must be in combination with a single detached house or single detached house with secondary suite, which is the only principal building on the site. Laneway house is regulated by Section 11 of this by-law and sections 3 and 4 of this schedule do not apply.
- 2.2.5 The only non-dwelling use permitted in a mixed-use residential building is neighbourhood grocery store.
- 2.2.6 Multiple conversion dwelling containing 2 dwelling units is permitted as an outright approval use if:
 - (a) there are no additions to the building;
 - (b) no housekeeping or sleeping units are created;
 - (c) the development complies with sections 3.1.2.7, 3.1.2.8 and 4.3 of this schedule; and
 - (d) no development permit is issued until the requisite permits required by other by-laws that relate to design, construction and safety of buildings are issuable.
- 2.2.7 Multiple conversion dwelling that is not permitted as an outright approval use, resulting from the conversion of a building existing on the site as of May 15, 2013, may be permitted as a conditional approval use if:
 - the Director of Planning considers the quality and liveability of the resulting units, the suitability of the building for conversion in terms of age and size and the impact of the conversion on adjacent properties;
 - (b) no additions are permitted for buildings constructed on or after January 1, 1940, except additions up to 5 m² used as exits:
 - (c) no housekeeping or sleeping units are created; and
 - (d) there are no more than 3 dwelling units.
- 2.2.8 Principal dwelling unit with lock-off unit may be permitted only on a site with more than 2 principal buildings and a minimum frontage of 18.3 m, in:

- (a) an infill single detached house;
- (b) an infill duplex;
- (c) a single detached house; or
- (d) a duplex.
- 2.2.9 Single detached house or single detached house with secondary suite, where developed as the only principal building on site, must comply with the R1-1 District Schedule and sections 3 and 4 of this schedule do not apply.
- 2.2.10 Community care facility class A is subject to the regulations, variations and relaxations that apply to single detached house.
- 2.2.11 Farmers' market may be permitted if the Director of Planning considers the appropriateness of the use with respect to compatibility with nearby sites, parking, traffic, noise, hours of operation, size of facility and pedestrian amenity.
- 2.2.12 Accessory buildings customarily ancillary to any use listed in section 2.1 of this schedule, are permitted as an outright approval use if:
 - (a) no accessory building exceeds 3.7 m in height, measured to:
 - (i) the highest point of a flat roof,
 - (ii) the deck line of a mansard roof, or
 - (iii) the mean height between the eaves and the ridge of a gable, hip or gambrel roof,

provided that no portion of an accessory building exceeds 4.6 m in building height;

- (b) all accessory buildings are located:
 - (i) within 7.9 m of the ultimate rear property line,
 - (ii) at least 3.6 m from the ultimate centre line of any rear or flanking lane, and
 - (iii) at least 1.5 m from a flanking street;

Diagram: Building placement for accessory building



- (c) the total floor area of all accessory buildings, measured to the extreme outer limits of the building, does not exceed 48 m², except that the total allowable accessory building floor area will be reduced by:
 - (i) any floor area previously excluded from existing development pursuant to section **4.1.2(c)** of this schedule, and
 - (ii) the floor area of a laneway house;
- (d) the combined building width for all accessory buildings does not exceed 80% of the width of the site at the rear property line; and
- (e) roof decks and decks are not located on an accessory building.
- 2.2.13 The Director of Planning may vary the site coverage regulations to accommodate an accessory building if:
 - (a) the Director of Planning is satisfied that adequate off-street parking on any site less than 36.6 m in depth cannot otherwise be accommodated; and
 - (b) the Director of Planning also considers the impact on neighbouring sites of building height, shadow, open space and landscaping, the intent of this schedule and all applicable Council policies and guidelines.
- 2.2.14 Accessory parking spaces customarily ancillary to any outright approval use listed in section 2.1 of this schedule must comply with the provisions of section 2.2.12(b) above.

3 DENSITY, FORM AND PLACEMENT REGULATIONS

This section contains density, form and placement regulations organized by use.

3.1 All Uses

Duplex, duplex with secondary suite, multiple conversion dwelling, infill, dwelling uses on a site with more than 1 principal building, uses involving character house retention, and all other uses in these districts, except single detached house and single detached house with secondary suite, as the only principal building on the site, and laneway house, are subject to the following regulations.

3.1.1 Density and Floor Area

- 3.1.1.1 The maximum floor space ratio is:
 - (a) 0.60, for all uses other than duplex or duplex with secondary suite; and
 - (b) 0.75 for duplex or duplex with secondary suite on a site with 1 principal building.
- 3.1.1.2 Despite the maximum floor space ratio in section **3.1.1.1** above, the Director of Planning may increase the permitted floor space ratio to maximum of:
 - (a) 0.90 for dwelling uses on sites where buildings existing prior to January 1, 1940 are retained; and
 - (b) 0.85 for all other dwelling uses, except for duplex and duplex with secondary suite,

if the Director of Planning considers the intent of this schedule, all applicable Council policies and guidelines, and the submission of any advisory group, property owner or tenant.

- 3.1.1.3 Despite the maximum floor space ratio in sections 3.1.1.1 and 3.1.1.2 above, on a site:
 - (a) with a site area less than 511 m²; and
 - (b) where a building constructed after January 1, 1940 is not retained,

the floor space ratio allocated to a second principal building or infill single detached house or infill duplex at the rear of the site must not exceed 0.20.

- 3.1.1.4 On a site with a minimum site area of 511 m², the total number of dwelling units, excluding lock-off units and secondary suites, must not exceed:
 - (a) 74 units per hectare on a site with a frontage of 18.3 m or more, except that the number of lock-off units and secondary suites must not exceed the greater of 3 or 45% of the number of dwelling units permitted; and
 - (b) 3 dwelling units on a site with a frontage less than 18.3 m,

except that the Director of Planning may permit 1 additional dwelling unit if the Director of Planning considers the intent of this schedule and all applicable Council policies and guidelines.

3.1.1.5 On a site with a site area less than 511 m² that:

- (a) abuts a park or school site, with or without the intervention of a lane;
- (b) is a corner site; or
- (c) is a double fronting site,

the total number of dwelling units, excluding lock-off units and secondary suites, must not exceed 3 dwelling units.

3.1.2 Building Form and Placement

| | Regulations | RT-11 and RT-11N | |
|---------|--|--|--|
| 3.1.2.1 | Minimum site area for: | | |
| | (a) duplex | 303 m² | |
| | (b) multiple conversion dwelling containing 2 units | 303 m² | |
| | (c) duplex with secondary suite | 334 m² | |
| | (d) multiple conversion dwelling containing 3 units | 334 m² | |
| | (e) infill single detached house or infill duplex | 334 m² | |
| 3.1.2.2 | Minimum site frontage for all dwelling uses | 9.8 m | |
| 3.1.2.3 | Maximum building height for: | | |
| | (a) a building, other than duplex or duplex with secondary suite on a site with 1 principal building: | | |
| | (i) in the front 60% of the site depth | 10.7 m and 2 storeys | |
| | (ii) in the rear 40% of the site depth | 7.7 m and 2 storeys | |
| | (b) duplex or duplex with secondary suite on a site with 1 principal building in the front 60% of the site depth | 10.7 m and 3 storeys | |
| 3.1.2.4 | Minimum front yard depth: | | |
| | (a) on sites with a frontage greater than 18.3 m and more than 1 principal building | 4.9 m | |
| | (b) on all other sites | the average of the minimum front yard depths of the 2 adjacent sites | |
| 3.1.2.5 | Minimum side yard width | 1.2 m | |
| 3.1.2.6 | Minimum rear yard depth | 0.6 m | |

| | Regulations | RT-11 and RT-11N | |
|---------|--|-----------------------|--|
| 3.1.2.7 | Maximum site coverage | 45% of the site area | |
| 3.1.2.8 | Maximum area of impermeable materials | 70% of the site area | |
| 3.1.2.9 | Maximum building depth for sites with: | | |
| | (a) 1 principal building | 40% of the site depth | |
| | (b) 1 principal building with infill | | |
| | (c) 2 principal buildings with the second principal building located at the rear of the site | | |

Site Area

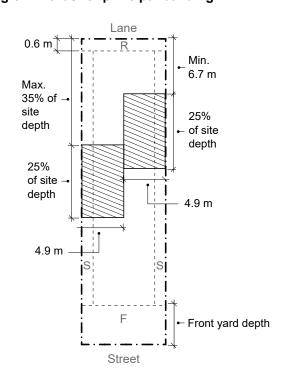
- 3.1.2.10 The Director of Planning may decrease the minimum site area in:
 - (a) section 3.1.2.1(a) above for duplex;
 - (b) section 3.1.2.1(c) above for duplex with secondary suite; and
 - (c) section 3.1.2.1(e) above for infill single detached house in combination with the retention of a building existing on the site prior to January 1, 1940,

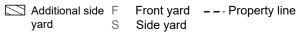
if the lot was on record in the Land Title
Office prior to May 15, 2013 and the Director
of Planning considers the quality and
liveability of the resulting units, the impact
on neighbouring properties, the intent of this
schedule, and all applicable Council policies
and guidelines.

Site Frontage

- 3.1.2.11 The Director of Planning may decrease the minimum site frontage for:
 - (a) duplex or duplex with secondary suite; and
 - (b) infill single detached house in combination with the retention of a character building existing on the site prior to January 1, 1940,

Diagram: Yards for principal building





if the lot was on was on record in the Land Title Office prior to May 15, 2013, and the Director of Planning considers the quality and liveability of the resulting units, the impact on neighbouring properties, the intent of this schedule, and all applicable Council policies and guidelines.

Building Height

- 3.1.2.12 Despite the maximum building height in section 3.1.2.3(b) above, the third storey must be a partial storey not exceeding 50% of the storey immediately below and must comply with section 4.6 of this schedule.
- 3.1.2.13 The Director of Planning may increase the maximum building height:
 - (a) in section **3.1.2.3(a)** above, to permit a third storey, if it does not exceed 60% of the storey immediately below; and
 - (b) in sections 3.1.2.3(a)(ii) and 3.1.2.12 above,

if the Director of Planning considers the intent of this schedule and all applicable Council policies and guidelines.

Front Yard

- 3.1.2.14 Despite the minimum front yard depth in section 3.1.2.4(b) above:
 - (a) where an adjacent site is vacant, the next adjacent site that is not vacant will be used to determine the average;
 - (b) if 1 or more of the adjacent sites front on a street other than that of the development site, or the adjacent sites are separated by a street or lane, or the Director of Planning is satisfied that 1 or more of the adjacent sites is an anomaly, then such adjacent sites will not be used in computing the average; and
 - (c) where the site is adjacent to a flanking street or lane, the depth must equal the single adjacent site.
- 3.1.2.15 The Director of Planning may decrease the required front yard depth if the Director of Planning considers the intent of this schedule and all applicable Council policies and guidelines.

Side Yard

- 3.1.2.16 Despite the minimum side yard width in section 3.1.2.5 above and despite section 10.4 of this by-law, if a corner site has:
 - (a) a site located at its rear, with or without the intervention of a lane, which fronts on the street flanking the corner site; and
 - (b) a frontage greater than 18.3 m,

the minimum side yard width is 2.4 m.

- 3.1.2.17 Despite the minimum side yard width in section **3.1.2.5** above, except for duplex or duplex with secondary suite on a site with one principal building, additional side yards must be provided with:
 - (a) a minimum width of 4.9 m;
 - (b) a minimum length equal to 25% of the site depth, measured from the ultimate rear property line; and
 - (c) a rear boundary that is not less than 6.7 m or more than a distance equal to 35% of the site depth, measured from the ultimate rear property line,

except that the Director of Planning may decrease the required side yard width in this section **3.1.2.17** if the Director of Planning considers the intent of this schedule and all applicable Council policies and guidelines.

Rear Yard

3.1.2.18 Despite the minimum rear yard depth in section 3.1.2.6 above, where the rear property line does not abut a lane and a lane dedication is not required, a rear yard must have a minimum depth of 1.2 m, except that the Director of Planning may decrease the required rear yard if the Director of Planning considers the intent of this schedule and all applicable Council policies and guidelines.

Building Depth

3.1.2.19 The Director of Planning may increase the maximum building depth if the Director of Planning considers the intent of this schedule and all applicable Council policies and guidelines.

4 GENERAL REGULATIONS

All uses in these districts, except single detached house and single detached house with secondary suite, as the only principal building on the site, and laneway house, are subject to the following regulations.

4.1 Computation of Floor Area

- 4.1.1 Computation of floor area must include:
 - (a) all floors, including earthen floor, measured to the extreme outer limits of the building including accessory buildings;
 - (b) stairways, fire escapes, elevator shafts and other features that the Director of Planning considers similar to the foregoing, measured by their gross cross-sectional areas and included in the measurements for each floor at which they are located; and
 - (c) where the distance from a floor to the floor above, or where there is no floor above, to the top of the roof joists, exceeds 3.7 m, an amount equal to the area of the floor below the excess height.

4.1.2 Computation of floor area must exclude:

- (a) balconies and decks, and any other appurtenances that the Director of Planning considers similar to the foregoing, provided that the total area of these exclusions does not exceed 8% of the permitted floor area;
- (b) patios and roof decks, if the Director of Planning considers the impact on privacy and overlook;
- (c) where floors are used for off-street parking and loading, bicycle storage in multiple conversion dwellings containing 3 dwelling units, or uses that the Director of Planning considers similar to the foregoing, those floors or portions thereof not exceeding 7.3 m in length, which:
 - for dwelling uses on sites with 1 principal building, are located in an accessory building located on the site in accordance with sections 2.2.12 and 2.2.13 of this schedule or in an infill building up to a maximum of 48 m²,
 - (ii) for dwelling uses on sites with no developed secondary access and with only 1 principal building, are located in a principal building, an accessory building, or infill building up to a maximum area that the Director of Planning may determine, provided the Director of Planning considers the intent of this schedule and all applicable Council policies and guidelines,
 - (iii) for dwelling uses on sites with more than 1 principal building, are located in a principal building or an accessory building up to a maximum area of 24 m² per dwelling unit,
 - (iv) for dwelling uses on a site with no developed secondary access and with more than 1 principal building, are located in a principal building, or an accessory building up to a maximum area that the Director of Planning may determine, provided the Director of Planning considers the intent of this schedule and all applicable Council polices and guidelines, and
 - (v) for non-dwelling uses, are located at or below base surface;

- (d) areas of undeveloped floors that are located:
 - (i) above the highest storey or partial storey, and to which there is no permanent means of access other than a hatch, or
 - (ii) adjacent to a storey or partial storey with a ceiling height of less than 1.2 m;
- (e) floors located at or below finished grade with a ceiling height of less than 1.2 m;
- entries, porches and verandahs, and covered porches above the first storey, if:
 - the side facing the street, rear property line, common open space, park, or school is open or protected by guards that do not exceed the required minimum height,
 - (ii) the total area of these exclusions, when combined with the balcony and deck exclusions under section **4.1.2(a)** above, does not exceed 13% of the permitted floor area,
 - (iii) the ceiling height, excluding roof structure, of the total area being excluded does not exceed 3.1 m measured from the entry, porch or verandah floor, and
 - (iv) for duplex and duplex with secondary suite, the depth of the total area being excluded for covered porches above the first storey does not exceed 1.8 m;
- (g) unconditioned floor areas with a ceiling height or height to the underside of joists of less than 2.0 m, located below the floors of entries, porches and verandahs complying with section 4.1.2(f) above, to which there is no access from the interior of the building; and
- (h) for duplex and duplex with secondary suite, areas of floors existing, proposed or as may be extended over open-to-below space located directly below sloping roof rafters or a sloping ceiling where the ceiling is directly attached to the underside of sloping roof rafters, and where the roof joists have a minimum 7:12 pitch and the related ceiling maintains the same pitch as the roof joists if:
 - (i) the distance from the floor to any part of the roof rafters or ceiling is no higher than 2.3 m and no lower than 1.2 m, both measured vertically, and
 - (ii) the excluded floor area does not exceed 10% of the permitted total floor area,

and despite the definition of "partial storey" in **Section 2** of this by-law, for the purposes of this schedule the maximum permitted floor area contained in a partial storey must not include floor area excluded in this section **4.1.2(h)**.

4.2 Dwelling Unit Density: Calculation

4.2.1 Where the calculation of dwelling units, secondary suites or lock-off units results in a fractional number, the number must be rounded down.

4.3 Site Coverage and Impermeability

- 4.3.1 The maximum site coverage for any portion of the site used as parking area is 30%.
- 4.3.2 The maximum area of impermeable materials includes site coverage for all buildings.

4.4 Side Yards: Projections

- 4.4.1 Despite section 10.8 of this by-law:
 - (a) entries, porches and verandahs complying with section **4.1.2(f)** of this schedule may project up to 1.2 m into the required side yards, on corner sites with a side yard of at least 2.4 m;
 - (b) steps that access the main level or basement or accommodate grade changes, or other projections that the Director of Planning considers similar to the foregoing, may project into the additional side yard required by section 3.1.2.17 of this schedule, except that they must not be closer than 2.4 m to a side property line; and
 - (c) the Director of Planning may permit other projections into required side yards.

4.5 Building Depth: Measurement

4.5.1 Maximum building depth means the maximum distance between the required minimum front yard and the rear of the principal building closest to the front of the site, measured prior to any required lane dedication.

4.6 External Design

- 4.6.1 This section 4.6 applies to duplex and duplex with secondary suite on a site with 1 principal building.
- 4.6.2 For the purpose of this section **4.6**, a "main entrance" means a door facing a street not being a lane, which is visible from the street and is located at or within 1.8 m of grade, or connected to grade by stairs or a ramp.
- 4.6.3 There must be 2 main entrances, 1 to each principal dwelling unit.
- 4.6.4 On a corner site, 1 main entrance must face the front street and 1 main entrance must face the flanking street.
- 4.6.5 There must be an entry, porch or verandah at each main entrance, with a minimum width and depth of 1.8 m.
- 4.6.6 Roof design must comply with the following provisions:
 - (a) all roofs except for dormer roofs must:
 - (i) have a slope not less than 7:12 and not more than 12:12,

- (ii) be either hip or gable or a combination of both, and
- (iii) intersect at its lower portion with the exterior wall face of the building or the vertical projection thereof at a line no higher than the lesser of 7.9 m above the base surface or the floor level of a partial storey or attic above the second storey;
- (b) dormer roofs must be gable, hip or shed in form and must have a minimum slope of 4:12;
- (c) the maximum total width of dormers provided on a partial storey above the second storey must not exceed 50% of the width of the elevation of the storey below;
- (d) all exterior dormer walls must be set back a minimum of 0.6 m from the exterior face of the wall of the storey below; and
- (e) despite section 4.6.6(d) above, 1 dormer, which faces an interior side yard and which provides headroom over a stair and any intermediate and top landings that provide access from the second storey to the partial storey above may have its face wall flush or continuous with the second storey exterior wall face below.
- 4.6.7 Exterior windows in a secondary suite or lock-off unit must have a minimum total glazing area of:
 - (a) 10% of the total floor area of the room, in each of the kitchen, living room and dining room; and
 - (b) 5% of the total floor area of the room, in all other rooms, except bathrooms and laundry rooms.
- 4.6.8 The Director of Planning may vary the requirements of this section **4.6** if, in the opinion of the Director of Planning, the design meets the intent of the regulations for quality and durability of design and architectural expression.

4.7 Dedication of Land

4.7.1 Dedication for lane purposes

- 4.7.1.1 Where a site does not abut a lane, or abuts a lane that is less than 6.1 m in width, a portion of the site, as determined by the City Engineer, up to a maximum of 3.1 m, must be dedicated for lane purposes.
- 4.7.1.2 Where a dedication is made, it will be deemed not to reduce the site area for the purpose of calculating floor space ratio.

RM-1 and RM-1N

Districts Schedule

1 INTENT AND OVERVIEW

1.1 Intent

The intent of this schedule is to encourage development of courtyard townhouses on larger sites while continuing to permit lower intensity residential development on smaller sites. Apartments may be permitted in designated areas. Siting and massing are intended to be compatible with pre-existing residential development. In the RM-1N district, acoustic regulations in **Section 10** of this by-law apply to dwelling units close to arterial streets.

Without limitation, applicable Council policies and guidelines for consideration include the RM-1 and RM-1N Guidelines.

1.2 Overview

The table below provides an overview of the outright and conditional approval uses in the RM-1 and RM-1N districts, categorized by the minimum site area required, where applicable. Applicable density, form and placement regulations in section 3 of this schedule are cross-referenced in the third column.

| Minimum Site Area | Use | Density, Form and Placement Regulations |
|----------------------|---|---|
| 604 m ² | Multiple Dwelling | 3.1 |
| 306 m ² | Duplex | 3.2 |
| | Single Detached House or Single Detached House with Secondary Suite | 3.2 |
| | Infill Duplex or Infill Single Detached House | 3.3 |
| | Multiple Conversion Dwelling | 3.4 |
| | Other uses in section 2.1 of this schedule | 3.5 |

2 USE REGULATIONS

2.1 Outright and Conditional Approval Uses

All outright and conditional approval uses are subject to all other provisions of this by-law, including **Section 2**, **Section 10** and **Section 11**, and compliance with the regulations of this schedule including section **2.2**.

The uses identified in the table below as outright approval uses are permitted in these districts and will be issued a permit.

The uses identified in the table below as conditional approval uses may be approved in these districts by the Director of Planning, with or without conditions, if the Director of Planning considers:

- (a) the intent of this schedule and all applicable Council policies and guidelines; and
- (b) the submission of any advisory group, property owner or tenant.

Uses are listed under their general land use category. Applicable use-specific regulations in section 2.2 of this schedule are cross-referenced in the third column. Cross-references to applicable use-specific regulations are provided for information purposes only and do not form part of this by-law.

| Use | Approval | Use-Specific Regulations |
|--|-------------|-----------------------------|
| Agricultural Uses | | |
| Urban Farm - Class A | Conditional | |
| Cultural and Recreational Uses | | |
| Club | Conditional | 2.2.1 |
| Community Centre or Neighbourhood House | Conditional | |
| Library, in combination with Community Centre | Conditional | |
| Park or Playground | Conditional | |
| Dwelling Uses | | |
| Duplex | Conditional | |
| Infill Single Detached House, in combination with the retention of a character house | Conditional | |
| Infill Duplex, in combination with the retention of a character house | Conditional | |
| Mixed-Use Residential Building | Conditional | 2.2.3 |
| Multiple Conversion Dwelling, containing 2 dwelling units | Outright | 2.2.4 |
| Multiple Conversion Dwelling, not permitted as an outright approval use and resulting from the conversion of a building existing as of November 23, 2005 | Conditional | |
| Multiple Dwelling | Conditional | 2.2.2 |
| Seniors Supportive or Assisted Housing | Conditional | |

| | | Use-Specific |
|--|-------------|--------------|
| Use | Approval | Regulations |
| Single Detached House | Outright | |
| Single Detached House with Secondary Suite | Conditional | |
| Institutional Uses | | |
| Ambulance Station | Conditional | |
| Child Day Care Facility | Conditional | |
| Church | Conditional | |
| Community Care Facility - Class A | Outright | 2.2.5 |
| Community Care Facility - Class B | Conditional | |
| Group Residence | Conditional | |
| Hospital | Conditional | |
| Public Authority Use, essential in these districts | Conditional | |
| School - Elementary or Secondary | Conditional | |
| Social Service Centre | Conditional | |
| Retail Uses | | |
| Farmers' Market | Conditional | 2.2.6 |
| Neighbourhood Grocery Store | Conditional | |
| Public Bike Share | Conditional | |
| Service Uses | | |
| Bed and Breakfast Accommodation | Conditional | |
| Short Term Rental Accommodation | Conditional | |
| Utility and Communication Uses | | |
| Public Utility | Conditional | |
| uncategorized | | |
| Accessory Buildings, customarily ancillary to any use listed in this section 2.1 | Outright | 2.2.7, 2.2.8 |
| Accessory Buildings, customarily ancillary to any use listed in this section 2.1 and not permitted as an outright approval use | Conditional | |
| Accessory Uses, customarily ancillary to any outright approval use listed in this section 2.1 | Outright | |
| Accessory Uses, customarily ancillary to any conditional approval use listed in this section 2.1 | Conditional | |
| Deposition or extraction of material, which alters the configuration of the land | Conditional | |

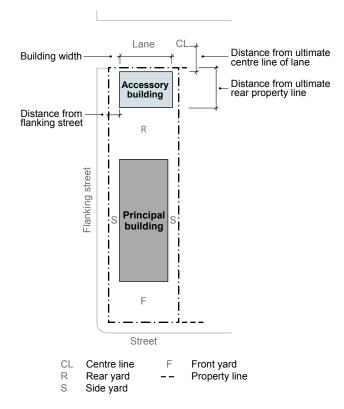
2.2 Use-Specific Regulations

- 2.2.1 Club may be permitted if no commercial activities are carried on and the use does not adversely impact dwelling uses.
- 2.2.2 The Director of Planning may permit more than 1 townhouse building on a site, subject to the dwelling unit density regulations in section 3.1.1.2 of this schedule, if the Director of Planning considers the intent of this schedule and all applicable Council policies and guidelines.
- 2.2.3 The only non-dwelling use permitted in a mixed-use residential building is neighbourhood grocery store.
- 2.2.4 Multiple conversion dwelling containing 2 dwelling units is permitted as an outright approval use if:
 - (a) there are no additions to the building;
 - (b) no housekeeping or sleeping units are created; and
 - (c) no development permit is issued until the requisite permits required by other by-laws that relate to design, construction and safety of buildings are issuable.
- 2.2.5 Community care facility class A is subject to the regulations, variations, and relaxations that apply to single detached house.
- 2.2.6 Farmers' market may be permitted if the Director of Planning considers the appropriateness of the use with respect to compatibility with nearby sites, parking, traffic, noise, hours of operation, size of facility and pedestrian amenity.
- 2.2.7 Accessory buildings customarily ancillary to any uses listed in section 2.1 of this schedule are permitted as an outright approval use if:
 - (a) no accessory building exceeds 3.7 m in height measured to:
 - (i) the highest point of a flat roof,
 - (ii) the deck line of a mansard roof, or
 - (iii) the mean height between the eaves and the ridge of a gable, hip or gambrel roof;

provided that no portion of an accessory building exceeds 4.6 m in building height;

(b) all accessory buildings are located:

Diagram: Building placement for accessory building



- (i) within 7.1 m of the ultimate rear property line,
- (ii) at least 3.6 m from the ultimate centre line of any rear or flanking lane, and
- (iii) at least 1.5 m from a flanking street,
- (c) the total floor area of all accessory buildings, measured to the extreme outer limits of the building, does not exceed 48 m²;
- (d) the combined building width for all accessory buildings does not exceed 80% of the width of the site at the rear property line; and
- (e) roof decks and decks are not located on an accessory building.
- 2.2.8 The Director of Planning may vary the floor area and site coverage regulations for accessory buildings and sections 4.7 and 4.9 of the **Parking By-law** provided that:
 - (a) the Director of Planning is satisfied that adequate off-street parking on any site less than 36.6 m in depth cannot otherwise be accommodated; and
 - (b) in developments with a carport or garage, the Director of Planning considers the impact on neighbouring sites of building height, shadow, open space and landscaping.

3 DENSITY, FORM AND PLACEMENT REGULATIONS

This section contains density, form and placement regulations organized by use.

3.1 Multiple Dwelling

Multiple dwelling is subject to the following regulations.

3.1.1 Density and Floor Area

- 3.1.1.1 The maximum floor space ratio is 0.40 for the overall site, except that the Director of Planning may increase the permitted floor space ratio for the overall site to a maximum of 1.20, if the Director of Planning first considers the intent of this schedule, all applicable Council policies and guidelines, and the submission of any advisory group, property owner or tenant.
- 3.1.1.2 For townhouse, the total number of dwelling units on a site must not exceed:
 - (a) 86 units per hectare of site area where the floor space ratio does not exceed 1.00; or
 - (b) 98 units per hectare of site area where the floor space ratio exceeds 1.00,

except that the Director of Planning may increase the permitted number of dwelling units on a site if the Director of Planning considers the intent of this schedule and all applicable Council policies and guidelines.

3.1.2 Building Form and Placement

| | Regulations | RM-1 and RM-1N |
|---------|---|-----------------------|
| 3.1.2.1 | Minimum site area | 604 m² |
| 3.1.2.2 | Minimum site frontage | 18.3 m |
| 3.1.2.3 | Maximum building height | 10.7 m and 2 storeys |
| 3.1.2.4 | Minimum front yard depth | 3.1 m |
| 3.1.2.5 | Minimum side yard width where the site width: | |
| | (a) does not exceed 15.0 m | 10% of the site width |
| | (b) exceeds 15.0 m | 1.5 m |
| 3.1.2.6 | Minimum rear yard depth | 0.6 m |
| 3.1.2.7 | Maximum site coverage for all buildings | 55% of the site area |

| | Regulations | RM-1 and RM-1N |
|----------|--|-----------------------|
| 3.1.2.8 | Maximum area of impermeable materials | 75% of the site area |
| 3.1.2.9 | Maximum building depth for a site with 1 principal building | 40% of the site depth |
| 3.1.2.10 | Minimum separation between a building located on a site frontage and a rear building | 7.3 m |

Front Yard

- 3.1.2.11 Despite the minimum front yard depth in section 3.1.2.4 above, the minimum front yard depth within 4.9 m of the side property lines is 4.9 m.
- 3.1.2.12 The Director of Planning may vary the minimum front yard depth if the Director of Planning considers the intent of this schedule and all applicable Council policies and guidelines.

Side Yard

- 3.1.2.13 Despite the minimum side yard width in section 3.1.2.5 above:
 - (a) an additional side yard with a minimum width of 4.9 m and minimum length equal to 25% of the site depth must also be provided on each side of the site, and each of these side yards must be located so that its rear boundary is not less than 6.7 m, and not more than a distance equal to 35% of the site depth, from the ultimate rear property line; and
 - (b) in the case of a corner site that has located at its rear, with or without the intervention of a lane, a site that fronts on the street flanking the corner site, the minimum width of an exterior side yard is 2.4 m.

Diagram: Yards for multiple dwelling

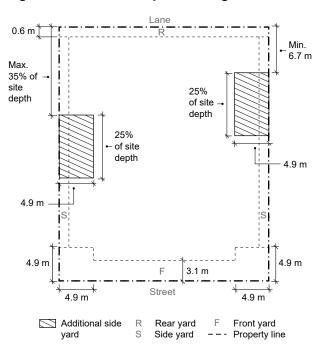
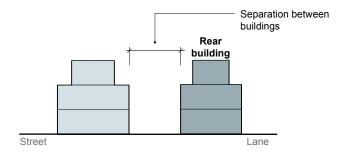


Diagram: Townhouse in a courtyard configuration



3.1.2.14 The Director of Planning may vary the minimum side yard width if the Director of Planning considers the intent of this schedule and all applicable Council policies and guidelines.

Rear Yard

3.1.2.15 Despite the minimum rear yard depth in section 3.1.2.6 above, where the rear property line does not abut a lane, and a lane dedication is not required, the minimum rear yard depth is 1.2 m, except that the Director of Planning may increase the minimum rear yard depth if the Director of Planning considers the intent of this schedule and all applicable Council policies and guidelines.

Discretion to Vary Other Regulations

- 3.1.2.16 If the Director of Planning considers the intent of this schedule and all applicable Council policies and guidelines, the Director of Planning may vary:
 - (a) the minimum site area;
 - (b) the maximum building height and number of storeys;
 - (c) the maximum area of impermeable materials for developments providing underground parking;
 - (d) the maximum building depth; and
 - (e) the minimum separation between a building located on a site frontage and a rear building.

3.2 Duplex, Single Detached House and Single Detached House with Secondary Suite

Duplex, single detached house and single detached house with secondary suite are subject to the following regulations.

3.2.1 Density and Floor Area

3.2.1.1 The maximum floor space ratio is 0.40, except that the Director of Planning may increase the permitted floor space ratio to a maximum of 0.60, if the Director of Planning considers the intent of this schedule, all applicable Council policies and guidelines, and the submission of any advisory group, property owner or tenant.

3.2.2 Building Form and Placement

| | Regulations | RM-1 and RM-1N |
|---------|---|--|
| 3.2.2.1 | Minimum site area | 306 m² |
| 3.2.2.2 | Maximum building height | 10.7 m and 2 storeys |
| 3.2.2.3 | Minimum front yard depth | the average of the minimum front yard depths of the 2 adjacent sites |
| 3.2.2.4 | Minimum side yard width where the site width: | |
| | (a) does not exceed 15.0 m | 10% of the site width |
| | (b) exceeds 15.0 m | 1.5 m |
| 3.2.2.5 | Minimum rear yard depth | 0.6 m |
| 3.2.2.6 | Maximum site coverage for all buildings | 45% of the site area |
| 3.2.2.7 | Maximum area of impermeable materials | 75% of the site area |
| 3.2.2.8 | Maximum building depth | 40% of the site depth |

Site Area

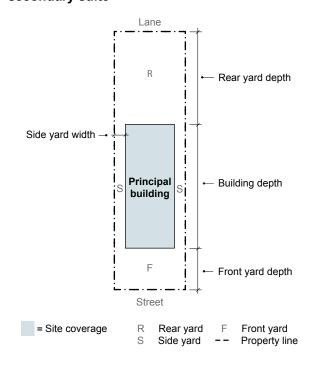
3.2.2.9 The Director of Planning may reduce the minimum site area if the lot was on record in the Land Title Office prior to November 23, 2005.

Front Yard

3.2.2.10 Despite the minimum front yard depth in section 3.2.2.3 above:

- (a) where an adjacent site is vacant, the next adjacent site that is not vacant must be used to determine the average;
- (b) if 1 or more of the adjacent sites front on a street other than that of the development site, or the adjacent sites are separated by a street or lane, or the Director of Planning is satisfied that 1 or more of the adjacent sites is an anomaly, then such adjacent sites must not be used in computing the average; and
- (c) where the site is adjacent to a flanking street or lane, the depth must equal the single adjacent site.
- 3.2.2.11 The Director of Planning may vary the minimum front yard depth if the Director of Planning considers the intent of this schedule and all applicable Council policies and guidelines.

Diagram: Building placement for duplex, single detached house and single detached house with secondary suite



Rear Yard

- 3.2.2.12 Despite the minimum rear yard depth in section 3.2.2.5 above, where the rear property line does not abut a lane, and a lane dedication is not required, the minimum rear yard depth is 1.2 m.
- 3.2.2.13 The Director of Planning may vary the minimum rear yard depth where the rear property line does not abut a lane and a lane dedication is not required if the Director of Planning considers the intent of this schedule and all applicable Council policies and guidelines.

Discretion to Vary Other Regulations

- 3.2.2.14 If the Director of Planning considers the intent of this schedule and all applicable Council policies and guidelines, the Director of Planning may vary:
 - (a) the minimum side yard width; and
 - (b) the maximum building depth.

3.3 Infill Duplex and Infill Single Detached House

Infill duplex and infill single detached house are subject to the following regulations.

3.3.1 Density and Floor Area

3.3.1.1 The maximum floor space ratio is 0.40 for the overall site, except that the Director of Planning may increase the permitted floor space ratio to a maximum of 0.65, if the Director of Planning considers the intent of this schedule, all applicable Council policies and guidelines, and the submission of any advisory group, property owner or tenant.

3.3.2 Building Form and Placement

| | Regulations | RM-1 and RM-1N |
|---------|--|-----------------------|
| 3.3.2.1 | Minimum site area | 306 m² |
| 3.3.2.2 | Maximum building height | 7.7 m and 2 storeys |
| 3.3.2.3 | Minimum side yard width where the site width: | |
| | (a) does not exceed 15.0 m | 10% of the site width |
| | (b) exceeds 15.0 m | 1.5 m |
| 3.3.2.4 | Minimum rear yard depth | 0.6 m |
| 3.3.2.5 | Maximum site coverage for all buildings | 45% of the site area |
| 3.3.2.6 | Maximum area of impermeable materials | 75% of the site area |
| 3.3.2.7 | Minimum separation between infill and existing building, measured across the width of the site | 4.9 m |

Building Height

- 3.3.2.8 Despite the maximum building height in section **3.3.2.2** above, the second storey of an infill building must be a partial storey not exceeding 60% of the storey immediately below.
- 3.3.2.9 The Director of Planning may vary the building height and number of storeys if the Director of Planning considers the intent of this schedule and all applicable Council policies and guidelines.

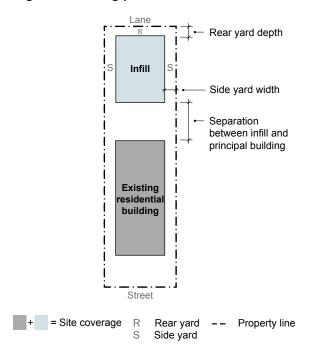
Side Yard

3.3.2.10 The Director of Planning may vary the minimum side yard width if the Director of Planning considers the intent of this schedule and all applicable Council policies and guidelines.

Rear Yard

- 3.3.2.11 Despite the minimum rear yard depth in section 3.3.2.4 above, where the rear property line does not abut a lane, and a lane dedication is not required, the minimum rear yard depth is 1.2 m.
- 3.3.2.12 The Director of Planning may vary the minimum rear yard depth where the rear property line does not abut a lane and a lane dedication is not required if the Director of Planning considers the intent of this schedule and all applicable Council policies and guidelines.

Diagram: Building placement for infill



3.4 Multiple Conversion Dwelling

Multiple conversion dwelling is subject to the following regulations.

3.4.1 Density and Floor Area

- 3.4.1.1 The maximum floor space ratio is 0.40, except that the Director of Planning may increase the permitted floor space ratio to:
 - (a) a maximum of 0.65 on a site where a residential building existing prior to January 1, 1940 is retained; or
 - (b) a maximum of 0.60 on a site where a residential building not existing prior to January 1, 1940 is retained,

if the Director of Planning considers the intent of this schedule, all applicable Council policies and guidelines, and the submission of any advisory group, property owner or tenant.

3.4.1.2 The total number of dwelling units on a site must not exceed 2 units, except that the Director of Planning may increase the permitted number of dwelling units to 3 units on a site if the Director of Planning considers the intent of this schedule and all applicable Council policies and guidelines.

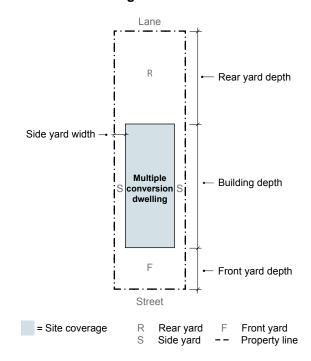
3.4.2 Building Form and Placement

| | Regulations | RM-1 and RM-1N |
|---------|---|--|
| 3.4.2.1 | Minimum site area | 306 m² |
| 3.4.2.2 | Maximum building height | 10.7 m and 2 storeys |
| 3.4.2.3 | Minimum front yard depth | the average of the minimum front yard depths of the 2 adjacent sites |
| 3.4.2.4 | Minimum side yard width where the site width: | |
| | (a) does not exceed 15.0 m | 10% of the site width |
| | (b) exceeds 15.0 m | 1.5 m |
| 3.4.2.5 | Minimum rear yard depth | 0.6 m |
| 3.4.2.6 | Maximum site coverage for all buildings | 45% of the site area |
| 3.4.2.7 | Maximum area of impermeable materials | 75% of the site area |
| 3.4.2.8 | Maximum building depth | 40% of the site depth |

Front Yard

- 3.4.2.9 Despite the minimum front yard depth in section **3.4.2.3** above:
 - (a) where an adjacent site is vacant, the next adjacent site that is not vacant must be used to determine the average;
 - (b) if 1 or more of the adjacent sites front on a street other than that of the development site, or the adjacent sites are separated by a street or lane, or the Director of Planning is satisfied that 1 or more of the adjacent sites is an anomaly, then such adjacent sites must not be used in computing the average; and
 - (c) where the site is adjacent to a flanking street or lane, the depth must equal the single adjacent site.

Diagram: Building placement for multiple conversion dwelling



3.4.2.10 The Director of Planning may vary the minimum front yard depth if the Director of Planning considers the intent of this schedule and all applicable Council policies and guidelines.

Rear Yard

- 3.4.2.11 Despite the minimum rear yard depth in section **3.4.2.5** above, where the rear property line does not abut a lane, and a lane dedication is not required, the minimum rear yard depth is 1.2 m.
- 3.4.2.12 The Director of Planning may vary the minimum rear yard depth where the rear property line does not abut a lane and a lane dedication is not required if the Director of Planning considers the intent of this schedule and all applicable Council policies and guidelines.

Discretion to Vary Other Regulations

- 3.4.2.13 If the Director of Planning considers the intent of this schedule and all applicable Council policies and guidelines, the Director of Planning may vary:
 - (a) the maximum building height and number of storeys;
 - (b) the minimum side yard width; and
 - (c) the maximum building depth.

3.5 Other Uses

Uses not regulated by sections 3.1 to 3.4 of this schedule are subject to the following regulations.

3.5.1 Density and Floor Area

- 3.5.1.1 The maximum floor space ratio is 0.40, except that the Director of Planning may increase the permitted floor space ratio to a maximum of:
 - (a) 1.20 for seniors supportive or assisted housing;
 - (b) 0.65 for other dwelling uses; and
 - (c) 0.60 for all other uses permitted in this schedule, combined,

if the Director of Planning considers the intent of this schedule, all applicable Council policies and guidelines, and the submission of any advisory group, property owner or tenant.

3.5.1.2 The total number of dwelling units on a site must not exceed 2 units, except that the Director of Planning may increase the permitted number of dwelling units to 3 units on a site if the Director of Planning considers the intent of this schedule and all applicable Council policies and guidelines.

3.5.2 Building Form and Placement

| | Regulations | RM-1 and RM-1N |
|---------|---|--|
| 3.5.2.1 | Maximum building height | 10.7 m and 2 storeys |
| 3.5.2.2 | Minimum front yard depth | the average of the minimum front yard depths of the 2 adjacent sites |
| 3.5.2.3 | Minimum side yard width where the site width: | |
| | (a) does not exceed 15.0 m | 10% of the site width |
| | (b) exceeds 15.0 m | 1.5 m |
| 3.5.2.4 | Minimum rear yard depth | 0.6 m |
| 3.5.2.5 | Maximum site coverage for all buildings | 45% of the site area |
| 3.5.2.6 | Maximum area of impermeable materials | 75% of the site area |
| 3.5.2.7 | Maximum building depth | 40% of the site depth |

Number of Principal Buildings on Site

3.5.2.8 The Director of Planning may permit more than 1 principal building on a site if the Director of Planning considers the intent of this schedule an all applicable Council policies and guidelines.

Front Yard

- 3.5.2.9 Despite the minimum front yard depth in section 3.5.2.2 above:
 - (a) where an adjacent site is vacant, the next adjacent site that is not vacant must be used to determine the average;
 - (b) if 1 or more of the adjacent sites front on a street other than that of the development site, or the adjacent sites are separated by a street or lane, or the Director of Planning is satisfied that 1 or more of the adjacent sites is an anomaly, then such adjacent sites must not be used in computing the average; and


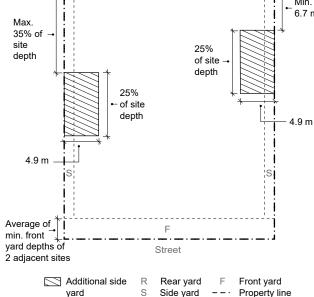


Diagram: Yards for other uses



- where the site is adjacent to a flanking street or lane, the depth must equal the single adjacent site.
- The Director of Planning may vary the minimum front yard depth if the Director of Planning considers the intent of this schedule and all applicable Council policies and guidelines.

Side Yard

- Despite the minimum side yard width in section 3.5.2.3 above:
 - (a) an additional side yard with a minimum width of 4.9 m and minimum length equal to 25% of the site depth must also be provided on each side of the site, and each of these side yards must be located so that its rear boundary is not less than 6.7 m, and no more than a distance equal to 35% of the site depth, from the ultimate rear property line; and
 - (b) in the case of a corner site that has located at its rear, with or without the intervention of a lane, a site which fronts on the street flanking the corner site, the minimum width of an exterior side yard is 2.4 m.
- 3.5.2.12 The Director of Planning may vary the minimum side yard width in section 3.5.2.3 above if the Director of Planning considers the intent of this schedule and all applicable Council policies and guidelines.

Rear Yard

- 3.5.2.13 Despite the minimum rear yard depth in section **3.5.2.4** above, where the rear property line does not abut a lane, and a lane dedication is not required, the minimum rear yard depth is 1.2 m.
- 3.5.2.14 The Director of Planning may vary the minimum rear yard depth where the rear property line does not abut a lane and a lane dedication is not required if the Director of Planning considers the intent of this schedule and all applicable Council policies and guidelines.

Discretion to Vary Other Regulations

- 3.5.2.15 If the Director of Planning considers the intent of this schedule and all applicable Council policies and guidelines, the Director of Planning may vary:
 - (a) the maximum building height and number of storeys;
 - (b) the maximum area of impermeable materials for developments providing underground parking; and
 - (c) the maximum building depth.

4 GENERAL REGULATIONS

All uses in these districts are subject to the following regulations.

4.1 Computation of Floor Area

4.1.1 Computation of floor area must include:

- (a) all floors, including earthen floor, measured to the extreme outer limits of the building including accessory buildings;
- (b) stairways, fire escapes, elevator shafts, and other features that the Director of Planning considers similar to the foregoing, measured by their gross cross-sectional areas and included in the measurements for each floor at which they are located; and
- (c) where the distance from a floor to the floor above, or where there is no floor above, to the top of the roof joists, exceeds 3.7 m, an amount equal to the area of the floor below the excess height, except that the Director of Planning may exclude an area designed with venting skylights, opening clerestory windows or other similar features if:
 - (i) in the opinion of the Director of Planning, the area is designed to reduce energy consumption or improve natural light and ventilation, and
 - (ii) the area excluded does not exceed 1% of the permitted floor area.

4.1.2 Computation of floor area must exclude:

- (a) balconies and decks, and any other appurtenances that the Director of Planning considers similar to the foregoing, provided that the total area of these exclusions does not exceed 12% of the permitted floor area for multiple dwellings, and 8% of the permitted floor area for all other uses;
- (b) patios and roof decks, if the Director of Planning considers the impact on privacy and overlook;
- (c) where floors are used for off-street parking and loading, or bicycle storage in multiple conversion dwellings containing 3 dwelling units, or uses that the Director of Planning considers similar to the foregoing, those floors or portions thereof not exceeding 7.3 m in length, which:
 - (i) for multiple dwellings, are at or above base surface and located in a principal building, up to a maximum of 24 m² per dwelling unit, or are located below base surface,
 - (ii) for other dwelling uses, are located in an accessory building located on the site in accordance with section 2.2.7 of this schedule or in an infill building up to a maximum of 48 m²,
 - (iii) for dwelling uses on sites with more than 1 principal building, are located in a principal building or an accessory building up to a maximum area of 24 m² per dwelling unit,
 - (iv) for other dwelling uses located on sites with no developed secondary access, are located in a principal building, an accessory building, or an infill building up to a maximum area that the Director of Planning may determine if the Director of Planning considers the intent of this schedule and all applicable Council policies and guidelines, or

- (v) for non-dwelling uses, are located at or below base surface;
- (d) areas of undeveloped floors that are located:
 - (i) above the highest storey or partial storey, and to which there is no permanent means of access other than a hatch, or
 - (ii) adjacent to a storey or partial storey with a ceiling height of less than 1.2 m;
- (e) floors located at or below finished grade with a ceiling height of less than 1.2 m;
- (f) entries, porches and verandahs, and covered porches above the first storey if:
 - (i) the side facing the street or rear property line is open or protected by guards that do not exceed the required minimum height, and
 - (ii) the total area of these exclusions, when combined with the balcony and deck exclusions under section 4.1.2(a) above, does not exceed 16% of the permitted floor area for multiple dwellings and 13% of the permitted floor area for all other uses;
- (g) for multiple dwelling, all residential storage area above or below base surface, except that if residential storage area above base surface exceeds 3.7 m² per dwelling unit, there will be no exclusion for any of the residential storage area above base surface for that unit;
- (h) above grade floor area built as open to below, to which section 4.1.1(c) above does not apply, designed in combination with venting skylights, opening clerestory windows or other similar features that, in the opinion of the Director of Planning, reduce energy consumption or improve natural light and ventilation to a maximum exclusion of 1% of permitted floor area; and
- (i) unconditioned floor areas with a ceiling height or height to the underside of joists of less than 2.0 m, located below the floors of entries, porches and verandahs complying with section 4.1.2(f) above, to which there is no access from the interior of the building.

4.2 Dwelling Unit Density: Calculation

4.2.1 Where the calculation of dwelling units per hectare results in a fractional number, the number must be rounded down.

4.3 Yards: Projections and Measurement

- 4.3.1 Despite section **10.8** of this by-law, entries, porches and verandahs complying with section **4.1.2(f)** of this schedule may project into:
 - (a) the required side yard up to 1.2 m where a side yard of at least 2.4 m in width has been provided; and
 - (b) the required side yard on a corner site up to 1.2 m, where a side yard of at least 2.4 m has been provided.

4.4 Site Coverage

- 4.4.1 The maximum area of impermeable materials includes site coverage for all buildings.
- 4.4.2 The maximum site coverage for any portion of the site used as parking area is 30%, except where the principal use of the site is a parking area.

4.5 Building Depth: Measurement

4.5.1 Maximum building depth means the maximum distance between the required minimum front yard and the rear of a principal building, measured prior to any required lane dedication.

4.6 Horizontal Angle of Daylight

- 4.6.1 Each habitable room must have at least 1 window on an exterior wall of a building.
- 4.6.2 For the purposes of section **4.6.1** above, habitable room means any room except a bathroom or kitchen.
- 4.6.3 Each exterior window must be located so that a plane or planes extending from the window and formed by an angle of 50 degrees, or 2 angles with a sum of 70 degrees, will encounter no obstruction over a distance of 24.0 m.
- 4.6.4 The plane or planes referred to in section **4.6.3** above must be measured horizontally from the centre of the bottom of each window.
- 4.6.5 An obstruction referred to in section 4.6.3 above means:
 - (a) any part of the same building excluding permitted projections; or
 - (b) the largest building permitted on any adjoining site.
- 4.6.6 The Director of Planning may vary the horizontal angle of daylight requirement if:
 - (a) the Director of Planning considers the intent of this schedule and all applicable Council policies and guidelines; and
 - (b) the minimum distance of unobstructed view is not less than 2.4 m.

4.7 External Design

- 4.7.1 A portion of the surface of the ground adjoining a building may be lowered and excluded from the average elevation for the purpose of calculating finished grade, when the purpose is to provide light or access to a basement or cellar, provided that:
 - (a) the lowered surface does not extend more than 3.1 m from the building;
 - (b) that portion of the building abutting the lowered surface is not greater than half the width of the building, or 4.6 m, whichever is the lesser; and
 - (c) the lowered surface does not extend into the 1.2 m side yard or as otherwise prescribed in this schedule.

4.8 Dedication of Land

4.8.1 Dedication for boulevard purposes

- 4.8.1.1 For development sites that front Knight Street, up to 0.6 m at the front of a site must be dedicated to the City for boulevard widening, as determined by the City Engineer.
- 4.8.1.2 Where dedication is made, it will be deemed not to reduce the site area for the purpose of calculating floor space ratio.

RM-2

District Schedule

1 INTENT AND OVERVIEW

1.1 Intent

The intent of this schedule is to permit residential development, including 3-storey apartment buildings, and to encourage open space and daylight access.

1.2 Overview

The table below provides an overview of the outright and conditional approval uses in the RM-2 district, categorized by the minimum site area required, where applicable. Applicable density, form and placement regulations in section 3 of this schedule are cross-referenced in the third column.

| Minimum Site Area | Use | Density, Form and Placement Regulations |
|----------------------|---|---|
| | Multiple Dwelling | 3.1 |
| 550 m² | Seniors Supportive or Assisted Housing | 3.1 |
| | Rooming House | 3.1 |
| | Duplex | 3.2 |
| | Single Detached House or Single Detached House with Secondary Suite | 3.2 |
| | Other uses in section 2.1 of this schedule | 3.3 |

2 USE REGULATIONS

2.1 Outright and Conditional Approval Uses

All outright and conditional approval uses are subject to all other provisions of this by-law, including **Section 2**, **Section 10** and **Section 11**, and compliance with the regulations of this schedule including section **2.2**.

The uses identified in the table below as outright approval uses are permitted in this district and will be issued a permit.

The uses identified in the table below as conditional approval uses may be approved in this district by the Director of Planning, with or without conditions, if the Director of Planning considers:

- (a) the intent of this schedule and all applicable Council policies and guidelines; and
- (b) the submission of any advisory group, property owner or tenant.

Uses are listed under their general land use category. Applicable use-specific regulations in section 2.2 of this schedule are cross-referenced in the third column. Cross-references to applicable use-specific regulations are provided for information purposes only and do not form part of this by-law.

| ban Farm - Class A Corultural and Recreational Uses ub Cor | nroval | Jse-Specific Regulations |
|--|-----------|-----------------------------|
| ban Farm - Class A Cor ultural and Recreational Uses ub Cor | nditional | 2.2.1 |
| ultural and Recreational Uses Cor | nditional | 2.2.1 |
| ub Cor | | 2.2.1 |
| | | 2.2.1 |
| ommunity Centre or Neighbourhood House Cor | nditional | |
| | | |
| orary, in combination with Community Centre Cor | nditional | |
| rk or Playground Cor | nditional | |
| velling Uses | | |
| iplex O | utright | |
| xed-Use Residential Building Cor | nditional | 2.2.2, 2.2.5 |
| ultiple Conversion Dwelling, containing 2 dwelling units | utright | 2.2.3 |
| ultiple Conversion Dwelling, not permitted as an outright approval e and resulting from the conversion of a building existing as of Corne 18, 1956 | nditional | 2.2.4, 2.2.5 |
| ultiple Dwelling Cor | nditional | 2.2.5 |
| ooming House O | utright | |
| eniors Supportive or Assisted Housing Cor | nditional | |
| ngle Detached House O | utright | |
| ngle Detached House with Secondary Suite Cor | nditional | |
| stitutional Uses | | |
| nbulance Station Cor | nditional | |
| nild Day Care Facility Cor | nditional | |
| nurch Cor | nditional | |
| ommunity Care Facility - Class A O | utright | 2.2.6 |
| ommunity Care Facility - Class B Cor | nditional | |
| oup Residence Cor | nditional | |

| Use | Approval | Use-Specific Regulations |
|--|-------------|-----------------------------|
| Hospital | Conditional | |
| Public Authority Use, essential in this district | Conditional | |
| School - Elementary or Secondary | Conditional | |
| Social Service Centre | Conditional | |
| Parking Uses | | |
| Parking Area, ancillary to a principal use on an adjacent site | Conditional | |
| Retail Uses | | |
| Farmers' Market | Conditional | 2.2.7 |
| Neighbourhood Grocery Store | Conditional | |
| Public Bike Share | Conditional | |
| Service Uses | | |
| Bed and Breakfast Accommodation | Conditional | |
| Short Term Rental Accommodation | Conditional | |
| Utility and Communication Uses | | |
| Public Utility | Conditional | |
| uncategorized | | |
| Accessory Buildings, customarily ancillary to any use listed in this section 2.1 | Outright | 2.2.8 |
| Accessory Buildings, customarily ancillary to any use listed in this section 2.1 and not permitted as an outright approval use | Conditional | |
| Accessory Uses, customarily ancillary to any outright approval use listed in this section 2.1 | Outright | |
| Accessory Uses, customarily ancillary to any conditional approval use listed in this section 2.1 | Conditional | |
| Deposition or extraction of material, which alters the configuration of the land | Conditional | |

2.2 Use-Specific Regulations

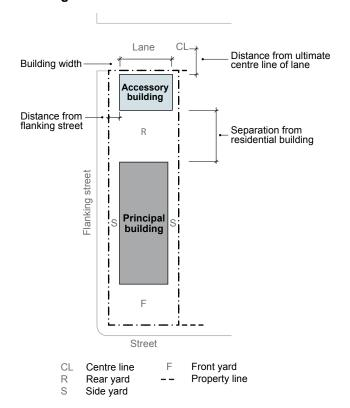
- 2.2.1 Club may be permitted if no commercial activities are carried on and the use does not adversely impact dwelling uses.
- 2.2.2 The only non-dwelling use permitted in a mixed-use residential building is neighbourhood grocery store.
- 2.2.3 Multiple conversion dwelling containing 2 dwelling units is permitted as an outright approval use if:
 - (a) there are no additions to the building;

- (b) no housekeeping or sleeping units are created; and
- (c) no development permit is issued until the requisite permits required by other by-laws that relate to design, construction and safety of buildings are issuable.
- 2.2.4 Multiple conversion dwelling that is not permitted as an outright approval use, resulting from the conversion of a building existing as of June 18, 1956, may be permitted as a conditional approval use if:
 - (a) the Director of Planning considers the quality and liveability of the resulting units, the suitability of the building for conversion in terms of age and size, and the impact of the conversion on adjacent properties and character of the area; and
 - (b) building additions resulting in a total floor space ratio greater than 0.60 are in keeping with the character of the building.
- 2.2.5 Development on any site consisting of 3 or more dwelling units that:
 - (a) requires the demolition, or change of use or occupancy of a rental housing unit on that site; or
 - (b) would have required such demolition, or change of use or occupancy had a person, during the 3 years preceding the date of application for a development permit, not demolished 1 or more rental housing units or changed their use or occupancy,

is subject to the Rental Housing Stock Official Development Plan.

- 2.2.6 Community care facility class A is subject to the regulations, variations and relaxations that apply to single detached house.
- 2.2.7 Farmers' market may be permitted if the Director of Planning considers the appropriateness of the use with respect to compatibility with nearby sites, parking, traffic, noise, hours of operation, size of facility and pedestrian amenity.
- 2.2.8 Accessory buildings customarily ancillary to any use listed in section 2.1 of this schedule are permitted as an outright approval use if:
 - (a) no accessory building exceeds 3.7 m in height measured to:
 - (i) the highest point of a flat roof,
 - (ii) the deck line of a mansard roof, or

Diagram: Building placement for accessory building



(iii) the mean height between the eaves and the ridge of a gable, hip or gambrel roof,

provided that no portion of an accessory building exceeds 4.6 m in building height;

- (b) all accessory buildings are located:
 - (i) in the rear yard,
 - (ii) at least 3.1 m from the ultimate centre line of any rear or flanking lane, and
 - (iii) at least the width of the required side yard from a flanking street;
- (c) the total floor area of all accessory buildings, measured to the extreme outer limits of the building, does not exceed 35% of the minimum rear yard required in this schedule, or 48 m², whichever is greater;
- (d) the combined building width for all accessory buildings does not exceed 67% of the width of the site at the rear property line; and
- (e) the separation distance from any residential building is at least 3.7 m.

3 DENSITY, FORM AND PLACEMENT REGULATIONS

This section contains density, form and placement regulations organized by use.

3.1 Multiple Dwelling, Seniors Supportive or Assisted Housing, and Rooming House

Multiple dwelling, seniors supportive or assisted housing, and rooming house are subject to the following regulations.

3.1.1 Density and Floor Area

- 3.1.1.1 The maximum floor space ratio is 0.75, except that the permitted floor space ratio may be increased:
 - (a) by an amount equal to 0.009 for each 1% or fraction of a percent that the site coverage is below 50%;
 - (b) where the site area exceeds 837 m² and the frontage of the site is at least 22.8 m, by an amount equal to 0.0015 multiplied by each 9.3 m² of site area over 837 m², provided this increase does not exceed 0.20; and
 - (c) where parking spaces are provided within the outermost walls of a building or underground, but in no case with the floor of the parking above the highest point of the finished grade around the building, by an amount equal to 0.15 multiplied by the ratio of the number of parking spaces provided that are completely undercover to the total number of required parking spaces.

3.1.2 Building Form and Placement

| | Regulations | RM-2 |
|---------|--------------------------|---------------------|
| 3.1.2.1 | Minimum site area | 550 m² |
| 3.1.2.2 | Maximum site area | 3000 m ² |
| 3.1.2.3 | Maximum building height | 10.7 m |
| 3.1.2.4 | Minimum front yard depth | 6.1 m |
| 3.1.2.5 | Minimum side yard width | 2.1 m |
| 3.1.2.6 | Minimum rear yard depth | 10.7 m |

Site Area

3.1.2.7 The Director of Planning may reduce the minimum site area to 500 m² if the lot was on record in the Land Title Office prior to September 7, 1965.

Building Height

3.1.2.8 The Director of Planning may increase the maximum building height to a height not exceeding 11.9 m.

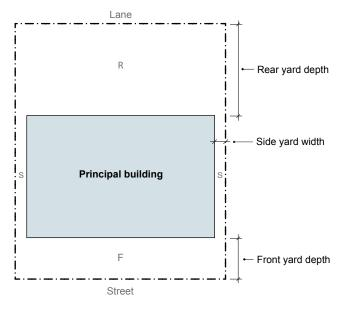
Side Yard

3.1.2.9 Despite the minimum side yard width in section 3.1.2.5 above, in the case of a corner site, the minimum width of an exterior side yard is 20% of the width of the site, except that it must not be less than 3.0 m in width and need not be more than 6.0 m in width.

Rear Yard

3.1.2.10 Despite the minimum rear yard depth in section **3.1.2.6** above, where the rear of the site abuts a lane, the required minimum rear yard depth will be decreased by the lane width between the rear property line and the ultimate centre line of the lane.

Diagram: Building placement for multiple dwelling, seniors supportive or assisted housing and rooming house



R Rear yard F Front yard S Side yard -- Property lin

City of Vancouver
Zoning and Development By-law

3.2 Duplex, Single Detached House, and Single Detached House with Secondary Suite

Duplex, single detached house, and single detached house with secondary suite are subject to the following regulations.

3.2.1 Density and Floor Area

3.2.1.1 The maximum floor space ratio is 0.60.

3.2.2 Building Form and Placement

| | Regulations | RM-2 |
|---------|---|-----------------------|
| 3.2.2.1 | Maximum building height | 10.7 m |
| 3.2.2.2 | Minimum front yard depth | 6.1 m |
| 3.2.2.3 | Minimum side yard width where the site width: | |
| | (a) does not exceed 15.0 m | 10% of the site width |
| | (b) exceeds 15.0 m | 1.5 m |
| 3.2.2.4 | Minimum rear yard depth | 10.7 m |

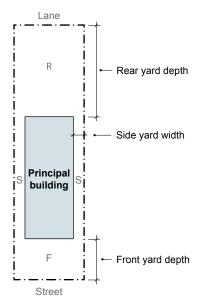
Building Height

3.2.2.5 The Director of Planning may increase the maximum building height to a height not exceeding 11.9 m.

Rear Yard

3.2.2.6 Despite the minimum rear yard depth in section 3.2.2.4 above, where the rear of the site abuts a lane, the required minimum rear yard depth will be decreased by the lane width between the rear property line and the ultimate centre line of the lane.

Diagram: Building placement for duplex, single detached house and single detached house with secondary suite



- Rear yard F Front yard Side yard -- Property line

3.3 Other Uses

Uses not regulated by sections 3.1 and 3.2 of this schedule are subject to the following regulations.

3.3.1 Density and Floor Area

- 3.3.1.1 The maximum floor space ratio is 0.75, except that the permitted floor space ratio may be increased:
 - (a) by adding an amount equal to 0.009 for each 1% or fraction of a percent that the site coverage is below 50%;
 - (b) where the site area exceeds 837 m² and the frontage of the site is at least 22.8 m, by adding an amount equal to 0.0015 multiplied by each 9.3 m² of the site area over 837 m², provided this increase does not exceed 0.20; and
 - (c) where parking spaces are provided within the outermost walls of a building or underground, but in no case with the floor of the parking above the highest point of the finished grade around the building, by adding an amount equal to 0.15 multiplied by the ratio of the number of parking spaces provided that are completely under cover to the total number of required parking spaces.

3.3.2 Building Form and Placement

| | Regulations | RM-2 |
|---------|--------------------------|--------|
| 3.3.2.1 | Maximum building height | 10.7 m |
| 3.3.2.2 | Minimum front yard depth | 6.1 m |
| 3.3.2.3 | Minimum side yard width | 2.1 m |
| 3.3.2.4 | Minimum rear yard depth | 10.7 m |

Building Height

3.3.2.5 The Director of Planning may increase the maximum building height to a height not exceeding 11.9 m.

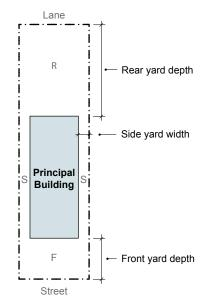
Side Yard

3.3.2.6 Despite the minimum side yard width in section 3.3.2.3 above, in the case of a corner site, the minimum width of an exterior side yard is 20% of the width of the site, except that it must not be less than 3.0 m in width and need not be more than 6.0 m in width.

Rear Yard

3.3.2.7 Despite the minimum rear yard depth in section 3.3.2.4 above, where the rear of the site abuts a lane, the required minimum rear yard depth will be decreased by the lane width between the rear property line and the ultimate centre line of the lane.

Diagram: Building placement for principal building



- Rear yard F Front yard
- Side yard -- Property line

4 GENERAL REGULATIONS

All uses in this district are subject to the following regulations.

4.1 Computation of Floor Area

4.1.1 Computation of floor area must include:

- (a) all floors having a minimum ceiling height of 1.2 m, including earthen floor, both above and below ground level, measured to the extreme outer limits of the building including accessory buildings; and
- (b) stairways, fire escapes, elevator shafts and other features that the Director of Planning considers similar to the foregoing, measured by their gross cross-sectional areas and included in the measurements for each floor at which they are located.

4.1.2 Computation of floor area must exclude:

- (a) balconies and decks, and any other appurtenances that the Director of Planning considers similar to the foregoing, provided that the total area of these exclusions does not exceed 12% of the permitted floor area for multiple dwellings and 8% of the permitted floor area for all other uses;
- (b) patios and roof decks, if the Director of Planning considers the impact on privacy and overlook;
- (c) floors or portion of floors used for off-street parking and loading, the taking on or discharging of passengers, bicycle storage, heating and mechanical equipment, or uses which in the opinion of the Director of Planning are similar to the foregoing, which are:
 - (i) at or below the base surface, provided that the maximum exclusion for a parking space does not exceed 7.3 m in length, or
 - (ii) above the base surface and where developed as off-street parking are located in an accessory building situated in the rear yard, provided that the maximum exclusion for a parking space does not exceed 7.3 m in length;
- (d) child day care facilities to a maximum floor area of 10% of the permitted floor area, if the Director of Planning is satisfied that there is a need for a child day care facility in the immediate neighbourhood;
- (e) areas of undeveloped floors that are located:
 - (i) above the highest storey or partial storey and to which there is no permanent means of access other than a hatch, or
 - (ii) adjacent to a storey or partial storey with a ceiling height of less than 1.2 m;
- (f) all residential storage area above or below base surface, except that if the residential storage area above base surface exceeds 3.7 m² per dwelling unit, there will be no exclusion for any of the residential storage area above base surface for that unit;
- (g) above grade floor area built as open to below, designed in combination with venting skylights, opening clerestory windows or other features that, in the opinion of the Director of Planning, reduce

- energy consumption or improve natural light and ventilation to a maximum exclusion of 1% of permitted floor area:
- (h) entries, porches and verandahs, and covered porches above the first storey if:
 - (i) the side facing the street or rear property line is open or protected by guards that do not exceed the required minimum height, and
 - (ii) the total area of these exclusions, when combined with the balcony and deck exclusions under section **4.1.2(a)** above, does not exceed 16% of the permitted floor area for multiple dwellings and 13% of the permitted floor area for all other uses; and
- (i) unconditioned floor areas with a ceiling height or height to the underside of joists of less than 2.0 m, located below the floors of entries, porches and verandahs complying with section 4.1.2(h) above, to which there is no access from the interior of the building.

4.2 Site Coverage

4.2.1 The maximum site coverage for any portion of the site used as parking area is 30%, except where the principal use of the site is a parking area.

4.3 Horizontal Angle of Daylight

- 4.3.1 Each habitable room must have at least 1 window on an exterior wall of a building.
- 4.3.2 For the purposes of section 4.3.1 above, habitable room means any room except a bathroom or kitchen.
- 4.3.3 Each exterior window must be located so that a plane or planes extending from the window and formed by an angle of 50 degrees, or 2 angles with a sum of 70 degrees, will encounter no obstruction over a distance of 24.0 m.
- 4.3.4 The plane or planes referred to in section **4.3.3** above must be measured horizontally from the centre of the bottom of each window.
- 4.3.5 An obstruction referred to in section 4.3.3 above means:
 - (a) any part of the same building excluding permitted projections; or
 - (b) the largest building permitted on any adjoining site.
- 4.3.6 The Director of Planning may vary the horizontal angle of daylight requirement if:
 - (a) the Director of Planning considers the intent of this schedule and all applicable Council policies and guidelines; and
 - (b) the minimum distance of unobstructed view is not less than 3.7 m.

RM-3

District Schedule

1 INTENT AND OVERVIEW

1.1 Intent

The intent of this schedule is to permit residential development, including high-rise apartment buildings, and to encourage open space and daylight access.

1.2 Overview

The table below provides an overview of the outright and conditional approval uses in the RM-3 district, categorized by the minimum site area required, where applicable. Applicable density, form and placement regulations in section 3 of this schedule are cross-referenced in the third column.

| Minimum Site Area | Use | Density, Form and Placement Regulations |
|----------------------|---|---|
| | Multiple Dwelling | 3.1 |
| 550 m ² | Seniors Supportive or Assisted Housing | 3.1 |
| | Rooming House | 3.3 |
| | Duplex | 3.2 |
| | Single Detached House or Single Detached House with Secondary Suite | 3.2 |
| | Other uses in section 2.1 of this schedule | 3.3 |

2 USE REGULATIONS

2.1 Outright and Conditional Approval Uses

All outright and conditional approval uses are subject to all other provisions of this by-law, including **Section 2**, **Section 10** and **Section 11**, and compliance with the regulations of this schedule including section **2.2**.

The uses identified in the table below as outright approval uses are permitted in this district and will be issued a permit.

The uses identified in the table below as conditional approval uses may be approved in this district by the Director of Planning or Development Permit Board, with or without conditions, if the Director of Planning or Development Permit Board considers:

- (a) the intent of this schedule and all applicable Council policies and guidelines; and
- (b) the submission of any advisory group, property owner or tenant.

Uses are listed under their general land use category. Applicable use-specific regulations in section 2.2 of this schedule are cross-referenced in the third column. Cross-references to applicable use-specific regulations are provided for information purposes only and do not form part of this by-law.

| Use | Approval | Use-Specific Regulations |
|--|-------------|--------------------------|
| Agricultural Uses | | |
| Urban Farm - Class A | Conditional | |
| Cultural and Recreational Uses | | |
| Club | Conditional | 2.2.1 |
| Community Centre or Neighbourhood House | Conditional | |
| Library, in combination with Community Centre | Conditional | |
| Park or Playground | Conditional | |
| Dwelling Uses | | |
| Duplex | Outright | |
| Mixed-Use Residential Building | Conditional | 2.2.2, 2.2.5 |
| Multiple Conversion Dwelling, containing 2 dwelling units | Outright | 2.2.3 |
| Multiple Conversion Dwelling, not permitted as an outright approval use and resulting from the conversion of a building existing as of June 18, 1956 | Conditional | 2.2.4, 2.2.5 |
| Multiple Dwelling | Conditional | 2.2.5 |
| Rooming House | Outright | |
| Seniors Supportive or Assisted Housing | Conditional | |
| Single Detached House | Outright | |
| Single Detached House with Secondary Suite | Conditional | |
| Institutional Uses | | |
| Ambulance Station | Conditional | |
| Child Day Care Facility | Conditional | |
| Church | Conditional | |
| Community Care Facility - Class A | Outright | 2.2.6 |
| Community Care Facility - Class B | Conditional | |
| Group Residence | Conditional | |

| Use | Approval | Use-Specific Regulations |
|--|-------------|-----------------------------|
| Hospital | Conditional | |
| Public Authority Use, essential in this district | Conditional | |
| School - Elementary or Secondary | Conditional | |
| Social Service Centre | Conditional | |
| Parking Uses | | |
| Parking Area, ancillary to a principal use on an adjacent site | Conditional | |
| Retail Uses | | |
| Farmers' Market | Conditional | 2.2.7 |
| Neighbourhood Grocery Store | Conditional | |
| Public Bike Share | Conditional | |
| Service Uses | | |
| Bed and Breakfast Accommodation | Conditional | |
| Short Term Rental Accommodation | Conditional | |
| Utility and Communication Uses | | |
| Public Utility | Conditional | |
| uncategorized | | |
| Accessory Buildings, customarily ancillary to any use listed in this section 2.1 | Outright | 2.2.8 |
| Accessory Buildings, customarily ancillary to any use listed in this section 2.1 and not permitted as an outright approval use | Conditional | |
| Accessory Uses, customarily ancillary to any outright approval use listed in this section 2.1 | Outright | |
| Accessory Uses, customarily ancillary to any conditional approval use listed in this section 2.1 | Conditional | |
| Deposition or extraction of material, which alters the configuration of the land | Conditional | |

2.2 Use-Specific Regulations

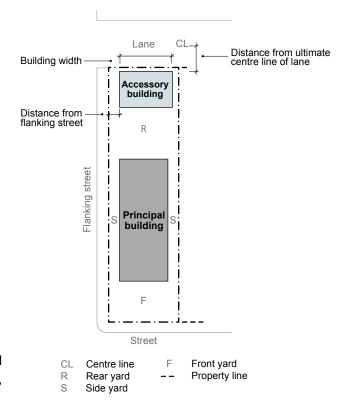
- 2.2.1 Club may be permitted if no commercial activities are carried on and the use does not adversely impact dwelling uses.
- 2.2.2 The only non-dwelling use permitted in a mixed-use residential building is neighbourhood grocery store.
- 2.2.3 Multiple conversion dwelling containing 2 dwelling units is permitted as an outright approval use if:
 - (a) there are no additions to the building;

- (b) no housekeeping or sleeping units are created; and
- (c) no development permit is issued until the requisite permits required by other by-laws that relate to design, construction and safety of buildings are issuable.
- 2.2.4 Multiple conversion dwelling that is not permitted as an outright approval use, resulting from the conversion of a building existing as of June 18, 1956, may be permitted as a conditional approval use if:
 - (a) the Director of Planning considers the quality and liveability of the resulting units, the suitability of the building for conversion in terms of age and size, and the impact of the conversion on adjacent properties and the character of the area; and
 - (b) building additions resulting in a total floor space ratio greater than 0.60 are in keeping with the character of the building.
- 2.2.5 Development on any site consisting of 3 or more dwelling units that:
 - (a) requires the demolition, or change of use or occupancy of a rental housing unit on that site; or
 - (b) would have required such demolition, or change of use or occupancy had a person, during the 3 years preceding the date of application for a development permit, not demolished 1 or more rental housing units or changed their use or occupancy,

is subject to the Rental Housing Stock Official Development Plan.

- 2.2.6 Community care facility class A is subject to the regulations, variations and relaxations that apply to single detached house.
- 2.2.7 Farmers' market may be permitted if the Director of Planning considers the appropriateness of the use with respect to compatibility with nearby sites, parking, traffic, noise, hours of operation, size of facility and pedestrian amenity.
- 2.2.8 Accessory buildings customarily ancillary to any use listed in section 2.1 of this schedule are permitted as an outright approval use if:
 - (a) no accessory building exceeds 3.7 m in height measured to:
 - (i) the highest point of a flat roof,
 - (ii) the deck line of a mansard roof, or
 - (iii) the mean height between the eaves and the ridge of a gable, hip or gambrel roof,

Diagram: Building placement for accessory building



provided that no portion of an accessory building exceeds 4.6 m in building height;

- (b) all accessory buildings are located:
 - (i) in the rear yard,
 - (ii) at least 3.1 m from the ultimate centre line of any rear or flanking lane, and
 - (iii) no less than the width of the required side yard from a flanking street;
- (c) the total floor area of all accessory buildings, measured to the extreme outer limits of the building, does not exceed 35% of the minimum rear yard required in this schedule, or 48 m², whichever is greater; and
- (d) the combined building width for all accessory buildings does not exceed 67% of the width of the site at the rear property line.

3 DENSITY, FORM AND PLACEMENT REGULATIONS

This section contains density, form and placement regulations organized by use.

3.1 Multiple Dwelling and Seniors Supportive or Assisted Housing

Multiple dwelling and seniors supportive or assisted housing are subject to the following regulations.

3.1.1 Density and Floor Area

- 3.1.1.1 The maximum floor space ratio is 1.00, except that the floor space ratio may be increased:
 - (a) by an amount equal to 0.012 for each 1% or fraction of a percent that the site coverage is below 50%;
 - (b) where the site area exceeds 837 m² and the frontage of the site is at least 22.8 m, by an amount equal to 0.002 multiplied by each 9.3 m² of site area over 837 m², provided this increase does not exceed 0.25; and
 - (c) where parking spaces are provided within the outermost walls of a building or underground, but in no case with the floor of the parking area above the highest point of the finished grade around the building, by an amount equal to 0.20 multiplied by the ratio of the number of parking spaces provided that are completely undercover to the total number of required parking spaces, but in no case may this increase exceed a figure of 0.20.

3.1.2 Building Form and Placement

| | Regulations | RM-3 |
|---------|--------------------------|--------|
| 3.1.2.1 | Minimum site area | 550 m² |
| 3.1.2.2 | Maximum building height | 36.6 m |
| 3.1.2.3 | Minimum front yard depth | 6.1 m |
| 3.1.2.4 | Minimum side yard width | 2.1 m |
| 3.1.2.5 | Minimum rear yard depth | 10.7 m |

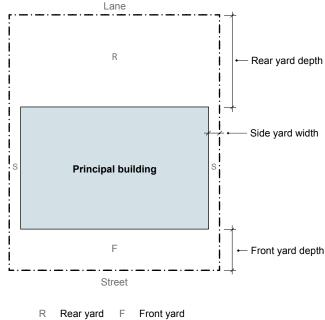
Site Area

- 3.1.2.6 The Director of Planning may reduce the minimum site area:
 - (a) to 500 m² if the lot was on record in the Land Title Office prior to September 7, 1965; or
 - (b) for multiple dwelling if the Director of Planning considers the development site to consist of locked in lots and provided the Director of Planning first considers the intent of this schedule and all applicable Council policies and guidelines.

Building Height and Vertical Angle of Daylight

- 3.1.2.7 Despite the maximum building height in section 3.1.2.2 above, where any portion or portions of a building exceed a height of 10.7 m, the maximum width of any such portion or portions combined must not exceed an amount equal to 25% of the sum of the average depth plus the average width of the site.
- 3.1.2.8 For the purposes of section 3.1.2.7 above, where the development includes a building with 2 or more towers, the site may be interpreted as 2 or more sites, provided the area of each site is at least 2,300 m² and each portion of the building that is over 10.7 m in height is at least 24.0 m from any other portion of the building that is over 10.7 m in height.
- 3.1.2.9 No portion of a building that exceeds 10.7 m in height may project above lines extending over the site at right angles from:

Diagram: Building placement for multiple dwelling and seniors supportive or assisted housing



- R Rear yard F Front yard S Side yard -- Property line
- (a) all points along the ultimate centre line of any street in front of the site and inclined at an average angle of 25 degrees to the horizontal;
- (b) all points along the rear boundary line of the site or the ultimate centre line of the lane where one has been dedicated, and inclined at an average angle of 25 degrees to the horizontal;
- (c) all points along any interior side boundary of the site at ground level and inclined at an average angle of 30 degrees to the horizontal; and
- (d) in the case of a corner site, all points along the ultimate centre line of the flanking street or lane and inclined at an average angle of 25 degrees to the horizontal.
- 3.1.2.10 For the purpose of computing the average angles of daylight on each side of the site, each angle will be multiplied by the width of the applicable portion of the building or site over which such angle applies, and the sum of these products will be divided by the total width of the corresponding site boundary.

Side Yard

3.1.2.11 Despite the minimum side yard width in section **3.1.2.4** above, in the case of a corner site, the minimum width of an exterior side yard is 20% of the width of the site, plus 0.3 m for every 1.5 m or fraction thereof by which a building exceeds 12.2 m in height, except that it must not be less than 3.0 m in width and need not be more than 6.0 m in width.

Rear Yard

- 3.1.2.12 Despite the minimum rear yard depth in section 3.1.2.5 above:
 - (a) where the rear of the site abuts a lane, the required minimum rear yard depth will be decreased by the lane width between the rear property line and the ultimate centre line of the lane;
 - (b) where the principal building or any portion thereof abutting the rear yard is 9.1 m or less in width and is located 7.6 m or more from an adjoining site, it may extend up to 3.0 m into the required rear yard; and
 - (c) where the principal building or any portion thereof abutting the rear yard is 15.3 m or less in width and is located 7.6 m or more from an adjoining site, and where the average distance from the building to the rear property line is 10.7 m, the building or that portion thereof may extend up to 3.0 m into the required rear yard.

3.2 Duplex, Single Detached House, and Single Detached House with Secondary Suite

Duplex, single detached house, and single detached house with secondary suite are subject to the following regulations.

3.2.1 Density and Floor Area

3.2.1.1 The maximum floor space ratio is 0.60.

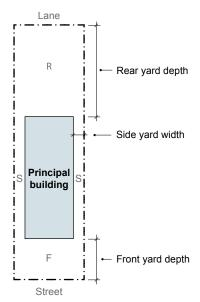
3.2.2 Building Form and Placement

| | Regulations | RM-3 |
|---------|---|-----------------------|
| 3.2.2.1 | Maximum building height | 10.7 m |
| 3.2.2.2 | Minimum front yard depth | 6.1 m |
| 3.2.2.3 | Minimum side yard width where the site width: | |
| | (a) does not exceed 15.0 m | 10% of the site width |
| | (b) exceeds 15.0 m | 1.5 m |
| 3.2.2.4 | Minimum rear yard depth | 10.7 m |

Rear Yard

- 3.2.2.5 Despite the minimum rear yard depth in section **3.2.2.4** above:
 - (a) where the rear of the site abuts a lane, the required minimum rear yard depth will be decreased by the lane width between the rear property line and the ultimate centre line of the lane; and
 - (b) where the principal building or any portion thereof abutting the rear yard is 9.1 m or less in width and is located 7.6 m or more from an adjoining site, it may extend up to 3.0 m into the required rear yard.

Diagram: Building placement for duplex, single detached house, and single detached house with secondary suite



- Rear yard F Front yard Side yard -- Property line

3.3 Other Uses

Uses not regulated by sections 3.1 and 3.2 of this schedule are subject to the following regulations.

3.3.1 Density and Floor Area

- 3.3.1.1 The maximum floor space ratio is 1.00, except that the floor space ratio may be increased:
 - (a) by an amount equal to 0.012 for each 1% or fraction of a percent that the site coverage is below 50%;
 - (b) where the site area exceeds 837 m² and the frontage of the site is at least 22.8 m, by an amount equal to 0.002 multiplied by each 9.3 m² of site area over 837 m², provided this increase does not exceed 0.25; and
 - (c) where parking spaces are provided within the outermost walls of a building or underground, but in no case with the floor of the parking area above the highest point of the finished grade around the building, by an amount equal to 0.20 multiplied by the ratio of the number of parking spaces provided that are completely undercover to the total number of required parking spaces, but in no case may this increase exceed a figure of 0.20.

3.3.2 Building Form and Placement

| | Regulations | RM-3 |
|---------|-------------------------------------|--------|
| 3.3.2.1 | Minimum site area for rooming house | 550 m² |
| 3.3.2.2 | Maximum building height | 36.6 m |
| 3.3.2.3 | Minimum front yard depth | 6.1 m |
| 3.3.2.4 | Minimum side yard width | 2.1 m |
| 3.3.2.5 | Minimum rear yard depth | 10.7 m |

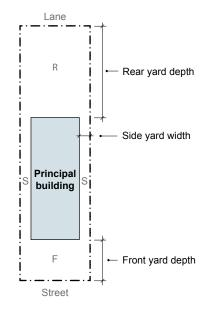
Site Area

- 3.3.2.6 The Director of Planning may reduce the minimum site area for rooming house:
 - (a) to 500 m² if the lot was on record in the Land Title Office prior to September 7, 1965; or
 - (b) if the Director of Planning considers the development site to consist of locked in lots and provided the Director of Planning first considers the intent of this schedule and all applicable Council policies and guidelines.

Building Height and Vertical Angle of Daylight

- 3.3.2.7 Despite the maximum building height in section 3.3.2.2 above, where any portion or portions of a building exceed a height of 10.7 m, the maximum width of any such portion or portions combined must not exceed an amount equal to 25% of the sum of the average depth plus the average width of the site.
- 3.3.2.8 For the purposes of section 3.3.2.7 above, where the development includes a building with 2 or more towers, the site may be interpreted as 2 or more sites, provided the area of each site is at least 2,300 m² and each portion of the building that is over 10.7 m in height is at least 24.0 m from another portion of the building that is over 10.7 m in height.
- 3.3.2.9 No portion of a building that exceeds
 10.7 m in height may project above lines
 extending over the site at right angles from:

Diagram: Building placement for principal building



- R Rear yard F Front yard S Side yard -- Property line
- (a) all points along the ultimate centre line of any street in front of the site and inclined at an average angle of 25 degrees to the horizontal;
- (b) all points along the rear boundary line of the site or the ultimate centre line of the lane where one has been dedicated, and inclined at an average angle of 25 degrees to the horizontal;
- (c) all points along any interior side boundary of the site at ground level and inclined at an average angle of 30 degrees to the horizontal; and
- (d) in the case of a corner site, all points along the ultimate centre line of the flanking street or lane and inclined at an average angle of 25 degrees to the horizontal.
- 3.3.2.10 For the purpose of computing the average angles of daylight on each side of the site, each angle will be multiplied by the width of the applicable portion of the building or site over which such angle applies, and the sum of these products will be divided by the total width of the corresponding site boundary.

Side Yard

3.3.2.11 Despite the minimum side yard width in section **3.3.2.4** above, in the case of a corner site, the minimum width of an exterior side yard is 20% of the width of the site, plus 0.3 m for every 1.5 m or fraction thereof by which a building exceeds 12.2 m in height, except that it must not be less than 3.0 m in width and need not be more than 6.0 m in width.

Rear Yard

- 3.3.2.12 Despite the minimum rear year depth in section 3.3.2.5 above:
 - (a) where the rear of the site abuts a lane, the required minimum rear yard depth will be decreased by the lane width between the rear property line and the ultimate centre line of the lane;
 - (b) where the principal building or any portion thereof abutting the rear yard is 9.1 m or less in width and is located 7.6 m or more from an adjoining site, it may extend up to 3.0 m into the required rear yard; and
 - (c) where the principal building or any portion thereof abutting the rear yard is 15.3 m or less in width and is located 7.6 m or more from an adjoining site, and where the average distance from the building to the rear property line is 10.7 m, the building or that portion thereof may extend up to 3.0 m into the required rear yard.

4 GENERAL REGULATIONS

All uses in this district are subject to the following regulations.

4.1 Computation of Floor Area

4.1.1 Computation of floor area must include:

- (a) all floors having a minimum ceiling height of 1.2 m, including earthen floor, measured to the extreme outer limits of the building including accessory buildings; and
- (b) stairways, fire escapes, elevator shafts and other features that the Director of Planning considers similar to the foregoing, measured by their gross cross-sectional areas and included in the measurements for each floor at which they are located.

4.1.2 Computation of floor area must exclude:

- (a) balconies and decks, and any other appurtenances that the Director of Planning considers similar to the foregoing, provided that the total area of these exclusions does not exceed 8% of the permitted floor area:
- (b) patios and roof decks, if the Director of Planning considers the impact on privacy and overlook;
- (c) floors or portions of floors used for off-street parking and loading, the taking on or discharging of passengers, bicycle storage, heating and mechanical equipment, or uses that the Director of Planning considers similar to the foregoing, which are:
 - (i) at or below the base surface, provided that the maximum exclusion for a parking space does not exceed 7.3 m in length, or
 - (ii) above the base surface and where developed as off-street parking are located in an accessory building situated in the rear yard, provided that the maximum exclusion for a parking space does not exceed 7.3 m in length;
- (d) child day care facilities to a maximum floor area of 10% of the total permitted floor area, if the
 Director of Planning is satisfied that there is a need for a child day care facility in the immediate
 neighbourhood;
- (e) areas of undeveloped floors that are located:
 - (i) above the highest storey or partial storey, and to which there is no permanent means of access other than a hatch, or
 - (ii) adjacent to a storey or partial storey with a ceiling height of less than 1.2 m;
- (f) all residential storage area above or below base surface, except that if residential storage area above base surface exceeds 3.7 m² per dwelling unit, there will be no exclusion for any of the residential storage area above base surface for that unit;
- (g) above grade floor area built as open to below, designed in combination with venting skylights, opening clerestory windows or other similar features that, in the opinion of the Director of Planning,

- reduce energy consumption or improve natural light and ventilation to a maximum exclusion of 1% of permitted floor area:
- (h) entries, porches and verandahs, and covered porches above the first storey if:
 - (i) the side facing the street or rear property line is open or protected by guards that do not exceed the required minimum height, and
 - (ii) the total area of these exclusions, when combined with the balcony and deck exclusions under section **4.1.2(a)** above, does not exceed 13% of the permitted floor area; and
- (i) unconditioned floor areas with a ceiling height or height to the underside of joists of less than 2.0 m, located below the floors of entries, porches and verandahs complying with section 4.1.2(h) above, to which there is no access from the interior of the building.
- 4.1.3 The Director of Planning may permit enclosed residential balconies to be excluded in the computation of floor space ratio, provided that the Director of Planning considers all applicable Council policies and guidelines and approves the design of any balcony enclosure, except that:
 - (a) the total area of all open and enclosed balcony or deck exclusions may not exceed 8% of the residential floor area being provided; and
 - (b) no more than 50% of the excluded balcony floor area may be enclosed.

4.2 Site Coverage

4.2.1 The maximum site coverage for any portion of the site used as parking area is 30%, except where the principal use of the site is a parking area.

4.3 Horizontal Angle of Daylight

- 4.3.1 Each habitable room must have at least 1 window on an exterior wall of a building.
- 4.3.2 For the purposes of section 4.3.1 above, habitable room means any room except a bathroom or kitchen.
- 4.3.3 Each exterior window must be located so that a plane or planes extending from the window and formed by an angle of 50 degrees, or 2 angles with a sum of 70 degrees, will encounter no obstruction over a distance of 24.0 m.
- 4.3.4 The plane or planes referred to in section **4.3.3** above must be measured horizontally from the centre of the bottom of each window.
- 4.3.5 An obstruction referred to in section 4.3.3 above means:
 - (a) any part of the same building excluding permitted projections; or
 - (b) the largest building permitted on any adjoining site.

- 4.3.6 The Director of Planning may vary the horizontal angle of daylight requirement if:
 - (a) the Director of Planning considers the intent of this schedules and all applicable Council policies and guidelines; and
 - (b) the minimum distance of unobstructed view is at least 3.7 m.

RM-3A

District Schedule

1 INTENT AND OVERVIEW

1.1 Intent

The intent of this schedule is to permit residential development, including 3-storey apartments and 6-storey social housing apartments, and to encourage open space and daylight access.

Without limitation, applicable Council policies and guidelines for consideration include the RM-3A, RM-4, and RM-4N Guidelines for Social Housing.

1.2 Overview

The table below provides an overview of the outright and conditional uses in the RM-3A district, categorized by the minimum site area required, where applicable. Applicable density, form and placement regulations in section 3 of this schedule are cross-referenced in the third column.

| Minimum Site Area | Use | Density, Form and Placement Regulations |
|----------------------|--|---|
| | Mixed-Use Residential Building that includes a Child Day Care Facility | 3.1 |
| 550 m ² | Multiple Dwelling | 3.1 |
| | Seniors Supportive or Assisted Housing | 3.3 |
| | Rooming House | 3.4 |
| | Duplex | 3.2 |
| | Single Detached House and Single Detached House with Secondary Suite | 3.2 |
| | Other uses in section 2.1 of this schedule | 3.4 |

2 USE REGULATIONS

2.1 Outright and Conditional Approval Uses

All outright and conditional approval uses are subject to all other provisions of this by-law, including **Section 2**, **Section 10** and **Section 11**, and compliance with the regulations of this schedule including section **2.2**.

The uses identified in the table below as outright approval uses are permitted in this district and will be issued a permit.

The uses identified in the table below as conditional approval uses may be approved in this district by the Director of Planning, with or without conditions, if the Director of Planning considers:

- (a) the intent of this schedule and all applicable Council policies and guidelines; and
- (b) the submission of any advisory group, property owner or tenant.

Uses are listed under their general land use category. Applicable use-specific regulations in section 2.2 of this schedule are cross-referenced in the third column. Cross-references to applicable use-specific regulations are provided for information purposes only and do not form part of this by-law.

| Use | Approval | Use-Specific Regulations |
|--|-------------|-----------------------------|
| Agricultural Uses | | |
| Urban Farm - Class A | Conditional | |
| Cultural and Recreational Uses | | |
| Club | Conditional | 2.2.1 |
| Community Centre or Neighbourhood House | Conditional | |
| Library, in combination with Community Centre | Conditional | |
| Park or Playground | Conditional | |
| Dwelling Uses | | |
| Duplex | Outright | |
| Micro Dwelling | Conditional | |
| Mixed-Use Residential Building | Conditional | 2.2.2, 2.2.3 |
| Multiple Conversion Dwelling, containing 2 dwelling units | Outright | 2.2.4 |
| Multiple Conversion Dwelling, not permitted as an outright approval use and resulting from the conversion of a building existing as of June 18, 1956 | Conditional | 2.2.3, 2.2.5 |
| Multiple Dwelling | Conditional | 2.2.3 |
| Rooming House | Outright | |
| Seniors Supportive or Assisted Housing | Conditional | |
| Single Detached House | Outright | |

| Use | Approval | Use-Specific Regulations |
|--|-------------|--------------------------|
| Single Detached House with Secondary Suite | Conditional | |
| Institutional Uses | | |
| Ambulance Station | Conditional | |
| Child Day Care Facility | Conditional | |
| Church | Conditional | |
| Community Care Facility - Class A | Outright | 2.2.6 |
| Community Care Facility - Class B | Conditional | |
| Group Residence | Conditional | |
| Hospital | Conditional | |
| Public Authority Use, essential in this district | Conditional | |
| School - Elementary or Secondary | Conditional | |
| Social Service Centre | Conditional | |
| Parking Uses | | |
| Parking Area, ancillary to a principal use on an adjacent site | Conditional | |
| Retail Uses | | |
| Farmers' Market | Conditional | 2.2.7 |
| Neighbourhood Grocery Store | Conditional | |
| Public Bike Share | Conditional | |
| Service Uses | | |
| Bed and Breakfast Accommodation | Conditional | |
| Short Term Rental Accommodation | Conditional | |
| Utility and Communication Uses | | |
| Public Utility | Conditional | |
| uncategorized | | |
| Accessory Buildings, customarily ancillary to any use listed in this section 2.1 | Outright | 2.2.8 |
| Accessory Buildings, customarily ancillary to any use listed in this section 2.1 and not permitted as an outright approval use | Conditional | |
| Accessory Uses, customarily ancillary to any outright approval use listed in this section 2.1 | Outright | |
| Accessory Uses, customarily ancillary to any conditional approval use listed in this section 2.1 | Conditional | |
| Deposition or extraction of material, which alters the configuration of the land | Conditional | |

2.2 Use-Specific Regulations

- 2.2.1 Club may be permitted if no commercial activities are carried on and the use does not adversely impact dwelling uses.
- 2.2.2 The only non-dwelling uses permitted in a mixed-use residential building are:
 - (a) child day care facility, provided that all residential floor area is developed as social housing; and
 - (b) neighbourhood grocery store.
- 2.2.3 Development on any site consisting of 3 or more dwelling units that:
 - (a) requires the demolition, or change of use or occupancy of a rental housing unit on that site; or
 - (b) would have required such demolition, or change of use or occupancy had a person, during the 3 years preceding the date of application for a development permit, not demolished 1 or more rental housing units or changed their use or occupancy,

is subject to the Rental Housing Stock Official Development Plan.

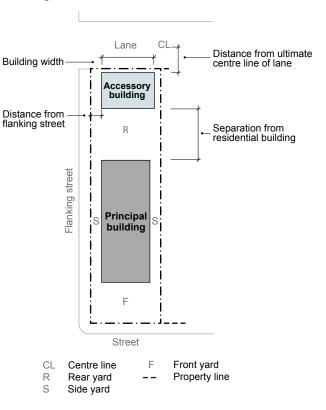
- 2.2.4 Multiple conversion dwelling containing 2 dwelling units is permitted as an outright approval use if:
 - (a) there are no additions to the building;
 - (b) no housekeeping or sleeping units are created; and
 - (c) no development permit is issued until the requisite permits required by other by-laws that relate to design, construction and safety of buildings are issuable.
- 2.2.5 Multiple conversion dwelling that is not permitted as an outright approval use, resulting from the conversion of a building existing as of June 18, 1956, may be permitted as a conditional approval use if:
 - (a) the Director of Planning considers the quality and liveability of the resulting units, the suitability of the building for conversion in terms of age and size, and the impact of the conversion on adjacent properties and the character of the area; and
 - (b) building additions resulting in a total floor space ratio greater than 0.6 are in keeping with the character of the building.
- 2.2.6 Community care facility class A is subject to the regulations, variations, and relaxations that apply to single detached house.
- 2.2.7 Farmers' market may be permitted if the Director of Planning considers the appropriateness of the use with respect to compatibility with nearby sites, parking, traffic, noise, hours of operation, size of facility and pedestrian amenity.

- 2.2.8 Accessory buildings customarily ancillary to any use listed in section 2.1 of this schedule are permitted as an outright approval use if:
 - (a) no accessory building exceeds 3.7 m in height measured to:
 - (i) the highest point of a flat roof,
 - (ii) the deck line of a mansard roof, or
 - (iii) the mean height between the eaves and the ridge of a gable, hip or gambrel roof,

provided that no portion of an accessory building exceeds 4.6 m in building height;

- (b) all accessory buildings are located:
 - (i) in the rear yard,
 - (ii) at least 3.1 m from the ultimate centre line of any rear or flanking lane, and
 - (iii) at least the width of the required side yard from a flanking street;

Diagram: Building placement for accessory building



- (c) the total floor area of all accessory buildings, measured to the extreme outer limits of the building, does not exceed 35% of the minimum rear yard required in this schedule, or 48 m², whichever is greater;
- (d) the combined building width for all accessory buildings does not exceed 67% of the width of the site at the rear property line; and
- (e) the separation from any residential building is at least 3.7 m.

3 DENSITY, FORM AND PLACEMENT REGULATIONS

This section contains density, form and placement regulations organized by use.

3.1 Mixed-Use Residential Building that Includes a Child Day Care Facility, and Multiple Dwelling

Mixed-use residential building that includes a child day care facility and multiple dwelling are subject to the following regulations.

3.1.1 Density and Floor Area

- 3.1.1.1 The maximum floor space ratio is 1.00, except that:
 - (a) the floor space ratio may be increased:
 - (i) by an amount equal to 0.012 for each 1% or fraction of a percent that the site coverage is below 50%.
 - (ii) where the site area exceeds 837 m² and the frontage of the site is at least 22.8 m, by an amount equal to 0.002 multiplied by each 9.3 m² of site area over 837 m², provided this increase does not exceed 0.25, and
 - (iii) where parking spaces are provided within the outermost walls of a building or underground, but in no case with the floor of the parking area above the highest point of the finished grade around the building, by an amount equal to 0.20 multiplied by the ratio of the number of parking spaces provided that are completely undercover to the total number of required parking spaces, but in no case may this increase exceed a figure of 0.20; or
 - (b) the Director of Planning or Development Permit Board may increase the permitted floor space ratio to a maximum of 3.00 where 100% of the residential floor area is developed as social housing and the Director of Planning or Development Permit Board considers the intent of this schedule, all applicable Council policies and guidelines, and the submission of any advisory group, property owner or tenant.

3.1.2 Building Form and Placement

| | Regulations | RM-3A |
|---------|--------------------------|--------|
| 3.1.2.1 | Minimum site area | 550 m² |
| 3.1.2.2 | Maximum building height | 10.7 m |
| 3.1.2.3 | Minimum front yard depth | 6.1 m |
| 3.1.2.4 | Minimum side yard width | 2.1 m |
| 3.1.2.5 | Minimum rear yard depth | 10.7 m |

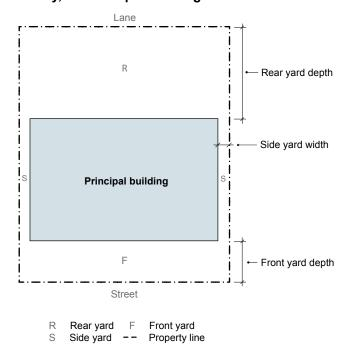
Site Area

- 3.1.2.6 The Director of Planning may decrease the minimum site area:
 - (a) to 500 m² if the lot was on record in the Land Title Office prior to September 7, 1965; or
 - (b) if the Director of Planning considers the development site to consist of locked in lots and provided the Director of Planning considers the intent of this schedule and all applicable Council policies and guidelines.

Side Yard

3.1.2.7 Despite the minimum side yard width in section 3.1.2.4 above, in the case of a corner site, the minimum width of an exterior side yard is 20% of the width of the site, except that it must not be less than 3.0 m in width and need not be more than 6.0 m in width.

Diagram: Building placement for mixed-use residential building that includes a child day care facility, and multiple dwelling



3.1.2.8 Where 100% of the residential floor area is developed as social housing, the Director of Planning or Development Permit Board may decrease the minimum side yard width if the Director of Planning or Development Permit Board considers the intent of this schedule and all applicable Council policies and guidelines, and the submission of any advisory group, property owner or tenant.

Rear Yard

- 3.1.2.9 Despite the minimum rear yard depth in section 3.1.2.5 above:
 - (a) where the rear of the site abuts a lane, the required minimum rear yard depth will be decreased by the lane width between the rear property line and the ultimate centre line of the lane;
 - (b) where the principal building or any portion thereof abutting the rear yard is 9.1 m or less in width and is located 7.6 m or more from an adjoining site, it may extend up to 3.0 m into the required rear yard; and
 - (c) where the principal building or any portion thereof abutting the rear yard is 15.3 m or less in width and is located 7.6 m or more from an adjoining site, and where the average distance from the building to the rear property line is 10.7 m, the building or that portion thereof may extend up to 3.0 m into the required rear yard.
- 3.1.2.10 Where 100% of the residential floor area is developed as social housing, the Director of Planning or Development Permit Board may reduce the minimum rear yard depth if the Director of Planning or



Development Permit Board considers the intent of this schedule and all applicable Council policies and guidelines, and the submission of any advisory group, property owner or tenant.

Discretion to Vary Other Regulations

- 3.1.2.11 Where 100% of the residential floor area is developed as social housing, and if the Director of Planning or Development Permit Board considers the intent of this schedule and all applicable Council policies and guidelines, and the submission of any advisory group, property owner or tenant, the Director of Planning or Development Permit Board may vary:
 - (a) the maximum building height to a height not exceeding 19.9 m; and
 - (b) the minimum front yard depth.

3.2 Duplex, Single Detached House, and Single Detached House with Secondary Suite

Duplex, single detached house, and single detached house with secondary suite are subject to the following regulations.

3.2.1 Density and Floor Area

3.2.1.1 The maximum floor space ratio is 0.60.

3.2.2 Building Form and Placement

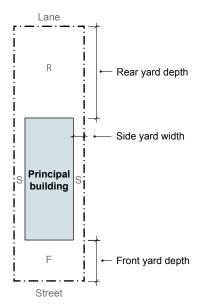
| | Regulations | RM-3A |
|---------|---|-----------------------|
| 3.2.2.1 | Maximum building height | 10.7 m |
| 3.2.2.2 | Minimum front yard depth | 6.1 m |
| 3.2.2.3 | Minimum side yard width where the side width: | |
| | (a) does not exceed 15.0 m | 10% of the site width |
| | (b) exceeds 15.0 m | 1.5 m |
| 3.2.2.4 | Minimum rear yard depth | 10.7 m |

Rear Yard

- 3.2.2.5 Despite the minimum rear yard depth in section **3.2.2.4** above:
 - (a) where the rear of the site abuts a lane, the required minimum rear yard depth will be decreased by the lane width between the rear property line and the ultimate centre line of the lane; and
 - (b) where the principal building or any portion thereof abutting the rear yard is 9.1 m or less in width and is located 7.6 m or more from an adjoining site, it may extend up to 3.0 m into the required rear yard.



Diagram: Building placement for duplex, single detached house and single detached house with secondary suite



- Rear yard F Front yard Side yard -- Property line

3.3 Seniors Supportive or Assisted Housing

Seniors supportive or assisted housing is subject to the following regulations.

3.3.1 Density and Floor Area

- 3.3.1.1 The maximum floor space ratio is 1.00, except that the floor space ratio may be increased:
 - (a) by an amount equal to 0.012 for each 1% or fraction of a percent that the site coverage is below 50%;
 - (b) where the site area exceeds 837 m² and the frontage of the site is at least 22.8 m, by an amount equal to 0.002 multiplied by each 9.3 m² of site area over 837 m², provided this increase does not exceed 0.25; and
 - (c) where parking spaces are provided within the outermost walls of a building or underground, but in no case with the floor of the parking area above the highest point of the finished grade around the building, by an amount equal to 0.20 multiplied by the ratio of the number of parking spaces provided that are completely undercover to the total number of required parking spaces, but in no case may this increase exceed a figure of 0.20.

3.3.2 Building Form and Placement

| | Regulations | RM-3A |
|---------|--------------------------|--------|
| 3.3.2.1 | Minimum site area | 550 m² |
| 3.3.2.2 | Maximum building height | 10.7 m |
| 3.3.2.3 | Minimum front yard depth | 6.1 m |
| 3.3.2.4 | Minimum side yard width | 2.1 m |
| 3.3.2.5 | Minimum rear yard depth | 10.7 m |

Site Area

- 3.3.2.6 The Director of Planning may decrease the minimum site area to 500 m² if:
 - (a) the lot was on record in the Land Title Office prior to September 7, 1965; or
 - (b) the Director of Planning considers the development site to consist of locked in lots and provided the Director of Planning considers the intent of this schedule and all applicable Council policies and guidelines.

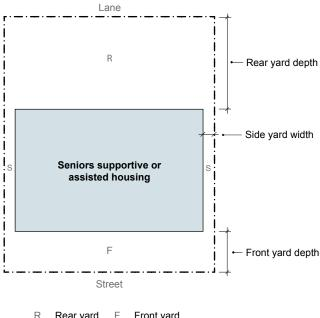
Side Yard

3.3.2.7 Despite the minimum side yard width in section 3.3.2.4 above, in the case of a corner site, the minimum width of an exterior side yard is 20% of the width of the site, except that it must not be less than 3.0 m in width and need not be more than 6.0 m in width.

Rear Yard

- 3.3.2.8 Despite the minimum rear yard depth in section **3.3.2.5** above:
 - (a) where the rear of the site abuts a lane, the required minimum rear yard depth will be decreased by the lane width between the rear property line and the ultimate centre line of the lane;
 - (b) where the principal building or any portion thereof abutting the rear yard is 9.1 m or less in width and is located 7.6 m or more from an adjoining site, it may extend up to 3.0 m into the required rear yard; and

Diagram: Building placement for seniors supportive or assisted housing



- R Rear yard F Front yard S Side yard -- Property line
- (c) where the principal building or any portion thereof abutting the rear yard is 15.3 m or less in width and is located 7.6 m or more from an adjoining site, and where the average distance from the building to the rear property line is 10.7 m, the building or that portion thereof may extend up to 3.0 m into the required rear yard.

3.4 Other Uses

Uses not regulated by sections 3.1 to 3.3 of this schedule are subject to the following regulations.

3.4.1 Density and Floor Area

- 3.4.1.1 The maximum floor space ratio is 1.00, except that the floor space ratio may be increased:
 - (a) by an amount equal to 0.012 for each 1% or fraction of a percent that the site coverage is below 50%;
 - (b) where the site area exceeds 837 m² and the frontage of the site is at least 22.8 m, by an amount equal to 0.002 multiplied by each 9.3 m² of site area over 837 m², provided this increase does not exceed 0.25; and
 - (c) where parking spaces are provided within the outermost walls of a building or underground, but in no case with the floor of the parking area above the highest point of the finished grade around the building, by an amount equal to 0.20 multiplied by the ratio of the number of parking spaces provided that are completely undercover to the total number of required parking spaces, but in no case may this increase exceed a figure of 0.20.

3.4.2 Building Form and Placement

| | Regulations | RM-3A |
|---------|-------------------------------------|--------|
| 3.4.2.1 | Minimum site area for rooming house | 550 m² |
| 3.4.2.2 | Maximum building height | 10.7 m |
| 3.4.2.3 | Minimum front yard depth | 6.1 m |
| 3.4.2.4 | Minimum side yard width | 2.1 m |
| 3.4.2.5 | Minimum rear yard depth | 10.7 m |

Site Area

- 3.4.2.6 The Director of Planning may decrease the minimum site area for rooming house:
 - (a) to 500 m² if the lot was on record in the Land Title Office prior to September 7, 1965; or
 - (b) if the Director of Planning considers the development to consist of locked in lots and provided the Director of Planning considers the intent of this schedule and all applicable Council policies and guidelines.

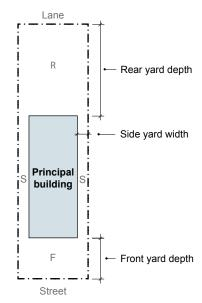
Side Yard

3.4.2.7 Despite the minimum side yard width in section 3.4.2.4 above, in the case of a corner site, the minimum width of an exterior side yard is 20% of the width of the site, except that it must not be less than 3.0 m in width and need not be more than 6.0 m in width.

Rear Yard

- 3.4.2.8 Despite the minimum rear yard depth in section **3.4.2.5** above:
 - (a) where the rear of the site abuts a lane, the required minimum rear yard depth will be decreased by the lane width between the rear property line and the ultimate centre line of the lane;
 - (b) where the principal building or any portion thereof abutting the rear yard is 9.1 m or less in width and is located 7.6 m or more from an adjoining site, it may extend up to 3.0 m into the required rear yard; and

Diagram: Building placement for principal building



- R Rear yard F Front yard S Side yard -- Property line
- (c) where the principal building or any portion thereof abutting the rear yard is 15.3 m or less in width and is located 7.6 m or more from an adjoining site, and where the average distance from the building to the rear property line is 10.7 m, the building or that portion thereof may extend up to 3.0 m into the required rear yard.

4 GENERAL REGULATIONS

All uses in this district are subject to the following regulations.

4.1 Computation of Floor Area

4.1.1 Computation of floor area must include:

- (a) all floors having a minimum ceiling height of 1.2 m, both above and below ground level, measured to the extreme outer limits of the building including accessory buildings; and
- (b) stairways, fire escapes, elevator shafts and other features that the Director of Planning considers similar to the foregoing, to be measured by their gross cross-sectional areas and included in the measurements for each floor at which they are located.

4.1.2 Computation of floor area must exclude:

- (a) balconies and decks, and any other appurtenances that the Director of Planning considers similar to the foregoing, provided that the total area of these exclusions does not exceed 8% of the permitted floor area:
- (b) patios and roof decks, if the Director of Planning considers the impact on privacy and overlook;
- (c) floors or portions of floors used for off-street parking and loading, the taking on or discharging of passengers, bicycle storage, heating and mechanical equipment, or uses that the Director of Planning considers similar to the foregoing, which are:
 - (i) at or below the base surface, provided that the maximum exclusion for a parking space does not exceed 7.3 m in length, or
 - (ii) above the base surface and where developed as off-street parking are located in an accessory building situated in the rear yard, provided that the maximum exclusion for a parking space does not exceed 7.3 m in length;
- (d) amenity areas, including child day care facilities, recreational facilities, and meeting rooms accessory to residential use, to a maximum floor area of 10% of the total permitted floor area, if the Director of Planning is satisfied that there is a need for a child day care facility in the immediate neighbourhood;
- (e) areas of undeveloped floors that are located:
 - (i) above the highest storey or partial storey, and to which there is no permanent means of access other than a hatch, or
 - (ii) adjacent to a storey or partial storey with a ceiling height of less than 1.2 m;
- (f) all residential storage area above or below base surface, except that where the residential storage area above base surface exceeds 3.7 m² per dwelling unit, there will be no exclusion for any of the residential storage area above base surface for that unit;
- (g) above grade floor area built as open to below, designed in combination with venting skylights, opening clerestory windows or other similar features that, in the opinion of the Director of Planning,

reduce energy consumption or improve natural light and ventilation to a maximum exclusion of 1% of permitted floor area:

- (h) entries, porches and verandahs, and covered porches above the first storey if:
 - (i) the side facing the street or rear property line is open or protected by guards that do not exceed the required minimum height, and
 - (ii) the total area of these exclusions, when combined with the balcony and deck exclusions under section **4.1.2(a)** above, does not exceed 13% of the permitted floor area; and
- (i) unconditioned floor areas with a ceiling height or height to the underside of joists of less than 2.0 m, located below the floors of entries, porches and verandahs complying with section **4.1.2(h)** above, to which there is no access from the interior of the building.
- 4.1.3 The Director of Planning may permit enclosed residential balconies to be excluded in the computation of floor space ratio, provided that the Director of Planning considers all applicable Council policies and guidelines and approves the design of any balcony enclosure, except that:
 - (a) the total area of all open and enclosed balcony or deck exclusions may not exceed 8% of the residential floor area being provided; and
 - (b) no more than 50% of the excluded balcony floor area may be enclosed.

4.2 Site Coverage

4.2.1 The maximum site coverage for any portion of the site used as parking area is 30%.

4.3 Horizontal Angle of Daylight

- 4.3.1 Each habitable room must have at least 1 window on an exterior wall of a building.
- 4.3.2 For the purposes of section 4.3.1 above, habitable room means any room except a bathroom or kitchen.
- 4.3.3 Each exterior window must be located so that a plane or planes extending from the window and formed by an angle of 50 degrees, or 2 angles with a sum of 70 degrees, will encounter no obstruction over a distance of 24.0 m.
- 4.3.4 The plane or planes referred to in section **4.3.3** above must be measured horizontally from the centre of the bottom of each window.
- 4.3.5 An obstruction referred to in section 4.3.3 above means:
 - (a) any part of the same building excluding permitted projections; or
 - (b) the largest building permitted on any adjoining site.

- 4.3.6 The Director of Planning may vary the horizontal angle of daylight requirement if:
 - (a) the Director of Planning considers the intent of this schedule and all applicable Council policies and guidelines; and
 - (b) the minimum distance of unobstructed view is at least 3.7 m.

RM-4 and RM-4N

Districts Schedule

1 INTENT AND OVERVIEW

1.1 Intent

The intent of this schedule is to permit a variety of multiple dwelling forms including 4-storey apartments and 6-storey social housing apartments, to encourage the retention of existing buildings, and to achieve community and social objectives. In the RM-4N district, acoustic regulations in **Section 10** of this by-law apply to dwelling units close to arterial streets.

Without limitation, applicable Council policies and guidelines for consideration include the Britannia and Woodland RM-4 and RM-4N Guidelines, Broadway Station Area RM-4 and RM-4N Guidelines, Fairview Heights RM-4 Guidelines, Hudson Street RM-4 Guidelines, Joyce Street RM-4N Guidelines, Kitsilano RM-4 Guidelines, Marpole Triangle RM-4 Guidelines, Mount Pleasant RM-4 and RM-4N Guidelines, RM-3A, RM-4, and RM-4N Guidelines for Social Housing and Brewery Creek IC-3, C-3A, C-2C and RM-4/4N Guidelines.

1.2 Overview

The table below provides an overview of the outright and conditional approval uses in the RM-4 and RM-4N districts, categorized by the minimum site area required, where applicable. Applicable density, form and placement regulations in section 3 of this schedule are cross-referenced in the third column.

| Minimum Site Area | Use | Density, Form and Placement Regulations |
|----------------------|--|---|
| 550 m² | Mixed-Use Residential Building that includes a Child Day Care Facility | 3.1 |
| | Multiple Dwelling | 3.1 |
| | Seniors Supportive or Assisted Housing | 3.4 |
| | Rooming House | 3.5 |

| Minimum Site Area | Use | Density, Form and Placement Regulations |
|----------------------|---|---|
| | Duplex | 3.2 |
| | Single Detached House or Single Detached House with Secondary Suite | 3.2 |
| | Infill | 3.3 |
| | Other uses in section 2.1 of this schedule | 3.5 |

2 USE REGULATIONS

2.1 Outright and Conditional Approval Uses

All outright and conditional approval uses are subject to all other provisions of this by-law, including **Section 2**, **Section 10** and **Section 11**, and compliance with the regulations of this schedule including section **2.2**.

The uses identified in the table below as outright approval uses are permitted in these districts and will be issued a permit.

The uses identified in the table below as conditional approval uses may be approved in these districts by the Director of Planning or Development Permit Board, with or without conditions, if the Director of Planning or Development Permit Board considers:

- (a) the intent of this schedule and all applicable Council policies and guidelines; and
- (b) the submission of any advisory group, property owner or tenant.

Uses are listed under their general land use category. Applicable use-specific regulations in section 2.2 of this schedule are cross-referenced in the third column. Cross-references to applicable use-specific regulations are provided for information purposes only and do not form part of this by-law.

| Use | Approval | Use-Specific Regulations |
|---|-------------|-----------------------------|
| Agricultural Uses | | |
| Urban Farm - Class A | Conditional | |
| Cultural and Recreational Uses | | |
| Club | Conditional | 2.2.1 |
| Community Centre or Neighbourhood House | Conditional | |
| Library, in combination with Community Centre | Conditional | |
| Park or Playground | Conditional | |
| Dwelling Uses | | |
| Duplex | Outright | |

| | | Use-Specific |
|--|-------------|--------------|
| Use | Approval | Regulations |
| Infill Duplex | Conditional | |
| Infill Multiple Dwelling | Conditional | 2.2.2 |
| Infill Single Detached House | Conditional | |
| Mixed-Use Residential Building | Conditional | 2.2.2, 2.2.3 |
| Multiple Conversion Dwelling, containing 2 dwelling units | Outright | 2.2.4 |
| Multiple Conversion Dwelling, not permitted as an outright approval use and resulting from the conversion of a building existing as of June 18, 1956 | Conditional | 2.2.2, 2.2.5 |
| Multiple Dwelling | Conditional | 2.2.2 |
| Rooming House | Outright | |
| Seniors Supportive or Assisted Housing | Conditional | |
| Single Detached House | Outright | |
| Single Detached House with Secondary Suite | Conditional | |
| Institutional Uses | | |
| Ambulance Station | Conditional | |
| Child Day Care Facility | Conditional | |
| Church | Conditional | |
| Community Care Facility - Class A | Outright | 2.2.6 |
| Community Care Facility - Class B | Conditional | |
| Group Residence | Conditional | |
| Hospital | Conditional | |
| Public Authority Use, essential in these districts | Conditional | |
| School - Elementary or Secondary | Conditional | |
| Social Service Centre | Conditional | |
| Retail Uses | | |
| Farmers' Market | Conditional | 2.2.7 |
| Neighbourhood Grocery Store | Conditional | 2.2.3 |
| Public Bike Share | Conditional | |
| Service Uses | | |
| Bed and Breakfast Accommodation | Conditional | |
| Short Term Rental Accommodation | Conditional | |
| Utility and Communication Uses | | |
| Public Utility | Conditional | |

| Use | Approval | Use-Specific Regulations |
|--|-------------|-----------------------------|
| uncategorized | | |
| Accessory Buildings, customarily ancillary to any use listed in this section 2.1 | Outright | 2.2.8 |
| Accessory Buildings, customarily ancillary to any use listed in this section 2.1 and not permitted as an outright approval use | Conditional | |
| Accessory Uses, customarily ancillary to any outright approval use listed in this section 2.1 | Outright | |
| Accessory Uses, customarily ancillary to any conditional approval use listed in this section 2.1 | Conditional | |
| Deposition or extraction of material, which alters the configuration of the land | Conditional | |

2.2 Use-Specific Regulations

- 2.2.1 Club may be permitted if no commercial activities are carried on and the use does not adversely impact dwelling uses.
- 2.2.2 Development on any site consisting of 3 or more dwelling units that:
 - (a) requires the demolition, or change of use or occupancy of a rental housing unit on that site; or
 - (b) would have required such demolition, or change of use or occupancy had a person, during the 3 years preceding the date of application for a development permit, not demolished 1 or more rental housing units or changed their use or occupancy,

is subject to the Rental Housing Stock Official Development Plan.

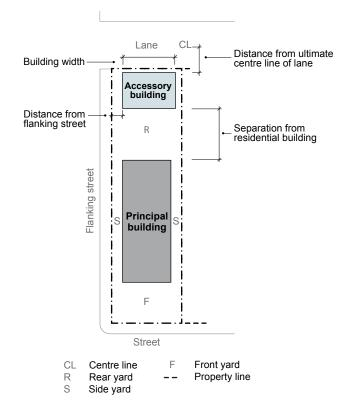
- 2.2.3 The only non-dwelling uses permitted in a mixed-use residential building are:
 - (a) child day care facility, provided that all residential floor area is developed as social housing; and
 - (b) neighbourhood grocery store.
- 2.2.4 Multiple conversion dwelling containing 2 dwelling units is permitted as an outright approval use if:
 - (a) there are no additions to the building;
 - (b) no housekeeping or sleeping units are created; and
 - (c) no development permit is issued until the requisite permits required by other by-laws that relate to design, construction and safety of buildings are issuable.

- 2.2.5 Multiple conversion dwelling that is not permitted as an outright approval use, resulting from the conversion of a building existing as of June 18, 1956, may be permitted as a conditional approval use if:
 - (a) the Director of Planning considers the quality and liveability of the resulting units, the suitability of the building for conversion in terms of age and size and the impact of the conversion on adjacent properties and character of the area; and
 - (b) building additions resulting in a total floor space ratio greater than 0.60 are in keeping with the character of the building.
- 2.2.6 Community care facility class A is subject to the regulations, variations and relaxations that apply to single detached house.
- 2.2.7 Farmers' market may be permitted if the Director of Planning considers the appropriateness of the use with respect to compatibility with nearby sites, parking, traffic, noise, hours of operation, size of facility and pedestrian amenity.
- 2.2.8 Accessory buildings customarily ancillary to any use listed in section 2.1 of this schedule are permitted as an outright approval use if:
 - (a) no accessory building exceeds 3.7 m in height measured to:
 - (i) the highest point of a flat roof,
 - (ii) the deck line of a mansard roof, or
 - (iii) the mean height between the eaves and the ridge of a gable, hip or gambrel roof,

provided that no portion of an accessory building exceeds 4.6 m in building height;

- (b) all accessory buildings are located:
 - (i) in the rear yard,
 - (ii) at least 3.1 m from the ultimate centre line of any rear or flanking lane, and
 - (iii) at least the width of the required side yard from a flanking street, subject also to the provisions of section 10.4 of this by-law;

Diagram: Building placement for accessory building



- (c) the total floor area of all accessory buildings, measured to the extreme outer limits of the building, does not exceed 35% of the minimum rear yard required in this schedule, or 48 m², whichever is the greater;
- (d) the combined building width for all accessory buildings does not exceed 67% of the width of the site at the rear property line; and
- (e) the separation from any residential building is at least 3.7 m.

3 DENSITY, FORM AND PLACEMENT REGULATIONS

This section contains density, form and placement regulations organized by use.

3.1 Mixed-Use Residential Building that Includes a Child Day Care Facility, and Multiple Dwelling

Mixed-use residential building that includes a child day care facility, and multiple dwelling are subject to the following regulations.

3.1.1 Density and Floor Area

- 3.1.1.1 The maximum floor space ratio is 0.75, except that:
 - (a) the Director of Planning may increase the permitted floor space ratio in accordance with section 3.1.2.12 of this schedule; or
 - (b) the Director of Planning or Development Permit Board may increase the permitted floor space ratio to a maximum of 3.00 where 100% of the residential floor area is developed as social housing and the Director of Planning or Development Permit Board considers the intent of this schedule, all applicable Council policies and guidelines, and the submission of any advisory group, property owner or tenant.

3.1.2 Building Form and Placement

| | Regulations | RM-4 and RM-4N |
|---------|--------------------------|----------------|
| 3.1.2.1 | Minimum site area | 550 m² |
| 3.1.2.2 | Maximum site frontage | 45.8 m |
| 3.1.2.3 | Maximum building height | 10.7 m |
| 3.1.2.4 | Minimum front yard depth | 6.1 m |
| 3.1.2.5 | Minimum side yard width | 2.1 m |
| 3.1.2.6 | Minimum rear yard depth | 10.7 m |

Site Area

- 3.1.2.7 The Director of Planning may reduce the minimum site area:
 - (a) to 500 m² if the lot was on record in the Land Title Office prior to March 9, 1976; or
 - (b) if the Director of Planning considers the development site to consist of locked in lots and provided the Director of Planning considers the intent of this schedule and all applicable Council policies and guidelines.

Building Height

3.1.2.8 Despite the maximum building height in section 3.1.2.3 above, no portion of the building may extend above an envelope formed by a vertical line measuring 7.3 m in height at the north, northeast or northwest property line and a plane formed by an angle of 120 degrees measured from the vertical and having its vertex at the maximum building height permitted at the north, northeast or northwest property line.

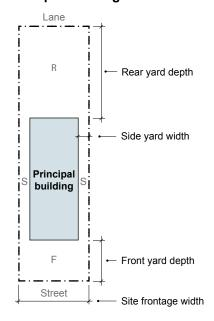
Side Yard

3.1.2.9 Despite the minimum side yard width in section 3.1.2.5 above, in the case of a corner site, the minimum width of an exterior side yard is 20% of the width of the site, except that it must not be less than 3.0 m in width and need not be more than 6.0 m in width.

Rear Yard

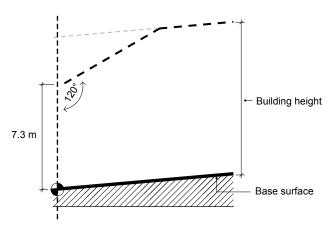
- 3.1.2.10 Despite the minimum rear yard depth in section **3.1.2.6** above:
 - (a) where the rear of the site abuts a lane, the required minimum rear yard depth will be decreased by the lane width between the rear property line and the ultimate centre line of the lane;
 - (b) where the principal building or any portion thereof abutting the rear yard is 9.1 m or less in width and is located 7.6 m or more from an adjoining site, it may extend up to 3.0 m into the required rear yard; and
 - (c) where the principal building or any portion thereof abutting the rear yard is 15.3 m or less in width and is located 7.6 m or more from an adjoining site,

Diagram: Building placement for mixed-use residential building that includes a child day care facility, and multiple dwelling



- R Rear yard F Front yard
- S Side yard -- Property line

Diagram: Maximum building height envelope



- -- North, northeast or northwest property line
- - Building height envelope
- ---- Maximum building height

and where the average distance from the building to the rear property line is 10.7 m, the building or that portion thereof may extend up to 3.0 m into the required rear yard.

Additional Discretion to Vary Regulations

- 3.1.2.11 Where 100% of the residential floor area is developed as social housing, and if the Director of Planning or Development Permit Board considers the intent of this schedule, all applicable Council policies and guidelines, and the submission of any advisory group, property owner or tenant, the Director of Planning or Development Permit Board may vary:
 - (a) the maximum site frontage;
 - (b) the maximum building height to a height not exceeding 19.9 m;
 - (c) the minimum front yard depth;
 - (d) the minimum side yard width; and
 - (e) the minimum rear yard depth.
- 3.1.2.12 The Director of Planning may vary any of the regulations of this section **3.1** where the Director of Planning is satisfied that the variation will serve to accomplish certain social and community goals, including where possible the retention of existing buildings, having regard to the intent of this schedule and all applicable Council policies and guidelines, provided that:
 - (a) all required parking spaces are provided underground or within the outermost walls of a building (but in no case with the floor of the parking area above the highest point of the finished grade around the building), except in the case of lots of 560 m² or less;
 - (b) useable on-site open space is provided;
 - (c) a minimum of 20% of total units within any multiple dwelling building contain 2 or more bedrooms;
 - (d) the site coverage does not exceed 65%; and
 - (e) the floor space ratio does not exceed 1.45.

3.2 Duplex, Single Detached House, and Single Detached House with Secondary Suite

Duplex, single detached house, and single detached house with secondary suite are subject to the following regulations.

3.2.1 Density and Floor Area

3.2.1.1 The maximum floor space ratio is 0.60, except that the Director of Planning may increase the permitted floor space ratio in accordance with section 3.2.2.7 of this schedule.

3.2.2 Building Form and Placement

| | Regulations | RM-4 and RM-4N |
|---------|---|-----------------------|
| 3.2.2.1 | Maximum building height | 10.7 m |
| 3.2.2.2 | Minimum front yard depth | 6.1 m |
| 3.2.2.3 | Minimum side yard width where the side width: | |
| | (a) does not exceed 15.0 m | 10% of the site width |
| | (b) exceeds 15.0 m | 1.5 m |
| 3.2.2.4 | Minimum rear yard depth | 10.7 m |

Building Height

3.2.2.5 Despite the maximum building height in section 3.2.2.1 above, no portion of the building may extend above an envelope formed by a vertical line measuring 7.3 m in height at the north, northeast or northwest property line and a plane formed by an angle of 120 degrees measured from the vertical and having its vertex at the maximum building height permitted at the north, northeast or northwest property line.

Rear Yard

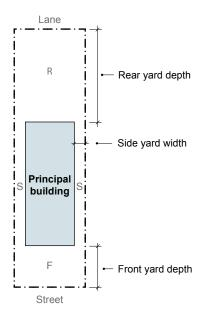
- 3.2.2.6 Despite the minimum rear yard depth in section 3.2.2.4 above:
 - (a) where the rear of the site abuts a lane, the required minimum rear yard depth will be decreased by the lane width between the rear property line and the ultimate centre line of the lane;
 - (b) where the principal building or any portion thereof abutting the rear yard is 9.1 m or less in width and is located 7.6 m or more from an adjoining site, it may extend up to 3.0 m into the required rear yard; and
 - (c) where the principal building or any portion thereof abutting the rear yard is 15.3 m or less in width and is located 7.6 m or more from an adjoining site, and where the average distance from the building to

the rear property line is 10.7 m, the building or that portion thereof may extend up to 3.0 m into the required rear yard.

Additional Discretion to Vary Regulations

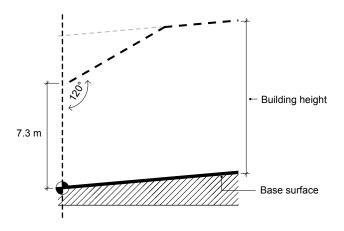
3.2.2.7 The Director of Planning may vary any of the regulations of this section 3.2 where the Director of Planning is satisfied that the variation will serve to accomplish certain social and community goals, including where possible the retention of existing buildings, having regard to the intent of this schedule and all applicable Council policies and guidelines, provided that the floor space ratio does not exceed 1.00.

Diagram: Building placement for duplex, single detached house and single detached house with secondary suite



- R Rear yard F Front yard
- S Side yard -- Property line

Diagram: Maximum building height envelope



- -- North, northeast or northwest property line
- Building height envelope
- ---- Maximum building height

3.3 Infill

Infill is subject to the following regulations.

3.3.1 Density and Floor Area

The maximum floor space ratio is 0.75 for the overall site, except that the Director of Planning may increase the permitted floor space ratio in accordance with section **3.3.2.6** of this schedule.

3.3.2 Building Form and Placement

| | Regulations | RM-4 and RM-4N |
|---------|--------------------------|----------------|
| 3.3.2.1 | Maximum building height | 10.7 m |
| 3.3.2.2 | Minimum front yard depth | 6.1 m |
| 3.3.2.3 | Minimum rear yard depth | 10.7 m |

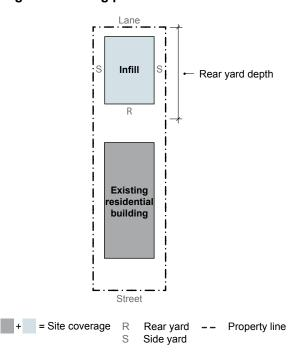
Building Height

3.3.2.4 Despite the maximum building height in section 3.3.2.1 above, no portion of the building may extend above an envelope formed by a vertical line measuring 7.3 m in height at the north, northeast or northwest property line and a plane formed by an angle of 120 degrees measured from the vertical and having its vertex at the maximum building height permitted at the north, northeast or northwest property line.

Rear Yard

- 3.3.2.5 Despite the minimum rear yard depth in section **3.3.2.3** above:
 - (a) where the rear of the site abuts a lane, the required minimum rear yard depth will be decreased by the lane width between the rear property line and the ultimate centre line of the lane;

Diagram: Building placement for infill



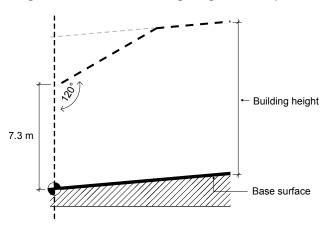
(b) where the principal building or any portion thereof abutting the rear yard is 9.1 m or less in width and is located 7.6 m or more from an adjoining site, it may extend up to 3.0 m into the required rear yard; and

(c) where the principal building or any portion thereof abutting the rear yard is 15.3 m or less in width and is located 7.6 m or more from an adjoining site, and where the average distance from the building to the rear property line is 10.7 m, the building or that portion thereof may extend up to 3.0 m into the required rear yard.

Additional Discretion to Vary Requirements

3.3.2.6 The Director of Planning may vary any of the regulations of this section 3.3 where the Director of Planning is satisfied that the variation will serve to accomplish certain social and community goals, including where possible the retention of existing buildings, having regard to the intent of this schedule and all applicable Council policies and guidelines, provided that the floor space ratio does not exceed 1.45.

Diagram: Maximum building height envelope



- North, northeast or northwest property line
- Building height envelope
- ---- Maximum building height

3.4 Seniors Supportive or Assisted Housing

Seniors supportive or assisted housing is subject to the following regulations.

3.4.1 Density and Floor Area

3.4.1.1 The maximum floor space ratio is 0.75, except that the Director of Planning may increase the permitted floor space ratio in accordance with section **3.4.2.10** of this schedule.

3.4.2 Building Form and Placement

| | Regulations | RM-4 and RM-4N |
|---------|--------------------------|----------------|
| 3.4.2.1 | Minimum site area | 550 m² |
| 3.4.2.2 | Maximum building height | 10.7 m |
| 3.4.2.3 | Minimum front yard depth | 6.1 m |
| 3.4.2.4 | Minimum side yard width | 2.1 m |
| 3.4.2.5 | Minimum rear yard depth | 10.7 m |

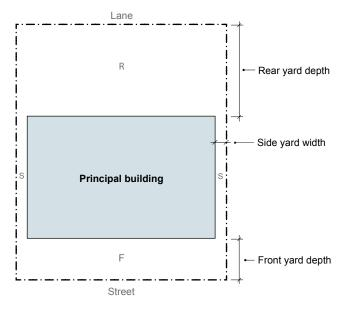
Site Area

- 3.4.2.6 The Director of Planning may reduce the minimum site area to 500 m² if:
 - (a) the lot was on record in the Land Title Office prior to March 9, 1976; or
 - (b) the Director of Planning considers the development site to consist of locked in lots and provided the Director of Planning considers the intent of this schedule and all applicable Council policies and guidelines.

Building Height

3.4.2.7 Despite the maximum building height in section 3.4.2.2 above, no portion of the building may extend above an envelope formed by a vertical line measuring 7.3 m in height at the north, northeast or northwest property line and a plane formed by an angle

Diagram: Building placement for seniors supportive or assisted housing



- R Rear yard F Front yard
- Side yard -- Property line

of 120 degrees measured from the vertical and having its vertex at the maximum building height permitted at the north, northeast or northwest property line.

Side Yard

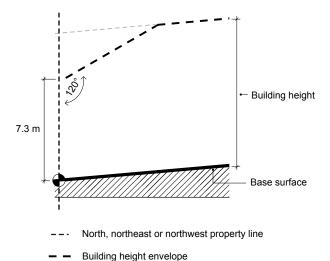
3.4.2.8 Despite the minimum side yard width in section 3.4.2.4 above, in the case of a corner site, the minimum width of an exterior side yard is 20% of the width of the site, except that it must not be less than 3.0 m in width and need not be more than 6.0 m in width.

Rear Yard

- 3.4.2.9 Despite the minimum rear yard depth in section **3.4.2.5** above:
 - (a) where the rear of the site abuts a lane, the required minimum rear yard depth will be decreased by the lane width between the rear property line and the ultimate centre line of the lane;
 - (b) where the principal building or any portion thereof abutting the rear yard is 9.1 m or less in width and is located 7.6 m or more from an adjoining site, it may extend up to 3.0 m into the required rear yard; and
 - (c) where the principal building or any portion thereof abutting the rear yard is 15.3 m or less in width and is located 7.6 m or more from an adjoining site, and where the average distance from the building to the rear property line is 10.7 m, the building or that portion thereof may extend up to 3.0 m into the required rear yard.

Additional Discretion to Vary Regulations

- 3.4.2.10 The Director of Planning may vary any of the regulations of this section 3.4 where the Director of Planning is satisfied that the variation will serve to accomplish certain social and community goals, including where possible the retention of existing buildings, having regard to the intent of this schedule and all applicable Council policies and guidelines, provided that:
 - (a) all required parking spaces are provided underground or within the outermost walls of a building (but in no case with the floor of the parking area above the highest point of the finished grade around the building), except in the case of lots of 560 m² or less;
 - (b) useable on-site open space is provided;
 - (c) the site coverage does not exceed 65%; and
 - (d) the floor space ratio does not exceed 1.45.



Maximum building height

Diagram: Maximum building height envelope

3.5 Other Uses

Uses not regulated by sections 3.1 to 3.4 of this schedule are subject to the following regulations.

3.5.1 Density and Floor Area

3.5.1.1 The maximum floor space ratio is 0.75, except that the Director of Planning may increase the permitted floor space ratio for additions to existing buildings in accordance with section **3.5.2.10** of this schedule.

3.5.2 Building Form and Placement

| | Regulations | RM-4 and RM-4N |
|---------|-------------------------------------|----------------|
| 3.5.2.1 | Minimum site area for rooming house | 550 m² |
| 3.5.2.2 | Maximum building height | 10.7 m |
| 3.5.2.3 | Minimum front yard depth | 6.1 m |
| 3.5.2.4 | Minimum side yard width | 2.1 m |
| 3.5.2.5 | Minimum rear yard depth | 10.7 m |

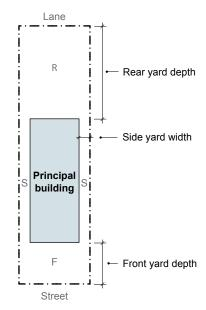
Site Area

- 3.5.2.6 The Director of Planning may reduce the minimum site area:
 - (a) to 500 m² if the lot was on record in the Land Title Office prior to March 9, 1976;
 or
 - (b) if the Director of Planning considers the development site to consist of locked in lots and provided the Director of Planning also considers the intent of this schedule and all applicable Council policies and guidelines.

Building Height

3.5.2.7 Despite the maximum building height in section 3.5.2.2 above, no portion of the building may extend above an envelope formed by a vertical line measuring 7.3 m in height at the north, northeast or northwest

Diagram: Building placement for principal building



R Rear yard F Front yard S Side yard -- Property line

City of Vancouver
Zoning and Development By-law

property line and a plane formed by an angle of 120 degrees measured from the vertical and having its vertex at the maximum building height permitted at the north, northeast or northwest property line.

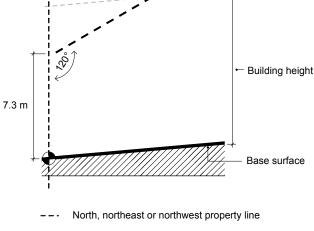
Side Yard

3.5.2.8 Despite the minimum side yard width in section 3.5.2.4 above, in the case of a corner site, the minimum width of an exterior side yard is 20% of the width of the site, except that it must not be less than 3.0 m in width and need not be more than 6.0 m in width.

Rear Yard

- 3.5.2.9 Despite the minimum rear yard depth in section 3.5.2.5 above:
 - (a) where the rear of the site abuts a lane. the required minimum rear yard depth will be decreased by the lane width between the rear property line and the ultimate centre line of the lane:

Diagram: Maximum building height envelope



Building height envelope

Maximum building height

- (b) where the principal building or any portion thereof abutting the rear yard is 9.1 m or less in width and is located 7.6 m or more from an adjoining site, it may extend up to 3.0 m into the required rear yard; and
- (c) where the principal building or any portion thereof abutting the rear yard is 15.3 m or less in width and is located 7.6 m or more from an adjoining site, and where the average distance from the building to the rear property line is 10.7 m, the building or that portion thereof may extend up to 3.0 m into the required rear yard.

Additional Discretion to Vary Regulations

3.5.2.10 The Director of Planning may vary any of the regulations of this section 3.5 for additions to existing buildings, where the Director of Planning is satisfied that the variation will serve to accomplish certain social and community goals, including where possible the retention of existing buildings, having regard to the intent of this schedule and all applicable Council policies and guidelines, provided that the floor space ratio does not exceed 1.45.

4 GENERAL REGULATIONS

All uses in these districts are subject to the following regulations.

4.1 Computation of Floor Area

4.1.1 Computation of floor area must include:

- (a) all floors having a minimum ceiling height of 1.2 m, including earthen floor, both above and below ground level, measured to the extreme outer limits of the building including accessory buildings; and
- (b) stairways, fire escapes, elevator shafts and other features that the Director of Planning considers similar to the foregoing, measured by their gross cross-sectional areas and included in the measurements for each floor at which they are located.

4.1.2 Computation of floor area must exclude:

- (a) balconies and decks, and any other appurtenances that the Director of Planning considers similar to the foregoing, provided that the total area of these exclusions does not exceed 12% of the permitted floor area for multiple dwellings and mixed-use residential buildings and 8% of the permitted floor area for all other uses;
- (b) patios and roof decks, if the Director of Planning considers the impact on privacy and overlook;
- (c) floors or portion of floors used for off-street parking and loading, the taking on or discharging of passengers, bicycle storage, heating and mechanical equipment, or uses that the Director of Planning considers similar to the foregoing, which are:
 - (i) at or below the base surface, provided that the maximum exclusion for a parking space does not exceed 7.3 m in length, or
 - (ii) above the base surface and where developed as off-street parking are located in an accessory building situated in the rear yard, provided that the maximum exclusion for a parking space does not exceed 7.3 m in length;
- (d) amenity areas, including child day care facilities, recreation facilities and meeting rooms, to a maximum floor area of 10% of the total permitted floor area, if the Director of Planning is satisfied that there is a need for a child day care facility in the immediate neighbourhood;
- (e) areas of undeveloped floors that are located:
 - (i) above the highest storey or partial storey, and to which there is no permanent means of access other than a hatch, or
 - (ii) adjacent to a storey or partial storey with a ceiling height of less than 1.2 m;
- (f) for multiple dwelling and mixed-use residential building, all residential storage area below base surface:

- (g) for multiple dwelling and mixed-use residential building, all residential storage area above base surface, except that residential storage area above base surface exceeds 3.7 m² per dwelling unit, there will be no exclusion for any of the residential storage area above base surface for that unit;
- (h) above grade floor area built as open to below, designed in combination with venting skylights, opening clerestory windows or other similar features that, in the opinion of the Director of Planning, reduce energy consumption or improve natural light and ventilation to a maximum exclusion of 1% of permitted floor area;
- (i) entries, porches and verandahs, and covered porches above the first storey if:
 - (i) the side facing the street or rear property line is open or protected by guards that do not exceed the required minimum height, and
 - (ii) the total area of these exclusions, when combined with the balcony and deck exclusions under section 4.1.2(a) above, does not exceed 16% of the permitted floor area for multiple dwellings and mixed-use residential buildings, and 13% of the permitted floor area for all other uses; and
- (j) unconditioned floor areas with a ceiling height or height to the underside of joists of less than 2.0 m, located below the floors of entries, porches and verandahs complying with section **4.1.2(i)** above, to which there is no access from the interior of the building.

4.2 Site Coverage

4.2.1 The maximum site coverage for any portion of the site used as parking area is 30%.

4.3 Horizontal Angle of Daylight

- 4.3.1 Each habitable room must have at least 1 window on an exterior wall of a building.
- 4.3.2 For the purposes of section **4.3.1** above, habitable room means any room except a bathroom or kitchen.
- 4.3.3 Each exterior window must be located so that a plane or planes extending from the window and formed by an angle of 50 degrees, or 2 angles with a sum of 70 degrees, will encounter no obstruction over a distance of 24.0 m.
- 4.3.4 The plane or planes referred to in section **4.3.3** above must be measured horizontally from the centre of the bottom of each window.
- 4.3.5 An obstruction referred to in section **4.3.3** above means:
 - (a) any part of the same building excluding permitted projections; or
 - (b) the largest building permitted on any adjoining site.
- 4.3.6 The Director of Planning may vary the horizontal angle of daylight requirement if:

- (a) the Director of Planning considers the intent of this schedule and all applicable Council policies and guidelines; and
- (b) the minimum distance of unobstructed view is at least 3.7 m.

RM-5, RM-5A, RM-5B, RM-5C and RM-5D

Districts Schedule

1 INTENT AND OVERVIEW

1.1 Intent

The intent of this schedule is to enable a variety of forms of residential development in the West End, including tower forms and infill townhouses, while also permitting compatible retail, office, service and institutional uses. Infill developed as secured market rental housing is encouraged. Emphasis is placed on achieving development that is compatible with neighbouring development with respect to the streetscape character, open spaces, view retention, sunlight access and privacy.

The RM-5 district encourages developments suited to families with children. The RM-5A, RM-5B, RM-5C and RM-5D districts permit greater densities than the RM-5 district. The RM-5C district permits a greater range of uses. The RM-5D district supports the development of social housing.

Acoustic regulations in Section 10 of this by-law apply to all dwelling units.

Without limitation, applicable Council policies and guidelines for consideration include the West End RM-5, RM-5B, RM-5C and RM-5D Guidelines.

1.2 Overview

The table below provides an overview of the outright and conditional approval uses in the RM-5, RM-5A, RM-5B, RM-5C and RM-5D districts, categorized by the minimum site area required, where applicable. Applicable density, form and placement regulations in section 3 of this schedule are cross-referenced in the third column of the table below.

| Minimum Site Area | Use | Density, Form and Placement Regulations |
|----------------------|---|---|
| | All uses in section 2.1 of this schedule, except Infill | 3.1 |
| | Infill | 3.2 |

2 USE REGULATIONS

2.1 Outright and Conditional Approval Uses

All outright and conditional approval uses are subject to all other provisions of this by-law, including **Section 2**, **Section 10** and **Section 11**, and compliance with the regulations of this schedule including section **2.2**.

The uses identified in the table below as outright approval uses are permitted in these districts and will be issued a permit.

The uses identified in the table below as conditional approval uses may be approved in these districts by the Director of Planning or Development Permit Board, with or without conditions, if the Director of Planning or Development Permit Board considers:

- (a) the intent of this schedule and all applicable Council policies and guidelines; and
- (b) the submission of any advisory group, property owner or tenant.

Uses are listed under their general land use category. Applicable use-specific regulations in section 2.2 of this schedule are cross-referenced in the third column. Cross-references to applicable use-specific regulations are provided for information purposes only and do not form part of this by-law.

| Use | Approval | Use-Specific Regulations |
|---|-------------|-------------------------------|
| Agricultural Uses | | |
| Urban Farm - Class A | Conditional | |
| Cultural and Recreational Uses | | |
| Bowling Alley, only in the RM-5C district | Conditional | 2.2.1, 2.2.2 |
| Club, only in the RM-5C district | Conditional | 2.2.1, 2.2.3 |
| Community Centre or Neighbourhood House | Outright | 2.2.1 |
| Fitness Centre, only in the RM-5C district | Conditional | 2.2.1, 2.2.3 |
| Library, in combination with Community Centre | Outright | 2.2.1 |
| Museum or Archives | Conditional | 2.2.1, 2.2.2 |
| Park or Playground | Outright | |
| Theatre, only in the RM-5C district | Conditional | 2.2.1, 2.2.4 |
| Dwelling Uses | | |
| Duplex | Conditional | |
| Infill Duplex | Conditional | |
| Infill Multiple Dwelling | Conditional | 2.2.5 |
| Infill Single Detached House | Conditional | |
| Mixed-Use Residential Building | Outright | 2.2.5, 2.2.6, 2.2.7, 2.2.8 |

| | | Use-Specific | | |
|---|-------------|------------------------|--|--|
| Use | Approval | Regulations | | |
| Mixed-Use Residential Building not permitted as an outright approval | Conditional | 2.2.5, 2.2.6, | | |
| use | | 2.2.7, 2.2.8 | | |
| Multiple Conversion Dwelling, containing 2 dwelling units | Outright | | | |
| Multiple Conversion Dwelling, containing 3 or more dwelling units | Conditional | 2.2.5 | | |
| Multiple Dwelling | Conditional | 2.2.5, 2.2.8, 2.2.9 | | |
| Rooming House | Outright | | | |
| Seniors Supportive or Assisted Housing | Conditional | | | |
| Single Detached House | Conditional | | | |
| Single Detached House with Secondary Suite | Conditional | | | |
| Institutional Uses | | | | |
| Ambulance Station | Conditional | 2.2.1, 2.2.10 | | |
| Child Day Care Facility | Outright | | | |
| Church | Conditional | 2.2.1, 2.2.11 | | |
| Community Care Facility - Class A | Outright | 2.2.1, 2.2.12 | | |
| Community Care Facility - Class B | Conditional | 2.2.1, 2.2.13 | | |
| Group Residence | Conditional | 2.2.1, 2.2.13 | | |
| Hospital | Conditional | 2.2.1, 2.2.14 | | |
| Public Authority Use, essential in these districts | Conditional | 2.2.1, 2.2.10 | | |
| School - Elementary or Secondary | Conditional | 2.2.1, 2.2.15 | | |
| Social Service Centre | Conditional | 2.2.1, 2.2.15 | | |
| Office Uses | | | | |
| Financial Institution, only in the RM-5C district | Conditional | 2.2.1, 2.2.16 | | |
| General Office, in a building protected by a heritage designation by-law | Conditional | 2.2.1, 2.2.17 | | |
| General Office, only in the RM-5C and RM-5D districts | Conditional | 2.2.1, 2.2.17 | | |
| Health Care Office, in a building protected by a heritage designation by-law | Conditional | 2.2.1, 2.2.17 | | |
| Health Care Office, only in the RM-5C and RM-5D districts | Conditional | 2.2.1, 2.2.17 | | |
| Health Enhancement Centre, in a building protected by a heritage designation by-law | Conditional | 2.2.1, 2.2.17 | | |
| Health Enhancement Centre, only in the RM-5C and RM-5D districts | Conditional | 2.2.1, 2.2.17 | | |
| Retail Uses | | | | |
| Farmers' Market | Conditional | 2.2.18 | | |
| Grocery or Drug Store, only in the RM-5C district | Conditional | 2.2.1, 2.2.19 | | |
| Neighbourhood Grocery Store | Outright | 2.2.1 | | |

| | | Use-Specific |
|--|-------------|---------------|
| Use | Approval | Regulations |
| Public Bike Share | Conditional | |
| Retail Store, in a building protected by a heritage designation by-law | Conditional | 2.2.1, 2.2.17 |
| Retail Store, only in the RM-5C and RM-5D districts | Conditional | 2.2.1, 2.2.18 |
| Small-Scale Pharmacy, only in the RM-5C district | Conditional | 2.2.1 |
| Service Uses | | |
| Animal Clinic, only in the RM-5C district | Conditional | 2.2.1, 2.2.20 |
| Barber Shop or Beauty Salon, only in the RM-5C and RM-5D districts | Conditional | 2.2.1, 2.2.21 |
| Beauty and Wellness Centre, only in the RM-5C district | Conditional | 2.2.1 |
| Bed and Breakfast Accommodation | Conditional | 2.2.1, 2.2.13 |
| Hotel, existing as of September 26, 1989 | Outright | 2.2.1 |
| Hotel, only in the RM-5C district | Conditional | 2.2.1, 2.2.22 |
| Laundromat or Dry Cleaning Establishment, existing as of September 26, 1989 | Outright | 2.2.1 |
| Laundromat or Dry Cleaning Establishment, only in the RM-5C district | Conditional | 2.2.1, 2.2.23 |
| Photofinishing or Photography Studio, only in the RM-5C and RM-5D districts | Conditional | 2.2.1, 2.2.24 |
| Print Shop, only in the RM-5C district | Conditional | 2.2.1, 2.2.21 |
| Restaurant - Class 1, in a building protected by a heritage designation by-law | Conditional | 2.2.17 |
| Restaurant - Class 1, only in the RM-5C or RM-5D districts | Conditional | 2.2.17 |
| School - Arts or Self-Improvement, only in the RM-5C district | Conditional | 2.2.1, 2.2.25 |
| School - Business, only in the RM-5C district | Conditional | 2.2.1, 2.2.26 |
| School - Vocational or Trade, only in the RM-5C district | Conditional | 2.2.1, 2.2.25 |
| Short Term Rental Accommodation | Conditional | 2.2.1 |
| Utility and Communication Uses | | |
| Public Utility | Conditional | 2.2.1, 2.2.15 |
| uncategorized | | |
| Accessory Buildings, customarily ancillary to any use listed in this section 2.1 | Outright | 2.2.1, 2.2.27 |
| Accessory Buildings, customarily ancillary to any use listed in this section 2.1 and not permitted as an outright approval use | Conditional | 2.2.1 |
| Accessory Uses, customarily ancillary to any outright approval use listed in this section 2.1, except hotel | Outright | 2.2.1 |
| Accessory Uses, customarily ancillary to any conditional approval use listed in this section 2.1 or hotel | Conditional | 2.2.1 |

2.2 Use-Specific Regulations

- 2.2.1 All uses listed in section 2.1 of this schedule, other than dwelling uses, must be carried on wholly within a completely enclosed building, except for the following:
 - (a) child day care facility;
 - (b) display of flowers, plants, fruit and vegetables;
 - (c) farmers' market;
 - (d) outdoor eating area in combination with a club, grocery or drug store, or neighbourhood grocery store, subject to any conditions that the Director of Planning considers necessary, having regard to the area and location of the eating area with respect to adjoining sites, the hours of operation and the intent of this schedule;
 - (e) park or playground;
 - (f) parking and loading facilities;
 - (g) public bike share;
 - (h) restaurant; and
 - (i) urban farm class A.
- 2.2.2 Bowling alley and museum or archives may be permitted if the Director of Planning or Development Permit Board considers the appropriateness of the use with respect to compatibility with nearby sites, parking, proximity to major streets, and size of facility.
- 2.2.3 Club and fitness centre may be permitted if the Director of Planning or Development Permit Board considers the appropriateness of the use with respect to compatibility with surrounding uses, parking, noise, hours of operation, pedestrian amenity and size of facility.
- 2.2.4 Theatre may be permitted if the Director of Planning or Development Permit Board considers the appropriateness of the use with respect to compatibility with nearby sites, hours of operation and traffic.
- 2.2.5 Development on any site consisting of 3 or more dwelling units that:
 - (a) requires the demolition, or change of use or occupancy of a rental housing unit on that site; or
 - (b) would have required such demolition, or change of use or occupancy had a person, during the 3 years preceding the date of application for a development permit, not demolished 1 or more rental housing units or changed their use or occupancy,

is subject to the Rental Housing Stock Official Development Plan.

2.2.6 The only non-dwelling uses permitted in a mixed-use residential building that is permitted as an outright approval use are:

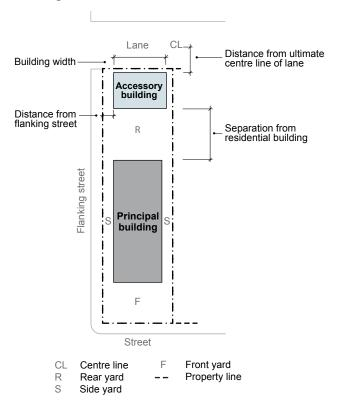
- (a) neighbourhood grocery store; and
- (b) laundromat or dry cleaning establishment existing as of September 26, 1989.
- 2.2.7 Mixed-use residential building may be permitted as a conditional approval use and may include any non-dwelling use listed in section 2.1 of this schedule.
- 2.2.8 In the RM-5 district, every townhouse, apartment or mixed-use residential building must include an outdoor area with a minimum area of 37 m², in an appropriate location that could be developed as a children's play area.
- 2.2.9 In the RM-5 district, a minimum of 20% of total dwelling units within any townhouse or apartment must:
 - (a) contain 2 or more bedrooms;
 - (b) have private open space directly accessible from the unit and that is a minimum of 5.6 m² in area, and with a minimum dimension of 1.8 m; and
 - (c) be located within 3 storeys of grade.
- 2.2.10 Ambulance station and public authority use may be permitted if the Director of Planning or Development Permit Board considers the appropriateness of the use with respect to compatibility with nearby sites, vehicular ingress and egress, and proximity to major streets.
- 2.2.11 Church may be permitted if the Director of Planning or Development Permit Board considers the appropriateness of the use with respect to compatibility with nearby sites, parking and size of facility.
- 2.2.12 Community care facility class A is subject to the regulations, variations and relaxations that apply to single detached house.
- 2.2.13 Community care facility class B, group residence and bed and breakfast accommodation may be permitted if the Director of Planning or Development Permit Board considers the appropriateness of the use with respect to compatibility with nearby sites.
- 2.2.14 Hospital may be permitted if the Director of Planning or Development Permit Board considers the appropriateness of the use with respect to compatibility with nearby sites, vehicular ingress and egress and the category of the facility.
- 2.2.15 School elementary or secondary, social service centre, and public utility may be permitted if the Director of Planning or Development Permit Board considers the appropriateness of the use with respect to compatibility with nearby sites and the category of the facility.
- 2.2.16 Financial institution may be permitted if the Director of Planning or Development Permit Board considers the appropriateness of the use with respect to the size of the facility and parking.
- 2.2.17 General office, health care office, health enhancement centre, retail store in a building that is protected by a heritage designation by-law, and restaurant class 1 may be permitted if the Director of Planning or

- Development Permit Board considers the appropriateness of the use with respect to compatibility with nearby sites, parking, traffic, noise and hours of operation.
- 2.2.18 Retail store in the RM-5C and RM-5D districts and farmers' market may be permitted if the Director of Planning or Development Permit Board considers the appropriateness of the use with respect to compatibility with nearby sites, parking, traffic, noise, hours of operation, pedestrian amenity and size of facility.
- 2.2.19 Grocery or drug store may be permitted if the Director of Planning or Development Permit Board considers the appropriateness of the use with respect to parking, the size of the facility and pedestrian amenity.
- 2.2.20 Animal clinic may be permitted if the Director of Planning or Development Permit Board considers the appropriateness of the use with respect to compatibility with nearby sites, noise and hours of operation.
- 2.2.21 Barber shop or beauty salon and print shop may be permitted if the Director of Planning or Development Permit Board considers the appropriateness of the use with respect to compatibility with surrounding uses, hours of operation and parking.
- 2.2.22 Hotel in the RM-5C district may be permitted if the Director of Planning or Development Permit Board considers the appropriateness of the use with respect to compatibility with nearby sites and traffic.
- 2.2.23 Laundromat or dry cleaning establishment in the RM-5C district may be permitted if the Director of Planning or Development Permit Board considers the appropriateness of the use with respect to compatibility with surrounding uses, parking, noise and hours of operation.
- 2.2.24 Photofinishing or photography studio may be permitted if the Director of Planning or Development Permit Board considers the appropriateness of the use with respect to parking.
- 2.2.25 School arts or self-improvement and school vocational or trade may be permitted if the Director of Planning or Development Permit Board considers the appropriateness of the use with respect to size of facility, parking, noise impacts and hours of operation.
- 2.2.26 School business may be permitted if the Director of Planning or Development Permit Board considers the appropriateness of the use with respect to compatibility with nearby sites, size of facility, category of facility and hours of operation.
- 2.2.27 Accessory buildings customarily ancillary to any use listed in section **2.1** of this schedule are permitted as an outright approval use if:
 - (a) no accessory building exceeds 3.7 m in height, measured to:
 - (i) the highest point of a flat roof,
 - (ii) the deck line of a mansard roof, or
 - (iii) the mean height between the eaves and the ridge of a gable, hip or gambrel roof,

provided that no portion of an accessory building exceeds 4.6 m in building height;

- (b) all accessory buildings are located:
 - (i) in the rear yard,
 - (ii) at least 3.1 m from the ultimate centre line of any rear or flanking lane, and
 - (iii) at least the width of the required side yard from a flanking street;
- (c) the total floor area of all accessory buildings, measured to the extreme outer limits of the building, does not exceed 35% of the minimum rear yard required in this schedule, or 48 m², whichever is greater;
- (d) the combined building width for all accessory buildings does not exceed 67% of the width of the site at the rear property line; and
- (e) the separation from any residential building is at least 3.7 m.

Diagram: Building placement for accessory building



3 DENSITY, FORM AND PLACEMENT REGULATIONS

This section contains density, form and placement regulations organized by use.

3.1 All Uses, Except Infill

All uses in these districts, except infill, are subject to the following regulations.

3.1.1 Density and Floor Area

- 3.1.1.1 The maximum floor space ratio is 1.00, except that:
 - (a) the Director of Planning or Development Permit Board may increase the permitted floor space ratio to a maximum of:
 - (i) 1.50 in the RM-5 district,
 - (ii) 2.20 in the RM-5A, RM-5C and RM-5D districts, and
 - (iii) 2.75 in the RM-5B district,

if the Director of Planning or Development Permit Board considers the building height, bulk, location and overall design of the development, the impact of the development on nearby sites, street and public open spaces, the intent of this schedule, all applicable Council policies and guidelines, and the submission of any advisory group, property owner or tenant;

- (b) despite the regulations in section **3.1.1.1(a)** above, for sites located in the RM-5A, RM-5B, RM-5C and RM-5D districts that do not exceed 20.2 m in width, the floor space ratio must not exceed:
 - (i) 2.00 on corner sites with a minimum site area of 800 m², and
 - (ii) 1.50 on all other sites;
- (c) despite the regulations in sections **3.1.1.1(a)** and **3.1.1.1(b)** above, the maximum allowable floor space ratio for all permitted uses in the RM-5D district, other than dwelling uses, is 0.65;
- (d) despite the regulations in sections 3.1.1.1(a), 3.1.1.1(b) and 3.1.1.1(c) above, if there is no heritage floor area available for transfer, the Director of Planning may permit an additional increase in the permitted floor area of 1 m² per amenity share provided to the City at no cost to the City, to a maximum of 10% of the permitted floor space ratio, if the Director of Planning considers the intent of this schedule, all applicable Council policies and guidelines, and the submission of any advisory group, property owner or tenant;
- (e) the Development Permit Board may increase the permitted floor space ratio by a maximum of 10% where the increase results from a transfer of heritage floor area, except that this provision does not apply to a development where there has been an increase in floor space ratio pursuant to sections 3.1.1.1(d) above or 5.3 of this schedule; and
- (f) the Director of Planning or Development Permit Board may increase the permitted floor space ratio in the RM-5D district for multiple dwelling or mixed-use residential building, to a maximum of 7.00, if a minimum of 20% of the floor area included in the calculation of floor space ratio is developed as

social housing and the Director of Planning or Development Permit Board considers the intent of this schedule and all applicable Council policies and guidelines.

- 3.1.1.2 The maximum floor space ratio achievable as a result of the provision of amenity shares must otherwise comply in all respects with this schedule and this by-law.
- 3.1.1.3 In this section **3.1.1**, "heritage floor area" means floor area that may be transferred from a heritage site to another site, in accordance with Council policies and guidelines.

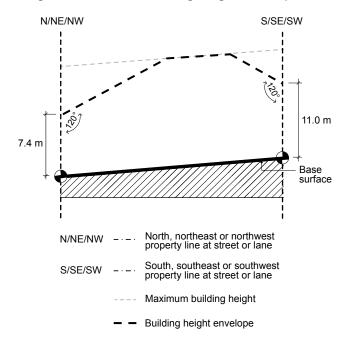
3.1.2 Building Form and Placement

| | Regulations | RM-5, RM-5A, RM-5B, RM-5C and RM-5D |
|---------|---|--|
| 3.1.2.1 | Maximum building height | 18.3 m |
| 3.1.2.2 | Minimum front yard depth | 3.7 m |
| 3.1.2.3 | Minimum side yard width | 2.1 m |
| 3.1.2.4 | Minimum rear yard depth | 2.1 m |
| 3.1.2.5 | Maximum site coverage for all buildings | 50% of the site area |

Building Height

- 3.1.2.6 Despite the maximum building height in section 3.1.2.1 above, no portion of the building may extend above the envelope formed by a vertical line measuring 7.4 m in height at the north, northeast or northwest property line at a street or lane and a vertical line measuring 11.0 m at the south, southeast or southwest property line at a street or lane and a plane formed by an angle of 120 degrees measured from each of the vertical lines.
- 3.1.2.7 The Director of Planning or Development Permit Board may increase the maximum building height in the RM-5, RM-5A, RM-5B, and RM-5C districts to a height not exceeding 58.0 m if the liveability and environmental quality of the surrounding neighbourhood is not unduly harmed and the Director of

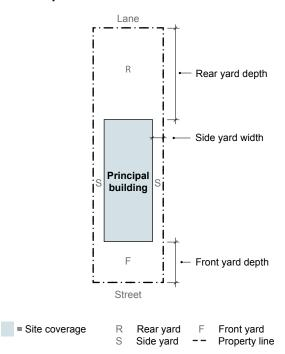
Diagram: Maximum building height envelope



Planning or the Development Permit Board considers:

- (a) the intent of this schedule and all applicable Council policies and guidelines;
- (b) the submission of any advisory group, property owner or tenant; and
- (c) the impact on public and private views, sunshine, privacy and open spaces.
- 3.1.2.8 The Director of Planning or Development
 Permit Board may increase the maximum
 building height in the RM-5D district for
 multiple dwellings and mixed-use residential
 building to a height not exceeding 58.0 m if:
 - (a) a minimum of 20% of the floor area included in the calculation of floor space ratio is developed as social housing; and
 - (b) the Director of Planning or Development Permit Board considers the intent of this schedule and all applicable Council policies and guidelines.

Diagram: Building placement for all permitted uses except infill



Side Yard

- 3.1.2.9 Despite the minimum side yard width in section 3.1.2.3 above, in the case of a corner site, the width of the exterior side yard must be at least 20% of the width of the site, except that it must not be less than 3.0 m in width and need not be more than 6.0 m in width.
- 3.1.2.10 The Director of Planning or Development Permit Board may decrease the minimum side yard depth if the Director of Planning or Development Permit Board considers the intent of this schedule and all applicable Council policies and guidelines.

Discretion to Vary Other Regulations

- 3.1.2.11 If the Director of Planning or Development Permit Board considers the intent of this schedule and all applicable Council policies and guidelines the Director of Planning or Development Permit Board may vary:
 - (a) the minimum front yard depth;
 - (b) the minimum rear yard depth; and
 - (c) the maximum site coverage.

3.2 Infill

Infill is subject to the following regulations.

3.2.1 Density and Floor Area

- 3.2.1.1 The maximum floor space ratio for the overall site is 1.00, except that:
 - (a) the Director of Planning or Development Permit Board may increase the permitted floor space ratio for the overall site to a maximum of:
 - (i) 1.50 in the RM-5 district,
 - (ii) 2.20 in the RM-5A, RM-5C and RM-5D districts, and
 - (iii) 2.75 in the RM-5B district,

if the Director of Planning or Development Permit Board considers the building height, bulk, location and overall design of the development, the impact of the development on nearby sites, street and public open spaces, the intent of this schedule, all applicable Council policies and guidelines, and the submission of any advisory group, property owner or tenant;

- (b) despite the regulations in section **3.2.1.1(a)** above, for sites located in the RM-5A, RM-5B, RM-5C and RM-5D districts that do not exceed 20.2 m in width, the floor space ratio for the overall site must not exceed:
 - (i) 2.00 on corner sites with a minimum site area of 800 m², and
 - (ii) 1.50 on all other sites;
- (c) despite the regulations in sections 3.2.1.1(a) and 3.2.1.1(b) above, the maximum allowable floor space ratio for all permitted uses in the RM-5D district, other than dwelling uses, is 0.65;
- (d) despite the regulations in sections 3.2.1.1(a), 3.2.1.1(b) and 3.2.1.1(c) above, if there is no heritage floor area available for transfer, the Director of Planning may permit an additional increase in the permitted floor area of 1 m² per amenity share provided to the City at no cost to the City, to a maximum of 10% of the permitted floor space ratio, if the Director of Planning considers the intent of this schedule, all applicable Council policies and guidelines, and the submission of any advisory group, property owner or tenant;
- (e) the Development Permit Board may increase the permitted floor space ratio by a maximum of 10% where the increase results from a transfer of heritage floor area, except that this provision must not apply to a development where there has been an increase in floor space ratio pursuant to sections 3.2.1.1(d) above or 5.3 of this schedule; and
- (f) the Director of Planning or Development Permit Board may vary the floor area for infill multiple dwelling in the RM-5, RM-5A and RM-5B districts provided that:
 - (i) the infill multiple dwelling is developed as secured market rental housing,

- (ii) in an infill multiple dwelling with 4 or more dwelling units, at least 50% of the dwelling units contain 2 or more bedrooms.
- (iii) in an infill multiple dwelling with 10 or more dwelling units, at least 50% of the dwelling units contain 2 or more bedrooms and at least 10% of the dwelling units contain 3 or more bedrooms, and
- (iv) existing buildings, landmarks or features on the site that are listed on the Vancouver Heritage Register or which may have heritage value are conserved, to the satisfaction of the Director of Planning,

if the Director of Planning or Development Permit Board considers the intent of this schedule and all applicable Council policies and guidelines.

- 3.2.1.2 The maximum floor space ratio achievable as a result of the provision of amenity shares must otherwise comply in all respects with this schedule and this by-law.
- 3.2.1.3 In this section 3.2.1, "heritage floor area" means floor area that may be transferred from a heritage site to another site, in accordance with Council policies and guidelines.

3.2.2 Building Form and Placement

| | Regulations | RM-5, RM-5A, RM-5B, RM-5C and RM-5D |
|---------|---|--|
| 3.2.2.1 | Maximum building height | 12.2 m |
| 3.2.2.2 | Minimum side yard width | 2.1 m |
| 3.2.2.3 | Minimum rear yard depth | 2.1 m |
| 3.2.2.4 | Maximum site coverage for all buildings | 50% of the site area |

Building Height

- 3.2.2.5 Despite the maximum building height in section 3.2.2.1 above, no portion of the building may extend above the envelope formed by a vertical line measuring 7.4 m in height at the north, northeast or northwest property line and a vertical line measuring 11.0 m at the south, southeast or southwest property line and a plane formed by an angle of 120 degrees measured from each of the vertical lines.
- 3.2.2.6 For infill multiple dwelling in the RM-5, RM-5A and RM-5B districts, where the development satisfies the conditions set out in section 3.2.1.1(f) above, the Director of Planning or Development Permit Board may increase the maximum building height to a height not exceeding 18.3 m if the Director of Planning or Development Permit Board considers the intent of this schedule and all applicable Council policies and guidelines.

Side Yard

- 3.2.2.7 Despite the minimum side yard width in section 3.2.2.2 above, in the case of a corner site, the width of the exterior side yard must be at least 20% of the width of the site, except that it must not be less than 3.0 m in width and need not be more than 6.0 m in width.
- 3.2.2.8 For infill multiple dwelling in the RM-5, RM-5A and RM-5B districts, where the development satisfies the conditions set out in section 3.2.1.1(f) above, the Director of Planning or Development Permit Board may decrease the minimum side yard width if the Director of Planning or Development Permit Board considers the intent of this schedule and all applicable Council policies and guidelines.

Discretion to Vary Other Regulations

- 3.2.2.9 For infill multiple dwelling in the RM-5, RM-5A and RM-5B districts, where the development satisfies the conditions set out in section 3.2.1.1(f) above, the Director of Planning or Development Permit Board may vary:
 - (a) the minimum rear yard depth; and
 - (b) the maximum site coverage,

if the Director of Planning or Development Permit Board considers the intent of this schedule and all applicable Council policies and guidelines.

Diagram: Maximum building height envelope

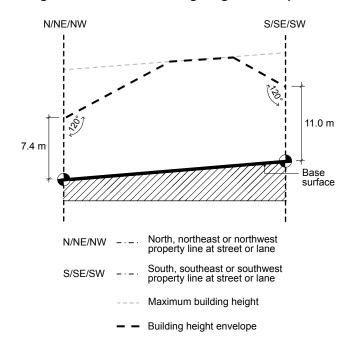
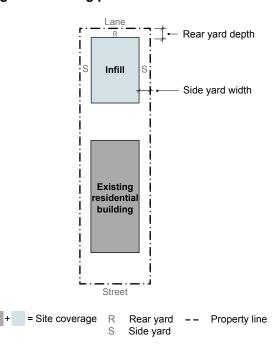


Diagram: Building placement for infill



4 GENERAL REGULATIONS

All uses in these districts are subject to the following regulations.

4.1 Amenity Shares

- 4.1.1 For the purposes of this schedule, amenity means conservation of protected heritage property.
- 4.1.2 For the purposes of this schedule, the cost of an amenity share is the amount specified per m² in **Schedule G: Heritage Amenity Share Cost Schedule** of this by-law for the RM-5, RM-5B, RM-5C and RM-5D zoning districts.

4.2 Computation of Floor Area

- 4.2.1 Computation of floor area must include:
 - (a) all floors, including earthen floor, measured to the extreme outer limits of the building including accessory buildings; and
 - (b) stairways, fire escapes, elevator shafts and other features that the Director of Planning considers similar to the foregoing, measured by their gross cross-sectional areas and included in the measurements for each floor at which they are located.
- 4.2.2 Computation of floor area must exclude:
 - (a) balconies and decks, and any other appurtenances that the Director of Planning considers similar to the foregoing, provided that the total area of these exclusions does not exceed 12% of the permitted floor area;
 - (b) patios and roof decks, if the Director of Planning considers the impact on privacy and overlook;
 - (c) where floors are used for off-street parking and loading, the taking on or discharging of passengers, bicycle storage, heating and mechanical equipment, or uses that the Director of Planning considers similar to the foregoing, those floors or portions thereof, which are:
 - (i) at or below the base surface provided that the maximum exclusion for a parking space does not exceed 7.3 m in length, or
 - (ii) above the base surface and where developed as off-street parking are located in an accessory building situated in the rear yard, provided that the maximum exclusion for a parking space does not exceed 7.3 m in length;
 - (d) amenity areas accessory to a dwelling use, including child day care facilities, recreation facilities and meeting rooms if:
 - (i) in the case of child day care facilities, the Director of Planning is satisfied that there is a need for a child day care facility in the immediate neighbourhood, and

- (ii) the total area being excluded for amenity areas does not exceed the lesser of 10% of the total permitted floor area or 1,000 m², with an additional 10% of the permitted floor area or 500 m², whichever is lesser, for child day care facilities where these are included;
- (e) areas of undeveloped floors that are located:
 - above the highest storey or partial storey and to which there is no permanent means of access other than a hatch, or
 - (ii) adjacent to a storey or partial storey with a ceiling height of less than 1.2 m;
- (f) floors located at or below finished grade with a ceiling height of less than 1.2 m;
- (g) all residential storage area above or below base surface, except that if residential storage area above base surface exceeds 3.7 m² per dwelling unit, there will be no exclusion for any of the residential storage area above base surface for that unit;
- (h) bicycle storage at or below base surface, if a secured and separate bicycle room is provided and equipped with bicycle racks adequate for the storage of a minimum of 1 bicycle for every 4 dwelling units;
- (i) above grade floor area built as open to below, designed in combination with venting skylights, opening clerestory windows or other similar features that, in the opinion of the Director of Planning, reduce energy consumption or improve natural light and ventilation to a maximum exclusion of 1% of the permitted floor area; and
- (j) entries, porches and verandahs, and covered porches above the first storey if:
 - (i) the side facing the street or rear property line is open or protected by guards that do not exceed the required minimum height, and
 - (ii) the total area of these exclusions, when combined with the balcony and deck exclusions under section **4.2.2(a)** above, does not exceed 16% of the permitted floor area; and
- (k) unconditioned floor areas with a ceiling height or height to the underside of joists of less than 2.0 m, located below the floors of entries, porches and verandahs complying with section **4.2.2(j)** above, to which there is no access from the interior of the building.

4.3 Yards: Projections and Measurement

4.3.1 Despite the yard projection regulations in **Section 10** of this by-law, the Director of Planning or the Development Permit Board may permit entries, porches and verandahs, entrance lobbies and canopies to project up to 1.8 m into the required front yard and porte cocheres to project up to the front property line, if none of the foregoing exceed a width of 6.1 m, and if the Director of Planning or Development Permit Board considers all applicable Council policies and guidelines.

4.4 Horizontal Angle of Daylight

- 4.4.1 Each habitable room must have at least 1 window on an exterior wall of a building.
- 4.4.2 For the purposes of section **4.4.1** above, habitable room means any room except a bathroom or kitchen.
- 4.4.3 Each exterior window must be located so that a plane or planes extending from the window and formed by an angle of 50 degrees, or 2 angles with a sum of 70 degrees, will encounter no obstruction over a distance of 24.0 m.
- 4.4.4 The plane or planes referred to in section **4.4.3** above must be measured horizontally from the centre of the bottom of each window.
- 4.4.5 An obstruction referred to in section 4.4.3 above means:
 - (a) any part of the same building excluding permitted projections; or
 - (b) the largest building permitted on any adjoining site.
- 4.4.6 The Director of Planning or Development Permit Board may vary the horizontal angle of daylight requirement if:
 - (a) the Director of Planning or Development Permit Board considers all applicable Council policies and guidelines; and
 - (b) the minimum distance of unobstructed view is at least 6.1 m.
- 4.4.7 For infill multiple dwelling in the RM-5, RM-5A and RM-5B districts, the Director of Planning or the Development Permit Board may vary the regulations in this section **4.4** if:
 - (a) the infill multiple dwelling is developed as secured market rental housing;
 - (b) in an infill multiple dwelling with 4 or more dwelling units, at least 50% of the dwelling units contain 2 or more bedrooms;
 - (c) in an infill multiple dwelling with 10 or more dwelling units, at least 50% of the dwelling units contain 2 or more bedrooms and at least 10% of the dwelling units contain 3 or more bedrooms; and
 - existing buildings, landmarks or features on the site that are listed on the Vancouver Heritage Register or which may have heritage value are conserved, to the satisfaction of the Director of Planning,

if the Director of Planning or the Development Permit Board considers the intent of this schedule, and all applicable Council policies and guidelines.

4.5 External Design

- 4.5.1 A covered storage area must be provided for garbage and recycling containers and must be screened from view from adjacent sidewalks and dwelling units.
- 4.5.2 Mechanical equipment, including duct work, must be enclosed and set back so as not to be visible from street level or may be architecturally treated by other means satisfactory to the Director of Planning.
- 4.5.3 For infill multiple dwelling in the RM-5, RM-5A and RM-5B districts, the Director of Planning or the Development Permit Board may vary the regulations in this section **4.5** if:
 - (a) the infill multiple dwelling is developed as secured market rental housing;
 - (b) in an infill multiple dwelling with 4 or more dwelling units, at least 50% of the dwelling units contain 2 or more bedrooms;
 - (c) in an infill multiple dwelling with 10 or more dwelling units, at least 50% of the dwelling units contain 2 or more bedrooms and at least 10% of the dwelling units contain 3 or more bedrooms; and
 - (d) existing buildings, landmarks or features on the site that are listed on the Vancouver Heritage Register or which may have heritage value are conserved, to the satisfaction of the Director of Planning,

if the Director of Planning or the Development Permit Board considers the intent of the schedule, and all applicable Council policies and guidelines.

4.6 Acoustics

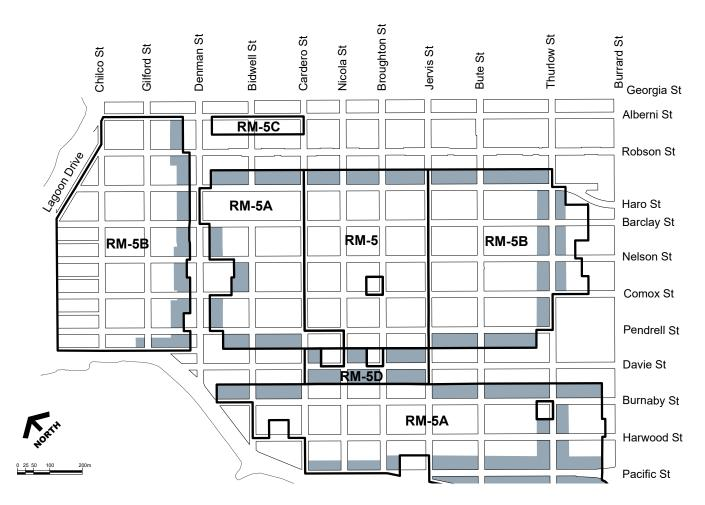
4.6.1 The Director of Planning may waive the requirement for an acoustic report in Section 10 of this by-law, except for those areas indicated on Map 1: Areas where acoustic report will not be waived at the end of this schedule.

5 RELAXATIONS

- Where a need for any public facility of a social, cultural or recreational nature has been demonstrated to the satisfaction of the Development Permit Board, the Board may relax for any 1 building, which includes 1 or more of such facilities, the maximum floor space ratio and may require that any such facility be preserved in the public domain by way of a registered agreement and operated by the City or its delegates.
- In determining the increase in floor area that may be permitted under section **5.1** above, the Development Permit Board must consider:
 - (a) the construction cost of the facility;
 - (b) any costs to the developer of continuing maintenance required for the facility;
 - (c) the rental value of the increased floor area;
 - (d) the value of any authorized relaxation of other restrictions;

- (e) the opinion of City Council; and
- (f) all applicable Council policies and guidelines.
- 5.3 The Director of Planning or Development Permit Board may relax the maximum floor space ratio for a development that includes the restoration of an existing building, site, landmark or feature, if the existing building, site, landmark or feature is listed in the Vancouver Heritage Register, if Council approves a heritage designation by-law, and if the Director of Planning or Development Permit Board considers:
 - (a) the cost and extent of the heritage restoration;
 - (b) the value of the increased floor area;
 - (c) the impact of the development upon neighbourhood liveability and environmental quality; and
 - (d) all applicable Council policies and guidelines.

Map 1: Areas where acoustic report will not be waived



RM-6

District Schedule

1 INTENT AND OVERVIEW

1.1 Intent

The intent of this schedule is to permit apartments and compatible retail, cultural, recreational, service and institutional uses. Development is intended to recognize the formal character of Georgia Street and be compatible with the West End residential character along Alberni Street. Acoustic regulations in **Section 10** of this by-law apply to all dwelling units.

Without limitation, applicable Council policies and guidelines for consideration include the RM-6 West End Georgia/Alberni Guidelines.

1.2 Overview

The table below provides an overview of the outright and conditional approval uses in the RM-6 district, categorized by the minimum site area required, where applicable. Applicable density, form and placement regulations in section 3 of this schedule are cross-referenced in the third column.

| Minimum Site Area | Use | Density, Form and Placement Regulations |
|----------------------|---|---|
| | All uses listed in section 2.1 of this schedule | 3.1 |

2 USE REGULATIONS

2.1 Outright and Conditional Approval Uses

All outright and conditional approval uses are subject to all other provisions of this by-law, including Section 2, Section 10 and Section 11, and compliance with the regulations of this schedule including section 2.2.

The uses identified in the table below as outright approval uses are permitted in this district and will be issued a permit.

The uses identified in the table below as conditional approval uses may be approved in this district by the Director of Planning or Development Permit Board, with or without conditions, if the Director of Planning or Development Permit Board considers:

- (a) the intent of this schedule and all applicable Council policies and guidelines; and
- (b) the submission of any advisory group, property owner or tenant.

Uses are listed under their general land use category. Applicable use-specific regulations in section 2.2 of this schedule are cross-referenced in the third column. Cross-references to applicable use-specific regulations are provided for information purposes only and do not form part of this by-law.

| Use | Approval | Use-Specific Regulations |
|--|-------------|--------------------------|
| Agricultural Uses | | |
| Urban Farm - Class A | Conditional | |
| Cultural and Recreational Uses | | |
| Bowling Alley | Conditional | 2.2.1, 2.2.2 |
| Club | Conditional | 2.2.1, 2.2.3 |
| Community Centre or Neighbourhood House | Conditional | 2.2.1, 2.2.3 |
| Fitness Centre | Conditional | 2.2.1, 2.2.3 |
| Library, in combination with Community Centre | Conditional | 2.2.1 |
| Museum or Archives | Conditional | 2.2.1, 2.2.4 |
| Park or Playground | Outright | |
| Theatre | Conditional | 2.2.5 |
| Dwelling Uses | | |
| Mixed-Use Residential Building | Conditional | 2.2.6, 2.2.7 |
| Multiple Dwelling | Conditional | 2.2.7 |
| Seniors Supportive or Assisted Housing | Conditional | |
| Single Detached House with Secondary Suite | Conditional | |
| Institutional Uses | | |
| Ambulance Station | Conditional | 2.2.1, 2.2.8 |
| Child Day Care Facility | Outright | |
| Church | Conditional | 2.2.1, 2.2.9 |
| Community Care Facility - Class B | Conditional | 2.2.1, 2.2.10 |
| Group Residence | Conditional | 2.2.1, 2.2.10 |
| Hospital | Conditional | 2.2.1, 2.2.11 |
| Public Authority Use, essential in this district | Conditional | 2.2.1, 2.2.8 |
| Social Service Centre | Conditional | 2.2.1, 2.2.12 |

| Use | Approval | Use-Specific Regulations |
|--|-------------|--------------------------|
| Office Uses | | |
| Financial Institution | Conditional | 2.2.1, 2.2.13 |
| General Office | Conditional | 2.2.1, 2.2.14 |
| Health Care Office | Conditional | 2.2.1, 2.2.14 |
| Health Enhancement Centre | Conditional | 2.2.1, 2.2.14 |
| Parking Uses | | |
| Parking Area | Conditional | 2.2.1, 2.2.15 |
| Retail Uses | | |
| Farmers' Market | Conditional | 2.2.16 |
| Gasoline Station - Split Island, existing as of September 26, 1989 | Conditional | |
| Grocery or Drug Store | Conditional | 2.2.1, 2.2.17 |
| Neighbourhood Grocery Store | Outright | 2.2.1 |
| Public Bike Share | Conditional | |
| Retail Store | Outright | 2.2.1, 2.2.18 |
| Retail Store, not permitted as an outright approval use | Conditional | 2.2.1, 2.2.19 |
| Small-Scale Pharmacy | Conditional | 2.2.1 |
| Service Uses | | |
| Animal Clinic | Conditional | 2.2.1, 2.2.20 |
| Barber Shop or Beauty Salon | Conditional | 2.2.1, 2.2.21 |
| Beauty and Wellness Centre | Conditional | 2.2.1 |
| Bed and Breakfast Accommodation | Conditional | 2.2.1, 2.2.10 |
| Hotel | Conditional | 2.2.1, 2.2.22 |
| Laundromat or Dry Cleaning Establishment | Conditional | 2.2.1, 2.2.23 |
| Photofinishing or Photography Studio | Conditional | 2.2.1, 2.2.24 |
| Print Shop | Conditional | 2.2.1, 2.2.21 |
| Restaurant - Class 1 | Conditional | 2.2.1, 2.2.14 |
| School - Arts or Self-Improvement | Conditional | 2.2.1, 2.2.25 |
| School - Business | Conditional | 2.2.1, 2.2.26 |
| School - Vocational or Trade | Conditional | 2.2.1, 2.2.25 |
| Short Term Rental Accommodation | Conditional | 2.2.1 |
| Wedding Chapel | Conditional | 2.2.1 |
| Utility and Communication Uses | | |
| Public Utility | Conditional | 2.2.1, 2.2.12 |

| Use | Approval | Use-Specific Regulations |
|--|-------------|-----------------------------|
| uncategorized | | |
| Accessory Uses customarily ancillary to any outright approval use listed in this section 2.1 | Outright | 2.2.1 |
| Accessory Uses customarily ancillary to any conditional approval use listed in this section 2.1 | Conditional | 2.2.1 |

2.2 Use-Specific Regulations

- 2.2.1 All commercial uses listed in section **2.1** of this schedule must be carried on wholly within a completely enclosed building, except for the following:
 - (a) child day care facility;
 - (b) display of flowers, plants, fruits and vegetables;
 - (c) farmers' market;
 - (d) gasoline station split island;
 - (e) outdoor eating area in combination with a club, grocery or drug store, neighbourhood grocery store or retail store, subject to any conditions that the Director of Planning considers necessary, having regard to the area and location of the eating area with respect to adjoining sites, the hours of operation and the intent of this schedule;
 - (f) park or playground;
 - (g) parking and loading facilities;
 - (h) public bike share;
 - (i) restaurant; and
 - (j) urban farm class A.
- 2.2.2 Bowling alley may be permitted if the Director of Planning or Development Permit Board considers the appropriateness of the use with respect to compatibility with nearby sites, traffic, noise and hours of operation.
- 2.2.3 Club, community centre or neighbourhood house, and fitness centre may be permitted if the Director of Planning or Development Permit Board considers the appropriateness of the use with respect to compatibility with surrounding uses, parking, noise, hours of operation, pedestrian amenity and size of facility.

- 2.2.4 Museum or archives may be permitted if the Director of Planning or Development Permit Board considers the appropriateness of the use with respect to compatibility with nearby sites, parking, proximity to major streets and size of facility.
- 2.2.5 Theatre may be permitted if the Director of Planning or Development Permit Board considers the appropriateness of the use with respect to compatibility with nearby sites, traffic and hours of operation.
- 2.2.6 Any of the non-dwelling uses listed in section **2.1** of this schedule are permitted in a mixed-use residential building.
- 2.2.7 Development on any site consisting of 3 or more dwelling units that:
 - (a) requires the demolition, or change of use or occupancy of a rental housing unit on that site; or
 - (b) would have required such demolition, or change of use or occupancy had a person, during the 3 years preceding the date of application for a development permit, not demolished 1 or more rental housing units or changed their use or occupancy,

is subject to the Rental Housing Stock Official Development Plan.

- 2.2.8 Ambulance station and public authority use may be permitted if the Director of Planning or Development Permit Board considers the appropriateness of the use with respect to compatibility with nearby sites, proximity to major streets and vehicular ingress and egress.
- 2.2.9 Church may be permitted if the Director of Planning or Development Permit Board considers the appropriateness of the use with respect to compatibility with nearby sites, parking and size of facility.
- 2.2.10 Community care facility class B, group residence, and bed and breakfast accommodation may be permitted if the Director of Planning or Development Permit Board considers the appropriateness of the use with respect to compatibility with nearby sites.
- 2.2.11 Hospital may be permitted if the Director of Planning or Development Permit Board considers the appropriateness of the use with respect to compatibility with nearby sites, vehicular ingress and egress, and category of facility.
- 2.2.12 Social service centre and public utility may be permitted if the Director of Planning or Development Permit Board considers the appropriateness of the use with respect to compatibility with nearby sites and category of facility.
- 2.2.13 Financial institution may be permitted if the Director of Planning or Development Permit Board considers the appropriateness of the use with respect to parking and size of facility.
- 2.2.14 General office, health care office, health enhancement centre, and restaurant class 1 may be permitted if the Director of Planning or Development Permit Board considers the appropriateness of the use with respect to compatibility with nearby sites, parking, traffic, noise and hours of operation.

- 2.2.15 Parking area may be permitted if the Director of Planning or Development Permit Board considers the appropriateness of the use with respect to compatibility with nearby sites, pedestrian amenity and vehicle ingress and egress.
- 2.2.16 Farmers' market may be permitted if the Director of Planning or Development Permit Board considers the appropriateness of the use with respect to compatibility with nearby sites, parking, traffic, noise, hours of operation, size of facility and pedestrian amenity.
- 2.2.17 Grocery or drug store may be permitted if the Director of Planning or Development Permit Board considers the appropriateness of the use with respect to parking, size of facility and pedestrian amenity.
- 2.2.18 Retail store is permitted as an outright approval use if it is on the first storey of a building and if the floor space ratio of all retail uses does not exceed 0.50.
- 2.2.19 Retail store may be permitted as a conditional approval use if the Director of Planning or Development Permit Board considers the appropriateness of the use with respect to parking, size of facility and pedestrian amenity.
- 2.2.20 Animal clinic may be permitted if the Director of Planning or Development Permit Board considers the appropriateness of the use with respect to compatibility with nearby sites, noise and hours of operation.
- 2.2.21 Barber shop or beauty salon and print shop may be permitted if the Director of Planning or Development Permit Board considers the appropriateness of the use with respect to compatibility with surrounding uses, hours of operation and parking.
- 2.2.22 Hotel may be permitted if the Director of Planning or Development Permit Board considers the appropriateness of the use with respect to compatibility with nearby sites, suitability of site, traffic, access, parking and size of facility.
- 2.2.23 Laundromat or dry cleaning establishment may be permitted if the Director of Planning or Development Permit Board considers the appropriateness of the use with respect to compatibility with surrounding uses, hours of operation, parking and noise.
- 2.2.24 Photofinishing or photography studio may be permitted if the Director of Planning or Development Permit Board considers the appropriateness of the use with respect to parking.
- 2.2.25 School arts or self-improvement and school vocational or trade may be permitted if the Director of Planning or Development Permit Board considers the appropriateness of the use with respect to parking, size of facility, noise and hours of operation.
- 2.2.26 School business may be permitted if the Director of Planning or Development Permit Board considers the appropriateness of the use with respect to parking, size and category of facility, and hours of operation.

3 DENSITY, FORM AND PLACEMENT REGULATIONS

This section contains density, form and placement regulations organized by use.

3.1 All Uses

All uses in this district are subject to the following regulations.

3.1.1 Density and Floor Area

- 3.1.1.1 The maximum floor space ratio is 1.00, except that the Director of Planning or Development Permit Board may increase the permitted floor space ratio to a maximum of 2.50 if the Director of Planning or Development Permit Board considers:
 - (a) the building height, bulk, location and overall design of the development and its impact on nearby sites, streets and public open spaces;
 - (b) the submission of any advisory group, property owner or tenant; and
 - (c) the intent of this schedule and all applicable Council policies and guidelines.
- 3.1.1.2 Where a need for any public facility of a social, cultural or recreational nature has been demonstrated to the satisfaction of the Development Permit Board, the Board may relax for any 1 building, which includes 1 or more of such facilities, the maximum floor space ratio and may require that any such facility be preserved in the public domain by way of a registered agreement and operated by the City or its delegates.
- 3.1.1.3 In determining the increase in floor area that may be permitted under section **3.1.1.2** above, the Development Permit Board must consider:
 - (a) the construction cost of the facility;
 - (b) any costs to the developer of continuing maintenance required for the facility;
 - (c) the rental value of the increased floor area;
 - (d) the value of any authorized relaxation of other restrictions;
 - (e) the opinion of City Council; and
 - (f) all applicable Council policies and guidelines.

3.1.2 Building Form and Placement

| | Regulations | RM-6 |
|---------|---|--------------|
| 3.1.2.1 | Maximum building height | 12.2 m |
| 3.1.2.2 | Minimum front yard depth for buildings with a height: | |
| | (a) of 12.2 m or less | 12.2 m |
| | (b) greater than 12.2 m | 3.0 m |
| 3.1.2.3 | Minimum interior side yard width | 2.1 m |
| 3.1.2.4 | Minimum depth of setback from exterior side property line for portions of buildings with a height greater than 12.2 m on: | |
| | (a) the west side of Cardero Street, Bidwell Street or Gilford Street | 7.6 m |
| | (b) the east side of Bidwell Street or Gilford Street | 7.6 m |
| | (c) the east side of Denman Street | 12.2 m |
| | (d) the west side of Denman Street | 12.2 m |
| | (e) the east side of Chilco Street | not required |
| 3.1.2.5 | Maximum depth of setback from exterior side property line for portions of buildings with a height greater than 12.2 m on: | |
| | (a) the west side of Cardero Street, Bidwell Street or Gilford Street | 12.2 m |
| | (b) the east side of Bidwell Street or Gilford Street | 18.3 m |
| | (c) the east side of Denman Street | 24.4 m |
| | (d) the west side of Denman Street | 30.5 m |
| | (e) the east side of Chilco Street | no maximum |
| 3.1.2.6 | Minimum rear yard depth | 3.7 m |

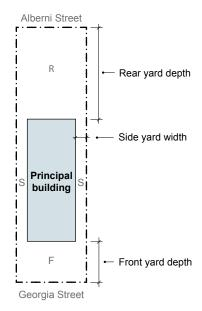
Yards

- 3.1.2.7 For the purposes of this section 3.1:
 - (a) front yard means that portion of a site that abuts Georgia Street;
 - (b) interior side yard means those portions of a site that abut an interior property line; and
 - (c) rear yard means that portion of a site that abuts Alberni Street.

Discretion to Vary Regulations

- 3.1.2.8 If the Director of Planning or Development Permit Board considers the intent of this schedule and all applicable Council policies and guidelines, the Director of Planning or Development Permit Board may vary:
 - (a) the maximum building height to a height not exceeding 64.0 m if the liveability and environmental quality of the surrounding neighbourhood is not unduly harmed, and if the Director of Planning or Development Permit Board considers the submission of any advisory group, property owner or tenant and the impact on public and private views, sunshine, privacy and open spaces;
 - (b) the minimum front yard depth; and
 - (c) the minimum rear yard depth.

Diagram: Building placement for principal building



- R Rear yard F Front yard
- S Side yard -- Property line

4 GENERAL REGULATIONS

All uses in this district are subject to the following regulations.

4.1 Computation of Floor Area

- 4.1.1 Computation of floor area must include:
 - (a) all floors, including earthen floor, measured to the extreme outer limits of the building including accessory buildings; and
 - (b) stairways, fire escapes, elevator shafts and other features that the Director of Planning considers similar to the foregoing, measured by their gross cross-sectional areas and included in the measurements for each floor at which they are located.
- 4.1.2 Computation of floor area must exclude:
 - (a) balconies and decks and any other appurtenances that the Director of Planning considers similar to the foregoing, provided that the total area of these exclusions does not exceed 8% of the permitted floor area:
 - (b) patios and roof decks, if the Director of Planning considers the impact on privacy and overlook;
 - (c) where floors are used for off-street parking and loading, the taking on or discharging of passengers, bicycle storage, heating and mechanical equipment, or uses that the Director of Planning considers similar to the foregoing, those floors or portions thereof that are at or below base surface, provided the maximum exclusion for a parking space does not exceed 7.3 m in length;
 - (d) amenity areas accessory to a dwelling use, including child day care facilities, recreation facilities and meeting rooms if:
 - in the case of child day care facilities the Director of Planning is satisfied there is a need for a child day care facility in the immediate neighbourhood, and
 - (ii) the total area being excluded for amenity areas must not exceed the lesser of 10% of the permitted floor area or 1,000 m², with an additional 10% of the permitted floor area or 500 m², whichever is less, for child day care facilities where these are included;
 - (e) areas of undeveloped floors that are located:
 - (i) above the highest storey or partial storey, and to which there is no permanent means of access other than a hatch, or
 - (ii) adjacent to a storey or partial storey with a ceiling height of less than 1.2 m;
 - (f) floors located at or below finished grade with a ceiling height of less than 1.2 m;
 - (g) all residential storage area above or below base surface, except that if the residential storage area above base surface exceeds 3.7 m² per dwelling unit, there will be no exclusion for any of the residential storage area above base surface for that unit;

- (h) bicycle storage at or below base surface, if a secured and separate bicycle room is provided and equipped with bicycle racks adequate for the storage of a minimum of 1 bicycle for every 4 dwelling units;
- above grade floor area built as open to below, designed in combination with venting skylights, opening clerestory windows or other similar features that, in the opinion of the Director of Planning, reduce energy consumption or improve natural light and ventilation, to a maximum exclusion of 1% of permitted floor area;
- (j) entries, porches and verandahs, and covered porches above the first storey if:
 - (i) the side facing the street or rear property line is open or protected by guards that do not exceed the required minimum height, and
 - (ii) the total area of these exclusions, when combined with the balcony and deck exclusions under section **4.1.2(a)** above, does not exceed 13% of the permitted floor area; and
- (k) unconditioned floor areas with a ceiling height or height to the underside of joists of less than 2.0 m, located below the floors of entries, porches and verandahs complying with section 4.1.2(j) above, to which there is no access from the interior of the building.
- 4.1.3 The Director of Planning may permit enclosed residential balconies to be excluded from the computation of floor space ratio, provided that the Director of Planning considers all applicable Council policies and guidelines and approves the design of any balcony enclosure, except that:
 - (a) the total area of all open and enclosed balcony or deck exclusions may not exceed 8% of the permitted residential floor area; and
 - (b) no more than 50% of the excluded balcony floor area may be enclosed.

4.2 Yards: Projections and Measurement

4.2.1 Despite the yard projection regulations in **Section 10** of this by-law, the Director of Planning or Development Permit Board may permit entries, porches and verandahs, entrance lobbies, and canopies to project up to 1.8 m into the required rear yard and porte cocheres to project up to the rear property line, if none of the foregoing exceed a width of 6.1 m, and if the Director of Planning or Development Permit Board considers all applicable Council policies and guidelines.

4.3 Horizontal Angle of Daylight

- 4.3.1 Each habitable room must have at least 1 window on an exterior wall of a building.
- 4.3.2 For the purposes of section **4.3.1** above, habitable room means any room except a bathroom or kitchen.
- 4.3.3 Each exterior window must be located so that a plane or planes extending from the window and formed by an angle of 50 degrees, or 2 angles with a sum of 70 degrees, will encounter no obstruction over a distance of 24.0 m.

- 4.3.4 The plane or planes referred to in section **4.3.3** above must be measured horizontally from the centre of the bottom of each window.
- 4.3.5 An obstruction referred to in section 4.3.3 above means:
 - (a) any part of the same building excluding permitted projections; or
 - (b) the largest building permitted on any adjoining site.
- 4.3.6 The Director of Planning or the Development Permit Board may vary the horizontal angle of daylight requirement if:
 - (a) the Director of Planning or the Development Permit Board considers all applicable Council policies and guidelines; and
 - (b) the minimum distance of unobstructed view is at least 6.1 m.

4.4 External Design

- 4.4.1 A covered storage area must be provided for garbage and recycling containers and must be screened from view from adjacent sidewalks and dwelling units.
- 4.4.2 Mechanical equipment, including duct work, must be enclosed and set back so as not to be visible from street level or may be architecturally treated by other means satisfactory to the Director of Planning.
- 4.4.3 The first and second storeys of any development fronting Denman Street must not be set back from the property line and must provide any one or a combination of: display windows; individualized tenancy unit design; building articulation; pedestrian entrance definition via a recess or projecting canopy; or any other architectural features which facilitate pedestrian interest to the satisfaction of the Director of Planning.

RM-7, RM-7N and RM-7AN

Districts Schedule

1 INTENT AND OVERVIEW

1.1 Intent

The intent of this schedule is to encourage development of townhouses, while continuing to permit a variety of other housing types to provide flexible housing options. Retention of character buildings is encouraged. Siting and massing of new developments are intended to be compatible with, but not the same as, pre-existing residential development.

The RM-7AN district allows opportunity for townhouse development in a courtyard arrangement. In the RM-7N and RM-7AN districts, acoustic regulations in **Section 10** of this by-law apply to dwelling units close to arterial streets.

Without limitation, applicable Council policies and guidelines for consideration include the RM-7 and RM-7N Guidelines, RM-7AN Guidelines and Norquay Village Character House and Retention Guidelines.

1.2 Overview

The table below provides an overview of the outright and conditional approval uses in the RM-7, RM-7N and RM-7AN districts, categorized by the minimum site area required, where applicable. Applicable density, form and placement regulations in section 3 of this schedule are cross-referenced in the third column.

| Minimum Site Area | Use | Density, Form and Placement Regulations |
|----------------------|---|---|
| 703 m² | Townhouse - buildings in a courtyard configuration, only in the RM-7AN district | 3.1 |
| | Townhouse - buildings other than in a courtyard configuration | 3.2 |
| 445 m² | Freehold Rowhouse | 3.3 |
| | Seniors Supportive or Assisted Housing | 3.10 |

| Minimum Site Area | Use | Density, Form and Placement Regulations |
|--|--|---|
| | Triplex | 3.4 |
| | Duplex or Duplex with Secondary Suite | 3.5 |
| | Duplex or Duplex with Secondary Suite, in combination with Single Detached House | 3.6 |
| 303 m² | Single Detached House or Single Detached House with Secondary Suite, in combination with another Single Detached House | 3.7 |
| | Infill Single Detached House | 3.8 |
| | Multiple Conversion Dwelling | 3.9 |
| | Other uses in section 2.1 of this schedule | 3.11 |
| Regulated by the R1-1 District Schedule | Single Detached House or Single Detached House with Secondary Suite | Regulated by the R1-1 District Schedule |
| | Laneway House | Subject to the R1-1 District Schedule |

2 USE REGULATIONS

2.1 Outright and Conditional Approval Uses

All outright and conditional approval uses are subject to all other provisions of this by-law, including **Section 2**, **Section 10** and **Section 11**, and compliance with the regulations of this schedule including section **2.2**.

The uses identified in the table below as outright approval uses are permitted in these districts and will be issued a permit.

The uses identified in the table below as conditional approval uses may be approved in these districts by the Director of Planning, with or without conditions, if the Director of Planning considers:

- (a) the intent of this schedule and all applicable Council policies and guidelines; and
- (b) the submission of any advisory group, property owner or tenant.

Uses are listed under their general land use category. Applicable use-specific regulations in section 2.2 of this schedule are cross-referenced in the third column. Cross-references to applicable use-specific regulations are provided for information purposes only and do not form part of this by-law.

| Use | Approval | Use-Specific Regulations |
|---|--------------|-----------------------------|
| Agricultural Uses | | Regulations |
| Urban Farm - Class A | Conditional | |
| Cultural and Recreational Uses | 331141431141 | |
| Club | Conditional | |
| Community Centre or Neighbourhood House | Conditional | |
| Library, in combination with Community Centre | Conditional | |
| Park or Playground | Conditional | |
| Dwelling Uses | | |
| Duplex | Outright | |
| Duplex with Secondary Suite | Conditional | 2.2.1 |
| Duplex, in combination with Single Detached House | Conditional | 2.2.2 |
| Duplex with Secondary Suite, in combination with Single Detached House | Conditional | 2.2.2 |
| Mixed-Use Residential Building | Conditional | 2.2.3 |
| Freehold Rowhouse | Conditional | 2.2.4 |
| Infill Single Detached House, in combination with the retention of a building existing on the site prior to January 1, 1940 | Conditional | 2.2.5 |
| Laneway House | Conditional | 2.2.6 |
| Multiple Conversion Dwelling, containing 2 dwelling units | Outright | 2.2.7 |
| Multiple Conversion Dwelling, not permitted as an outright approval use and resulting from the conversion of a building existing as of May 15, 2013 | Conditional | 2.2.8 |
| Principal Dwelling Unit with Lock-Off Unit | Conditional | 2.2.9 |
| Seniors Supportive or Assisted Housing | Conditional | |
| Single Detached House | Outright | 2.2.10 |
| Single Detached House with Secondary Suite | Conditional | 2.2.10 |
| Single Detached House, in combination with another Single Detached House | Conditional | 2.2.2 |
| Single Detached House with Secondary Suite, in combination with Single Detached House | Conditional | 2.2.2 |
| Townhouse | Conditional | 2.2.4, 2.2.11 |
| Triplex | Conditional | |
| Institutional Uses | | |
| Ambulance Station | Conditional | |
| Child Day Care Facility | Conditional | |
| Church | Conditional | |

| Use | Approval | Use-Specific Regulations |
|---|-------------|-----------------------------|
| Community Care Facility - Class A | Outright | 2.2.12 |
| Community Care Facility - Class B | Conditional | |
| Group Residence | Conditional | |
| Hospital | Conditional | |
| Public Authority Use, essential in these districts | Conditional | |
| School - Elementary or Secondary | Conditional | |
| Social Service Centre | Conditional | |
| Retail Uses | | |
| Farmers' Market | Conditional | 2.2.13 |
| Neighbourhood Grocery Store | Conditional | |
| Service Uses | | |
| Bed and Breakfast Accommodation | Conditional | |
| Short Term Rental Accommodation | Conditional | |
| Utility and Communication Uses | | |
| Public Utility | Conditional | |
| uncategorized | | |
| Accessory Buildings, customarily ancillary to any use listed in this section 2.1, other than Triplex, Townhouse or Freehold Rowhouse | Outright | 2.2.14 |
| Accessory Buildings, customarily ancillary to any use listed in this section 2.1, other than Triplex, Townhouse or Freehold Rowhouse, and not permitted as an outright approval use | Conditional | |
| Accessory Buildings, customarily ancillary to Triplex, Townhouse or Freehold Rowhouse | Conditional | 2.2.15 |
| Accessory Uses, customarily ancillary to any outright approval use listed in this section 2.1 | Outright | 2.2.16 |
| Accessory Uses, customarily ancillary to any conditional approval use listed in this section 2.1 | Conditional | |
| Deposition or extraction of material, which alters the configuration of the land | Conditional | |

2.2 Use-Specific Regulations

- 2.2.1 Duplex with secondary suite must have no more than 1 secondary suite for each dwelling unit.
- 2.2.2 The Director of Planning may permit a single detached house, single detached house with secondary suite, duplex, or duplex with secondary suite on a site in combination with a single detached house located in the rear yard if:

- (a) the site meets at least 1 of the following criteria:
 - (i) the rear or side property line of the site abuts a park or school site, with or without the intervention of a lane,
 - (ii) the site is a corner site, or
 - (iii) the lot depth is more than 52.0 m;
- (b) the total number of dwelling units on the site does not exceed 3, not including secondary suites; and
- (c) the Director of Planning considers the intent of this schedule and all applicable Council policies and guidelines.
- 2.2.3 The only non-dwelling use permitted in a mixed-use residential building is neighbourhood grocery store.
- 2.2.4 The Director of Planning may permit more than 1 townhouse or freehold rowhouse building on a site if the site has a minimum area of 703 m² and the Director of Planning considers the intent of this schedule and all applicable Council policies and guidelines.
- 2.2.5 Infill single detached house may be permitted, in combination with the retention of a building existing on the site prior to January 1, 1940, if:
 - (a) the total number of dwelling units on the site does not exceed 3; and
 - (b) the site meets at least 1 of the following criteria:
 - (i) the rear or side property line of the site abuts a park or school site, with or without the intervention of a lane,
 - (ii) the site is a corner site, or
 - (iii) the lot depth is more than 52.0 m.
- 2.2.6 Laneway house is subject to the R1-1 District Schedule and must be in combination with a single detached house or a single detached house with secondary suite, which is the only principal building on site.
- 2.2.7 Multiple conversion dwelling containing 2 dwelling units is permitted as an outright approval use if:
 - (a) there are no additions to the building;
 - (b) no housekeeping or sleeping units are created;
 - (c) the development complies with sections 3.9.2.6, 3.9.2.7 and 4.4 of this schedule; and
 - (d) no development permit is issued until the requisite permits required by other by-laws that relate to design, construction and safety of buildings are issuable.
- 2.2.8 Multiple conversion dwelling that is not permitted as an outright approval use, resulting from the conversion of a building existing as of May 15, 2013, may be permitted as a conditional approval use if:

- (a) the Director of Planning considers the quality and liveability of the resulting units, the suitability of the building for conversion in terms of age and size and the impact of the conversion on adjacent properties;
- (b) there are no additions to buildings constructed on or after January 1, 1940, except additions up to a maximum of 5 m² used as exits:
- (c) no housekeeping or sleeping units are created; and
- (d) there are no more than 3 dwelling units.
- 2.2.9 Principal dwelling unit with lock-off unit may be permitted only in a townhouse, triplex or freehold rowhouse and there may be:
 - (a) no more than 1 lock-off unit for every 3 principal dwelling units in a multiple dwelling, except that the Director of Planning may permit a higher ratio if the Director of Planning considers the intent of this schedule and all applicable Council policies and guidelines; and
 - (b) no more than 1 lock-off unit for every freehold rowhouse.
- 2.2.10 Where a single detached house or single detached house with secondary suite is the only principal building on a site, it must comply with the **R1-1 District Schedule**.
- 2.2.11 Townhouse in a courtyard configuration may be permitted only in the RM-7AN district.
- 2.2.12 Community care facility class A is subject to the regulations, variations, and relaxations that apply to single detached house.
- 2.2.13 Farmers' market may be permitted if the Director of Planning considers the appropriateness of the use with respect to compatibility with nearby sites, parking, traffic, noise, hours of operation, size of facility and pedestrian amenity.
- 2.2.14 Accessory buildings customarily ancillary to any of the uses listed in section **2.1** of this schedule, other than those ancillary to townhouse, triplex or freehold rowhouse, are permitted as an outright approval use if:
 - (a) no accessory building exceeds 3.7 m in height, measured to:
 - (i) the highest point of a flat roof,
 - (ii) the deck line of a mansard roof, or
 - (iii) the mean height between the eaves and the ridge of a gable, hip or gambrel roof, provided that no portion of an accessory building exceeds 4.6 m in height;
 - (b) all accessory buildings are located:
 - (i) within 7.9 m of the ultimate rear property line,

Distance from ultimate

centre line of lane

- at least 3.6 m from the ultimate centre line of any rear or flanking lane, and
- (iii) at least 1.5 m from a flanking street:
- the total floor area of all accessory buildings, measured to the extreme outer limits of the building, does not exceed 48 m²;
- (d) the combined building width for all accessory buildings does not exceed 80% of the width of the site at the rear property line:
- (e) the separation from any residential building is 3.7 m; and
- roof decks and decks are not located on an accessory building.
- 2.2.15 Accessory buildings customarily ancillary to townhouse, triplex or freehold rowhouse may be permitted as a conditional approval use if:

Distance from ultimate Accessory rear property line building Distance from flanking street Separation from R residential building Flanking street **Principal**

CI

Diagram: Building placement for accessory

Lane

buildings

Building width

CL Centre line F Front yard Rear yard Property line Side yard

Street

building

- no accessory building exceeds 3.7 m in height, measured to:
 - the highest point of a flat roof, (i)
 - the deck line of a mansard roof, or (ii)
 - (iii) the mean height between the eaves and the ridge of a gable, hip or gambrel roof, provided that no portion of an accessory building may exceed 4.6 m in height;
- all accessory buildings are located:
 - (i) within 7.9 m of the ultimate rear property line,
 - at least 3.6 m from the ultimate centre line of any rear or flanking lane, and
 - (iii) at least 1.5 m from a flanking street;
- (c) the total floor area of all accessory buildings, measured to the extreme outer limits of the building, does not exceed 48 m², except that the Director of Planning may increase the total floor area of all accessory buildings to a maximum of 24 m² for each dwelling unit, not including lock-off units, if the Director of Planning considers the intent of this schedule and all applicable Council policies and guidelines;

- (d) the combined building width for all accessory buildings does not exceed 30% of the width of the site at the rear property line, except that the Director of Planning may increase the maximum building width up to 80%, if the Director of Planning considers the intent of this schedule and all applicable Council policies and guidelines;
- (e) the separation from any residential building is at least 3.7 m; and
- (f) roof decks and decks are not located on an accessory building.
- 2.2.16 Accessory parking spaces customarily ancillary to any outright approval use listed in section 2.1 of this schedule must comply with the provisions of section 2.2.14(b) above.

3 DENSITY, FORM AND PLACEMENT REGULATIONS

This section contains density, form and placement regulations organized by use.

3.1 Townhouse - Courtyard Configuration

Townhouse in a courtyard configuration is subject to the following regulations.

3.1.1 Density and Floor Area

- 3.1.1.1 The maximum floor space ratio is 0.60, except that the Director of Planning may increase the permitted floor space ratio to a maximum of 1.20 if the Director of Planning considers the intent of this schedule, all applicable Council policies and guidelines, and submission of any advisory group, property owner or tenant.
- 3.1.1.2 The total number of dwelling units on a site, excluding lock-off units, must not exceed:
 - (a) 100 units per hectare of site area where the floor space ratio does not exceed 0.90; or
 - (b) 132 units per hectare of site area where the floor space ratio exceeds 0.90.

3.1.2 Building Form and Placement

| | Regulations | RM-7AN |
|---------|--|----------------------|
| 3.1.2.1 | Minimum site area | 703 m² |
| 3.1.2.2 | Minimum site frontage | 12.8 m |
| 3.1.2.3 | Maximum building height for: | |
| | (a) a building other than a rear building | 10.7 m and 3 storeys |
| | (b) a rear building | 7.7 m and 2 storeys |
| 3.1.2.4 | Minimum front yard depth on sites with a depth of: | |
| | (a) 27.4 m or more | 6.1 m |
| | (b) less than 27.4 m | 4.9 m |
| 3.1.2.5 | Minimum side yard width | 1.2 m |
| 3.1.2.6 | Minimum rear yard depth | 1.8 m |
| 3.1.2.7 | Maximum site coverage for all buildings | 55% of the site area |

| | Regulations | RM-7AN |
|----------|--|----------------------|
| 3.1.2.8 | Maximum area of impermeable materials | 70% of the site area |
| 3.1.2.9 | Maximum building width for sites having a width of at least 24.0 m | 22.0 m |
| 3.1.2.10 | Minimum separation between: | |
| | (a) buildings located on a site frontage | 2.4 m |
| | (b) rear buildings | 2.4 m |
| | (c) buildings located on a site frontage and rear buildings | 7.3 m |

Building Height

- 3.1.2.11 Despite the maximum building height in section 3.1.2.3(a) above, the third storey of a building must be a partial storey not exceeding 50% of the storey immediately below.
- 3.1.2.12 Despite the maximum building height in section 3.1.2.3(b) above, the second storey of a rear building must be a partial storey not exceeding 50% of the storey immediately below.
- 3.1.2.13 The Director of Planning may vary the maximum building height for a building that is not a rear building to a height not exceeding 11.5 m and 4 storeys if the fourth storey is a partial storey not exceeding 60% of the storey immediately below, if the Director of Planning considers the intent of this schedule and all applicable Council policies and guidelines.
- 3.1.2.14 The Director of Planning may vary the maximum building height for a rear building to a height not exceeding 9.5 m and 2 storeys, unless the rear building is within 4.9 m of adjacent properties, if the Director of Planning considers the intent of this schedule and all applicable Council policies and guidelines.

Diagram: Building separation for townhouse in a courtyard configuration

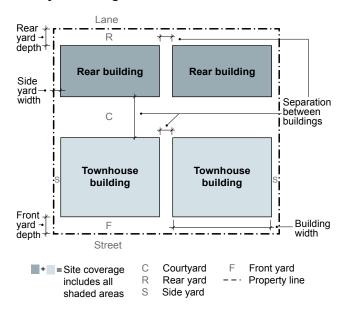
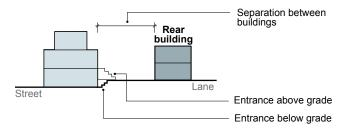


Diagram: Building separation for townhouse in a courtyard configuration



Building Separation

- 3.1.2.15 Minimum separation between townhouse buildings must be measured from the closest portion of the exterior side wall of any other townhouse building on the site.
- 3.1.2.16 Despite the minimum building separation in section **3.1.2.10(c)** above, where an entrance located at or above 1.5 m of grade, or more than 0.6 m below grade, is connected by stairs that project into a courtyard, the separation between buildings must be at least 9.1 m.
- 3.1.2.17 The Director of Planning may vary the minimum building separation if the Director of Planning considers the intent of this schedule and all applicable Council policies and guideline

Discretion to Vary Other Regulations

- 3.1.2.18 If the Director of Planning considers the intent of this schedule and all applicable Council policies and guidelines, the Director of Planning may vary:
 - (a) the minimum front yard depth on sites less than 27.4 m in depth;
 - (b) the maximum area of impermeable materials; and
 - (c) the maximum building width.

3.2 Townhouse - Other Than in a Courtyard Configuration

Townhouse, other than in a courtyard configuration, is subject to the following regulations.

3.2.1 Density and Floor Area

- 3.2.1.1 The maximum floor space ratio is 0.60, except that the Director of Planning may increase the permitted floor space ratio to a maximum of 1.20, if the Director of Planning considers the intent of this schedule, all applicable Council policies and guidelines, and submission of any advisory group, property owner or tenant.
- 3.2.1.2 The total number of dwelling units on a site, excluding lock-off units, must not exceed:
 - (a) 100 units per hectare of site area where the floor space ratio does not exceed 0.90; or
 - (b) 132 units per hectare of site area where the floor space ratio exceeds 0.90.

3.2.2 Building Form and Placement

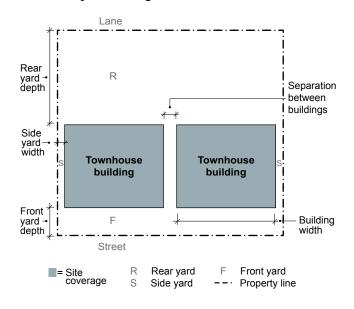
| | Regulations | RM-7 and RM-7N | RM-7AN |
|---------|--|-----------------------|------------------|
| 3.2.2.1 | Minimum site area for: | | |
| | (a) 1 townhouse building on a site | 445 m² | |
| | (b) more than 1 townhouse building on a site | 703 | 3 m ² |
| 3.2.2.2 | Minimum site frontage | 12. | 8 m |
| 3.2.2.3 | Maximum building height | 10.7 m and 3 storeys | |
| 3.2.2.4 | Minimum front yard depth on sites with a depth of: | | |
| | (a) 27.4 m or more | 6.1 m | |
| | (b) less than 27.4 m | 4.9 m | |
| 3.2.2.5 | Minimum side yard width | 1.2 m | |
| 3.2.2.6 | Minimum rear yard depth | no minimum | 1.8 m |
| 3.2.2.7 | Maximum site coverage for all buildings | 55% of the site area | |
| 3.2.2.8 | Maximum area of impermeable materials | 70% of the site area | |
| 3.2.2.9 | Maximum building depth | 40% of the site depth | |

| | Regulations | RM-7 and RM-7N | RM-7AN |
|----------|--|-------------------|--------|
| 3.2.2.10 | Maximum building width for sites having a width of at least 24.0 m | 22.0 m | |
| 3.2.2.11 | Minimum separation between buildings | 2.4 | ł m |

Building Height

- 3.2.2.12 Despite the maximum building height in section 3.2.2.3 above, the third storey of a building must be a partial storey not exceeding 50% of the storey immediately below.
- 3.2.2.13 The Director of Planning may vary the maximum building height for a building that is not a rear building to a height not exceeding:
 - (a) 11.5 m and 4 storeys if the fourth storey is a partial storey not exceeding 60% of the storey immediately below; or
 - (b) 11.5 m and 3 storeys for a site that is encumbered by a right of way granted to the Greater Vancouver Sewerage and Drainage District; or

Diagram: Building placement for townhouse in a non courtyard configuration



if the Director of Planning considers the intent of this schedule and all applicable Council policies and guidelines.

Building Separation

3.2.2.14 Minimum separation between townhouse buildings must be measured from the closest portion of the exterior side wall of any other townhouse building on the site.

Discretion to Vary Other Regulations

- 3.2.2.15 If the Director of Planning first considers the intent of this schedule and all applicable Council policies and guidelines, the Director of Planning may vary:
 - (a) the minimum site area for 1 townhouse building on a site;
 - (b) the minimum front yard depth on sites less than 27.4 m in depth;
 - (c) the maximum area of impermeable materials;
 - (d) the maximum building depth; and

(e) the maximum building width.

3.3 Freehold Rowhouse

Freehold rowhouse is subject to the following regulations.

3.3.1 Density and Floor Area

- 3.3.1.1 The maximum floor space ratio is 0.60, except that the Director of Planning may increase the permitted floor space ratio to a maximum of 1.20, if the Director of Planning considers the intent of this schedule and all applicable Council policies and guidelines, and submission of any advisory group, property owner or tenant.
- 3.3.1.2 The total number of dwelling units on a site, excluding lock-off units, must not exceed:
 - (a) 100 units per hectare of site area where the floor space ratio does not exceed 0.90; or
 - (b) 132 units per hectare of site area where the floor space ratio exceeds 0.90.

3.3.2 Building Form and Placement

| | Regulations | RM-7 and RM-7N | RM-7AN |
|---------|--|-----------------------|--------|
| 3.3.2.1 | Minimum site area for: | | |
| | (a) 1 freehold rowhouse building on a site | 445 m² | |
| | (b) more than 1 freehold rowhouse building on a site | 703 m² | |
| 3.3.2.2 | Maximum building height | 10.7 m and 3 storeys | |
| 3.3.2.3 | Minimum front yard depth on sites with a depth of: | | |
| | (a) 27.4 m or more | 6.1 m | |
| | (b) less than 27.4 m | 4.9 m | |
| 3.3.2.4 | Minimum side yard width | 1.2 m | |
| 3.3.2.5 | Minimum rear yard depth | no minimum | 1.8 m |
| 3.3.2.6 | Maximum site coverage for all buildings | 55% of the site area | |
| 3.3.2.7 | Maximum area of impermeable materials | 70% of the site area | |
| 3.3.2.8 | Maximum building depth | 40% of the site depth | |

| | Regulations | RM-7 and RM-7N | RM-7AN |
|---------|--------------------------------------|-------------------|--------|
| 3.3.2.9 | Minimum separation between buildings | 2.4 m | |

Building Height

3.3.2.10 Despite the maximum building height in section 3.3.2.2 above, the third storey of a building must be a partial storey not exceeding 50% of the storey immediately below.

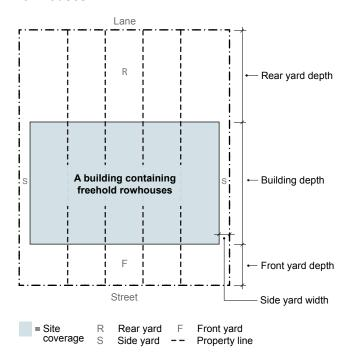
Building Separation

3.3.2.11 Minimum separation between freehold rowhouse buildings must be measured from the closest portion of the exterior side wall of any other freehold rowhouse building on the site.

Discretion to Vary Other Regulations

- 3.3.2.12 If the Director of Planning considers the intent of this schedule and all applicable Council policies and guidelines, the Director of Planning may vary:
 - (a) the minimum site area for 1 freehold rowhouse building on a site; and
 - (b) the minimum front yard depth on sites less than 27.4 m in depth.

Diagram: Building placement for freehold rowhouses



3.4 Triplex

Triplex is subject to the following regulations.

3.4.1 Density and Floor Area

- 3.4.1.1 The maximum floor space ratio is 0.60, except that for sites that are less than 445 m² in size or with a frontage less than 12.8 m, the Director of Planning may increase the permitted floor space ratio to a maximum of 0.90, if the Director of Planning considers the intent of this schedule, all applicable Council policies and guidelines, and submission of any advisory group, property owner or tenant.
- 3.4.1.2 The total number of dwelling units on a site, excluding lock-off units, must not exceed 100 units per hectare of site area.

3.4.2 Building Form and Placement

| | Regulations | RM-7 and RM-7N | RM-7AN |
|---------|--|-----------------------|--------|
| 3.4.2.1 | Minimum site area | 303 m² | |
| 3.4.2.2 | Maximum building height | 10.7 m and 3 storeys | |
| 3.4.2.3 | Minimum front yard depth on sites with a depth of: | | |
| | (a) 27.4 m or more | 6.1 m | |
| | (b) less than 27.4 m | 4.9 m | |
| 3.4.2.4 | Minimum side yard width | 1.2 m | |
| 3.4.2.5 | Minimum rear yard depth | no minimum | 1.8 m |
| 3.4.2.6 | Maximum site coverage for all buildings | 55% of the site area | |
| 3.4.2.7 | Maximum area of impermeable materials | 70% of the site area | |
| 3.4.2.8 | Maximum building depth | 40% of the site depth | |
| 3.4.2.9 | Maximum building width for sites having a width of at least 24.0 m | 22.0 m | |

Site Area

3.4.2.10 The Director of Planning may reduce minimum site area if the lot was on record in the Land Title Office prior to May 15, 2013 and if the Director of Planning considers the intent of this schedule, all applicable Council policies and guidelines, the quality and liveability of the resulting units and the impact on neighbouring properties.

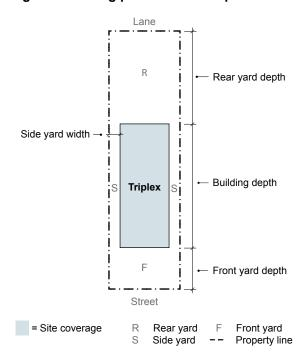
Building Height

3.4.2.11 Despite the maximum building height in section 3.4.2.2 above, the third storey of a building must be a partial storey not exceeding 50% of the storey immediately below.

Discretion to Vary Other Regulations

- 3.4.2.12 If the Director of Planning considers the intent of this schedule and all applicable Council policies and guidelines, the Director of Planning may vary:
 - (a) the minimum front yard depth on sites less than 27.4 m in depth;
 - (b) the maximum area of impermeable materials;
 - (c) the maximum building depth; and
 - (d) the maximum building width.

Diagram: Building placement for triplex



3.5 Duplex and Duplex with Secondary Suite

Duplex and duplex with secondary suite are subject to the following regulations.

3.5.1 Density and Floor Area

3.5.1.1 The maximum floor space ratio is 0.75.

3.5.2 Building Form and Placement

| | Regulations | RM-7 and RM-7N | RM-7AN |
|---------|--|-----------------------|--------|
| 3.5.2.1 | Minimum site area | 303 m² | |
| 3.5.2.2 | Maximum building height | 10.7 m and 3 storeys | |
| 3.5.2.3 | Minimum front yard depth on sites with a depth of: | | |
| | (a) 27.4 m or more | 6.1 m | |
| | (b) less than 27.4 m | 4.9 m | |
| 3.5.2.4 | Minimum side yard width | 1.2 m | |
| 3.5.2.5 | Minimum rear yard depth | no minimum | 1.8 m |
| 3.5.2.6 | Maximum site coverage for all buildings | 45% of the site area | |
| 3.5.2.7 | Maximum area of impermeable materials | 70% of the site area | |
| 3.5.2.8 | Maximum building depth | 40% of the site depth | |

Site Area

3.5.2.9 The Director of Planning may reduce minimum site area if the lot was on record in the Land Title Office prior to May 15, 2013 and if the Director of Planning considers the intent of this schedule, all applicable Council policies and guidelines, the quality and liveability of the resulting units and the impact on neighbouring properties.

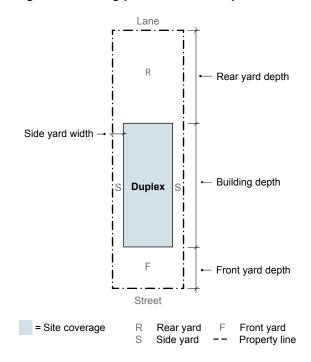
Building Height

3.5.2.10 Despite the maximum building height in section **3.5.2.2** above, the third storey of a building must be a partial storey not exceeding 50% of the storey immediately below.

Building Depth

3.5.2.11 The Director of Planning may increase the maximum building depth to accommodate building features designed to reduce energy consumption in a zero emission building, if the Director of Planning considers the intent of this schedule and all applicable Council policies and guidelines.

Diagram: Building placement for duplex



3.6 Duplex in combination with a Single Detached House and Duplex with Secondary Suite in combination with a Single Detached House

Duplex or duplex with secondary suite, in combination with a single detached house in the rear yard, are subject to the following regulations.

3.6.1 Density and Floor Area

- 3.6.1.1 The maximum floor space ratio is 0.75, except that the Director of Planning may increase the permitted floor space ratio to a maximum of 0.85, if the Director of Planning considers the intent of this schedule, all applicable Council policies and guidelines, and submission of any advisory group, property owner or tenant.
- 3.6.1.2 Despite section **3.6.1.1** above, no more than 0.20 floor space ratio may be allocated to the single detached house in the rear yard.

3.6.2 Building Form and Placement

| | Regulations | RM-7 and RM-7N | RM-7AN |
|---------|---|----------------------|--------|
| 3.6.2.1 | Minimum site area | 303 m² | |
| 3.6.2.2 | Maximum building height for: | | |
| | (a) a building other than a rear building | 10.7 m and 3 storeys | |
| | (b) a rear building | 7.7 m and 2 storeys | |
| 3.6.2.3 | Minimum front yard depth on sites with a depth of: | | |
| | (a) 27.4 m or more | 6.1 m | |
| | (b) less than 27.4 m | 4.9 m | |
| 3.6.2.4 | Minimum side yard width | 1.2 m | |
| 3.6.2.5 | Minimum rear yard depth | no minimum | 1.8 m |
| 3.6.2.6 | Maximum site coverage for all buildings | 45% of the site area | |
| 3.6.2.7 | Maximum area of impermeable materials | 70% of the site area | |
| 3.6.2.8 | Minimum separation between principal buildings, measured across the width of the site | 4.9 m | |

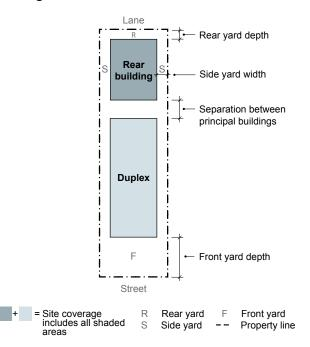
Building Height

- 3.6.2.9 Despite the maximum building height in section 3.6.2.2(a) above, the third storey of a building must be a partial storey not exceeding 50% of the storey immediately below.
- 3.6.2.10 Despite the maximum building height in section 3.6.2.2(b) above, the second storey of a rear building must be a partial storey not exceeding 50% of the storey immediately below.
- 3.6.2.11 The Director of Planning may vary the maximum building height for a rear building if the Director of Planning considers the intent of this schedule and all applicable Council policies and guidelines.

Building Separation

3.6.2.12 The Director of Planning may vary the minimum separation between principal buildings if the Director of Planning considers the intent of this schedule and all applicable Council policies and guidelines.

Diagram: Building placement for 2 principal buildings on site



3.7 Single Detached House in combination with a Single Detached House and Single Detached House with Secondary Suite in combination with a Single Detached House

Single detached house or single detached house with secondary suite, in combination with a single detached house in the rear yard, are subject to the following regulations.

3.7.1 Density and Floor Area

- 3.7.1.1 The maximum floor space ratio is 0.60, except that the Director of Planning may increase the permitted floor space ratio to a maximum of 0.85, if the Director of Planning considers the intent of this schedule, all applicable Council policies and guidelines, and submission of any advisory group, property owner or tenant.
- 3.7.1.2 Despite section **3.7.1.1** above, no more than 0.20 floor space ratio may be allocated to the single detached house in the rear yard.

3.7.2 Building Form and Placement

| | Regulations | RM-7 and RM-7N | RM-7AN |
|---------|---|----------------------|-----------|
| 3.7.2.1 | Minimum site area | 303 m² | |
| 3.7.2.2 | Maximum building height for: | | |
| | (a) a building other than a rear building | 9.5 m and | 2 storeys |
| | (b) a rear building | 7.7 m and | 2 storeys |
| 3.7.2.3 | Minimum front yard depth on sites with a depth of: | | |
| | (a) 27.4 m or more | 6.1 | m |
| | (b) less than 27.4 m | 4.9 |) m |
| 3.7.2.4 | Minimum side yard width | 1.2 m | |
| 3.7.2.5 | Minimum rear yard depth | no minimum | 1.8 m |
| 3.7.2.6 | Maximum site coverage for all buildings | 45% of the site area | |
| 3.7.2.7 | Maximum area of impermeable materials | 70% of the site area | |
| 3.7.2.8 | Minimum separation between principal buildings, measured across the width of the site | 4.9 m | |

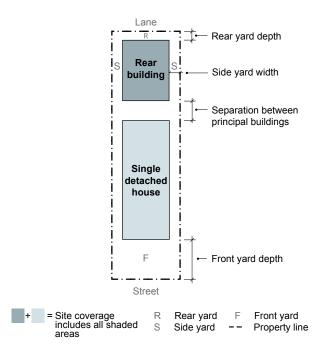
Building Height

- 3.7.2.9 Despite the maximum building height in section 3.7.2.2(b) above, the second storey of a rear building must be a partial storey not exceeding 50% of the storey immediately below.
- 3.7.2.10 The Director of Planning may vary the maximum building height for a rear building if the Director of Planning considers the intent of this schedule and all applicable Council policies and guidelines.

Building Separation

3.7.2.11 The Director of Planning may vary the minimum separation between principal buildings if the Director of Planning considers the intent of this schedule and all applicable Council policies and guidelines.

Diagram: Building placement for 2 principal buildings on a site



3.8 Infill Single Detached House

Infill single detached house is subject to the following regulations.

3.8.1 Density and Floor Area

- 3.8.1.1 The maximum floor space ratio is 0.60 for the overall site, except that on a site where a residential building:
 - (a) existing prior to January 1, 1940 is retained, the maximum floor space ratio for the overall site must not exceed 0.90, except that no more than 0.20 floor space ratio may be allocated to an infill single detached house at the rear of the site; or
 - (b) not existing prior to January 1, 1940 is retained, if the Director of Planning considers the intent of this schedule, all applicable Council policies and guidelines, and submission of any advisory group, property owner or tenant, the Director of Planning may increase the permitted floor space ratio to a maximum of 0.85, except that no more than 0.20 floor space ratio may be allocated to an infill single detached house at the rear of the site.

3.8.2 Building Form and Placement

| | Regulations | RM-7 and RM-7N | RM-7AN |
|---------|--|----------------------|--------|
| 3.8.2.1 | Minimum site area | 303 m² | |
| 3.8.2.2 | Maximum building height | 7.7 m or 2 storeys | |
| 3.8.2.3 | Minimum side yard width | 1.2 m | |
| 3.8.2.4 | Minimum rear yard depth | no minimum | 1.8 m |
| 3.8.2.5 | Maximum site coverage for all buildings | 45% of the site area | |
| 3.8.2.6 | Maximum area of impermeable materials | 70% of the site area | |
| 3.8.2.7 | Minimum separation between infill and existing building, measured across the width of the site | 4.9 m | |

Site Area

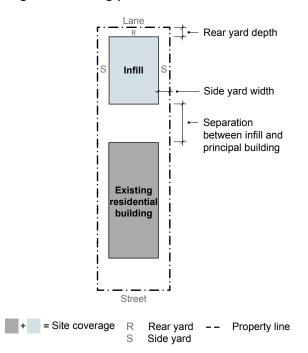
- 3.8.2.8 The Director of Planning may reduce the minimum site area if:
 - (a) the lot was on record in the Land Title Office for Vancouver prior to May 15, 2013; and
 - (b) the infill single detached house is in combination with the retention of a residential building existing on the site prior to January 1, 1940,

if the Director of Planning considers the intent of this schedule, all applicable Council policies and guidelines, quality and liveability of the resulting units and the impact on neighbouring properties.

Building Height

- 3.8.2.9 Despite the maximum building height in section 3.8.2.2 above, the second storey of an infill building must be a partial storey not exceeding 50% of the storey immediately below.
- 3.8.2.10 The Director of Planning may vary the maximum building height for an infill single detached house if the Director of Planning considers the intent of this schedule and all applicable Council policies and guidelines.

Diagram: Building placement for infill



Discretion to Vary Other Regulations

- 3.8.2.11 If the Director of Planning considers the intent of this schedule and all applicable Council policies and guidelines, the Director of Planning may vary:
 - (a) the maximum building depth of the existing residential building to permit an infill single detached house; and
 - (b) the minimum separation between an existing residential building and an infill single detached house.

3.9 Multiple Conversion Dwelling

Multiple conversion dwelling is subject to the following regulations.

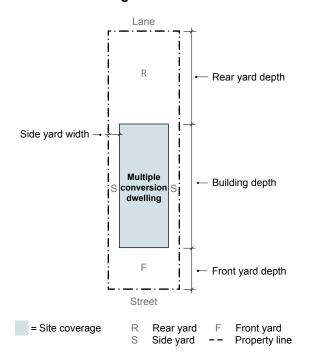
3.9.1 Density and Floor Area

- 3.9.1.1 The maximum floor space is 0.60, except that on a site where a building:
 - (a) existing prior to January 1, 1940 is retained, the maximum floor space ratio must not exceed 0.90; or
 - (b) not existing prior to January 1, 1940 is retained, the maximum floor space ratio must not exceed 0.85, if the Director of Planning considers the intent of this schedule, all applicable Council policies and guidelines, and submission of any advisory group, property owner or tenant.

3.9.2 Building Form and Placement

| | Regulations | RM-7 and RM-7N | RM-7AN |
|---------|--|-----------------------|-----------|
| 3.9.2.1 | Minimum site area for multiple conversion dwelling containing more than 2 dwelling units | 303 m² | |
| 3.9.2.2 | Maximum building height | 9.5 m or | 2 storeys |
| 3.9.2.3 | Minimum front yard depth on sites with a depth of: | | |
| | (a) 27.4 m or more | 6.1 m | |
| | (b) less than 27.4 m | 4.9 m | |
| 3.9.2.4 | Minimum side yard width | 1.2 m | |
| 3.9.2.5 | Minimum rear yard depth | no minimum | 1.8 m |
| 3.9.2.6 | Maximum site coverage for all buildings | 45% of the site area | |
| 3.9.2.7 | Maximum area of impermeable materials | 70% of the site area | |
| 3.9.2.8 | Maximum building depth | 40% of the site depth | |

Diagram: Building placement for multiple conversion dwelling



3.10 Seniors Supportive or Assisted Housing

Seniors supportive or assisted housing is subject to the following regulations.

3.10.1 Density and Floor Area

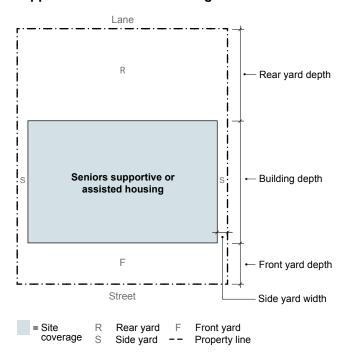
- 3.10.1.1 The maximum floor space is 0.60, except that the Director of Planning may increase the permitted floor space ratio to a maximum of:
 - (a) 1.20 on sites with a minimum frontage of 12.8 m; or
 - (b) 0.90 on sites with a minimum frontage less than 12.8 m,

if the Director of Planning considers the intent of this schedule and all applicable Council policies and guidelines, and submission of any advisory group, property owner or tenant.

3.10.2 Building Form and Placement

| | Regulations | RM-7 and RM-7N | RM-7AN |
|----------|--|-----------------------|--------|
| 3.10.2.1 | Minimum site area | 445 m² | |
| 3.10.2.2 | Maximum building height | 9.5 m and 2 storeys | |
| 3.10.2.3 | Minimum front yard depth on sites with a depth of: | | |
| | (a) 27.4 m or more | 6.1 | m |
| | (b) less than 27.4 m | 4.9 | m |
| 3.10.2.4 | Minimum side yard width | 1.2 m | |
| 3.10.2.5 | Minimum rear yard depth | no minimum | 1.8 m |
| 3.10.2.6 | Maximum site coverage for all buildings | 45% of the site area | |
| 3.10.2.7 | Maximum area of impermeable materials | 70% of the site area | |
| 3.10.2.8 | Maximum building depth | 40% of the site depth | |

Diagram: Building placement for seniors supportive or assisted housing



3.11 Other Uses

Uses not regulated by sections 3.1 to 3.10 of this schedule are subject to the following regulations, except:

- (a) single detached house and single detached house with secondary suite, as the only principal building on a site, which are regulated by the R1-1 District Schedule; and
- (b) laneway house, which is only permitted in combination with those uses described in section 3.11(a) above.

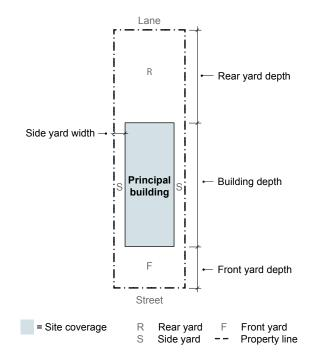
3.11.1 Density and Floor Area

3.11.1.1 The maximum floor space ratio is 0.60.

3.11.2 Building Form and Placement

| | Regulations | RM-7 and RM-7N | RM-7AN |
|----------|--|-----------------------|--------|
| 3.11.2.1 | Maximum building height | 9.5 m and 2 storeys | |
| 3.11.2.2 | Minimum front yard depth on sites with a depth of: | | |
| | (a) 27.4 m or more | 6.1 m | |
| | (b) less than 27.4 m | 4.9 m | |
| 3.11.2.3 | Minimum side yard width | 1.2 m | |
| 3.11.2.4 | Minimum rear yard depth | no minimum 1.8 m | |
| 3.11.2.5 | Maximum site coverage for all buildings | 45% of the site area | |
| 3.11.2.6 | Maximum area of impermeable materials | 70% of the site area | |
| 3.11.2.7 | Maximum building depth | 40% of the site depth | |

Diagram: Building placement for other uses



4 GENERAL REGULATIONS

All uses in these districts, except single detached house or single detached house with secondary suite, as the only principal building on the site and laneway house, are subject to the following regulations.

4.1 Computation of Floor Area

- 4.1.1 Computation of floor area must include:
 - (a) all floors, including earthen floor, measured to the extreme outer limits of the building including accessory buildings;
 - (b) stairways, fire escapes, elevator shafts, and other features that the Director of Planning considers similar to the foregoing, measured by their gross cross-sectional areas and included in the measurements for each floor at which they are located; and
 - (c) where the distance from a floor located no more than 2.0 m above finished grade to the floor above, or where there is no floor above, to the top of the roof joists, exceeds 3.7 m, an amount equal to the area of the floor below the excess height, except that the Director of Planning may exclude an area designed with venting skylights, opening clerestory windows or other similar features if:
 - (i) in the opinion of the Director of Planning, the area is designed to reduce energy consumption or improve natural light and ventilation, and
 - (ii) the area excluded does not exceed 1% of the permitted floor area.

4.1.2 Computation of floor area must exclude:

- (a) balconies and decks, and any other appurtenances that the Director of Planning considers similar to the foregoing, provided that the total area of these exclusions does not exceed 12% of the permitted floor area for townhouse, triplex and freehold rowhouse and 8% of the permitted floor area for all other uses:
- (b) patios and roof decks, if the Director of Planning considers the impact on privacy and overlook;
- (c) for townhouse, triplex and freehold rowhouse, where floors are used for:
 - (i) off-street parking and loading, those floors or portions thereof which are located underground, provided that the maximum exclusion for a parking space does not exceed 7.3 m in length,
 - (ii) bicycle storage located below base surface, or, if located at or above base surface, contained in an accessory building customarily ancillary to townhouse, triplex and freehold rowhouse, and which complies with section 2.2.15 of this schedule, and
 - (iii) heating and mechanical equipment, or uses that the Director of Planning considers similar to the foregoing, any of which are located below the base surface;
- (d) for dwelling uses other than townhouse, triplex and freehold rowhouse, where floors are used for offstreet parking and loading, or bicycle storage in multiple conversion dwellings containing 3 dwelling units, or uses that the Director of Planning considers similar to the foregoing:

- (i) those floors or portions thereof not exceeding 7.3 m in length, which are located in an accessory building which complies with section 2.2.14 of this schedule, or in an infill single detached house or principal building located within 7.9 m of the ultimate rear property line, up to a maximum of 48 m², and
- (ii) on sites with no developed secondary access, those floors or portions thereof not exceeding 7.3 m in length and minimum required manoeuvring aisle, which are located either in a principal building, an accessory building, or an infill single detached house up to a maximum area that the Director of Planning may determine, if the Director of Planning considers the intent of this schedule and all applicable Council policies and guidelines;
- (e) for non-dwelling uses, where floors are used for off-street parking and loading, heating and mechanical equipment, or uses that the Director of Planning considers similar to the foregoing, those floors or portions thereof not exceeding 7.3 m in length, which are located in an accessory building located within 7.9 m of the ultimate rear property line, or below base surface;
- (f) areas of undeveloped floors that are located:
 - (i) above the highest storey or partial storey, and to which there is no permanent means of access other than a hatch, or
 - (ii) adjacent to a storey or partial storey with a ceiling height of less than 1.2 m;
- (g) floors located at or below finished grade with a ceiling height of less than 1.2 m;
- (h) entries, porches and verandahs, and covered porches above the first storey if:
 - (i) the side facing the street, side property line or rear property line, courtyard, park or school, is open or protected by guards that do not exceed the required minimum height,
 - (ii) the total area of these exclusions, when combined with the balcony and deck exclusions under section **4.1.2(a)** above, does not exceed 16% of the permitted floor area for townhouses and triplexes and 13% of the permitted floor area for all other uses,
 - (iii) the ceiling height, excluding roof structures, of the total area being excluded does not exceed 3.1 m measured from the entry, porch or verandah floor, and
 - (iv) for duplex and duplex with secondary suite, the depth of the total area being excluded for covered porches above the first storey does not exceed 1.8 m;
- (i) for townhouse, triplex and freehold rowhouse, all residential storage area above or below base surface, except that if residential storage area above base surface exceeds 3.7 m² per dwelling unit, there will be no exclusion for any of the residential storage area above base surface for that unit;
- above grade floor area built as open to below, designed in combination with venting skylights, opening clerestory windows or other similar features that in the opinion of the Director of Planning, reduce energy consumption or improve natural light and ventilation to a maximum exclusion of 1% of permitted floor area;
- (k) for duplex and duplex with secondary suite, areas of floors existing, proposed or as may be extended over open-to-below space located directly below sloping roof rafters or a sloping ceiling where the

ceiling is directly attached to the underside of sloping roof rafters, and where the roof joists have a minimum 7:12 pitch and the related ceiling maintains the same pitch as the roof joists if:

- (i) the distance from the floor to any part of the roof rafters or ceiling is no higher than 2.3 m and no lower than 1.2 m, both measured vertically, and
- (ii) the excluded floor area does not exceed 10% of the permitted total floor area,
- and despite the definition of "partial storey" in **Section 2** of this by-law, for the purposes of this schedule the maximum permitted floor area contained in a partial storey must not include floor area excluded in this section **4.1.2(k)**; and
- (I) unconditioned floor areas with a ceiling height or height to the underside of joists of less than 2.0 m, located below the floors of entries, porches and verandahs complying with section 4.1.2(h) above, to which there is no access from the interior of the building.

4.2 Dwelling Unit Density: Calculation

4.2.1 Where the calculation of dwelling units per hectare results in a fractional number, the number must be rounded down.

4.3 Yards: Projections

4.3.1 For townhouses and triplexes, portions of basement floor area directly below entries, porches and verandahs may project up to 1.8 m into the required front yard and this projection will not be included in the calculation of building depth.

4.4 Site Coverage and Impermeability: Measurement

4.4.1 The maximum area of impermeable materials includes site coverage for all buildings.

4.5 Building Depth: Measurement

4.5.1 Maximum building depth means the maximum distance between the required minimum front yard and the rear of a principal building, measured prior to any required lane dedication.

4.6 Horizontal Angle of Daylight

- 4.6.1 Each habitable room must have at least 1 window on an exterior wall of a building.
- 4.6.2 For the purposes of section 4.6.1 above, habitable room means any room except a bathroom or kitchen.
- 4.6.3 Each exterior window must be located so that a plane or planes extending from the window and formed by an angle of 50 degrees, or 2 angles with a sum of 70 degrees, will encounter no obstruction over a distance of 24.0 m.

- 4.6.4 The plane or planes referred to in section **4.6.3** above must be measured horizontally from the centre of the bottom of each window.
- 4.6.5 An obstruction referred to in section 4.6.3 above means:
 - (a) any part of the same building excluding permitted projections; or
 - (b) the largest building permitted on any adjoining site.
- 4.6.6 The Director of Planning may vary the horizontal angle of daylight requirement if:
 - (a) the Director of Planning considers the intent of this schedule and all applicable Council policies and guidelines; and
 - (b) the minimum distance of unobstructed view is at least 2.4 m.

4.7 External Design

- 4.7.1 For the purpose of this section 4.7, a main entrance means a door facing a street not being a lane, which is visible from the street and is located at or within 1.8 m of grade, or connected to grade by stairs or a ramp.
- 4.7.2 In a duplex or a duplex with secondary suite, on a site with 1 principal building:
 - (a) there must be 1 main entrance to each principal dwelling unit;
 - (b) on a corner site, 1 main entrance must face the front street and 1 main entrance must face the flanking street;
 - (c) there must be an entry, porch or verandah at each main entrance, with a minimum width and depth of 1.8 m:
 - (d) all roofs except for dormer roofs must have a minimum slope of 7:12 and a maximum slope of 12:12 and must be either hip or gable or a combination of both, and must intersect at its lower portion with the exterior wall face of the building or the vertical projection thereof at a line no higher than the lesser of 7.9 m above the base surface or the floor level of a partial storey or attic above the second storey;
 - (e) dormer roofs must be gable, hip or shed in form and must have a minimum slope of 4:12;
 - (f) the maximum total width of dormers provided on a partial storey above the second storey must not exceed 50% of the width of the elevation of the storey below;
 - (g) all exterior dormer walls must be set back a minimum of 0.6 m from the exterior face of the wall of the storey below; and
 - (h) despite section **4.7.2(g)** above, 1 dormer may have its face wall flush or continuous with the second storey exterior wall face below if it:
 - (i) faces an interior side yard, and

- (ii) provides headroom over a stair and any intermediate and top landings which provide access from the second storey to the partial storey above.
- 4.7.3 Exterior windows in a secondary suite or lock-off unit must have:
 - (a) a minimum total glazing area of 10% of the total floor area of the room, in each of the kitchen, living room and dining room; and
 - (b) a minimum total glazing area of 5% of the total floor area of the room, in all other rooms except bathrooms and laundry rooms.
- 4.7.4 The Director of Planning may vary the requirements of this section **4.7** for a duplex or a duplex with secondary suite if, in the opinion of the Director of Planning, the design meets the intent of the regulations for quality and durability of design and architectural expression, or to facilitate a zero emission building.

4.8 Dedication of Land

4.8.1 Dedication for lane purposes

- 4.8.1.1 Where a site does not abut a lane, or abuts a lane that is less than 6.1 m in width, a portion of the site, as determined by the City Engineer, to a maximum of 3.1 m, must be dedicated for lane purposes.
- 4.8.1.2 Where dedication is made, it will be deemed not to reduce the site area for the purpose of calculating floor space ratio.

RM-7, RM-7N and RM-7AN

RM-8, RM-8N, RM-8A and RM-8AN

Districts Schedule

1 INTENT AND OVERVIEW

1.1 Intent

The intent of this schedule is to encourage the development of 3-storey townhouses and the retention of character buildings, while permitting lower intensity residential development. Building placement and massing of new developments are intended to be compatible with pre-existing residential development.

In the RM-8A and RM-8AN districts, a certain percentage of units must be within a specific size range to improve housing choices and affordability. In the RM-8N and RM-8AN districts, acoustic regulations in **Section 10** of this by-law apply to dwelling units close to arterial streets.

Without limitation, applicable Council policies and guidelines for consideration include the RM-8 and RM-8N Guidelines and RM-8A and RM-8AN Guidelines.

1.2 Overview

The table below provides an overview of the outright and conditional approval uses in the RM-8, RM-8A, RM-8N and RM-8AN districts, categorized by the minimum site area required, where applicable. Applicable density, form and placement regulations in section 3 of this schedule are cross-referenced in the third column.

| Minimum Site Area | Use | Density, Form and Placement Regulations |
|----------------------|--|---|
| | Townhouse | 3.1 |
| 445 m² | Mixed-Use Residential Building | 3.1 |
| 445 111 | Freehold Rowhouse | 3.2 |
| | Seniors Supportive or Assisted Housing | 3.9 |

| Minimum Site Area | Use | Density, Form and Placement Regulations |
|---|---|---|
| | Triplex | 3.3 |
| | Duplex or Duplex with Secondary Suite | 3.4 |
| 303 m² | Duplex or Duplex with Secondary Suite, in combination with another principal building | 3.5 |
| 303 m- | Single Detached House or Single Detached House with Secondary Suite, in combination with another principal building | 3.6 |
| | Infill Duplex or Infill Single Detached House | 3.7 |
| | Multiple Conversion Dwelling, as a conditional approval use | 3.8 |
| | Multiple Conversion Dwelling, as an outright approval use | 3.8 |
| | Other uses in section 2.1 of this schedule | 3.10 |
| Regulated by the R1-1 District Schedule | Single Detached House or Single Detached House with Secondary Suite | Regulated by the R1-1 District Schedule |
| | Laneway House | Regulated by the R1-1 District Schedule |

2 USE REGULATIONS

2.1 Outright and Conditional Approval Uses

All outright and conditional approval uses are subject to all other provisions of this by-law, including **Section 2**, **Section 10** and **Section 11**, and compliance with the regulations of this schedule including section **2.2**.

The uses identified in the table below as outright approval uses are permitted in these districts and will be issued a permit.

The uses identified in the table below as conditional approval uses may be approved in these districts by the Director of Planning, with or without conditions, if the Director of Planning considers:

- (a) the intent of this schedule and all applicable Council policies and guidelines; and
- (b) the submission of any advisory group, property owner or tenant.

Uses are listed under their general land use category. Applicable use-specific regulations in section 2.2 of this schedule are cross-referenced in the third column. Cross-references to applicable use-specific regulations are provided for information purposes only and do not form part of this by-law.

| Use | Approval | Use-Specific Regulations |
|---|-------------|--------------------------------|
| Agricultural Uses | | |
| Urban Farm - Class A | Conditional | |
| Cultural and Recreational Uses | | |
| Club | Conditional | |
| Community Centre or Neighbourhood House | Conditional | |
| Library, in combination with Community Centre | Conditional | |
| Park or Playground | Conditional | |
| Plaza | Conditional | |
| Dwelling Uses | | |
| Duplex | Outright | |
| Duplex with Secondary Suite | Conditional | 2.2.1 |
| Duplex, in combination with another principal building | Conditional | 2.2.2 |
| Duplex with Secondary Suite, in combination with another principal building | Conditional | 2.2.2 |
| Freehold Rowhouse | Conditional | 2.2.3 |
| Infill Duplex, in combination with the retention of a building existing on the site prior to January 1, 1940 | Conditional | 2.2.4 |
| Infill Single Detached House, in combination with the retention of a building existing on the site prior to January 1, 1940 | Conditional | 2.2.4 |
| Laneway House | Conditional | 2.2.5 |
| Mixed-Use Residential Building | Conditional | 2.2.3, 2.2.7, 2.2.8, 2.2.13 |
| Multiple Conversion Dwelling, containing 2 dwelling units | Outright | 2.2.9 |
| Multiple Conversion Dwelling, not permitted as an outright approval use and resulting from the conversion of a building existing as of September 18, 2018 | Conditional | 2.2.10 |
| Principal Dwelling Unit with Lock-Off Unit | Conditional | 2.2.11 |
| Seniors Supportive or Assisted Housing | Conditional | |
| Single Detached House | Outright | 2.2.12 |
| Single Detached House with Secondary Suite | Conditional | 2.2.12 |
| Single Detached House, in combination with another principal building | Conditional | 2.2.2 |
| Single Detached House with Secondary Suite, in combination with another principal building | Conditional | 2.2.2 |
| Townhouse | Conditional | 2.2.3, 2.2.13 |
| Triplex | Conditional | |

| Use | Approval | Use-Specific |
|--|-------------|--------------|
| Institutional Head | | Regulations |
| Institutional Uses | Conditional | |
| Ambulance Station | Conditional | |
| Child Day Care Facility | Conditional | |
| Church | Conditional | |
| Community Care Facility - Class A | Outright | 2.2.14 |
| Community Care Facility - Class B | Conditional | |
| Group Residence | Conditional | |
| Hospital | Conditional | |
| Public Authority Use, essential in these districts | Conditional | |
| School - Elementary or Secondary | Conditional | |
| Social Service Centre | Conditional | |
| Retail Uses | | |
| Farmers' Market | Conditional | 2.2.15 |
| Grocery or Drug Store | Conditional | 2.2.6 |
| Neighbourhood Grocery Store | Conditional | |
| Public Bike Share | Conditional | |
| Retail Store | Conditional | 2.2.6 |
| Service Uses | | |
| Bed and Breakfast Accommodation | Conditional | |
| Short Term Rental Accommodation | Conditional | |
| Utility and Communication Uses | | |
| Public Utility | Conditional | |
| uncategorized | | |
| Accessory Buildings, customarily ancillary to any use listed in this section 2.1, other than Townhouse, Mixed-Use Residential Building, Triplex or Freehold Rowhouse | Outright | 2.2.16 |
| Accessory Buildings, customarily ancillary to any use listed in this section 2.1 other than Townhouse, Mixed-Use Residential Building, Triplex or Freehold Rowhouse, and not permitted as an outright approval use | Conditional | |
| Accessory Buildings, customarily ancillary to Townhouse, Mixed-Use Residential Building, Triplex or Freehold Rowhouse | Conditional | 2.2.17 |
| Accessory Uses, customarily ancillary to any outright approval use listed in this section 2.1 | Outright | 2.2.18 |
| Accessory Uses, customarily ancillary to any conditional approval use listed in this section 2.1 | Conditional | |

| Use | Approval | Use-Specific Regulations |
|---|-------------|--------------------------|
| Deposition or extraction of material, which alters the configuration of | Conditional | |
| the land | Containona | |

2.2 Use-Specific Regulations

- 2.2.1 Duplex with secondary suite must have no more than 1 secondary suite for each dwelling unit.
- 2.2.2 The Director of Planning may permit another principal building on a site in combination with a single detached house, single detached house with secondary suite, duplex or duplex with secondary suite if:
 - (a) the site meets at least 1 of the following criteria:
 - (i) the rear or side property line of the site abuts a park or school site, with or without the intervention of a lane.
 - (ii) the site is a corner site, or
 - (iii) the lot depth is more than 45.7 m;
 - (b) the principal building situated in the rear yard must be a single detached house, a single detached house with secondary suite or a duplex;
 - (c) the total number of principal dwelling units on the site does not exceed 4, not including secondary suites; and
 - (d) the Director of Planning considers the intent of this schedule and all applicable Council policies and guidelines.
- 2.2.3 The Director of Planning may permit more than 1 townhouse, mixed-use residential building or freehold rowhouse building on a site if the Director of Planning considers the intent of this schedule and all applicable Council policies and guidelines.
- 2.2.4 Infill single detached house or infill duplex, in combination with the retention of a building existing on the site prior to January 1, 1940, may be permitted if the site meets at least 1 of the following criteria:
 - (a) the rear or side property line of the site abuts a park or school site, with or without the intervention of a lane;
 - (b) the site is a corner site; or
 - (c) the lot depth is more than 45.7 m.
- 2.2.5 Laneway house is subject to the R1-1 District Schedule and must be in combination with a single detached house or single detached house with secondary suite, which is the only principal building on the site.
- 2.2.6 The following uses may be permitted only in a mixed-use residential building:

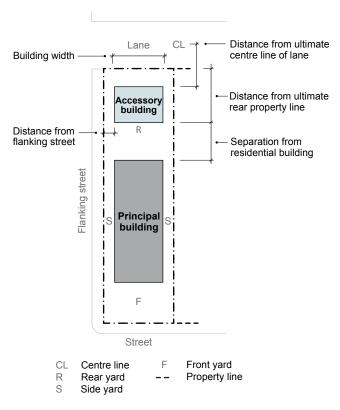
- (a) grocery or drug store; and
- (b) retail store.
- 2.2.7 The only non-dwelling uses permitted in a mixed-use residential building are:
 - (a) grocery or drug store;
 - (b) neighbourhood grocery store; and
 - (c) retail store.
- 2.2.8 Mixed-use residential building with:
 - (a) grocery or drug store, or retail store is only permitted on sites identified in Map 1: Sites where mixed-use residential building with grocery or drug store or retail store is permitted and Map 2: Sites where mixed-use residential building with grocery or drug store or retail store is permitted at the end of this schedule; and
 - (b) neighbourhood grocery store is permitted on all sites.
- 2.2.9 Multiple conversion dwelling containing 2 dwelling units is permitted as an outright approval use if:
 - (a) there are no additions to the building;
 - (b) no housekeeping or sleeping units are created;
 - (c) the development complies with sections 3.8.2.6, 3.8.2.7 and 4.5 of this schedule; and
 - (d) no development permit is issued until the requisite permits required by other by-laws that relate to design, construction and safety of buildings are issuable.
- 2.2.10 Multiple conversion dwelling that is not permitted as an outright approval use, resulting from the conversion of a building existing as of September 18, 2018, may be permitted as a conditional approval use if:
 - (a) the Director of Planning considers the quality and liveability of the resulting units, the suitability of the building for conversion in terms of age and size and the impact of the conversion on adjacent properties;
 - (b) there are no additions to buildings constructed on or after January 1, 1940, except additions up to a maximum of 5 m² used as exits;
 - (c) no housekeeping or sleeping units are created; and
 - (d) there are no more than 3 dwelling units.
- 2.2.11 Principal dwelling unit with lock-off unit may be permitted only in a townhouse, mixed-use residential building, triplex or freehold rowhouse and there may be:

- (a) no more than 1 lock-off unit for every 3 principal dwelling units in a townhouse, mixed-use residential building or triplex, except that the Director of Planning may permit a higher ratio after considering the intent of this schedule and all applicable Council policies and guidelines; and
- (b) no more than 1 lock-off unit for every freehold rowhouse.
- 2.2.12 Where a single detached house or single detached house with secondary suite is the only principal building on site, it must comply with the R1-1 District Schedule.
- 2.2.13 For townhouse or mixed-use residential building in the RM-8A and RM-8AN districts, a minimum of 25% of the total dwelling units must be 3-bedroom units, except that the Director of Planning may reduce the minimum percentage of 3-bedroom units if the Director of Planning considers the intent of this schedule and all applicable Council policies and guidelines.
- 2.2.14 Community care facility class A is subject to the regulations, variations and relaxations that apply to single detached house.
- 2.2.15 Farmers' market may be permitted if the Director of Planning considers the appropriateness of the use with respect to compatibility with nearby sites, parking, traffic, noise, hours of operation, size of facility and pedestrian amenity.
- 2.2.16 Accessory buildings customarily ancillary to any use listed in section 2.1 of this schedule, other than those ancillary to townhouse, mixed-use residential building, triplex or freehold rowhouse, are permitted as an outright approval use if:
 - (a) no accessory building exceeds 3.7 m in height, measured to:
 - (i) the highest point of a flat roof,
 - (ii) the deck line of a mansard roof, or
 - (iii) the mean height between the eaves and the ridge of a gable, hip or gambrel roof,

provided that no portion of an accessory building exceeds 4.6 m in building height;

- (b) all accessory buildings are located:
 - (i) within 7.9 m of the ultimate rear property line,
 - ii) at least 3.6 m from the ultimate centre line of any rear or flanking lane, and

Diagram: Building placement for accessory building



- (iii) at least 1.5 m from a flanking street;
- (c) the total floor area of all accessory buildings, measured to the extreme outer limits of the building, does not exceed 48 m²;
- (d) the combined building width for all accessory buildings does not exceed 80% of the width of the site at the rear property line;
- (e) the separation from any residential building is at least 3.7 m; and
- (f) roof decks and decks are not located on an accessory building.
- 2.2.17 Accessory buildings customarily ancillary to townhouse, mixed-use residential building, triplex or freehold rowhouse may be permitted as a conditional approval use if:
 - (a) no accessory building exceeds 3.7 m in height, measured to:
 - (i) the highest point of the roof if a flat roof,
 - (ii) the deck line of a mansard roof, or
 - (iii) the mean height between the eaves and the ridge of a gable, hip or gambrel roof, provided that no portion of an accessory building exceeds 4.6 m in building height;
 - (b) all accessory buildings are located:
 - (i) within 7.9 m of the ultimate rear property line,
 - (ii) at least 3.6 m from the ultimate centre line of any rear or flanking lane, and
 - (iii) at least 1.5 m from a flanking street;
 - (c) the total floor area of all accessory buildings, measured to the extreme outer limits of the building, does not exceed 48 m², except that the Director of Planning may increase the total floor area of all accessory buildings to a maximum of 24 m² for each dwelling unit, not including lock-off units, if the Director of Planning considers the intent of this schedule and all applicable Council policies and guidelines;
 - (d) the combined building width for all accessory buildings does not exceed 30% of the width of the site at the rear property line, except that the Director of Planning may increase the maximum building width up to 80%, if the Director of Planning considers the intent of this schedule and all applicable Council policies and guidelines;
 - (e) the separation from any residential building is at least 3.7 m; and
 - (f) roof decks and decks are not located on an accessory building.
- 2.2.18 Accessory parking spaces customarily ancillary to any outright approval use listed in section 2.1 of this schedule must comply with the provisions of section 2.2.16(b) above.

3 DENSITY, FORM AND PLACEMENT REGULATIONS

This section contains density, form and placement regulations organized by use.

3.1 Townhouse and Mixed-Use Residential Building

Townhouse and mixed-use residential building are subject to the following regulations.

3.1.1 Density and Floor Area

- 3.1.1.1 The maximum floor space ratio is 0.75, except that the Director of Planning may increase:
 - (a) the permitted floor space ratio to a maximum of 1.20 where 100% of residential floor area is developed as secured market rental housing or social housing, if the Director of Planning considers the intent of this schedule, all applicable Council policies and guidelines, and the submission of any advisory group, property owner or tenant; or
 - (b) the permitted floor area by 1 m² per amenity share or per affordable housing share provided to the City at no cost to the City, to a maximum floor space ratio of 1.20, if the Director of Planning considers the intent of this schedule, all applicable Council policies and guidelines, the submissions of any advisory groups, property owners or tenants, and the overall design of the development and the impact of the development on neighbouring sites, provided that in the RM-8A and RM-8AN districts, a minimum of 45% of dwelling units must have floor areas between 83 m² and 112 m².
- 3.1.1.2 Despite section **3.1.1.1(b)** above, the maximum floor space ratio achievable as a result of the provision of amenity shares or affordable housing shares must otherwise comply in all respects with this schedule and this by-law.
- 3.1.1.3 The Director of Planning may vary the regulation in section 3.1.1.1(b) above regarding the minimum percentage of dwelling units with floor areas between 83 m² and 112 m² in the RM-8A and RM-8AN districts, if the Director of Planning considers the intent of this schedule and all applicable Council policies and guidelines.
- 3.1.1.4 The total number of dwelling units on a site, excluding lock-off units, must not exceed:
 - (a) 100 units per hectare of site area where the floor space ratio does not exceed 0.90; or
 - (b) 145 units per hectare of site area where the floor space ratio exceeds 0.90.

3.1.2 Building Form and Placement

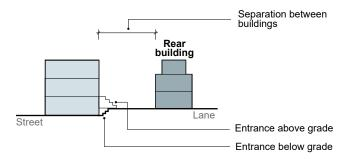
| | Regulations | RM-8, RM-8N, RM-8A and RM-8AN |
|---------|-----------------------|----------------------------------|
| 3.1.2.1 | Minimum site area | 445 m² |
| 3.1.2.2 | Minimum site frontage | 12.8 m |

| | Regulations | RM-8, RM-8N, RM-8A and RM-8AN |
|----------|---|----------------------------------|
| 3.1.2.3 | Maximum building height for: | |
| | (a) a building other than a rear building | 11.5 m and 3 storeys |
| | (b) a rear building | 10.1 m and 3 storeys |
| 3.1.2.4 | Minimum front yard depth | 3.7 m |
| 3.1.2.5 | Minimum side yard width | 1.2 m |
| 3.1.2.6 | Minimum rear yard depth | 1.8 m |
| 3.1.2.7 | Maximum site coverage for all buildings | 55% of the site area |
| 3.1.2.8 | Maximum area of impermeable materials | 70% of the site area |
| 3.1.2.9 | Maximum building depth | 40% of the site depth |
| 3.1.2.10 | Maximum building width | 27.0 m |
| 3.1.2.11 | Minimum separation between: | |
| | (a) buildings located on a site frontage | 3.1 m |
| | (b) rear buildings | 3.1 m |
| | (c) buildings located on a site frontage and rear buildings | 7.3 m |

Building Height

- 3.1.2.12 Despite the maximum building height in section 3.1.2.3(a) above, the third storey of a building in the RM-8 and RM-8N districts must be a partial storey not exceeding 60% of the storey immediately below.
- 3.1.2.13 Despite the maximum building height in section 3.1.2.3(b) above, the third storey must be a partial storey not exceeding 60% of the storey immediately below.

Diagram: Townhouse - courtyard configuration



Side Yard

3.1.2.14 Despite the minimum side yard width in section 3.1.2.5 above, where a side yard is located on a flanking street and where the front doors of a building face the flanking street, the minimum side yard width is 2.4 m.

Building Depth

3.1.2.15 Despite the maximum building depth in section 3.1.2.9 above, on a corner site, where the front doors of a building face the flanking street, a maximum building depth is not required.

Building Separation

- 3.1.2.16 Minimum separation between buildings must be measured from the closest portion of the exterior side wall of any other building on the site.
- 3.1.2.17 Despite the minimum building separation in section 3.1.2.11(c) above, where an entrance located at or above 1.5 m of grade, or more than 0.6 m below grade, is connected to grade by stairs that project into a courtyard, the separation between buildings must be at least 9.1 m.
- 3.1.2.18 The Director of Planning may vary the minimum building separation if the Director of Planning considers the intent of this schedule and all applicable Council policies and guidelines.

Discretion to Vary Other Regulations

- 3.1.2.19 If the Director of Planning considers the intent of this schedule and all applicable Council policies and guidelines, the Director of Planning may vary:
 - (a) the minimum site area where there is only 1 building on a site;

Diagram: Building placement for townhouse in a courtyard configuration

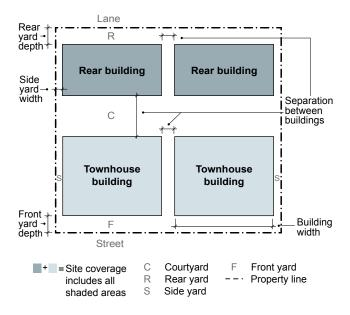
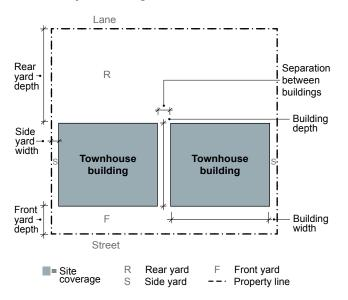


Diagram: Building placement for townhouse in a non-courtyard configuration



RM-8, RM-8N, RM-8A and RM-8AN

- (b) the maximum area of impermeable materials; and
- (c) the maximum building width.

3.2 Freehold Rowhouse

Freehold rowhouse is subject to the following regulations.

3.2.1 Density and Floor Area

- 3.2.1.1 The maximum floor space ratio is 0.75, except that the Director of Planning may increase the permitted floor area by 1 m² per amenity share or per affordable housing share provided to the City at no cost to the City, to a maximum floor space ratio of 1.20, if the Director of Planning considers the intent of this schedule, all applicable Council policies and guidelines, the submission of any advisory group, property owner or tenant, and the overall design of the development and the impact of the development on neighbouring sites, provided that, in the RM-8A and RM 8AN districts, a minimum of 45% of dwelling units must have floor areas between 83 m² and 112 m².
- 3.2.1.2 Despite section 3.2.1.1 above, the maximum floor space ratio achievable as a result of the provision of amenity shares or affordable housing shares must otherwise comply in all respects with this schedule and this by-law.
- 3.2.1.3 The Director of Planning may vary the regulation in section 3.2.1.1 above regarding the minimum percentage of dwelling units with floor areas between 83 m² and 112 m² in the RM-8A and RM-8AN districts, if the Director of Planning considers the intent of this schedule and all applicable Council policies and guidelines.
- 3.2.1.4 The total number of dwelling units on a site, excluding lock-off units, must not exceed:
 - (a) 100 units per hectare of site area where the floor space ratio does not exceed 0.90; or
 - (b) 145 units per hectare of site area where the floor space ratio exceeds 0.90.

3.2.2 Building Form and Placement

| | Regulations | RM-8 and RM-8N | RM-8A and RM-8AN | |
|---------|---|----------------------|---------------------|--|
| 3.2.2.1 | Minimum site area | 445 | 445 m² | |
| 3.2.2.2 | Minimum site frontage | 12. | 8 m | |
| 3.2.2.3 | Maximum building height | 10.7 m an | d 3 storeys | |
| 3.2.2.4 | Minimum front yard depth | 4.9 m | | |
| 3.2.2.5 | Minimum side yard width | 1.2 m | | |
| 3.2.2.6 | Minimum rear yard depth | 1.0 m | 1.8 m | |
| 3.2.2.7 | Maximum site coverage for all buildings | 55% of the site area | | |

| | Regulations | RM-8 and RM-8N | RM-8A and RM-8AN |
|----------|--|-----------------------|---------------------|
| 3.2.2.8 | Maximum area of impermeable materials | 70% of the site area | |
| 3.2.2.9 | Maximum building depth | 40% of the site depth | |
| 3.2.2.10 | Minimum separation between principal buildings | 3.1 | l m |

Site Area

3.2.2.11 The Director of Planning may reduce the minimum site area if the Director of Planning considers the intent of this schedule and all applicable Council policies and guidelines.

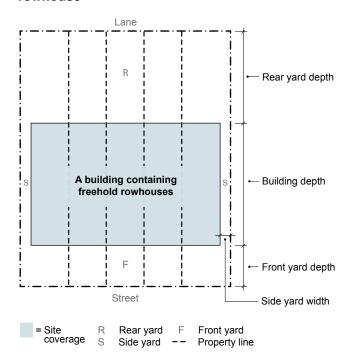
Building Height

3.2.2.12 Despite the maximum building height in section 3.2.2.3 above, the third storey of a building must be a partial storey not exceeding 50% of the storey immediately below.

Building Separation

3.2.2.13 Minimum separation between buildings must be measured from the closest portion of the exterior side wall of any other building on the site.

Diagram: Building placement for freehold rowhouse



3.3 Triplex

Triplex is subject to the following regulations.

3.3.1 Density and Floor Area

- 3.3.1.1 The maximum floor space ratio is 0.75, except that on a site with a site area that is less than 445 m² or that has a frontage less than 12.8 m, the Director of Planning may increase:
 - (a) the permitted floor space ratio to a maximum of 0.90 for triplex developed as secured market rental housing or social housing, if the Director of Planning considers the intent of this schedule, all applicable Council policies and guidelines, and the submission of any advisory group, property owner or tenant; or
 - (b) the permitted floor area by 1 m² per amenity share or per affordable housing share provided to the City at no cost to the City, to a maximum floor space ratio of 0.90, if the Director of Planning considers the intent of this schedule, all applicable Council policies and guidelines, the submission of any advisory group, property owner or tenant, and the overall design of the development and the impact of the development on neighbouring sites.
- 3.3.1.2 Despite section 3.3.1.1(b) above, the maximum floor space ratio achievable as a result of the provision of amenity shares or affordable housing shares must otherwise comply in all respects with this schedule and this by-law.
- 3.3.1.3 The total number of dwelling units on a site, excluding lock-off units, must not exceed 100 units per hectare of site area.

3.3.2 Building Form and Placement

| | Regulations | RM-8 and RM-8N | RM-8A and RM-8AN |
|---------|---|-----------------------|---------------------|
| 3.3.2.1 | Minimum site area | 303 m² | |
| 3.3.2.2 | Maximum building height | 10.7 m an | d 3 storeys |
| 3.3.2.3 | Minimum front yard depth | 4.9 | 9 m |
| 3.3.2.4 | Minimum side yard width | 1.2 m | |
| 3.3.2.5 | Minimum rear yard depth | 1.0 m | 1.8 m |
| 3.3.2.6 | Maximum site coverage for all buildings | 55% of th | e site area |
| 3.3.2.7 | Maximum area of impermeable materials | 70% of the site area | |
| 3.3.2.8 | Maximum building depth | 40% of the site depth | |

Site Area

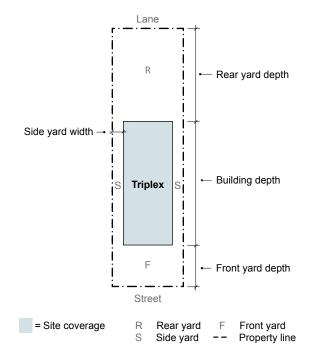
3.3.2.9 The Director of Planning may reduce the minimum site area if the lot was on record in the Land Title Office prior to September 18, 2018 and if the Director of Planning considers the quality and liveability of the resulting units, the impact on neighbouring properties, and the intent of this schedule and all applicable Council policies and guidelines.

Building Height

3.3.2.10 Despite the maximum building height in section 3.3.2.2 above, the third storey of a building must be a partial storey not exceeding 50% of the storey immediately below.

Discretion to Vary Other Regulations

Diagram: Building placement for triplex



- 3.3.2.11 If the Director of Planning considers the intent of this schedule and all applicable Council policies and guidelines, the Director of Planning may vary:
 - (a) the minimum front yard;
 - (b) the maximum area of impermeable materials; and
 - (c) the maximum building depth.

3.4 Duplex and Duplex with Secondary Suite

Duplex and duplex with secondary suite are subject to the following regulations.

3.4.1 Density and Floor Area

3.4.1.1 The maximum floor space ratio is 0.75.

3.4.2 Building Form and Placement

| | Regulations | RM-8, RM-8N, RM-8A and RM-8AN |
|---------|---|----------------------------------|
| 3.4.2.1 | Minimum site area | 303 m² |
| 3.4.2.2 | Maximum building height | 10.7 m and 3 storeys |
| 3.4.2.3 | Minimum front yard depth | 4.9 m |
| 3.4.2.4 | Minimum side yard width | 1.2 m |
| 3.4.2.5 | Minimum rear yard depth | 1.0 m |
| 3.4.2.6 | Maximum site coverage for all buildings | 45% of the site area |
| 3.4.2.7 | Maximum area of impermeable materials | 70% of the site area |
| 3.4.2.8 | Maximum building depth | 40% of the site depth |

Site Area

3.4.2.9 The Director of Planning may reduce the minimum site area if the lot was on record in the Land Title Office prior to September 18, 2018 and if the Director of Planning considers the quality and liveability of the resulting units, the impact on neighbouring properties, and the intent of this schedule and all applicable Council policies and guidelines.

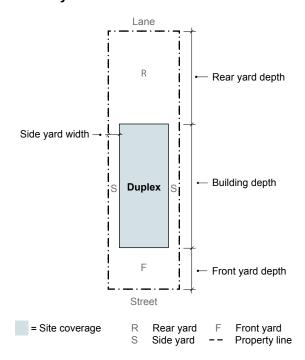
Building Height

3.4.2.10 Despite the maximum building height in section **3.4.2.2** above, the third storey of a building must be a partial storey not exceeding 50% of the storey immediately below.

Building Depth

3.4.2.11 The Director of Planning may increase the maximum building depth to accommodate building features designed to reduce energy consumption in a zero emission building, if the Director of Planning considers the intent of this schedule and all applicable Council policies and guidelines.

Diagram: Building placement for duplex with secondary suite



3.5 Duplex in Combination with Another Principal Building and Duplex with Secondary Suite in Combination with Another Principal Building

Duplex or duplex with secondary suite, in combination with:

- (a) a single detached house;
- (b) a single detached house with secondary suite; or
- (c) a duplex,

situated in the rear yard of the site, are subject to the following regulations.

3.5.1 Density and Floor Area

- 3.5.1.1 The maximum floor space ratio is 0.75, except that the Director of Planning may increase the permitted floor area by 1 m² per amenity share or per affordable housing share provided to the City at no cost to the City, to a maximum floor space ratio of 0.85 where no more than 0.25 floor space ratio may be allocated to a second principal building at the rear of the site, if the Director of Planning considers the intent of this schedule and all applicable Council policies and guidelines, the submission of any advisory group, property owner or tenant, and the overall design of the development and the impact of the development on neighbouring sites.
- 3.5.1.2 Despite section 3.5.1.1 above, the maximum floor space ratio achievable as a result of the provision of amenity shares or affordable housing shares must otherwise comply in all respects with this schedule and this by-law.

3.5.2 Building Form and Placement

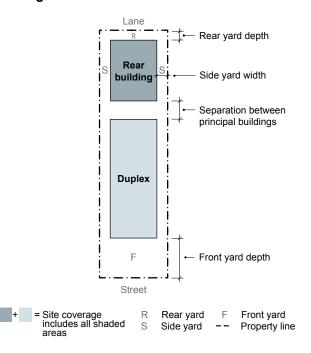
| | Regulations | RM-8, RM-8N, RM-8A and RM-8AN | |
|---------|---|----------------------------------|--|
| 3.5.2.1 | Minimum site area | 303 m² | |
| 3.5.2.2 | Maximum building height for: | | |
| | (a) a building other than a rear building | 10.7 m and 3 storeys | |
| | (b) a rear building | 7.7 m and 2 storeys | |
| 3.5.2.3 | Minimum front yard depth | 4.9 m | |
| 3.5.2.4 | Minimum side yard width | 1.2 m | |
| 3.5.2.5 | Minimum rear yard depth | 1.0 m | |
| 3.5.2.6 | Maximum site coverage for all buildings | 45% of the site area | |

| | Regulations | RM-8, RM-8N, RM-8A and RM-8AN |
|---------|---|----------------------------------|
| 3.5.2.7 | Maximum area of impermeable materials | 70% of the site area |
| 3.5.2.8 | Minimum separation between principal buildings, measured across the width of the site | 4.9 m |

Building Height

- 3.5.2.9 Despite the maximum building height in section 3.5.2.2(a) above, the third storey of a building must be a partial storey not exceeding 50% of the storey immediately below.
- 3.5.2.10 Despite the maximum building height in section 3.5.2.2(b) above, the second storey of a rear building must be a partial storey not exceeding 50% of the storey immediately below.
- 3.5.2.11 The Director of Planning may vary the maximum building height for a rear building if the Director of Planning considers the intent of this schedule and all applicable Council policies and guidelines.

Diagram: Building placement for 2 principal buildings on site



Building Separation

3.5.2.12 The Director of Planning may vary the minimum separation between principal buildings if the Director of Planning considers the intent of this schedule and all applicable Council policies and guidelines.

3.6 Single Detached House in Combination with Another Principal Building and Single Detached House with Secondary Suite in Combination with Another Principal Building

Single detached house or single detached house with secondary suite, in combination with:

- (a) a single detached house;
- (b) a single detached house with secondary suite; or
- (c) a duplex,

situated in the rear yard of the site, are subject to the following regulations.

3.6.1 Density and Floor Area

- 3.6.1.1 The maximum floor space ratio is 0.75, except that the Director of Planning may increase the permitted floor area by 1 m² per amenity share or per affordable housing share provided to the City at no cost to the City, to a maximum floor space ratio of 0.85 where no more than 0.25 floor space ratio may be allocated to a second principal building at the rear of the site, if the Director of Planning considers the intent of this schedule and all applicable Council policies and guidelines, the submission of any advisory group, property owner or tenant, and the overall design of the development and the impact of the development on neighbouring sites.
- 3.6.1.2 Despite section **3.6.1.1** above, the maximum floor space ratio achievable as a result of the provision of amenity shares or affordable housing shares must otherwise comply in all respects with this schedule and this by-law.

3.6.2 Building Form and Placement

| | Regulations | RM-8, RM-8N, RM-8A and RM-8AN |
|---------|---|----------------------------------|
| 3.6.2.1 | Minimum site area | 303 m² |
| 3.6.2.2 | Maximum building height for: | |
| | (a) a building other than a rear building | 9.5 m and 2 storeys |
| | (b) a rear building | 7.7 m and 2 storeys |
| 3.6.2.3 | Minimum front yard depth | 4.9 m |
| 3.6.2.4 | Minimum side yard width | 1.2 m |
| 3.6.2.5 | Minimum rear yard depth | 1.0 m |
| 3.6.2.6 | Maximum site coverage for all buildings | 45% of the site area |

| | Regulations | RM-8, RM-8N, RM-8A and RM-8AN |
|---------|---|-------------------------------|
| 3.6.2.7 | Maximum area of impermeable materials | 70% of the site area |
| 3.6.2.8 | Minimum separation between principal buildings, measured across the width of the site | 4.9 m |

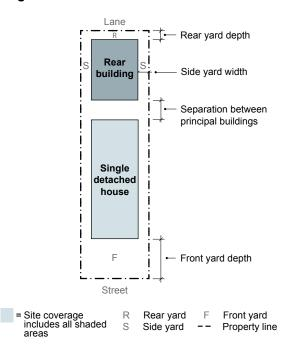
Building Height

- 3.6.2.9 Despite the maximum building height in section 3.6.2.2(b) above, the second storey of a rear building must be a partial storey not exceeding 50% of the storey immediately below.
- 3.6.2.10 The Director of Planning may vary the maximum building height for a rear building if the Director of Planning considers the intent of this schedule and all applicable Council policies and guidelines.

Building Separation

3.6.2.11 The Director of Planning may vary the minimum separation between principal buildings if the Director of Planning considers the intent of this schedule and all applicable Council policies and guidelines.

Diagram: Building placement for 2 principal buildings on a site



3.7 Infill Single Detached House and Infill Duplex

Infill single detached house and infill duplex are subject to the following regulations.

3.7.1 Density and Floor Area

- 3.7.1.1 The maximum floor space is 0.75 for the overall site, except that on a site where a residential building:
 - (a) existing prior to January 1, 1940 is retained, the floor space ratio for the overall site must not exceed 0.90, except that no more than 0.25 floor space ratio may be allocated to an infill single detached house or infill duplex in the rear of the site; and
 - (b) not existing prior to January 1, 1940 is retained, if the Director of Planning considers the intent of this schedule, all applicable Council policies and guidelines, the submission of any advisory group, property owner or tenant, the overall design of the development and the impact of the development on neighbouring sites, the Director of Planning may increase the permitted floor area of the overall site by 1 m² per amenity share or per affordable housing share provided to the City at no cost to the City, to a maximum floor space ratio of 0.85, except that no more than 0.25 floor space ratio may be allocated to an infill single detached house or infill duplex in the rear of the site.
- 3.7.1.2 Despite section 3.7.1.1(b) above, the maximum floor space ratio achievable as a result of the provision of amenity shares or affordable housing shares must otherwise comply in all respects with this schedule and this by-law.

3.7.2 Building Form and Placement

| | Regulations | RM-8, RM-8N, RM-8A and RM-8AN |
|---------|--|----------------------------------|
| 3.7.2.1 | Minimum site area | 303 m² |
| 3.7.2.2 | Maximum building height | 7.7 m and 2 storeys |
| 3.7.2.3 | Minimum side yard width | 1.2 m |
| 3.7.2.4 | Minimum rear yard depth | 1.0 m |
| 3.7.2.5 | Maximum site coverage for all buildings | 45% of the site area |
| 3.7.2.6 | Maximum area of impermeable materials | 70% of the site area |
| 3.7.2.7 | Minimum separation between infill and existing building, measured across the width of the site | 4.9 m |

Site Area

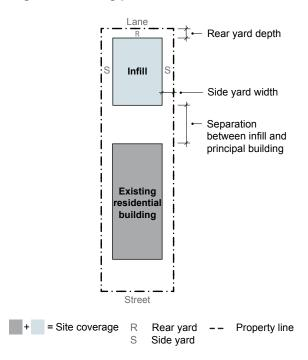
3.7.2.8 The Director of Planning may reduce the minimum site area if the lot was on record in the Land Title Office prior to September 18, 2018, for an infill single detached house or infill duplex in combination with the

retention of a residential building existing on the site prior to January 1, 1940, if the Director of Planning considers the quality and liveability of the resulting units, the impact on neighbouring properties, and the intent of this schedule and all applicable Council policies and guidelines.

Building Height

- 3.7.2.9 Despite the maximum building height in section 3.7.2.2 above, the second storey of an infill building must be a partial storey not exceeding 50% of the storey immediately below.
- 3.7.2.10 The Director of Planning may vary the maximum building height for an infill if the Director of Planning considers the intent of this schedule and all applicable Council policies and guidelines.

Diagram: Building placement for infill



Discretion to Vary Other Regulations

- 3.7.2.11 If the Director of Planning considers the intent of this schedule and all applicable Council policies and guidelines, the Director of Planning may vary:
 - (a) the maximum building depth of an existing residential building to permit an infill single detached house or infill duplex;
 - (b) the minimum separation between an existing residential building and an infill single detached house or infill duplex;
 - (c) the maximum site coverage; and
 - (d) the maximum area of impermeable materials.

3.8 Multiple Conversion Dwelling

Multiple conversion dwelling is subject to the following regulations.

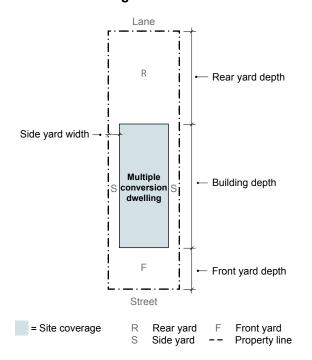
3.8.1 Density and Floor Area

3.8.1.1 The maximum floor space ratio is 0.75, except that where a building existing prior to January 1, 1940 is retained, the maximum floor space ratio is 0.90.

3.8.2 Building Form and Placement

| | Regulations | RM-8 and RM-8N | RM-8A and RM-8AN |
|---------|--|-----------------------|---------------------|
| 3.8.2.1 | Minimum site area for multiple conversion dwelling containing 3 dwelling units | 303 m² | |
| 3.8.2.2 | Maximum building height | 9.5 m and 2 storeys | |
| 3.8.2.3 | Minimum front yard depth | 4.9 m | |
| 3.8.2.4 | Minimum side yard width | 1.2 m | |
| 3.8.2.5 | Minimum rear yard depth | 1.0 m 1.8 m | |
| 3.8.2.6 | Maximum site coverage for all buildings | 45% of the site area | |
| 3.8.2.7 | Maximum area of impermeable materials | 70% of the site area | |
| 3.8.2.8 | Maximum building depth | 40% of the site depth | |

Diagram: Building placement for multiple conversion dwelling



3.9 Seniors Supportive or Assisted Housing

Seniors supportive or assisted housing is subject to the following regulations.

3.9.1 Density and Floor Area

- 3.9.1.1 The maximum floor space ratio is 0.75, except that the Director of Planning may increase:
 - (a) the permitted floor space ratio for seniors supportive or assisted housing developed as secured market rental housing or social housing to a maximum of:
 - (i) 1.20 on sites with a minimum frontage of 12.8 m, or
 - (ii) 0.90 on sites with a frontage less than 12.8 m,

if the Director of Planning considers the intent of this schedule, all applicable Council policies and guidelines, and the submission of any advisory group, property owner or tenant; or

- (b) the permitted floor area by 1 m² per amenity share or per affordable housing share provided to the City at no cost to the City, to a maximum floor space ratio of:
 - (i) 1.20 on sites with a minimum frontage of 12.8 m, or
 - (ii) 0.90 on sites with a frontage less than 12.8 m,

if the Director of Planning considers the intent of this schedule, all applicable Council policies and guidelines, the submission of any advisory group, property owner or tenant, and the overall design of the development and the impact of the development on neighbouring sites.

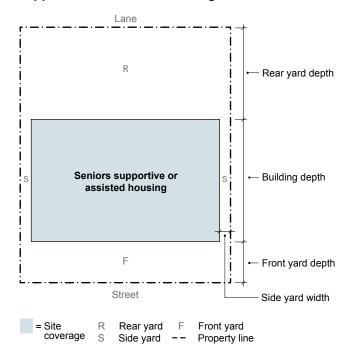
3.9.1.2 Despite **3.9.1.1(b)** above, the maximum floor space ratio achievable as a result of the provision of amenity shares or affordable housing shares must otherwise comply in all respects with this schedule and this by-law.

3.9.2 Building Form and Placement

| | Regulations | RM-8 and RM-8N | RM-8A and RM-8AN |
|---------|---|----------------------|---------------------|
| 3.9.2.1 | Minimum site area | 445 | 5 m^2 |
| 3.9.2.2 | Maximum building height | 9.5 m and 2 storeys | |
| 3.9.2.3 | Minimum front yard depth | 4.9 m | |
| 3.9.2.4 | Minimum side yard width | 1.2 m | |
| 3.9.2.5 | Minimum rear yard depth | 1.0 m | 1.8 m |
| 3.9.2.6 | Maximum site coverage for all buildings | 45% of the site area | |

| | Regulations | RM-8 and RM-8N | RM-8A and RM-8AN |
|---------|---------------------------------------|-----------------------|---------------------|
| 3.9.2.7 | Maximum area of impermeable materials | 70% of the site area | |
| 3.9.2.8 | Maximum building depth | 40% of the site depth | |

Diagram: Building placement for seniors supportive or assisted housing



3.10 Other Uses

Uses not regulated by sections 3.1 to 3.9 of this schedule are subject to the following regulations, except:

- (a) single detached house or single detached house with secondary suite, as the only principal building on the site, which are regulated by the R1-1 District Schedule; and
- (b) laneway house, which is only permitted in combination with those uses described in section 3.10(a) above.

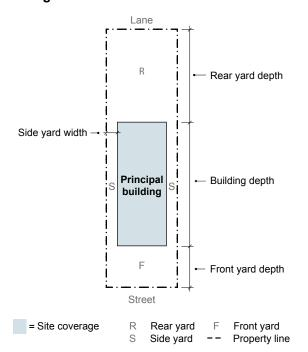
3.10.1 Density and Floor Area

3.10.1.1 The maximum floor space ratio is 0.75.

3.10.2 Building Form and Placement

| | Regulations | RM-8, RM-8N, RM-8A and RM-8AN |
|----------|--|----------------------------------|
| 3.10.2.1 | Maximum building height | 9.5 m and 2 storeys |
| 3.10.2.2 | Minimum front yard depth | 4.9 m |
| 3.10.2.3 | Minimum side yard width | 1.2 m |
| 3.10.2.4 | Maximum site coverage for all buildings | 45% of the site area |
| 3.10.2.5 | Maximum area of impermeable materials | 70% of the site area |
| 3.10.2.6 | Maximum building depth for dwelling uses | 40% of the site depth |

Diagram: Building placement for principal building



4 GENERAL REGULATIONS

All uses in these districts, except single detached house or single detached house with secondary suite, as the only principal building on the site, and laneway house, are subject to the following regulations.

4.1 Amenity Shares and Affordable Housing Shares

- 4.1.1 For the purposes of this schedule, amenity has the same meaning set out in **Schedule F: Affordable Housing Share and Amenity Share Cost Schedule** of this by-law.
- 4.1.2 For the purposes of this schedule, the cost of an amenity share or affordable housing share is the amount specified per m² in **Schedule F: Affordable Housing and Amenity Share Cost Schedule** of this by-law for the RM-8, RM-8A, RM-8N and RM-8AN zoning districts.

4.2 Computation of Floor Area

- 4.2.1 Computation of floor area must include:
 - (a) all floors, including earthen floor, measured to the extreme outer limits of the building including accessory buildings;
 - (b) stairways, fire escapes, elevator shafts, and other features that the Director of Planning considers similar to the foregoing, measured by their gross cross-sectional areas and included in the measurements for each floor at which they are located; and
 - (c) where the distance from a floor located no more than 2.0 m above finished grade to the floor above, or where there is no floor above, to the top of the roof joists, exceeds 3.7 m, an amount equal to the area of the floor below the excess height, except that the Director of Planning may exclude an area designed with venting skylights, opening clerestory windows or other similar features if:
 - (i) in the opinion of the Director of Planning, the area is designed to reduce energy consumption or improve natural light and ventilation, and
 - (ii) the area excluded does not exceed 1% of the permitted floor area.

4.2.2 Computation of floor area must exclude:

- (a) balconies and decks, and any other appurtenances that the Director of Planning considers similar to the foregoing, provided that the total area of these exclusions does not exceed 12% of the permitted floor area for townhouse, mixed-use residential building, triplex and freehold rowhouse and 8% of the permitted floor area for all other uses;
- (b) patios and roof decks, if the Director of Planning considers the impact on privacy and overlook;
- (c) for townhouse, mixed-use residential building, triplex and freehold rowhouse, where floors are used for:

- off-street parking and loading, those floors or portions thereof that are located at or below base surface, provided that the maximum exclusion for a parking space does not exceed 7.3 m in length,
- (ii) bicycle storage located at or below base surface or, if located above base surface, contained in an accessory building customarily ancillary to townhouse, mixed-use residential building, triplex and freehold rowhouse, and that complies with section 2.2.17 of this schedule, and
- (iii) heating and mechanical equipment, or uses that the Director of Planning considers similar to the foregoing, any of which are located below the base surface;
- (d) for dwelling uses other than townhouse, mixed-use residential building, triplex and freehold rowhouse, where floors are used for off-street parking and loading, or bicycle storage in multiple conversion dwellings containing 3 dwelling units, or uses that the Director of Planning considers similar to the foregoing:
 - (i) those floors or portions thereof not exceeding 7.3 m in length, which are located in an accessory building that complies with section 2.2.16 of this schedule, or in an infill single detached house or principal building located within 7.9 m of the ultimate rear property line, up to a maximum of 48 m², and
 - (ii) on sites with no developed secondary access, those floors or portions thereof not exceeding 7.3 m in length and minimum required manoeuvring aisle, which are located either in a principal building, an accessory building, or an infill single detached house up to a maximum area that the Director of Planning may determine, if the Director of Planning considers all applicable Council policies and guidelines;
- (e) for non-dwelling uses, where floors are used for off-street parking and loading, heating and mechanical equipment, or uses that the Director of Planning considers similar to the foregoing, those floors or portions thereof not exceeding 7.3 m in length, which are located in an accessory building located within 7.9 m of the ultimate rear property line, or below base surface;
- (f) areas of undeveloped floors that are located:
 - (i) above the highest storey or partial storey, and to which there is no permanent means of access other than a hatch, or
 - (ii) adjacent to a storey or partial storey with a ceiling height of less than 1.2 m;
- (g) floors located at or below finished grade with a ceiling height of less than 1.2 m;
- (h) entries, porches and verandahs, and covered porches above the first storey, if:
 - (i) the side facing the street, rear property line, courtyard, park or school is open or protected by guards that do not exceed the required minimum height,
 - (ii) the total area of these exclusions, when combined with the balcony and deck exclusions under section **4.2.2(a)** above, does not exceed 16% of the permitted floor area for townhouse, mixed-use residential building, triplex or freehold rowhouse and 13% of the permitted floor area for all other uses.

- (iii) the ceiling height, excluding roof structures, of the total area being excluded does not exceed 3.1 m measured from the entry, porch or verandah floor, and
- (iv) for duplex and duplex with secondary suite, the depth of the total area being excluded for covered porches above the first storey does not exceed 1.83 m;
- (i) for townhouse, mixed-use residential building, triplex and freehold rowhouse, all residential storage area above or below base surface, except that if residential storage area above base surface exceeds 3.7 m² per dwelling unit, there will be no exclusion for any of the residential storage area above base surface for that unit;
- above grade floor area built as open to below, designed in combination with venting skylights, opening clerestory windows or other similar features that, in the opinion of the Director of Planning, reduce energy consumption or improve natural light and ventilation to a maximum exclusion of 1% of permitted floor area;
- (k) for duplex and duplex with secondary suite, areas of floors existing, proposed or as may be extended over open-to-below space located directly below sloping roof rafters or a sloping ceiling where the ceiling is directly attached to the underside of sloping roof rafters, and where the roof joists have a minimum 7:12 pitch and the related ceiling maintains the same pitch as the roof joists, if:
 - (i) the distance from the floor to any part of the roof rafters or ceiling is no higher than 2.3 m and no lower than 1.2 m, both measured vertically, and
 - (ii) the excluded floor area does not exceed 10% of the permitted total floor area,
 - and despite the definition of "partial storey" in **Section 2** of this by-law, for the purposes of this schedule the maximum permitted floor area contained in a partial storey must not include floor area excluded in this section **4.2.2(k)**; and
- (I) unconditioned floor areas with a ceiling height or height to the underside of joists of less than 2.0 m, located below the floors of entries, porches and verandahs complying with section 4.2.2(h) above, to which there is no access from the interior of the building.

4.3 Dwelling Unit Density: Calculation

4.3.1 Where the calculation of dwelling units per hectare results in a fractional number, the number must be rounded down.

4.4 Yards: Projections and Measurement

4.4.1 For townhouses, mixed-use residential buildings, triplexes and freehold rowhouses, portions of basement floor area directly below entries, porches and verandahs may project up to 1.8 m into the required front yard and this projection will not be included in the calculation of building depth.

4.5 Site Coverage and Impermeability: Measurement

4.5.1 The maximum area of impermeable materials includes site coverage for all buildings.

4.6 Building Depth: Measurement

4.6.1 Maximum building depth means the maximum distance between the required minimum front yard and the rear of a building, measured prior to any required lane dedication.

4.7 Horizontal Angle of Daylight

- 4.7.1 Each habitable room must have at least 1 window on an exterior wall of a building.
- 4.7.2 For the purposes of section 4.7.1 above, habitable room means any room except a bathroom or kitchen.
- 4.7.3 Each exterior window must be located so that a plane or planes extending from the window and formed by an angle of 50 degrees, or 2 angles with a sum of 70 degrees, will encounter no obstruction over a distance of 24.0 m.
- 4.7.4 The plane or planes referred to in section **4.7.3** above must be measured horizontally from the centre of the bottom of each window.
- 4.7.5 An obstruction referred to in section 4.7.3 above means:
 - (a) any part of the same building excluding permitted projections; or
 - (b) the largest building permitted on any adjoining site.
- 4.7.6 The Director of Planning may vary the horizontal angle of daylight requirement if:
 - (a) the Director of Planning considers the intent of this schedule and all applicable Council policies and guidelines; and
 - (b) the minimum distance of unobstructed view is at least 2.4 m.

4.8 External Design

- 4.8.1 For the purpose of this section 4.8, a main entrance means a door facing a street not being a lane, which is visible from the street and is located at or within 1.8 m of grade, or connected to grade by stairs or a ramp.
- 4.8.2 In a duplex or a duplex with secondary suite, on a site with 1 principal building:
 - (a) there must be 1 main entrance to each principal dwelling unit;
 - (b) on a corner site, 1 main entrance must face the front street and 1 main entrance must face the flanking street;
 - (c) there must be a covered entry at each main entrance, with a minimum width and depth of 1.8 m;

- (d) all roofs except for dormer roofs must have a minimum slope of 7:12 and a maximum slope of 12:12 and must be either hip or gable or a combination of both, and must intersect at its lower portion with the exterior wall face of the building or the vertical projection thereof at a line no higher than the lesser of 7.9 m above the base surface or the floor level of a partial storey or attic above the second storey;
- (e) dormer roofs must be gable, hip or shed in form and must have a minimum slope of 4:12;
- (f) the maximum total width of dormers provided on a partial storey above the second storey must not exceed 50% of the width of the elevation of the storey below;
- (g) all exterior dormer walls must be set back a minimum of 0.6 m from the exterior face of the wall of the storey below; and
- (h) despite section 4.8.2(g) above, 1 dormer may have its face wall flush or continuous with the second storey exterior wall face below if:
 - (i) it faces an interior side yard, and
 - (ii) it provides headroom over a stair and any intermediate and top landings which provide access from the second storey to the partial storey above.
- 4.8.3 The Director of Planning may vary the requirements of this section 4.8 for a duplex or a duplex with secondary suite if, in the opinion of the Director of Planning, the design meets the intent of the regulations for quality and durability of design and architectural expression, or to facilitate a zero emission building.
- 4.8.4 Exterior windows in a secondary suite or lock-off unit must have:
 - (a) a minimum total glazing area of 10% of the total floor area of the room, in each of the kitchen, living room and dining room; and
 - (b) a minimum total glazing area of 5% of the total floor area of the room, in all other rooms except bathrooms and laundry rooms.

4.9 Dedication of Land

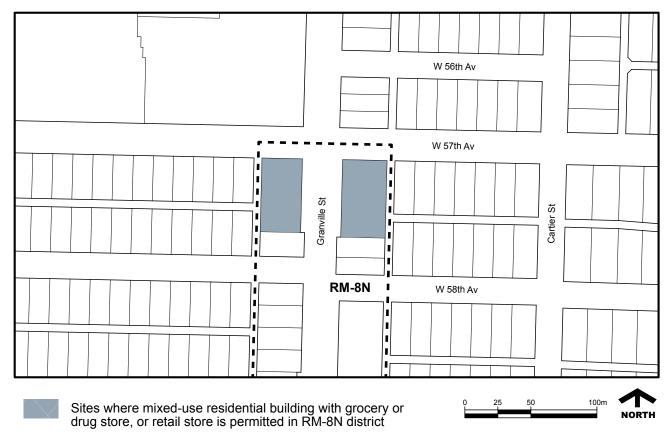
4.9.1 Dedication for lane purposes

- 4.9.1.1 Where a site does not abut a lane, or abuts a lane that is less than 6.1 m in width, a portion of the site, as determined by the City Engineer, to a maximum of 3.1 m, must be dedicated for lane purposes.
- 4.9.1.2 Where dedication is made, it will be deemed not to reduce the site area for the purpose of calculating floor space ratio.

4.9.2 Dedication for sidewalk and boulevard purposes

- 4.9.2.1 For development sites that front Oak Street, a portion of the site must be dedicated to the City for sidewalk and boulevard improvements to achieve a distance from the centre line of the street to the property line of the development site of 14.6 m measured at right angles.
- 4.9.2.2 For development sites that front West King Edward Avenue, a portion of the site must be dedicated to the City for sidewalk and boulevard improvements to achieve a distance from the centre line of the street to the property line of the development site, measured at right angles:
 - (a) for sites on the north side of West King Edward Avenue:
 - (i) from Manitoba Street to Ontario Street, 15.5 m,
 - (ii) from Columbia Street to Manitoba Street, 15.6 m,
 - (iii) from Willow Street to Heather Street, 16.9 m, and
 - (iv) from Laurel Street to Willow Street, 19.2 m; and
 - (b) for sites on the south side of West King Edward Avenue, from Columbia Street to Ontario Street, 15.2 m.
- 4.9.2.3 Where dedication is made, it will be deemed not to reduce the site area for the purpose of calculating floor space ratio.

Map 1: Sites where mixed-use residential building with grocery or drug store, or retail store is permitted





Map 2: Sites where mixed-use residential building with grocery or drug store, or retail store is permitted

districts

RM-9A and RM-9AN

Districts Schedule

1 INTENT AND OVERVIEW

1.1 Intent

The intent of this schedule is to permit 4-storey apartments to provide a transition in residential neighbourhoods between higher building forms and ground-oriented building forms. The emphasis is on creating of a variety of dwelling unit sizes, including those appropriate for families with children. Townhouses are only permitted in combination with an apartment building and on exceptionally deep sites. In the RM-9AN district, acoustic regulations in **Section 10** of this by-law apply to dwelling units close to arterial streets or a rapid transit guideway.

Without limitation, applicable Council policies and guidelines for consideration include the RM-9, RM-9A, RM-9N, RM-9AN and RM-9BN Guidelines.

1.2 Overview

The table below provides an overview of the outright and conditional approval uses in the RM-9A and RM-9AN districts, categorized by the minimum site area required, where applicable. Applicable density, form and placement regulations in section 3 of this schedule are cross-referenced in the third column.

| Minimum Site Area | Use | Density, Form and Placement Regulations |
|----------------------|---|---|
| | Apartment | 3.1 |
| 445 m² | Apartment, in combination with Townhouse | 3.1 |
| | Seniors Supportive or Assisted Housing | 3.7 |
| 334 m² | Duplex or Duplex with Secondary Suite, in combination with another principal building | 3.3 |
| 334 111 | Single Detached House or Single Detached House with Secondary Suite, in combination with another principal building | 3.4 |
| | Triplex | 3.2 |
| 303 m ² | Infill Single Detached House | 3.5 |
| | Multiple Conversion Dwelling | 3.6 |
| | Other uses in section 2.1 of this schedule | 3.8 |

| Minimum Site Area | Use | Density, Form and Placement Regulations |
|---|---|---|
| Regulated by the R1-1 District Schedule | Single Detached House or Single Detached House with Secondary Suite | Regulated by the R1-1 District Schedule |
| | Laneway House | Regulated by the R1-1 District Schedule |

2 USE REGULATIONS

2.1 Outright and Conditional Approval Uses

All outright and conditional approval uses are subject to all other provisions of this by-law, including **Section 2**, **Section 10** and **Section 11**, and compliance with the regulations of this schedule including section **2.2**.

The uses identified in the table below as outright approval uses are permitted in these districts and will be issued a permit.

The uses identified in the table below as conditional approval uses may be approved in these districts by the Director of Planning, with or without conditions, if the Director of Planning considers:

- (a) the intent of this schedule and all applicable Council policies and guidelines; and
- (b) the submission of any advisory group, property owner or tenant.

Uses are listed under their general land use category. Applicable use-specific regulations in section 2.2 of this schedule are cross-referenced in the third column. Cross-references to applicable use-specific regulations are provided for information purposes only and do not form part of this by-law.

| Use | Approval | Use-Specific Regulations |
|---|-------------|-----------------------------|
| Agricultural Uses | | |
| Urban Farm - Class A | Conditional | |
| Cultural and Recreational Uses | | |
| Club | Conditional | |
| Community Centre or Neighbourhood House | Conditional | |
| Library, in combination with Community Centre | Conditional | |
| Park or Playground | Conditional | |

| Use | Approval | Use-Specific Regulations |
|---|-------------|--------------------------|
| Dwelling Uses | | |
| Apartment | Conditional | 2.2.1 |
| Apartment, in combination with Townhouse | Conditional | 2.2.2 |
| Duplex, in combination with another principal building | Conditional | |
| Duplex with Secondary Suite, in combination with another principal building | Conditional | 2.2.3 |
| Infill Single Detached House, in combination with the retention of a building existing on the site prior to January 1, 1940 | Conditional | |
| Laneway House | Conditional | 2.2.4 |
| Mixed-Use Residential Building | Conditional | 2.2.5 |
| Multiple Conversion Dwelling, containing 2 dwelling units | Outright | 2.2.6 |
| Multiple Conversion Dwelling, not permitted as an outright approval use and resulting from the conversion of a building existing as of May 27, 2014 | Conditional | 2.2.7 |
| Principal Dwelling Unit with Lock-Off Unit | Conditional | 2.2.8 |
| Seniors Supportive or Assisted Housing | Conditional | |
| Single Detached House | Outright | 2.2.9 |
| Single Detached House with Secondary Suite | Conditional | 2.2.9 |
| Single Detached House, in combination with another principal building | Conditional | |
| Single Detached House with Secondary Suite, in combination with another principal building | Conditional | 2.2.10 |
| Triplex | Conditional | |
| Institutional Uses | | |
| Ambulance Station | Conditional | |
| Child Day Care Facility | Conditional | |
| Church | Conditional | |
| Community Care Facility - Class A | Outright | 2.2.11 |
| Community Care Facility - Class B | Conditional | |
| Group Residence | Conditional | |
| Hospital | Conditional | |
| Public Authority Use, essential in these districts | Conditional | |
| School - Elementary or Secondary | Conditional | |
| Social Service Centre | Conditional | |
| Retail Uses | | |
| Farmers' Market | Conditional | 2.2.12 |

| Use | Approval | Use-Specific Regulations |
|---|-------------|-----------------------------|
| Neighbourhood Grocery Store | Conditional | |
| Public Bike Share | Conditional | |
| Service Uses | | |
| Bed and Breakfast Accommodation | Conditional | |
| Short Term Rental Accommodation | Conditional | |
| Utility and Communication Uses | | |
| Public Utility | Conditional | |
| uncategorized | | |
| Accessory Buildings, customarily ancillary to any use listed in this section 2.1, other than Multiple Dwelling | Outright | 2.2.13 |
| Accessory Buildings, customarily ancillary to any use listed in this section 2.1, other than Multiple Dwelling, and not permitted as an outright approval use | Conditional | |
| Accessory Buildings, customarily ancillary to Multiple Dwelling | Conditional | 2.2.14 |
| Accessory Uses, customarily ancillary to any outright approval use listed in this section 2.1 | Outright | 2.2.15 |
| Accessory Uses, customarily ancillary to any conditional approval use listed in this section 2.1 | Conditional | |
| Deposition or extraction of material, which alters the configuration of the land | Conditional | |

2.2 Use-Specific Regulations

- 2.2.1 The Director of Planning may permit more than 1 apartment building on a site if the Director of Planning considers the intent of this schedule and all applicable Council policies and guidelines.
- 2.2.2 Apartment in combination with townhouse may be permitted on sites with a depth of 45.7 m or more, if the townhouse is located at the rear of the site and if the Director of Planning considers the intent of this schedule and all applicable Council policies and guidelines.
- 2.2.3 Duplex with secondary suite, in combination with another principal building, must have no more than 1 secondary suite for each dwelling unit.
- 2.2.4 Laneway house is subject to the R1-1 District Schedule and must be in combination with a single detached house or single detached house with secondary suite, which is the only principal building on the site.
- 2.2.5 The only non-dwelling use permitted in a mixed-use residential building is neighbourhood grocery store.

- 2.2.6 Multiple conversion dwelling containing 2 dwelling units is permitted as an outright approval use if:
 - (a) there are no additions to the building;
 - (b) no housekeeping or sleeping units are created;
 - (c) the development complies with sections 3.6.2.6, 3.6.2.7 and 4.5 of this schedule; and
 - (d) no development permit is issued until the requisite permits required by other by-laws that relate to design, construction and safety of buildings are issuable.
- 2.2.7 Multiple conversion dwelling that is not permitted as an outright approval use, resulting from the conversion of a building existing as of May 27, 2014, may be permitted as a conditional approval use if:
 - the Director of Planning considers the quality and liveability of the resulting units, the suitability of the building for conversion in terms of age and size, and the impact of the conversion on adjacent properties;
 - (b) there are no additions to buildings constructed on or after January 1, 1940, except additions up to 5 m² used as exits:
 - (c) no housekeeping or sleeping units are created; and
 - (d) there are no more than 3 dwelling units.
- 2.2.8 Principal dwelling unit with lock-off unit may be permitted only in a multiple dwelling and there may be no more than 1 lock-off unit for every 3 principal dwelling units, except that the Director of Planning may permit a higher ratio after considering the intent of this schedule and all applicable Council policies and guidelines.
- 2.2.9 Where a single detached house or single detached house with secondary suite is the only principal building on the site:
 - (a) it must comply with the R1-1 District Schedule; and
 - (b) the lot must have been on record in the Land Title Office prior to January 16, 2018.
- 2.2.10 Single detached house with secondary suite, in combination with another principal building, must have no more than 1 secondary suite for each dwelling unit.
- 2.2.11 Community care facility class A is subject to the regulations, variations and relaxations that apply to single detached house.
- 2.2.12 Farmers' market may be permitted if the Director of Planning considers the appropriateness of the use with respect to compatibility with nearby sites, parking, traffic, noise, hours of operation, size of facility and pedestrian amenity.
- 2.2.13 Accessory buildings customarily ancillary to any use listed in section **2.1** of this schedule, other than those ancillary to multiple dwelling, are permitted as an outright approval use if:

- no accessory building exceeds 3.7 m in height, measured to:
 - the highest point of a flat roof, (i)
 - the deck line of a mansard roof, or (ii)
 - the mean height between the eaves and the ridge of a gable, hip or gambrel roof,

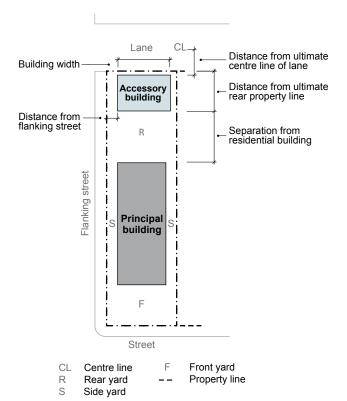
provided that no portion of an accessory building exceeds 4.6 m in building height;

- (b) all accessory buildings are located:
 - within 7.9 m of the ultimate rear property line,
 - at least 3.6 m from the ultimate centre line of any rear or flanking lane, and
 - (iii) at least 1.5 m from a flanking street:
- (c) the total floor area of all accessory buildings, measured to the extreme outer limits of the building, does not exceed 48 m²;
- (d) the combined width for all accessory buildings does not exceed 80% of the width of the site at the rear property line;
- (e) the separation from any residential building is at least 3.7 m; and
- roof decks and decks are not located on an accessory building.
- 2.2.14 Accessory buildings customarily ancillary to multiple dwelling may be permitted as a conditional approval use if:
 - no accessory building exceeds 3.7 m in height, measured to:
 - the highest point of a flat roof, (i)
 - the deck line of a mansard roof, or (ii)
 - (iii) the mean height between the eaves and the ridge of a gable, hip or gambrel roof,

except that no portion of an accessory building exceeds 4.6 m in building height;

(b) all accessory buildings are located:

Diagram: Building placement for accessory buildings



- (i) within 7.9 m of the ultimate rear property line,
- (ii) at least 3.6 m from the ultimate centre line of any rear or flanking lane, and
- (iii) at least 1.5 m from a flanking street;
- (c) the total floor area of all accessory buildings, measured to the extreme outer limits of the building, does not exceed 48 m², except that the Director of Planning may increase the total floor area of all accessory buildings to a maximum of 24 m² for each dwelling unit, not including lock-off units, if the Director of Planning considers the intent of this schedule and all applicable Council policies and guidelines;
- (d) the building width for all accessory buildings does not exceed 30% of the width of the site at the rear property line, except that the Director of Planning may increase the maximum building width up to 80%, if the Director of Planning considers the intent of this schedule and all applicable Council policies and guidelines;
- (e) the separation from any residential building is at least 3.7 m; and
- (f) roof decks and decks are not located on an accessory building.
- 2.2.15 Accessory parking spaces customarily ancillary to any outright approval use listed in section **2.1** above must comply with the provisions of section **2.2.13(b)** above.

3 DENSITY, FORM AND PLACEMENT REGULATIONS

This section contains density, form and placement regulations organized by use.

3.1 Apartment and Apartment in Combination with Townhouse

Apartment and apartment in combination with townhouse are subject to the following regulations.

3.1.1 Density and Floor Area

- 3.1.1.1 The maximum floor space ratio is 0.70, except that, if the Director of Planning considers the intent of this schedule, all applicable Council policies and guidelines, and the submission of any advisory group, property owner or tenant, the Director of Planning may increase:
 - (a) the permitted floor space ratio for apartment or townhouse developed as secured market rental housing or social housing to a maximum of:
 - (i) 1.20 on sites with a site frontage less than 15.2 m and where the development site consists of locked in lots,
 - (ii) 1.50 on sites with a minimum site frontage of 15.2 m,
 - (iii) 1.75 on sites with a minimum site frontage of 15.2 m and located on a corner site, or
 - (iv) 2.00 on sites with a minimum site frontage of 27.4 m; or
 - (b) the permitted floor area by 1 m² per amenity share or per affordable housing share provided to the City at no cost to the City, to a maximum floor space ratio of:
 - (i) 1.20 on sites with a site frontage less than 15.2 m and where the development site consists of locked in lots,
 - (ii) 1.50 on sites with a minimum site frontage of 15.2 m,
 - (iii) 1.75 on sites with a minimum site frontage of 15.2 m and located on a corner site, or
 - (iv) 2.00 on sites with a minimum site frontage of 27.4 m.
- 3.1.1.2 Despite section **3.1.1.1(b)** above, the maximum floor space ratio achievable as a result of the provision of amenity shares or affordable housing shares must otherwise comply in all respects with this schedule and this by-law.
- 3.1.1.3 The total number of dwelling units, excluding lock-off units, must not exceed:
 - (a) 100 units per hectare of site area where the floor space ratio does not exceed 0.90;
 - (b) 132 units per hectare of site area where the floor space ratio exceeds 0.90 and does not exceed 1.20; or
 - (c) 140 units per hectare of site area where the floor space ratio exceeds 1.20.

- 3.1.1.4 Despite section 3.1.1.3(c) above, the Director of Planning may permit an increase to the dwelling unit density provided that the total number of dwelling units on a site, excluding lock-off units, does not exceed:
 - (a) 180 units per hectare of site area where the floor space ratio exceeds 1.20 and does not exceed 1.75; or
 - (b) 240 units per hectare of site area where the floor space ratio exceeds 1.75.

3.1.2 Building Form and Placement

| | Regulations | RM-9A and RM-9AN |
|----------|--|----------------------|
| 3.1.2.1 | Minimum site area | 445 m² |
| 3.1.2.2 | Minimum site frontage | 15.2 m |
| 3.1.2.3 | Maximum site frontage | 50.0 m |
| 3.1.2.4 | Maximum building height for: | |
| | (a) apartment | 13.7 m and 4 storeys |
| | (b) townhouse | 10.7 m and 3 storeys |
| 3.1.2.5 | Minimum front yard depth | 3.7 m |
| 3.1.2.6 | Minimum side yard width | 2.1 m |
| 3.1.2.7 | Minimum rear yard depth for: | |
| | (a) apartment | 3.7 m |
| | (b) apartment in combination with townhouse | 1.2 m |
| 3.1.2.8 | Maximum site coverage for all buildings | 55% of the site area |
| 3.1.2.9 | Maximum area of impermeable materials | 75% of the site area |
| 3.1.2.10 | Minimum separation between buildings located on a site frontage and rear buildings | 7.3 m |

Discretion to Vary Other Regulations

- 3.1.2.11 If the Director of Planning considers the intent of this schedule and all applicable Council policies and guidelines, the Director of Planning may vary:
 - (a) the minimum site area;

- (b) the minimum site frontage for a locked in lot:
- (c) the maximum site frontage;
- (d) the maximum building height for a rear building to a height not exceeding 12.2 m and 4 storeys;
- (e) the minimum front yard depth;
- (f) the minimum side yard width;
- (g) the minimum rear yard depth to a minimum of 1.2 m for apartment;
- (h) the maximum site coverage;
- the maximum area of impermeable materials for developments providing underground parking; and
- (j) the minimum separation between a building located on a site frontage and a rear building.

Diagram: Building placement for apartment in combination with townhouse

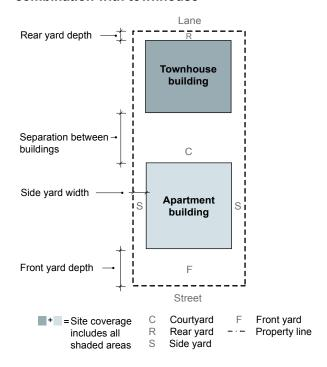
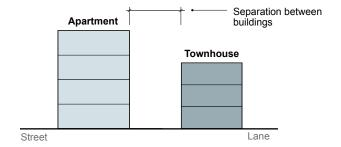


Diagram: Apartment in combination with townhouse



3.2 Triplex

Triplex is subject to the following regulations.

3.2.1 Density and Floor Area

- 3.2.1.1 The maximum floor space ratio is 0.70, except that on sites with a site frontage less than 12.8 m, the Director of Planning may increase:
 - (a) the permitted floor space ratio for triplex developed as secured market rental housing or social housing, to a maximum of 0.90; or
 - (b) the permitted floor area by 1 m² per amenity share or per affordable housing share provided to the City at no cost to the City, to a maximum floor space ratio of 0.90,

if the Director of Planning considers the intent of this schedule, all applicable Council policies and guidelines, and the submission of any advisory group, property owner or tenant.

- 3.2.1.2 Despite section 3.2.1.1(b) above, the maximum floor space ratio achievable as a result of the provision of amenity shares or affordable housing shares must otherwise comply in all respects with this schedule and this by-law.
- 3.2.1.3 The total number of dwelling units on a site, excluding lock-off units, must not exceed 100 units per hectare of site area.

3.2.2 Building Form and Placement

| | Regulations | RM-9A and RM-9AN |
|---------|---|----------------------|
| 3.2.2.1 | Minimum site area | 303 m² |
| 3.2.2.2 | Maximum building height | 10.7 m |
| 3.2.2.3 | Minimum front yard depth | 3.7 m |
| 3.2.2.4 | Minimum side yard width | 1.2 m |
| 3.2.2.5 | Minimum rear yard depth | 7.6 m |
| 3.2.2.6 | Maximum site coverage for all buildings | 55% of the site area |
| 3.2.2.7 | Maximum area of impermeable materials | 75% of the site area |

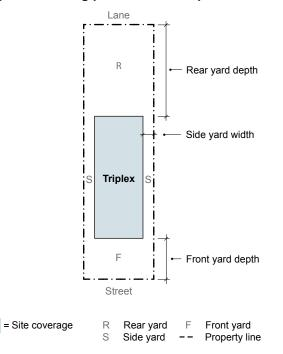
Site Area

3.2.2.8 The Director of Planning may reduce the minimum site area if the lot was on record in the Land Title Office prior to May 27, 2014, and if the Director of Planning considers the quality and liveability of the resulting units, the impact on neighbouring properties, and the intent of this schedule and all applicable Council policies and guidelines.

Discretion to Vary Other Regulations

- 3.2.2.9 If the Director of Planning considers the intent of this schedule and all applicable Council policies and guidelines, the Director of Planning may vary:
 - (a) the minimum front yard depth;
 - (b) the minimum rear yard depth to a minimum of 1.2 m; and
 - (c) the maximum site coverage.

Diagram: Building placement for triplex



3.3 Duplex in Combination with Another Principal Building and Duplex with Secondary Suite in Combination with Another Principal Building

Duplex or duplex with secondary suite, in combination with another principal building, are subject to the following regulations.

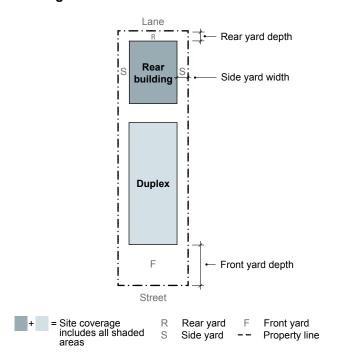
3.3.1 Density and Floor Area

3.3.1.1 The maximum floor space ratio is 0.70.

3.3.2 Building Form and Placement

| | Regulations | RM-9A and RM-9AN |
|---------|---|----------------------|
| 3.3.2.1 | Minimum site area | 334 m² |
| 3.3.2.2 | Maximum building height | 10.7 m |
| 3.3.2.3 | Minimum front yard depth | 3.7 m |
| 3.3.2.4 | Minimum side yard width | 2.1 m |
| 3.3.2.5 | Minimum rear yard depth | 1.2 m |
| 3.3.2.6 | Maximum site coverage for all buildings | 55% of the site area |
| 3.3.2.7 | Maximum area of impermeable materials | 75% of the site area |

Diagram: Building placement for 2 principal buildings on a site



3.4 Single Detached House in Combination with Another Principal Building and Single Detached House with Secondary Suite in Combination with Another Principal Building

Single detached house or single detached house with secondary suite, in combination with another principal building, are subject to the following regulations.

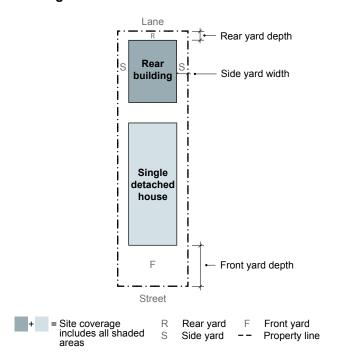
3.4.1 Density and Floor Area

3.4.1.1 The maximum floor space ratio is 0.70.

3.4.2 Building Form and Placement

| | Regulations | RM-9A and RM-9AN |
|---------|---|----------------------|
| 3.4.2.1 | Minimum site area | 334 m² |
| 3.4.2.2 | Maximum building height | 10.7 m |
| 3.4.2.3 | Minimum front yard depth | 3.7 m |
| 3.4.2.4 | Minimum side yard width | 2.1 m |
| 3.4.2.5 | Minimum rear yard depth | 1.2 m |
| 3.4.2.6 | Maximum site coverage for all buildings | 55% of the site area |
| 3.4.2.7 | Maximum area of impermeable materials | 75% of the site area |

Diagram: Building placement for 2 principal buildings on a site



3.5 Infill Single Detached House

Infill single detached house is subject to the following regulations.

3.5.1 Density and Floor Area

3.5.1.1 The maximum floor space ratio is 0.70 for the overall site, except that the Director of Planning may increase the permitted floor space ratio to a maximum of 0.90, if the Director of Planning considers the intent of this schedule, all applicable Council policies and guidelines, and the submission of any advisory group, property owner or tenant.

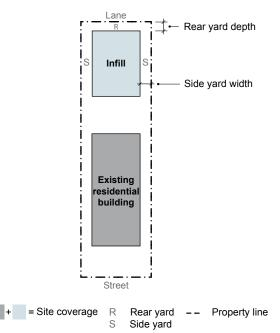
3.5.2 Building Form and Placement

| | Regulations | RM-9A and RM-9AN |
|---------|---|----------------------|
| 3.5.2.1 | Minimum site area | 303 m² |
| 3.5.2.2 | Maximum building height | 10.7 m |
| 3.5.2.3 | Minimum side yard width | 1.2 m |
| 3.5.2.4 | Minimum rear yard depth | 1.2 m |
| 3.5.2.5 | Maximum site coverage for all buildings | 55% of the site area |
| 3.5.2.6 | Maximum area of impermeable materials | 75% of the site area |

Site Area

3.5.2.7 The Director of Planning may reduce the minimum site area if the lot was on record in the Land Title Office prior to May 27, 2014 and if the Director of Planning considers the quality and liveability of the resulting units, the impact on neighbouring properties, and the intent of this schedule and all applicable Council policies and guidelines.

Diagram: Building placement for infill



3.6 Multiple Conversion Dwelling

Multiple conversion dwelling is subject to the following regulations.

3.6.1 Density and Floor Area

3.6.1.1 The maximum floor space ratio is 0.70, except that the Director of Planning may increase the permitted floor space ratio to a maximum of 0.90, if the Director of Planning considers the intent of this schedule, all applicable Council policies and guidelines, and the submission of any advisory group, property owner or tenant.

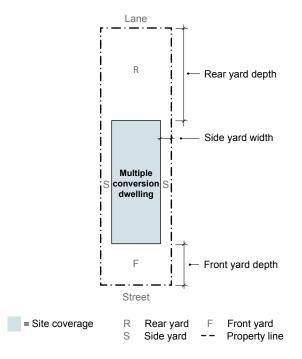
3.6.2 Building Form and Placement

| | Regulations | RM-9A and RM-9AN |
|---------|--|----------------------|
| 3.6.2.1 | Minimum site area | 303 m² |
| 3.6.2.2 | Maximum building height | 10.7 m |
| 3.6.2.3 | Minimum front yard depth | 3.7 m |
| 3.6.2.4 | Minimum side yard width for multiple conversion dwelling containing: | |
| | (a) 2 dwelling units | 2.1 m |
| | (b) more than 2 dwelling units | 1.2 m |
| 3.6.2.5 | Minimum rear yard depth | 7.6 m |
| 3.6.2.6 | Maximum site coverage for all buildings | 55% of the site area |
| 3.6.2.7 | Maximum area of impermeable materials | 75% of the site area |

Site Area

3.6.2.8 Despite the minimum site area in section **3.6.2.1** above, there is no minimum site area requirement for multiple conversion dwelling having 2 dwelling units that is the only building on the site.

Diagram: Building placement for multiple conversion dwelling



3.7 Seniors Supportive or Assisted Housing

Seniors supportive or assisted housing is subject to the following regulations.

3.7.1 Density and Floor Area

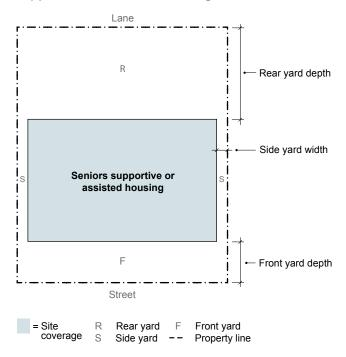
- 3.7.1.1 The maximum floor space ratio is 0.70, except that if the Director of Planning considers the intent of this schedule, all applicable Council policies and guidelines, and the submission of any advisory group, property owner or tenant, the Director of Planning may increase:
 - (a) the permitted floor space ratio for seniors supportive or assisted housing developed as secured market rental housing or social housing to a maximum of:
 - (i) 1.20 on sites with a site frontage less than 15.2 m and where the development site consists of locked in lots.
 - (ii) 1.50 on sites with a minimum site frontage of 15.2 m,
 - (iii) 1.75 on sites with a minimum site frontage of 15.2 m and located on a corner site, or
 - (iv) 2.00 on sites with a minimum site frontage of 27.4 m; or
 - (b) the permitted floor area by 1 m² per amenity share or per affordable housing share provided to the City at no cost to the City, to a maximum floor space ratio of:
 - (i) 1.20 on sites with a site frontage less than 15.2 m and where the development site consists of locked in lots,
 - (ii) 1.50 on sites with a minimum site frontage of 15.2 m,
 - (iii) 1.75 on sites with a minimum site frontage of 15.2 m and located on a corner site, or
 - (iv) 2.00 on sites with a minimum site frontage of 27.4 m.
- 3.7.1.2 Despite section 3.7.1.1(b) above, the maximum floor space ratio achievable as a result of the provision of amenity shares or affordable housing shares must otherwise comply in all respects with this schedule and this by-law.

3.7.2 Building Form and Placement

| | Regulations | RM-9A and RM-9AN |
|---------|--------------------------|------------------|
| 3.7.2.1 | Minimum site area | 445 m² |
| 3.7.2.2 | Maximum building height | 10.7 m |
| 3.7.2.3 | Minimum front yard depth | 3.7 m |

| | Regulations | RM-9A and RM-9AN |
|---------|---|----------------------|
| 3.7.2.4 | Minimum side yard width | 2.1 m |
| 3.7.2.5 | Minimum rear yard depth | 7.6 m |
| 3.7.2.6 | Maximum site coverage for all buildings | 55% of the site area |
| 3.7.2.7 | Maximum area of impermeable materials | 75% of the site area |

Diagram: Building placement for seniors supportive or assisted housing



3.8 Other Uses

Uses not regulated by sections 3.1 to 3.7 of this schedule are subject to the following regulations, except:

- (a) single detached house or single detached house with secondary suite, as the only principal building on the site, which are regulated by the R1-1 District Schedule; and
- (b) laneway house, which is only permitted in combination with those uses described in section 3.8(a) above.

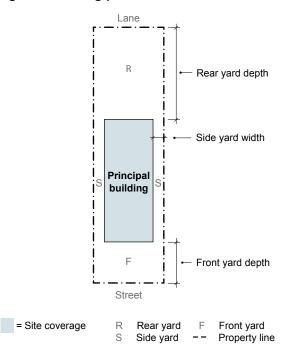
3.8.1 Density and Floor Area

3.8.1.1 The maximum floor space ratio is 0.70.

3.8.2 Building Form and Placement

| | Regulations | RM-9A and RM-9AN |
|---------|---|----------------------|
| 3.8.2.1 | Maximum building height | 10.7 m |
| 3.8.2.2 | Minimum front yard depth | 3.7 m |
| 3.8.2.3 | Minimum side yard width | 2.1 m |
| 3.8.2.4 | Minimum rear yard depth | 7.6 m |
| 3.8.2.5 | Maximum site coverage for all buildings | 55% of the site area |
| 3.8.2.6 | Maximum area of impermeable materials | 75% of the site area |

Diagram: Building placement for other uses



4 GENERAL REGULATIONS

All uses in these districts, except single detached house or single detached house with secondary suite, as the only principal building on the site, and laneway house, are subject to the following regulations.

4.1 Amenity Shares and Affordable Housing Shares

- 4.1.1 For the purposes of this schedule, amenity has the meaning set out in **Schedule F: Affordable Housing Share and Amenity Share Cost Schedule** of this by-law.
- 4.1.2 For the purposes of this schedule, the cost of an amenity share or affordable housing share is the amount specified per m² in **Schedule F: Affordable Housing and Amenity Share Cost Schedule** of this by-law for the RM-9A and RM-9AN zoning districts.

4.2 Computation of Floor Area

- 4.2.1 Computation of floor area must include:
 - (a) all floors, including earthen floor, to be measured to the extreme outer limits of the building, including accessory buildings; and
 - (b) stairways, fire escapes, elevator shafts and other features that the Director of Planning considers similar to the foregoing, measured by their gross cross-sectional areas and included in the measurements for each floor at which they are located.
- 4.2.2 Computation of floor area must exclude:
 - (a) balconies and decks, and any other appurtenances that the Director of Planning considers similar to the foregoing, provided that the total area of these exclusions does not exceed 12% of the permitted floor area for multiple dwelling and 8% of the permitted floor area for all other uses;
 - (b) patios and roof decks, if the Director of Planning considers the impact on privacy and overlook;
 - (c) for multiple dwelling, where floors are used for:
 - (i) off-street parking and loading, those floors or portions thereof that are located underground, provided that the maximum exclusion for a parking space does not exceed 7.3 m in length,
 - (ii) bicycle storage located underground or, if located at or above base surface, contained in an accessory building that complies with section 2.2.14 of this schedule, and
 - (iii) heating and mechanical equipment, or uses that the Director of Planning considers similar to the foregoing, any of which are located below the base surface;
 - (d) for dwelling uses other than multiple dwelling, where floors are used for off-street parking and loading, or bicycle storage in multiple conversion dwellings containing 3 or more dwelling units, or uses that the Director of Planning considers similar to the foregoing:

- (i) those floors or portions thereof not exceeding 7.3 m in length, which are located in an accessory building that complies with section 2.2.13 of this schedule, or in an infill single detached house or principal building located within 7.9 m of the ultimate rear property line, up to a maximum of 48 m², and
- (ii) on sites with no developed secondary access, those floors or portions thereof not exceeding 7.3 m in length and minimum required manoeuvring aisle, which are located either in a principal building, an accessory building, or an infill single detached house up to a maximum area that the Director of Planning may determine, if the Director of Planning considers the intent of this schedule and all applicable Council policies and guidelines;
- (e) for non-dwelling uses, where floors are used for off-street parking and loading, heating and mechanical equipment, or uses that the Director of Planning considers similar to the foregoing, those floors or portions thereof not exceeding 7.3 m in length, which are located in an accessory building located within 7.9 m of the ultimate rear property line, or underground;
- (f) amenity areas, including child day care facilities, recreation facilities and meeting rooms, to a maximum of 10% of the total permitted floor area;
- (g) areas of undeveloped floors that are located:
 - (i) above the highest storey or partial storey, and to which there is no permanent means of access other than a hatch, or
 - (ii) adjacent to a storey or partial storey with a ceiling height of less than 1.2 m;
- (h) floors located at or below finished grade with a ceiling height of less than 1.2 m;
- (i) for multiple dwelling, all residential storage area above or below base surface, except that if residential storage area above base surface exceeds 3.7 m² per dwelling unit, there will be no exclusion for any of the residential storage area above base surface for that unit;
- (j) entries, porches and verandahs, and covered porches above the first storey if:
 - (i) the side facing the street, rear property line, courtyard, park or school is open or protected by guards that do not exceed the required minimum height,
 - (ii) the total area of these exclusions, when combined with the balcony and deck exclusions under section 4.2.2(a) above, does not exceed 16% of the permitted floor area for multiple dwelling, and 13% of the permitted floor area for all other uses, and
 - (iii) the ceiling height, excluding roof structures, of the total area being excluded does not exceed 3.1 m measured from the entry, porch or verandah floor;
- (k) above grade floor area built as open to below, designed in combination with venting skylights, opening clerestory windows or other similar features that, in the opinion of the Director of Planning, reduce energy consumption or improve natural light and ventilation to a maximum exclusion of 1% of permitted floor area; and

(I) unconditioned floor areas with a ceiling height or height to the underside of joists of less than 2.0 m located below the floors of entries, porches and verandahs complying with section 4.2.2(j) above, to which there is no access from the interior of the building.

4.3 Dwelling Unit Density: Calculation

4.3.1 Where the calculation of dwelling units per hectare results in a fractional number, the number must be rounded down.

4.4 Yards: Projections and Measurement

4.4.1 For multiple dwelling, portions of basement floor area directly below entries, porches and verandahs may project up to 1.8 m into the required front yard.

4.5 Site Coverage and Impermeability: Measurement

4.5.1 The maximum area of impermeable materials includes site coverage for all buildings.

4.6 Horizontal Angle of Daylight

- 4.6.1 Each habitable room must have at least 1 window on an exterior wall of a building.
- 4.6.2 For the purposes of section 4.6.1 above, habitable room means any room except a bathroom or kitchen.
- 4.6.3 Each exterior window must be located so that a plane or planes extending from the window and formed by an angle of 50 degrees, or 2 angles with a sum of 70 degrees, will encounter no obstruction over a distance of 24.0 m.
- 4.6.4 The plane or planes referred to in section **4.6.3** above must be measured horizontally from the centre of the bottom of each window.
- 4.6.5 An obstruction referred to in section **4.6.3** above means:
 - (a) any part of the same building excluding permitted projections; or
 - (b) the largest building permitted on any adjoining site.
- 4.6.6 The Director of Planning may vary the horizontal angle of daylight requirement if:
 - (a) the Director of Planning considers the intent of this schedule and all applicable Council policies and guidelines; and
 - (b) the minimum distance of unobstructed view is at least 4.2 m.

RM-9, RM-9N and RM-9BN

Districts Schedule

1 INTENT AND OVERVIEW

1.1 Intent

The intent of this schedule is to permit a variety of multiple dwelling types including 4-storey apartments and townhouses, with emphasis on creating a variety of dwelling unit sizes, including those appropriate for families with children. In the RM-9N and RM-9BN districts, acoustic regulations in **Section 10** of this by-law apply to dwelling units close to arterial streets or a rapid transit guideway.

Without limitation, applicable Council policies and guidelines for consideration include the RM-9, RM-9A, RM-9A, and RM-9BN Guidelines.

1.2 Overview

The table below provides an overview of the outright and conditional approval uses in the RM-9, RM-9N and RM-9BN districts, categorized by the minimum site area required, where applicable. Applicable density, form and placement regulations in section 3 of this schedule are cross-referenced in the third column.

| Minimum Site Area | Use | Density, Form and Placement Regulations |
|----------------------|---|---|
| | Apartment | 3.1 |
| 445 m ² | Townhouse | 3.1 |
| 445 111 | Freehold Rowhouse - only in the RM-9 and RM-9N districts | 3.2 |
| | Seniors Supportive or Assisted Housing | 3.8 |
| 22.4 m² | Duplex or Duplex with Secondary Suite, in combination with another principal building | 3.4 |
| 334 m² | Single Detached House or Single Detached House with Secondary Suite, in combination with another principal building | 3.5 |
| | Triplex | 3.3 |
| 303 m² | Infill Single Detached House | 3.6 |
| | Multiple Conversion Dwelling | 3.7 |
| | Other uses in section 2.1 of this schedule | 3.9 |

| Minimum Site Area | Use | Density, Form and Placement Regulations |
|---|---|---|
| Regulated by the R1-1 District Schedule | Single Detached House or Single Detached House with Secondary Suite | Regulated by the R1-1 District Schedule |
| | Laneway House | Subject to the R1-1 District Schedule |

2 USE REGULATIONS

2.1 Outright and Conditional Approval Uses

All outright and conditional approval uses are subject to all other provisions of this by-law, including **Section 2**, **Section 10** and **Section 11**, and compliance with the regulations of this schedule including section **2.2**.

The uses identified in the table below as outright approval uses are permitted in these districts and will be issued a permit.

The uses identified in the table below as conditional approval uses may be approved in these districts by the Director of Planning, with or without conditions, if the Director of Planning considers:

- (a) the intent of this schedule and all applicable Council policies and guidelines; and
- (b) the submission of any advisory group, property owner or tenant.

Uses are listed under their general land use category. Applicable use-specific regulations in section 2.2 of this schedule are cross-referenced in the third column. Cross-references to applicable use-specific regulations are provided for information purposes only and do not form part of this by-law.

| Use | Approval | Use-Specific Regulations |
|---|-------------|-----------------------------|
| Agricultural Uses | | |
| Urban Farm - Class A | Conditional | |
| Cultural and Recreational Uses | | |
| Club | Conditional | |
| Community Centre or Neighbourhood House | Conditional | |
| Library, in combination with Community Centre | Conditional | |
| Park or Playground | Conditional | |

| Use | Approval | Use-Specific Regulations |
|---|-------------|--------------------------|
| Dwelling Uses | | |
| Apartment | Conditional | 2.2.1 |
| Duplex, in combination with another principal building | Conditional | |
| Duplex with Secondary Suite, in combination with another principal building | Conditional | 2.2.2 |
| Freehold Rowhouse, only in the RM-9 and RM-9N districts | Conditional | 2.2.1 |
| Infill Single Detached House, in combination with the retention of a building existing on the site prior to January 1, 1940 | Conditional | |
| Laneway House | Conditional | 2.2.3 |
| Mixed-Use Residential Building | Conditional | 2.2.4 |
| Multiple Conversion Dwelling, containing 2 dwelling units | Outright | 2.2.5 |
| Multiple Conversion Dwelling, not permitted as an outright approval use and resulting from the conversion of a building existing as of May 27, 2014 | Conditional | 2.2.6 |
| Principal Dwelling Unit with Lock-Off Unit | Conditional | 2.2.7 |
| Seniors Supportive or Assisted Housing | Conditional | |
| Single Detached House | Outright | 2.2.8 |
| Single Detached House with Secondary Suite | Conditional | 2.2.8 |
| Single Detached House, in combination with another principal building | Conditional | |
| Single Detached House with Secondary Suite, in combination with another principal building | Conditional | 2.2.9 |
| Townhouse | Conditional | 2.2.1 |
| Triplex | Conditional | 2.2.1 |
| Institutional Uses | | |
| Ambulance Station | Conditional | |
| Child Day Care Facility | Conditional | |
| Church | Conditional | |
| Community Care Facility - Class A | Outright | 2.2.10 |
| Community Care Facility - Class B | Conditional | |
| Group Residence | Conditional | |
| Hospital | Conditional | |
| Public Authority Use, essential in these districts | Conditional | |
| School - Elementary or Secondary | Conditional | |
| Social Service Centre | Conditional | |

| Use | Approval | Use-Specific Regulations |
|--|-------------|--------------------------|
| Retail Uses | | |
| Farmers' Market | Conditional | 2.2.11 |
| Neighbourhood Grocery Store | Conditional | |
| Public Bike Share | Conditional | |
| Retail Store, existing as of October 4, 2016, and only in the RM-9BN district | Conditional | |
| Service Uses | | |
| Bed and Breakfast Accommodation | Conditional | |
| Short Term Rental Accommodation | Conditional | |
| Utility and Communication Uses | | |
| Public Utility | Conditional | |
| uncategorized | | |
| Accessory Buildings, customarily ancillary to any use listed in this section 2.1, other than Multiple Dwelling or Freehold Rowhouse | Outright | 2.2.12 |
| Accessory Buildings, customarily ancillary to any use listed in this section 2.1, other than Multiple Dwelling or Freehold Rowhouse, and not permitted as an outright approval use | Conditional | |
| Accessory Building, customarily ancillary to Multiple Dwelling or Freehold Rowhouse | Conditional | 2.2.13 |
| Accessory Uses, customarily ancillary to any outright approval use listed in this section 2.1 | Outright | 2.2.14 |
| Accessory Uses, customarily ancillary to any conditional approval use listed in this section 2.1 | Conditional | |
| Deposition or extraction of material, which alters the configuration of the land | Conditional | |

2.2 Use-Specific Regulations

- 2.2.1 The Director of Planning may permit more than 1 apartment, townhouse or freehold rowhouse building on a site if the Director of Planning considers the intent of this schedule and all applicable Council policies and guidelines.
- 2.2.2 Duplex with secondary suite, in combination with another principal building, must have no more than 1 secondary suite for each dwelling unit.
- 2.2.3 Laneway house is subject to the R1-1 District Schedule and must be in combination with a single detached house or a single detached house with secondary suite, which is the only principal building on the site.

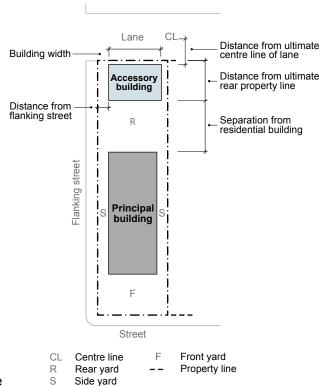
- 2.2.4 The only non-dwelling use permitted in a mixed-use residential building is neighbourhood grocery store.
- 2.2.5 Multiple conversion dwelling containing 2 dwelling units is permitted as an outright approval use if:
 - (a) there are no additions to the building;
 - (b) no housekeeping or sleeping units are created;
 - (c) the development complies with sections 3.7.2.6, 3.7.2.7 and 4.5 of this schedule; and
 - (d) no development permit is issued until the requisite permits required by other by-laws that relate to design, construction and safety of buildings are issuable.
- 2.2.6 Multiple conversion dwelling that is not permitted as an outright approval use, resulting from the conversion of a building existing as of May 27, 2014, may be permitted as a conditional approval use if:
 - (a) the Director of Planning considers the quality and liveability of the resulting units, the suitability of the building for conversion in terms of age and size, and the impact of the conversion on adjacent properties;
 - (b) there are no additions to buildings constructed on or after January 1, 1940, except additions up to 5 m² used as exits:
 - (c) no housekeeping or sleeping units are created; and
 - (d) there are no more than 3 dwelling units.
- 2.2.7 Principal dwelling unit with lock-off unit may be permitted only in a multiple dwelling or freehold rowhouse and there may be:
 - (a) no more than 1 lock-off unit for every 3 principal dwelling units in a multiple dwelling, except that the Director of Planning may permit a higher ratio after considering the intent of this schedule and all applicable Council policies and guidelines; and
 - (b) no more than 1 lock-off unit for every freehold rowhouse.
- 2.2.8 Where a single detached house or single detached house with secondary suite is the only principal building on the site:
 - (a) it must comply with the R1-1 District Schedule; and
 - (b) the lot must have been on record in the Land Title Office prior to January 16, 2018.
- 2.2.9 Single detached house with secondary suite, in combination with another principal building, must have no more than 1 secondary suite for each dwelling unit.
- 2.2.10 Community care facility class A is subject to the regulations, variations and relaxations that apply to single detached house.

- 2.2.11 Farmers' market may be permitted if the Director of Planning considers the appropriateness of the use with respect to compatibility with nearby sites, parking, traffic, noise, hours of operation, size of facility and pedestrian amenity.
- 2.2.12 Accessory buildings customarily ancillary to any use listed in section 2.1 of this schedule, other than those ancillary to multiple dwelling and freehold rowhouse, are permitted as an outright approval use if:
 - (a) no accessory building exceeds 3.7 m in height, measured to:
 - (i) the highest point of a flat roof,
 - (ii) the deck line of a mansard roof, or
 - (iii) the mean height between the eaves and the ridge of a gable, hip or gambrel roof,

provided that no portion of an accessory building exceeds 4.6 m in building height;

- (b) all accessory buildings are located:
 - (i) within 7.9 m of the ultimate rear property line,
 - (ii) at least 3.6 m from the ultimate centre line of any rear or flanking lane, and
 - (iii) at least 1.5 m from a flanking street;
- (c) the total floor area of all accessory buildings, measured to the extreme outer limits of the building, does not exceed 48 m²;
- (d) the combined building width for all accessory buildings does not exceed 80% of the width of the site at the rear property line;
- (e) the separation from any residential building is at least 3.7 m; and
- (f) roof decks and decks are not located on an accessory building.
- 2.2.13 Accessory buildings customarily ancillary to multiple dwelling and freehold rowhouse may be permitted as a conditional approval use if:
 - (a) no accessory building exceeds 3.7 m in height, measured to:
 - (i) the highest point of a flat roof,

Diagram: Building placement for accessory buildings



- (ii) the deck line of a mansard roof, or
- (iii) the mean height between the eaves and the ridge of a gable, hip or gambrel roof, except that no portion of an accessory building may exceed 4.6 m in building height;
- (b) all accessory buildings are located:
 - (i) within 7.9 m of the ultimate rear property line,
 - (ii) at least 3.6 m from the ultimate centre line of any rear or flanking lane, and
 - (iii) at least 1.5 m from a flanking street;
- (c) the total floor area of all accessory buildings, measured to the extreme outer limits of the building, does not exceed 48 m², except that the Director of Planning may increase the total floor area of all accessory buildings to a maximum of 24 m² for each dwelling unit, not including lock-off units, if the Director of Planning considers the intent of this schedule and all applicable Council policies and guidelines;
- (d) the combined building width for all accessory buildings does not exceed 30% of the width of the site at the rear property line, except that the Director of Planning may increase the maximum building width up to 80%, if the Director of Planning considers the intent of this schedule and all applicable Council policies and guidelines;
- (e) the separation from any residential building is at least 3.7 m; and
- (f) roof decks and decks are not located on an accessory building.
- 2.2.14 Accessory parking spaces customarily ancillary to any outright approval use listed in section 2.1 above must comply with the provisions of section 2.2.12(b) above.

3 DENSITY, FORM AND PLACEMENT REGULATIONS

This section contains density, form and placement regulations organized by use.

3.1 Apartment and Townhouse

Apartment and townhouse are subject to the following regulations.

3.1.1 Density and Floor Area

- 3.1.1.1 The maximum floor space ratio is 0.75 in the RM-9 and RM-9N districts, and 0.70 in the RM-9BN district, except that, if the Director of Planning considers the intent of this schedule, all applicable Council policies and guidelines, and the submission of any advisory group, property owner or tenant, the Director of Planning may increase:
 - (a) the permitted floor space ratio for apartment or townhouse developed as secured market rental housing or social housing to a maximum of:
 - (i) 1.20 on sites with a minimum site frontage of 12.8 m,
 - (ii) 1.50 on sites with a minimum site frontage of 15.2 m, or
 - (iii) 2.00 on sites with a minimum site frontage of 27.4 m; or
 - (b) the permitted floor area by 1 m² per amenity share or per affordable housing share provided to the City at no cost to the City, to a maximum floor space ratio of:
 - (i) 1.20 on sites with a minimum site frontage of 12.8 m,
 - (ii) 1.50 on sites with a minimum site frontage of 15.2 m, or
 - (iii) 2.00 on sites with a minimum site frontage of 27.4 m.
- 3.1.1.2 Despite section 3.1.1.1(b) above, the maximum floor space ratio achievable as a result of the provision of amenity shares or affordable housing shares must otherwise comply in all respects with this schedule and this by-law.
- 3.1.1.3 The total number of dwelling units on a site, excluding lock-off units, must not exceed:
 - (a) 100 units per hectare of site area where the floor space ratio does not exceed 0.90;
 - (b) 132 units per hectare of site area where the floor space ratio exceeds 0.90 and does not exceed 1.20; or
 - (c) 140 units per hectare of site area where the floor space ratio exceeds 1.20.
- 3.1.1.4 Despite section 3.1.1.3(c) above, the Director of Planning may permit an increase to the dwelling unit density provided that the total number of dwelling units, excluding lock-off units, does not exceed:

- (a) 180 units per hectare of site area where the floor space ratio exceeds 1.20 and does not exceed 1.75; or
- (b) 240 units per hectare of site area where the floor space ratio exceeds 1.75.

3.1.2 Building Form and Placement

| | Regulations | RM-9, RM-9N and RM-9BN |
|----------|--|------------------------|
| 3.1.2.1 | Minimum site area | 445 m² |
| 3.1.2.2 | Minimum site frontage | 12.8 m |
| 3.1.2.3 | Maximum site frontage | 50.0 m |
| 3.1.2.4 | Maximum building height for: | |
| | (a) an apartment or townhouse other than a rear building | 12.2 m and 4 storeys |
| | (b) a rear building | 10.7 m and 3 storeys |
| 3.1.2.5 | Minimum front yard depth | 4.9 m |
| 3.1.2.6 | Minimum side yard width | 2.1 m |
| 3.1.2.7 | Minimum rear yard depth for: | |
| | (a) apartment | 3.7 m |
| | (b) townhouse in a courtyard configuration | 1.2 m |
| | (c) townhouse not in a courtyard configuration | 7.6 m |
| 3.1.2.8 | Maximum site coverage for all buildings | 55% of the site area |
| 3.1.2.9 | Maximum area of impermeable materials | 75% of the site area |
| 3.1.2.10 | Minimum separation between buildings located on a site frontage and rear buildings | 7.3 m |

Building Height

3.1.2.11 Despite the maximum building height in section **3.1.2.4(a)** above, the fourth storey of a townhouse building must be a partial storey.

- 3.1.2.12 The Director of Planning may vary the maximum building height for an apartment or townhouse, other than a rear building, to a height not exceeding 13.7 m and 4 storeys if the Director of Planning considers the intent of this schedule and all applicable Council policies and guidelines.
- 3.1.2.13 The Director of Planning may vary the maximum building height for a rear building to a height not exceeding 12.2 m and 4 storeys if the Director of Planning considers the intent of this schedule and all applicable Council policies and guidelines.

Discretion to Vary Other Regulations

- 3.1.2.14 If the Director of Planning considers the intent of this schedule and all applicable Council policies and guidelines, the Director of Planning may vary:
 - (a) the minimum site area;
 - (b) the maximum site frontage;
 - (c) the minimum front yard depth;
 - (d) the minimum side yard width for townhouse;
 - the minimum rear yard depth to a minimum of 1.2 m for apartment and townhouse not in a courtyard configuration;
 - (f) the maximum site coverage;
 - (g) the maximum area of impermeable materials for developments providing underground parking; and
 - (h) the minimum separation between a building located on a site frontage and a rear building.

Diagram: Apartment and townhouse in a courtyard configuration

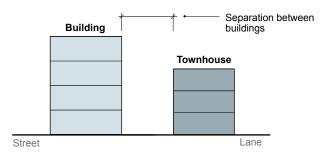
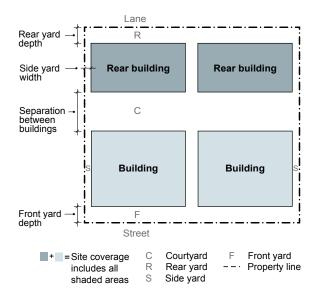
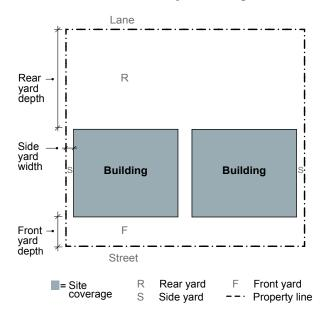


Diagram: Building placement for apartment and townhouse in a courtyard configuration



RM-9, RM-9N and RM-9BN

Diagram: Building placement for apartment and townhouse in a non-courtyard configuration



3.2 Freehold Rowhouse

Freehold rowhouse is subject to the following regulations.

3.2.1 Density and Floor Area

- 3.2.1.1 The maximum floor space ratio is 0.75, except that, if the Director of Planning considers the intent of this schedule, all applicable Council policies and guidelines, and the submission of any advisory group, property owner or tenant, the Director of Planning may increase:
 - (a) the permitted floor space ratio for freehold rowhouse developed as secured market rental housing or social housing, to a maximum of 1.20; or
 - (b) the permitted floor area by 1 m² per amenity share or per affordable housing share provided to the City at no cost to the City, to a maximum floor space ratio of 1.20.
- 3.2.1.2 Despite section 3.2.1.1(b) above, the maximum floor space ratio achievable as a result of the provision of amenity shares or affordable housing shares must otherwise comply in all respects with this schedule and this by-law.
- 3.2.1.3 The total number of dwelling units on a site, excluding lock-off units, must not exceed:
 - (a) 100 units per hectare of site area where the floor space ratio does not exceed 0.90; or
 - (b) 132 units per hectare of site area where the floor space ratio exceeds 0.90.

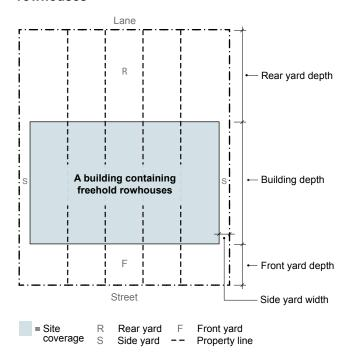
3.2.2 Building Form and Placement

| | Regulations | RM-9, RM-9N and RM-9BN |
|---------|---|------------------------|
| 3.2.2.1 | Minimum site area | 445 m² |
| 3.2.2.2 | Maximum building height | 10.7 m |
| 3.2.2.3 | Minimum front yard depth | 4.9 m |
| 3.2.2.4 | Minimum side yard width | 1.2 m |
| 3.2.2.5 | Minimum rear yard depth | 7.6 m |
| 3.2.2.6 | Maximum site coverage for all buildings | 55% of the site area |
| 3.2.2.7 | Maximum area of impermeable materials | 75% of the site area |

Site Area

3.2.2.8 The Director of Planning may reduce the minimum site area if the Director of Planning considers the intent of this schedule and all applicable Council policies and guidelines.

Diagram: Building placement for freehold rowhouses



3.3 Triplex

Triplex is subject to the following regulations.

3.3.1 Density and Floor Area

- 3.3.1.1 The maximum floor space ratio is 0.75 in the RM-9 and RM-9N districts, and 0.70 in the RM-9BN district, except that, on sites that are less than 445 m² in size or with a site frontage less than 12.8 m, the Director of Planning may increase:
 - (a) the permitted floor space ratio for triplex developed as secured market rental housing or social housing, to a maximum of 0.90; or
 - (b) the permitted floor area by 1 m² per amenity share or per affordable housing share provided to the City at no cost to the City, to a maximum floor space ratio of 0.90,

if the Director of Planning considers the intent of this schedule, all applicable Council policies and guidelines, and the submission of any advisory group, property owner or tenant.

- 3.3.1.2 Despite section 3.3.1.1(b) above, the maximum floor space ratio achievable as a result of the provision of amenity shares or affordable housing shares must otherwise comply in all respects with this schedule and this by-law.
- 3.3.1.3 The total number of dwelling units on a site, excluding lock-off units, must not exceed 100 units per hectare of site area.

3.3.2 Building Form and Placement

| | Regulations | RM-9, RM-9N and RM-9BN |
|---------|---|------------------------|
| 3.3.2.1 | Minimum site area | 303 m² |
| 3.3.2.2 | Maximum building height | 10.7 m |
| 3.3.2.3 | Minimum front yard depth | 4.9 m |
| 3.3.2.4 | Minimum side yard width | 1.2 m |
| 3.3.2.5 | Minimum rear yard depth | 7.6 m |
| 3.3.2.6 | Maximum site coverage for all buildings | 55% of the site area |
| 3.3.2.7 | Maximum area of impermeable materials | 75% of the site area |

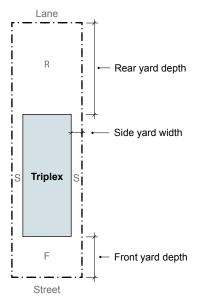
Site Area

3.3.2.8 The Director of Planning may reduce the minimum site area if the lot was on record in the Land Title Office prior to May 27, 2014 and if the Director of Planning considers the quality and liveability of the resulting units, the impact on neighbouring properties, and the intent of this schedule and all applicable Council policies and guidelines.

Discretion to Vary Other Regulations

- 3.3.2.9 If the Director of Planning considers the intent of this schedule and all applicable Council policies and guidelines, the Director of Planning may vary:
 - the minimum front yard depth;
 - (b) the minimum rear yard depth to a minimum of 1.2 m;
 - the maximum site coverage; and
 - (d) the maximum area of impermeable materials.

Diagram: Triplex



= Site coverage

- Rear yard Front yard
- Side yard Property line

3.4 Duplex in Combination with Another Principal Building and Duplex with Secondary Suite in Combination with Another Principal Building

Duplex or duplex with secondary suite, in combination with another principal building, are subject to the following regulations.

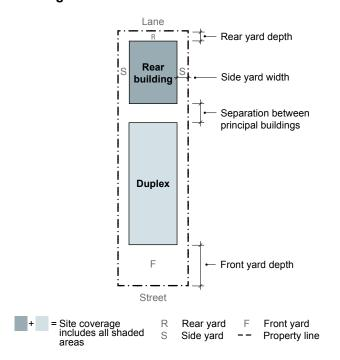
3.4.1 Density and Floor Area

- 3.4.1.1 The maximum floor space ratio is:
 - (a) 0.75 in the RM-9 and RM-9N districts; and
 - (b) 0.70 in the RM-9BN district.

3.4.2 Building Form and Placement

| | Regulations | RM-9, RM-9N and RM-9BN |
|---------|---|------------------------|
| 3.4.2.1 | Minimum site area | 334 m² |
| 3.4.2.2 | Maximum building height | 10.7 m |
| 3.4.2.3 | Minimum front yard depth | 4.9 m |
| 3.4.2.4 | Minimum side yard width | 2.1 m |
| 3.4.2.5 | Minimum rear yard depth for: | 1.2 m |
| 3.4.2.6 | Maximum site coverage for all buildings | 55% of the site area |
| 3.4.2.7 | Maximum area of impermeable materials | 75% of the site area |

Diagram: Building placement for 2 principal buildings on a site



3.5 Single Detached House in Combination with Another Principal Building and Single Detached House with Secondary Suite in Combination with Another Principal Building

Single detached house or single detached house with secondary suite, in combination with another principal building, are subject to the following regulations.

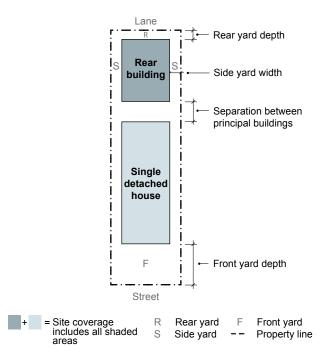
3.5.1 Density and Floor Area

- 3.5.1.1 The maximum floor space ratio is:
 - (a) 0.75 in the RM-9 and RM-9N districts; and
 - (b) 0.70 in the RM-9BN district.

3.5.2 Building Form and Placement

| | Regulations | RM-9, RM-9N and RM-9BN |
|---------|---|------------------------|
| 3.5.2.1 | Minimum site area | 334 m² |
| 3.5.2.2 | Maximum building height | 10.7 m |
| 3.5.2.3 | Minimum front yard depth | 4.9 m |
| 3.5.2.4 | Minimum side yard width | 2.1 m |
| 3.5.2.5 | Minimum rear yard depth | 1.2 m |
| 3.5.2.6 | Maximum site coverage for all buildings | 55% of the site area |
| 3.5.2.7 | Maximum area of impermeable materials | 75% of the site area |

Diagram: Building placement for 2 principal buildings on a site



3.6 Infill Single Detached House

Infill single detached house is subject to the following regulations.

3.6.1 Density and Floor Area

- 3.6.1.1 The maximum floor space ratio for the overall site is:
 - (a) 0.75 in the RM-9 and RM-9N districts; and
 - (b) 0.70 in the RM-9BN district,

except that the Director of Planning may increase the permitted floor space ratio to a maximum of 0.90, if the Director of Planning considers the intent of this schedule, all applicable Council policies and guidelines, and the submission of any advisory group, property owner or tenant.

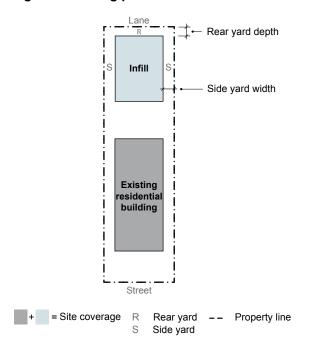
3.6.2 Building Form and Placement

| | Regulations | RM-9, RM-9N and RM-9BN |
|---------|---|------------------------|
| 3.6.2.1 | Minimum site area | 303 m² |
| 3.6.2.2 | Maximum building height | 10.7 m |
| 3.6.2.3 | Minimum side yard width | 1.2 m |
| 3.6.2.4 | Minimum rear yard depth | 1.2 m |
| 3.6.2.5 | Maximum site coverage for all buildings | 55% of the site area |
| 3.6.2.6 | Maximum area of impermeable materials | 75% of the site area |

Site Area

3.6.2.7 The Director of Planning may reduce the minimum site area if the lot was on record in the Land Title Office prior to May 27, 2014 and if the Director of Planning considers the quality and liveability of the resulting units, the impact on neighbouring properties, and the intent of this schedule and all applicable Council policies and guidelines.

Diagram: Building placement for infill



3.7 Multiple Conversion Dwelling

Multiple conversion dwelling is subject to the following regulations.

3.7.1 Density and Floor Area

- 3.7.1.1 The maximum floor space ratio is:
 - (a) 0.75 in the RM-9 and RM-9N districts; and
 - (b) 0.70 in the RM-9BN district,

except that the Director of Planning may increase the permitted floor space ratio to a maximum of 0.90 if the Director of Planning considers the intent of this schedule, all applicable Council policies and guidelines, and the submission of any advisory group, property owner or tenant.

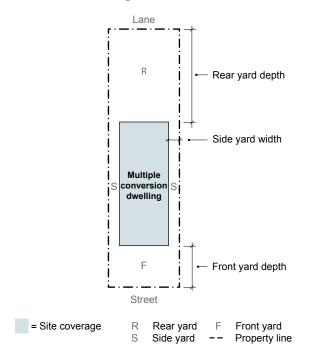
3.7.2 Building Form and Placement

| | Regulations | RM-9, RM-9N and RM-9BN |
|---------|--|------------------------|
| 3.7.2.1 | Minimum site area | 303 m² |
| 3.7.2.2 | Maximum building height | 10.7 m |
| 3.7.2.3 | Minimum front yard depth | 4.9 m |
| 3.7.2.4 | Minimum side yard width for multiple conversion dwelling containing: | |
| | (a) 2 dwelling units | 2.1 m |
| | (b) more than 2 dwelling units | 1.2 m |
| 3.7.2.5 | Minimum rear yard depth | 7.6 m |
| 3.7.2.6 | Maximum site coverage for all buildings | 55% of the site area |
| 3.7.2.7 | Maximum area of impermeable materials | 75% of the site area |

Site Area

3.7.2.8 Despite the minimum site area in section **3.7.2.1** above, there is no minimum site area for multiple conversion dwelling containing 2 dwelling units that is the only building on the site.

Diagram: Building placement for multiple conversion dwelling



3.8 Seniors Supportive or Assisted Housing

Seniors supportive or assisted housing is subject to the following regulations.

3.8.1 Density and Floor Area

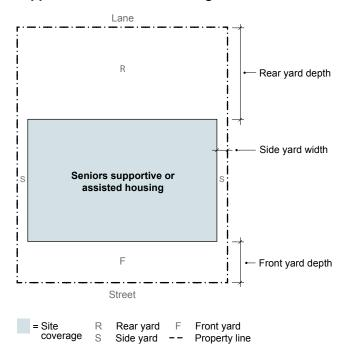
- 3.8.1.1 The maximum floor space ratio is 0.75 in the RM-9 and RM-9N districts, and 0.70 in the RM-9BN district, except that, if the Director of Planning considers the intent of this schedule, all applicable Council policies and guidelines, and the submission of any advisory group, property owner or tenant, the Director of Planning may increase:
 - (a) the permitted floor space ratio for seniors supportive or assisted housing developed as secured market rental housing or social housing to a maximum of:
 - (i) 1.20 on sites with a minimum site frontage of 12.8 m,
 - (ii) 1.50 on sites with a minimum site frontage of 15.2 m, or
 - (iii) 2.00 on sites with a minimum site frontage of 27.4 m; or
 - (b) the permitted floor area by 1 m² per amenity share or per affordable housing share provided to the City at no cost to the City, to a maximum floor space ratio of:
 - (i) 1.20 on sites with a minimum site frontage of 12.8 m,
 - (ii) 1.50 on sites with a minimum site frontage of 15.2 m, or
 - (iii) 2.00 on sites with a minimum site frontage of 27.4 m.
- 3.8.1.2 Despite section 3.8.1.1(b) above, the maximum floor space ratio achievable as a result of the provision of amenity shares or affordable housing shares must otherwise comply in all respects with this schedule and this by-law.

3.8.2 Building Form and Placement

| | Regulations | RM-9, RM-9N and RM-9BN |
|---------|---|------------------------|
| 3.8.2.1 | Minimum site area | 445 m² |
| 3.8.2.2 | Maximum building height | 10.7 m |
| 3.8.2.3 | Minimum front yard depth | 4.9 m |
| 3.8.2.4 | Minimum side yard width | 2.1 m |
| 3.8.2.5 | Minimum rear yard depth | 7.6 m |
| 3.8.2.6 | Maximum site coverage for all buildings | 55% of the site area |

| | Regulations | RM-9, RM-9N and RM-9BN |
|---------|---------------------------------------|------------------------|
| 3.8.2.7 | Maximum area of impermeable materials | 75% of the site area |

Diagram: Building placement for seniors supportive or assisted housing



3.9 Other Uses

Uses not regulated by sections 3.1 to 3.8 of this schedule are subject to the following regulations, except:

- (a) single detached house or single detached house with secondary suite, as the only principal building on the site, which are regulated by the R1-1 District Schedule; and
- (b) laneway house, which is only permitted in combination with those uses described in section 3.9(a) above.

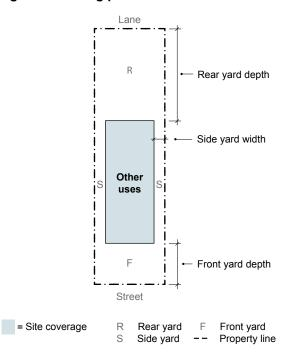
3.9.1 Density and Floor Area

- 3.9.1.1 The maximum floor space ratio is:
 - (a) 0.75 in the RM-9 and RM-9N districts; and
 - (b) 0.70 in the RM-9BN district.

3.9.2 Building Form and Placement

| | Regulations | RM-9, RM-9N and RM-9BN |
|---------|---|------------------------|
| 3.9.2.1 | Maximum building height | 10.7 m |
| 3.9.2.2 | Minimum front yard depth | 4.9 m |
| 3.9.2.3 | Minimum side yard width | 2.1 m |
| 3.9.2.4 | Minimum rear yard depth | 7.6 m |
| 3.9.2.5 | Maximum site coverage for all buildings | 55% of the site area |
| 3.9.2.6 | Maximum area of impermeable materials | 75% of the site area |

Diagram: Building placement for other uses



4 GENERAL REGULATIONS

All uses in these districts, except single detached house or single detached house with secondary suite, as the only principal building on the site, and laneway house, are subject to the following regulations.

4.1 Amenity Shares and Affordable Housing Shares

- 4.1.1 For the purposes of this schedule, amenity has the meaning set out in **Schedule F: Affordable Housing Share and Amenity Share Cost Schedule** of this by-law.
- 4.1.2 For the purposes of this schedule, the cost of an amenity share or affordable housing share is the amount specified per m² in **Schedule F: Affordable Housing and Amenity Share Cost Schedule** of this by-law for the RM-9, RM-9N and RM-9BN zoning districts.

4.2 Computation of Floor Area

- 4.2.1 Computation of floor area must include:
 - (a) all floors, including earthen floor, measured to the extreme outer limits of the building including accessory buildings; and
 - (b) stairways, fire escapes, elevator shafts and other features that the Director of Planning considers similar to the foregoing, measured by their gross cross-sectional areas and included in the measurements for each floor at which they are located.
- 4.2.2 Computation of floor area must exclude:
 - (a) balconies and decks and any other appurtenances that the Director of Planning considers similar to the foregoing, provided that the total area of these exclusions does not exceed 12% of the permitted floor area for multiple dwelling and freehold rowhouse and 8% of the permitted floor area for all other uses;
 - (b) patios and roof decks, if the Director of Planning considers the impact on privacy and overlook;
 - (c) for multiple dwelling and freehold rowhouse, where floors are used for:
 - (i) off-street parking and loading, those floors or portions thereof that are located underground, provided that the maximum exclusion for a parking space does not exceed 7.3 m in length,
 - (ii) bicycle storage located underground or, if located at or above base surface, contained in an accessory building that complies with section 2.2.13 of this schedule, and
 - (iii) heating and mechanical equipment or uses that the Director of Planning considers similar to the foregoing, any of which are located below the base surface;
 - (d) for dwelling uses other than multiple dwelling and freehold rowhouse, where floors are used for offstreet parking and loading, or bicycle storage in multiple conversion dwellings containing 3 or more dwelling units, or uses that the Director of Planning considers similar to the foregoing:

- (i) those floors or portions thereof not exceeding 7.3 m in length, which are located in an accessory building that complies with section 2.2.12 of this schedule, or in an infill single detached house located within 7.9 m of the ultimate rear property line, up to a maximum of 48 m², and
- (ii) on sites with no developed secondary access, those floors or portions thereof not exceeding 7.3 m in length and minimum required manoeuvring aisle, which are located either in a principal building, an accessory building, or an infill single detached house up to a maximum area that the Director of Planning may determine, if the Director of Planning considers the intent of this schedule and all applicable Council policies and guidelines;
- (e) for non-dwelling uses, where floors are used for off-street parking and loading, heating and mechanical equipment, or uses that the Director of Planning considers similar to the foregoing, those floors or portions thereof not exceeding 7.3 m in length, which are located in an accessory building located within 7.9 m of the ultimate rear property line, or underground;
- (f) amenity areas, including child day care facilities, recreation facilities and meeting rooms, to a maximum of 10% of the total permitted floor area;
- (g) areas of undeveloped floors that are located:
 - (i) above the highest storey or partial storey, and to which there is no permanent means of access other than a hatch, or
 - (ii) adjacent to a storey or partial storey with a ceiling height of less than 1.2 m;
- (h) floors located at or below finished grade with a ceiling height of less than 1.2 m;
- (i) for multiple dwelling and freehold rowhouse, all residential storage area above or below base surface, except that if residential storage area above base surface exceeds 3.7 m² per dwelling unit, there will be no exclusion for any of the residential storage area above base surface for that unit;
- (j) entries, porches and verandahs, and covered porches above the first storey if:
 - (i) the side facing the street, rear property line, courtyard, park or school is open or protected by guards that do not exceed the required minimum height,
 - (ii) the total area of these exclusions, when combined with the balcony and deck exclusions under section 4.2.2(a) above, does not exceed 16% of the permitted floor area for multiple dwelling and freehold rowhouse, and 13% of the permitted floor area for all other uses, and
 - (iii) the ceiling height, excluding roof structures, of the total area being excluded does not exceed 3.1 m measured from the entry, porch or verandah floor;
- (k) above grade floor area built as open to below, designed in combination with venting skylights, opening clerestory windows or other similar features that, in the opinion of the Director of Planning, reduce energy consumption or improve natural light and ventilation to a maximum exclusion of 1% of permitted floor area; and
- (I) unconditioned floor areas with a ceiling height or height to the underside of joists of less than 2.0 m, located below the floors of entries, porches and verandahs complying with section 4.2.2(j) above, to which there is no access from the interior of the building.

4.3 Dwelling Unit Density: Calculation

4.3.1 Where the calculation of dwelling units per hectare results in a fractional number, the number must be rounded down.

4.4 Yards: Projections and Measurement

4.4.1 For multiple dwelling and freehold rowhouse, portions of basement floor area directly below entries, porches and verandahs may project up to 1.8 m into the required front yard.

4.5 Site Coverage and Impermeability: Measurement

4.5.1 The maximum area of impermeable materials includes site coverage for all buildings.

4.6 Horizontal Angle of Daylight

- 4.6.1 Each habitable room must have at least 1 window on an exterior wall of a building.
- 4.6.2 For the purposes of section **4.6.1** above, habitable room means any room except a bathroom or kitchen.
- 4.6.3 Each exterior window must be located so that a plane or planes extending from the window and formed by an angle of 50 degrees, or 2 angles with a sum of 70 degrees, will encounter no obstruction over a distance of 24.0 m.
- 4.6.4 The plane or planes referred to in section **4.6.3** above must be measured horizontally from the centre of the bottom of each window.
- 4.6.5 An obstruction referred to in section 4.6.3 above means:
 - (a) any part of the same building excluding permitted projections; or
 - (b) the largest building permitted on any adjoining site.
- 4.6.6 The Director of Planning may vary the horizontal angle of daylight requirement if:
 - (a) the Director of Planning considers the intent of this schedule and all applicable Council policies and guidelines; and
 - (b) the minimum distance of unobstructed view is at least 2.4 m.

RM-9, RM-9N and RM-9BN

RM-10 and RM-10N

Districts Schedule

1 INTENT AND OVERVIEW

1.1 Intent

The intent of this schedule is to encourage development of apartments up to 6 storeys. Townhouses are encouraged at the rear of sites where lot depth is sufficient. Triplexes may be developed on sites that are not large enough for an apartment. Emphasis is on dwelling units that are varied in size, composition and tenure, including those suitable for families with children. Common and private outdoor spaces are required for apartments and townhouses. These districts seek to foster compact, multiple dwelling neighbourhoods, with additional allowances to enable small-scale, neighbourhood-serving retail and services located on the ground floor of buildings. In the RM-10N district, acoustic regulations in **Section 10** of this by-law apply to dwelling units close to arterial streets.

Without limitation, applicable Council policies and guidelines for consideration include the RM-10 and RM-10N Guidelines.

1.2 Overview

The table below provides an overview of the outright and conditional approval uses in the RM-10 and RM-10N districts, categorized by the minimum site area required, where applicable. Applicable density, form and placement regulations in section 3 of this schedule are cross-referenced in the third column.

| Minimum Site Area | Use | Density, Form and Placement Regulations |
|----------------------|---|---|
| | Apartment | 3.1 |
| | Apartment, in combination with Townhouse | 3.2 |
| 855 m ² | Mixed-Use Residential Building | 3.1 |
| | Mixed-Use Residential Building, in combination with Townhouse | 3.2 |
| | Seniors Supportive or Assisted Housing | 3.4 |
| 285 m² | Triplex | 3.3 |
| | Other uses in section 2.1 of this schedule | 3.5 |

| Minimum Site Area | Use | Density, Form and Placement Regulations |
|---|---|---|
| Regulated by the RT-5 and RT-5N Districts Schedule | Duplex, lawfully existing as of January 31, 2018 | Regulated by the RT-5 and RT-5N Districts Schedule |
| Regulated by the R1-1 District Schedule | Single Detached House or Single Detached House with Secondary Suite, lawfully existing as of January 31, 2018 | Regulated by the R1-1 District Schedule |
| | Laneway House, lawfully existing as of January 31, 2018 | Subject to the R1-1 District Schedule |

2 USE REGULATIONS

2.1 Outright and Conditional Approval Uses

All outright and conditional approval uses are subject to all other provisions of this by-law, including **Section 2**, **Section 10** and **Section 11**, and compliance with the regulations of this schedule including section **2.2**.

The uses identified in the table below as outright approval uses are permitted in these districts and will be issued a permit.

The uses identified in the table below as conditional approval uses may be approved in these districts by the Director of Planning, with or without conditions, if the Director of Planning considers:

- (a) the intent of this schedule and all applicable Council policies and guidelines; and
- (b) the submission of any advisory group, property owner or tenant.

Uses are listed under their general land use category. Applicable use-specific regulations in section 2.2 of this schedule are cross-referenced in the third column. Cross-references to applicable use-specific regulations are provided for information purposes only and do not form part of this by-law.

| Use | Approval | Use-Specific Regulations |
|--------------------------------|-------------|-----------------------------|
| Agricultural Uses | | |
| Urban Farm - Class A | Conditional | |
| Cultural and Recreational Uses | | |
| Artist Studio - Class A | Conditional | 2.2.1 |
| Club | Conditional | |

| | | Use-Specific |
|---|-------------|--------------|
| Use | Approval | Regulations |
| Community Centre or Neighbourhood House | Conditional | |
| Library, in combination with Community Centre | Conditional | |
| Park or Playground | Conditional | |
| Plaza | Conditional | |
| Dwelling Uses | | |
| Apartment | Conditional | 2.2.2 |
| Apartment, in combination with Townhouse | Conditional | 2.2.2, 2.2.4 |
| Duplex, lawfully existing as of January 31, 2018 | Outright | 2.2.5 |
| Infill, in combination with the retention of a building existing on the site as of January 1, 1940 | Conditional | |
| Laneway House, lawfully existing as of January 31, 2018 | Conditional | |
| Mixed-Use Residential Building | Conditional | 2.2.2, 2.2.6 |
| Mixed-Use Residential Building, in combination with Townhouse | Conditional | 2.2.2, 2.2.4 |
| Multiple Conversion Dwelling, containing 2 dwelling units | Outright | 2.2.7 |
| Multiple Conversion Dwelling, not permitted as an outright approval use and resulting from the conversion of a building existing on the site as of January 31, 2018 | Conditional | 2.2.8 |
| Principal Dwelling Unit with Lock-Off Unit | Conditional | 2.2.3 |
| Residential Unit associated with and forming an integral part of an Artist Studio | Conditional | |
| Seniors Supportive or Assisted Housing | Conditional | |
| Single Detached House, lawfully existing as of January 31, 2018 | Outright | 2.2.9 |
| Single Detached House with Secondary Suite, lawfully existing as of January 31, 2018 | Conditional | 2.2.9 |
| Triplex | Outright | |
| Institutional Uses | | |
| Ambulance Station | Conditional | |
| Child Day Care Facility | Conditional | |
| Church | Conditional | |
| Community Care Facility - Class A | Outright | 2.2.10 |
| Community Care Facility - Class B | Conditional | |
| Group Residence | Conditional | |
| Hospital | Conditional | |
| Public Authority Use, essential in these districts | Conditional | |
| School - Elementary or Secondary | Conditional | |

| Use | Approval | Use-Specific Regulations |
|--|-------------|-----------------------------|
| Social Service Centre | Conditional | |
| Office Uses | | |
| Health Care Office | Conditional | |
| Temporary Sales Office | Conditional | |
| Retail Uses | | |
| Farmers' Market | Conditional | 2.2.11 |
| Neighbourhood Grocery Store | Conditional | 2.2.1 |
| Public Bike Share | Conditional | |
| Retail Store | Conditional | 2.2.1 |
| Service Uses | | |
| Barber Shop or Beauty Salon | Conditional | |
| Beauty and Wellness Centre | Conditional | |
| Short Term Rental Accommodation | Conditional | |
| Utility and Communication Uses | | |
| Public Utility | Conditional | |
| uncategorized | | |
| Accessory Buildings, customarily ancillary to any use listed in this section 2.1 | Outright | 2.2.12 |
| Accessory Buildings, customarily ancillary to any use listed in this section 2.1 and not permitted as an outright approval use | Conditional | |
| Accessory Uses, customarily ancillary to any outright approval use listed in this section 2.1 | Outright | 2.2.13 |
| Accessory Uses, customarily ancillary to any conditional approval use listed in this section 2.1 | Conditional | |
| Live-Work Use | Conditional | 2.2.1 |
| Deposition or extraction of material, which alters the configuration of the land | Conditional | |

2.2 Use-Specific Regulations

- 2.2.1 The following uses may be permitted only in a mixed-use residential building:
 - (a) artist studio class A;
 - (b) live-work use;
 - (c) neighbourhood grocery store; and

- (d) retail store.
- 2.2.2 In an apartment, townhouse or mixed-use residential building:
 - (a) a minimum of 25% of the total dwelling units must be 2-bedroom units;
 - (b) a minimum of 10% of the total dwelling units must be 3-bedroom units;
 - (c) a minimum of 50% of the 2- and 3-bedroom units must be within the first 3 floors of the building;
 - (d) private open space must be directly accessible from the unit; and
 - (e) a common outdoor area must be provided in an appropriate location so that it could be developed as a children's play area,

except that the Director of Planning may vary the distribution and location of units, provided that no less than 35% of the total dwelling units are 2- or 3-bedroom units, and the Director of Planning considers the intent of this schedule and all applicable Council policies and guidelines.

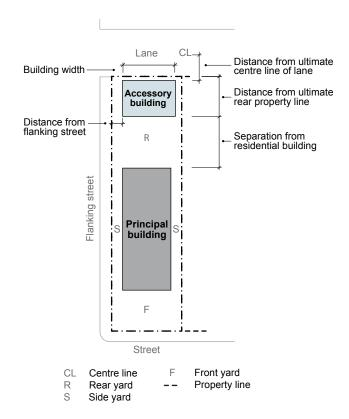
- 2.2.3 Principal dwelling unit with lock-off unit may be permitted only in a multiple dwelling or mixed-use residential building and there may be no more than 1 lock-off unit for every 3 principal dwelling units, except that the Director of Planning may permit a higher ratio after considering the intent of this schedule and all applicable Council policies and guidelines.
- 2.2.4 On sites with a depth of 39.6 m or more, apartment in combination with townhouse or mixed-use residential building in combination with townhouse may be permitted if the townhouse is located at the rear of the site and if the Director of Planning considers the intent of this schedule and all applicable Council policies and guidelines.
- 2.2.5 Duplex lawfully existing as of January 31, 2018 must comply with the RT-5 and RT-5N Districts Schedule.
- 2.2.6 The only non-dwelling uses permitted in a mixed-use residential building are:
 - (a) artist studio class A;
 - (b) live-work use;
 - (c) neighbourhood grocery store; and
 - (d) retail store.
- 2.2.7 Multiple conversion dwelling containing 2 dwelling units is permitted as an outright approval use if:
 - (a) there are no additions to the building;
 - (b) no housekeeping or sleeping units are created;
 - (c) the development complies with sections 3.5.2.5, 3.5.2.6 and 4.3 of this schedule; and

- (d) no development permit is issued until the requisite permits required by other by-laws that relate to design, construction and safety of buildings are issuable.
- 2.2.8 Multiple conversion dwelling that is not permitted as an outright approval use, resulting from the conversion of a building existing as of January 31, 2018, may be permitted as a conditional approval use if:
 - the Director of Planning considers the quality and liveability of the resulting units, the suitability of the building for conversion in terms of age and size, and the impact of the conversion on adjacent properties; and
 - (b) no housekeeping or sleeping units are created.
- 2.2.9 Single detached house or single detached house with secondary suite, lawfully existing as of January 31, 2018, must comply with the R1-1 District Schedule.
- 2.2.10 Community care facility class A is subject to the regulations, variations and relaxations that apply to single detached house.
- 2.2.11 Farmers' market may be permitted if the Director of Planning considers the appropriateness of the use with respect to compatibility with nearby sites, regarding parking, traffic, noise, hours of operation, size of facility and pedestrian amenity.
- 2.2.12 Accessory buildings customarily ancillary to any of the uses listed in section 2.1 of this schedule are permitted as an outright approval use if:
 - (a) no accessory building exceeds 3.7 m in height, measured to:
 - (i) the highest point of a flat roof,
 - (ii) the deck line of a mansard roof, or
 - (iii) the mean height between the eaves and the ridge of a gable, hip or gambrel roof,

provided that no portion of an accessory building exceeds 4.6 m in building height;

- (b) all accessory buildings are located:
 - (i) within 7.9 m of the ultimate rear property line, and

Diagram: Building placement for accessory buildings



- (ii) at least 3.6 m from the ultimate centre line of any rear or flanking lane, and
- (iii) at least 1.5 m from a flanking street;
- (c) the total floor area of all accessory buildings, measured to the extreme outer limits of the building, does not exceed 48 m²;
- (d) the combined building width for all accessory buildings does not exceed 80% of the width of the site at the rear property line;
- (e) the separation from any residential dwelling is at least 3.7 m; and
- (f) roof decks and decks are not located on an accessory building.
- 2.2.13 Accessory parking spaces must comply with the provisions of section 2.2.12(b) above.

3 DENSITY, FORM AND PLACEMENT REGULATIONS

This section contains density, form and placement regulations organized by use.

3.1 Apartment and Mixed-Use Residential Building

Apartment and mixed-use residential building are subject to the following regulations.

3.1.1 Density and Floor Area

- 3.1.1.1 The maximum floor space ratio is 0.90, except that the Director of Planning may increase:
 - (a) the permitted floor space ratio to a maximum of:
 - (i) 2.40 on sites with a minimum frontage of 30.0 m and a minimum site area of 855 m², or
 - (ii) 2.60 on sites with a minimum frontage of 40.0 m and a minimum site area of 1,115 m²,

where 100% of the residential floor area is either developed as secured market rental housing, or as social housing, if the Director of Planning considers the intent of this schedule, all applicable Council policies and guidelines, and the submission of any advisory group, property owner or tenant;

- (b) the permitted floor area by 1 m² per amenity share or per affordable housing share provided to the City at no cost to the City, to a maximum floor space ratio of:
 - (i) 2.40 on sites with a minimum frontage of 30.0 m, and a minimum site area of 855 m², or
 - (ii) 2.60 on sites with a minimum frontage of 40.0 m, and a minimum site area of 1,115 m²,

if the Director of Planning considers the intent of this schedule, all applicable Council policies and guidelines, and the submission of any advisory group, property owner or tenant;

- (c) the permitted floor space ratio to a maximum of 2.00 on sites with a frontage greater than 15.0 m and less than 30.0 m and a minimum site area of 557 m², where the Director of Planning considers the development site to consist of locked in lots and 100% of the residential floor area is either developed as secured market rental housing, or as social housing, if the Director of Planning considers the intent of this schedule, all applicable Council policies and guidelines, and the submission of any advisory group, property owner or tenant; and
- (d) the permitted floor area by 1 m² per amenity share or per affordable housing share provided to the City at no cost to the City to a maximum floor space ratio of 2.00 on sites with a frontage greater than 15.0 m and less than 30.0 m and a minimum site area of 557 m², where the Director of Planning considers the development site to consist of locked in lots, if the Director of Planning considers the intent of this schedule, all applicable Council policies and guidelines, and the submission of any advisory group, property owner or tenant.
- 3.1.1.2 Despite sections 3.1.1.1(b) and 3.1.1.1(d) above, the maximum floor space ratio achievable as the result of the provision of amenity shares or affordable housing shares must otherwise comply in all respects with this schedule and this by-law.

3.1.2 Building Form and Placement

| | Regulations | RM-10 and RM-10N |
|----------|---|-------------------------------|
| 3.1.2.1 | Minimum site area | 855 m² |
| 3.1.2.2 | Minimum site frontage | 30.0 m |
| 3.1.2.3 | Maximum site frontage | 50.0 m |
| 3.1.2.4 | Maximum building height | 20.0 m |
| 3.1.2.5 | Minimum front yard depth | 3.7 m |
| 3.1.2.6 | Minimum side yard width | 3.0 m |
| 3.1.2.7 | Minimum rear yard depth where the site depth: | |
| | (a) does not exceed 36.2 m | 3.7 m |
| | (b) exceeds 36.2 m | 6.1 m |
| 3.1.2.8 | Minimum rear setback for sites with a depth that does not exceed 36.2 m | 6.1 m above the fourth storey |
| 3.1.2.9 | Maximum site coverage for all buildings | 50% of the site area |
| 3.1.2.10 | Maximum area of impermeable materials | 75% of the site area |
| 3.1.2.11 | Maximum building depth | 21.3 m |

Side Yard and Side Setback

- 3.1.2.12 Despite the minimum side yard width in section 3.1.2.6 above, if the side of the site adjoins the side yard of a site located in an R1 or RT district, without intervention of a lane, a setback of 10.7 m is also required for portions of a building at or above the fourth storey.
- 3.1.2.13 The Director of Planning may decrease the minimum side yard width and minimum side setback for those sites regulated by section 3.1.2.12 above if the Director of Planning considers the intent of this schedule and all applicable Council policies and guidelines.

Diagram: Apartment and mixed-use residential building

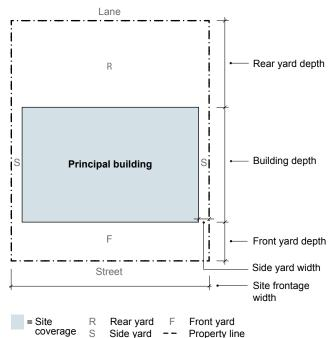


3.1.2.14 The Director of Planning may decrease the minimum side yard width to a minimum of 2.1 m for 50% of the building depth for those sites not regulated by section 3.1.2.12 above if the Director of Planning considers the intent of this schedule and all applicable Council policies and guidelines.

Rear Yard and Rear Setback

- 3.1.2.15 Despite the minimum rear yard depth in section 3.1.2.7 above and minimum rear setback in 3.1.2.8 above, if the rear of the site adjoins the side yard of a site located in an R1 or RT district, without intervention of a lane:
 - (a) the minimum rear yard depth is 3.0 m for portions of a building below the fourth storey; and
 - (b) the minimum rear setback is 10.7 m for portions of a building at or above the fourth storey,

Diagram: Building placement for apartment and mixed-use residential building



except that the Director of Planning may decrease the minimum rear yard or rear setback in this section **3.1.2.15** if the Director of Planning considers the intent of this schedule and all applicable Council policies and guidelines.

3.1.2.16 The Director of Planning may decrease the minimum rear yard to a minimum of 1.8 m for those sites not regulated by section 3.1.2.15 above, if the Director of Planning considers the intent of this schedule and all applicable Council policies and guidelines.

Discretion to Vary Other Regulations

- 3.1.2.17 If the Director of Planning first considers the intent of this schedule and all applicable Council policies and guidelines, the Director of Planning may vary:
 - (a) the maximum site frontage;
 - (b) the maximum building height to a height not exceeding 21.3 m;
 - (c) the minimum front yard depth;
 - (d) the maximum site coverage;
 - (e) the maximum area of impermeable materials; and
 - (f) the maximum building depth.

3.2 Apartment or Mixed-Use Residential Building in Combination with Townhouse

Apartment or mixed-use residential building in combination with townhouse are subject to the following regulations.

3.2.1 Density and Floor Area

- 3.2.1.1 The maximum floor space ratio is 0.9, except that the Director of Planning may increase:
 - (a) the permitted floor space ratio to a maximum of:
 - (i) 2.40 on sites with a minimum frontage of 30.0 m and a minimum site area of 855 m², or
 - (ii) 2.60 on sites with a minimum frontage of 40.0 m and a minimum site area of 1115 m²,
 - where 100% of the residential floor area is either developed as secured market rental housing, or as social housing, if the Director of Planning considers the intent of this schedule, all applicable Council policies and guidelines, and the submission of any advisory group, property owner or tenant;
 - (b) the permitted floor area by 1 m² per amenity share or per affordable housing share provided to the City at no cost to the City to a maximum floor space ratio of:
 - (i) 2.40 on sites with a minimum frontage of 30.0 m, and a minimum site area of 855 m²; or
 - (ii) 2.60 on sites with a minimum frontage of 40.0 m, and a minimum site area of 1115 m²,
 - if the Director of Planning considers the intent of this schedule, all applicable Council policies and guidelines, and the submission of any advisory group, property owner or tenant;
 - (c) the permitted floor space ratio to a maximum of 2.00 on sites with a frontage greater than 15.0 m and less than 30.0 m and a minimum site area of 557 m², where the Director of Planning considers the development site to consist of locked in lots and 100% of the residential floor area is either developed as secured market rental housing, or as social housing, if the Director of Planning considers the intent of this schedule, all applicable Council policies and guidelines, and the submission of any advisory group, property owner or tenant; and
 - (d) the permitted floor area by 1 m² per amenity share or per affordable housing share provided to the City at no cost to the City to a maximum floor space ratio of 2.00 on sites with a frontage greater than 15.0 m and less than 30.0 m and a minimum site area of 557 m², where the Director of Planning considers the development site to consist of locked in lots, if the Director of Planning considers the intent of this schedule, all applicable Council policies and guidelines, and the submission of any advisory group, property owner or tenant.
- 3.2.1.2 Despite sections 3.2.1.1(b) and 3.2.1.1(d) above, the maximum floor space ratio achievable as the result of the provision of amenity shares or affordable housing shares must otherwise comply in all respects with this schedule and this by-law.

3.2.2 Building Form and Placement

| | Regulations | RM-10 and RM-10N |
|----------|--|----------------------|
| 3.2.2.1 | Minimum site area | 855 m² |
| 3.2.2.2 | Minimum site depth | 39.6 m |
| 3.2.2.3 | Minimum site frontage | 30.0 m |
| 3.2.2.4 | Maximum site frontage | 50.0 m |
| 3.2.2.5 | Maximum building height for: | |
| | (a) apartment or mixed-use residential building | 20.0 m |
| | (b) rear townhouse building | 10.7 m |
| 3.2.2.6 | Minimum front yard depth | 3.7 m |
| 3.2.2.7 | Minimum side yard width | 3.0 m |
| 3.2.2.8 | Minimum rear yard depth | 1.8 m |
| 3.2.2.9 | Maximum site coverage for all buildings | 50% of the site area |
| 3.2.2.10 | Maximum area of impermeable materials | 75% of the site area |
| 3.2.2.11 | Minimum separation between a building located on a site frontage and a rear building | 7.3 m |

Side Yard and Side Setback

- 3.2.2.12 Despite the minimum side yard width in section 3.2.2.7 above, if the side of the site adjoins the side yard of a site located in an R1 or RT district, without intervention of a lane, a setback of 10.7 m is also required for portions of a building at or above the fourth storey.
- 3.2.2.13 The Director of Planning may decrease the minimum side yard width and minimum side setback for those sites regulated by section 3.2.2.12 above if the Director of Planning considers the intent of this schedule and all applicable Council policies and guidelines.
- 3.2.2.14 The Director of Planning may decrease the minimum side yard width to a minimum of
 2.1 m for 50% of the building depth for those sites not regulated by section 3.2.2.12 above if the Director of Planning considers the intent

of this schedule and all applicable Council policies and guidelines.

Building Separation

3.2.2.15 Despite the minimum building separation in section 3.2.2.11 above, where an entrance located at or above 1.5 m of grade, or more than 0.6 m below grade, is connected to grade by stairs that project into a courtyard, the separation between buildings must be at least 9.1 m.

Discretion to Vary Other Regulations

- 3.2.2.16 If the Director of Planning first considers the intent of this schedule and all applicable Council policies and guidelines, the Director of Planning may vary:
 - (a) the maximum building height for an apartment or mixed-use residential building to a height not exceeding 21.3 m;
 - (b) the maximum building height for a townhouse at the rear of the site to a height not exceeding 12.2 m;
 - (c) the maximum site frontage;
 - (d) the minimum front yard;
 - (e) the maximum site coverage;
 - (f) the maximum area of impermeable materials; and
 - (g) the minimum separation between a building located on a site frontage and a rear building.

Diagram: Building separation for apartment or mixed-use residential building in combination with townhouse

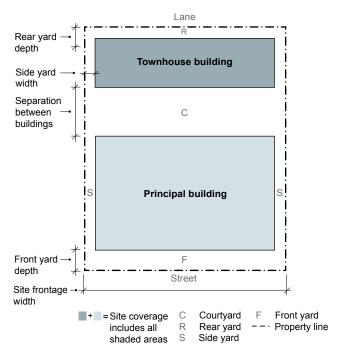
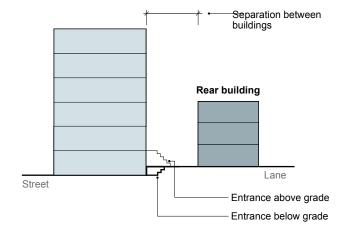


Diagram: Apartment or mixed-use residential building in combination with townhouse



3.3 Triplex

Triplex is subject to the following regulations.

3.3.1 Density and Floor Area

3.3.1.1 The maximum floor space ratio is 0.90.

3.3.2 Building Form and Placement

| | Regulations | RM-10 and RM-10N |
|----------|--|----------------------|
| 3.3.2.1 | Minimum site area | 285 m² |
| 3.3.2.2 | Minimum site frontage | 10.0 m |
| 3.3.2.3 | Maximum site frontage | 15.0 m |
| 3.3.2.4 | Maximum building height | 12.2 m |
| 3.3.2.5 | Minimum front yard depth | 3.7 m |
| 3.3.2.6 | Minimum side yard width | 3.0 m |
| 3.3.2.7 | Minimum rear yard depth for sites with a depth that does not exceed 36.2 m | 3.7 m |
| 3.3.2.8 | Minimum rear yard depth for sites with a depth that exceeds 36.2 m | 6.1 m |
| 3.3.2.9 | Maximum site coverage for all buildings | 50% of the site area |
| 3.3.2.10 | Maximum area of impermeable materials | 75% of the site area |

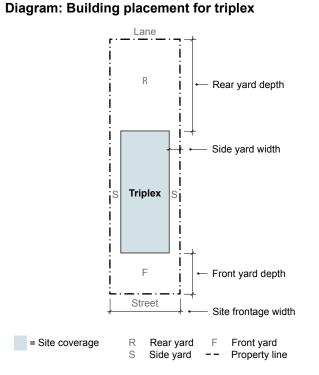
Side Yard and Side Setback

- 3.3.2.11 Despite the minimum side yard width in section **3.3.2.6** above, if the side of the site adjoins the side yard of a site located in an R1 or RT district, without intervention of a lane, a setback of 10.7 m is also required for portions of a building at or above the fourth storey.
- 3.3.2.12 The Director of Planning may decrease the minimum side yard width and minimum side setback for those sites regulated by section 3.3.2.11 above if the Director of Planning considers the intent of this schedule and all applicable Council policies and guidelines.
- 3.3.2.13 The Director of Planning may decrease the minimum side yard width to a minimum of 2.1 m for 50% of the building depth for those sites not regulated by section 3.3.2.11 above if the Director of Planning considers the intent of this schedule and all applicable Council policies and guidelines.

Rear Yard and Rear Setback

- 3.3.2.14 Despite the minimum rear yard depth in sections 3.3.2.7 and 3.3.2.8 above if the rear of the site adjoins the side yard of a site located in an R1 or RT district, without intervention of a lane:
 - (a) the minimum rear yard depth is 3.0 m for portions of a building below the fourth storey; and
 - (b) the minimum rear setback is 10.7 m for portions of a building at or above the fourth storey,

except that the Director of Planning may decrease the minimum rear yard or rear setback under this section if the Director of Planning first considers the intent of this schedule and all applicable Council policies and guidelines.



3.3.2.15 The Director of Planning may decrease the minimum rear yard depth to a minimum of 1.8 m for those sites not regulated by section 3.3.2.14 above if the Director of Planning considers the intent of this schedule and all applicable Council policies and guidelines.

Discretion to Vary Other Regulations

- 3.3.2.16 If the Director of Planning considers the intent of this schedule and all applicable Council policies and guidelines, the Director of Planning may vary:
 - (a) the minimum front yard depth;
 - (b) the maximum site coverage; and
 - (c) the maximum area of impermeable materials.

3.4 Seniors Supportive or Assisted Housing

Seniors supportive or assisted housing is subject to the following regulations.

3.4.1 Density and Floor Area

- 3.4.1.1 The maximum floor space ratio is 0.90, except the Director of Planning may increase:
 - (a) the floor space ratio to a maximum of:
 - (i) 2.40 on sites with a minimum frontage of 30.0 m and a minimum site area of 855 m², or
 - (ii) 2.60 on sites with a minimum frontage of 40.0 m and a minimum site area of 1,115 m²,

where 100% of the residential floor area is developed as secured market rental housing subject to an agreed upon rental increase limit, if the Director of Planning considers the intent of this schedule, all applicable Council policies and guidelines, and the submission of any advisory group, property owner or tenant;

- (b) the permitted floor area by 1 m² per amenity share or per affordable housing share provided to the City at no cost to the City to a maximum floor space ratio of:
 - (i) 2.40 on sites with a minimum frontage of 30.0 m and a minimum site area of 855 m², or
 - (ii) 2.60 on sites with a minimum frontage of 40.0 m and a minimum site area of 1,115 m²,

if the Director of Planning considers the intent of this schedule, all applicable Council policies and guidelines, and the submission of any advisory group, property owner or tenant;

- (c) the permitted floor space ratio to a maximum of 2.00 on sites with a frontage greater than 15.0 m and less than 30.0 m and a minimum site area of 557 m², where the Director of Planning considers the development site to consist of locked in lots and 100% of the residential floor area is developed as secured market rental housing subject to an agreed upon rental increase limit, if the Director of Planning considers the intent of this schedule, all applicable Council policies and guidelines, and the submission of any advisory group, property owner or tenant; and
- (d) the permitted floor area by 1 m² per amenity share or per affordable housing share provided to the City at no cost to the City to a maximum floor space ratio of 2.00 on sites with a frontage greater than 15.0 m and less than 30.0 m and a minimum site area of 557 m², where the Director of Planning considers the development site to consist of locked in lots, if the Director of Planning considers the intent of this schedule, all applicable Council policies and guidelines, and the submission of any advisory group, property owner or tenant.
- 3.4.1.2 Despite sections 3.4.1.1(b) and 3.4.1.1(d) above, the maximum floor space ratio achievable as the result of the provision of amenity shares or affordable housing shares must otherwise comply in all respects with this schedule and this by-law.

3.4.2 Building Form and Placement

| | Regulations | RM-10 and RM-10N |
|---------|---|-------------------------------|
| 3.4.2.1 | Minimum site area | 855 m² |
| 3.4.2.2 | Minimum front yard depth | 3.7 m |
| 3.4.2.3 | Minimum side yard width | 3.0 m |
| 3.4.2.4 | Minimum rear yard depth where the site depth: | |
| | (a) does not exceed 36.2 m | 3.7 m |
| | (b) exceeds 36.2 m | 6.1 m |
| 3.4.2.5 | Minimum rear setback for sites with a depth that does not exceed 36.2 m | 6.1 m above the fourth storey |
| 3.4.2.6 | Maximum site coverage for all buildings | 50% of the site area |
| 3.4.2.7 | Maximum area of impermeable materials | 75% of the site area |

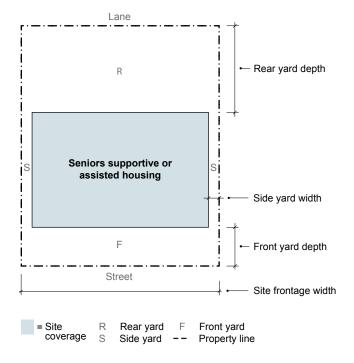
Side Yard and Side Setback

3.4.2.8 Despite the minimum side yard width in section 3.4.2.3 above, if the side of the site adjoins the side yard of a site located in an R1 or RT district, without intervention of a lane, a setback of 10.7 m is also required for portions of a building at or above the fourth storey.

Rear Yard and Rear Setback

- 3.4.2.9 Despite the minimum rear yard depth in section 3.4.2.4 above and the minimum rear setback in section 3.4.2.5 above, if the rear of the site adjoins the side yard of a site located in an R1 or RT district, without intervention of a lane:
 - (a) the minimum rear yard depth is 3.0 m for portions of a building below the fourth storey; and

Diagram: Building placement for seniors supportive or assisted housing



(b) the minimum rear setback is 10.7 m for portions of a building at or above the fourth storey.

3.5 Other Uses

Uses not regulated by sections 3.1 to 3.4 of this schedule are subject to the following regulations, except:

- (a) single detached dwelling and single detached dwelling with a secondary suite, which are regulated by the R1-1 District Schedule;
- (b) duplex, which is regulated by the RT-5 and RT-5N Districts Schedule; and
- (c) laneway house.

3.5.1 Density and Floor Area

3.5.1.1 The maximum floor space ratio is 0.90.

3.5.2 Building Form and Placement

| | Regulations | RM-10 and RM-10N |
|---------|---|-------------------------------|
| 3.5.2.1 | Minimum front yard depth | 3.7 m |
| 3.5.2.2 | Minimum side yard width | 3.0 m |
| 3.5.2.3 | Minimum rear yard depth where the site depth: | |
| | (a) does not exceed 36.2 m | 3.7 m |
| | (b) exceeds 36.2 m | 6.1 m |
| 3.5.2.4 | Minimum rear setback for sites with a depth that does not exceed 36.2 m | 6.1 m above the fourth storey |
| 3.5.2.5 | Maximum site coverage for all buildings | 50% of the site area |
| 3.5.2.6 | Maximum area of impermeable materials | 75% of the site area |

Side Yard and Side Setback

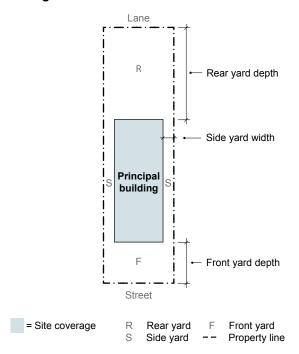
- 3.5.2.7 Despite the minimum side yard width in section **3.5.2.2** above, if the side of the site adjoins the side yard of a site located in an R1 or RT district, without intervention of a lane a setback of 10.7 m is also required for portions of a building at or above the fourth storey.
- 3.5.2.8 The Director of Planning may decrease the minimum side yard width and minimum side setback for those sites regulated by section 3.5.2.7 above if the Director of Planning considers the intent of this schedule and all applicable Council policies and guidelines.

Rear Yard and Rear Setback

- 3.5.2.9 Despite the minimum rear yard depth in section 3.5.2.3 above and the minimum rear setback in section 3.5.2.4 above, if the rear of the site adjoins the side yard of a site located in an R1 or RT district, without intervention of a lane, the minimum:
 - (a) rear yard depth is 3.0 m for portions of a building below the fourth storey; and
 - (b) rear setback is 10.7 m for portions of a building at or above the fourth storey.

except that the Director of Planning may decrease the minimum rear yard or rear setback in this section **3.5.2.9** if the Director of Planning considers the intent of this schedule and all applicable Council policies and guidelines.

Diagram: Building placement for principal building



3.5.2.10 The Director of Planning may decrease the minimum rear yard depth to a minimum of 1.8 m for those sites not regulated by section 3.5.2.9 above if the Director of Planning considers the intent of this schedule and all applicable Council policies and guidelines.

Building Separation

- 3.5.2.11 The minimum distance between an infill and any other dwelling use on the site, measured across the width of the site, is 4.9 m.
- 3.5.2.12 The Director of Planning may decrease the minimum distance between infill single detached house and any other dwelling use on the site if the Director of Planning considers the intent of this schedule and all applicable Council policies and guidelines.

4 GENERAL REGULATIONS

All uses in these districts, except for single detached house, single detached house with secondary suite, duplex, and laneway house are subject to the following regulations.

4.1 Amenity Shares and Affordable Housing Shares

- 4.1.1 For the purposes of this schedule, amenity has the meaning set out in **Schedule F: Affordable Housing Share and Amenity Share Cost Schedule** of this by-law.
- 4.1.2 For the purposes of this schedule, the cost of an amenity share or affordable housing share is the amount specified per m² in **Schedule F: Affordable Housing Share and Amenity Share Cost Schedule** of this by-law for the RM-10 and RM-10N zoning districts.

4.2 Computation of Floor Area

- 4.2.1 Computation of floor area must include:
 - (a) all floors, including earthen floor, to be measured to the extreme outer limits of the building, including accessory buildings; and
 - (b) stairways, fire escapes, elevator shafts and other features that the Director of Planning considers similar to the foregoing, measured by their gross cross-sectional areas and included in the measurements for each floor at which they are located.
- 4.2.2 Computation of floor area must exclude:
 - (a) balconies and decks and any other appurtenances that the Director of Planning considers similar to the foregoing, provided that the total area of these exclusions does not exceed 12% of the permitted floor area for apartments, townhouses and mixed-use residential building and 8% of the permitted floor area for all other uses;
 - (b) patios and roof decks, if the Director of Planning considers the impact on privacy and overlook;
 - (c) for any multiple dwelling or mixed-use residential building, where floors are used for:
 - off-street parking and loading, those floors or portions thereof that are located at or below base surface, provided that the maximum exclusion for a parking space does not exceed 7.3 m in length,
 - (ii) bicycle storage located below base surface, or, if located at or above base surface are contained in an accessory building that complies with section 2.2.12 of this schedule, and
 - (iii) heating and mechanical equipment, or uses that the Director of Planning considers similar to the foregoing, which are located below base surface;
 - (d) for triplex and for dwelling uses other than apartment, townhouse or mixed-use residential building, where floors are used for off-street parking and loading, or bicycle storage in multiple conversion

dwellings containing 3 or more dwelling units, or uses that the Director of Planning considers similar to the foregoing:

- (i) those floors or portions thereof not exceeding 7.3 m in length, which are located in an accessory building that complies with section 2.2.12 of this schedule, or in an infill single detached house or principal building located within 7.9 m of the ultimate rear property line, up to a maximum of 48 m², and
- (ii) on sites with no developed secondary access, those floors or portions thereof not exceeding 7.3 m in length and minimum required manoeuvring aisle, which are located either in a principal building, an accessory building, or an infill building up to a maximum area that the Director of Planning may determine, if the Director of Planning considers all applicable Council policies and guidelines;
- (e) for non-dwelling uses, where floors are used for off-street parking and loading, heating and mechanical equipment, or uses that the Director of Planning considers similar to the foregoing, those floors or portions thereof not exceeding 7.3 m in length, which are located in an accessory building located within 7.9 m of the ultimate rear property line, or below base surface;
- (f) amenity areas, including child day care facilities, recreation facilities, and meeting rooms, to a maximum of 10% of the total permitted floor area;
- (g) areas of undeveloped floors that are located:
 - (i) above the highest storey or partial storey, and to which there is no permanent means of access other than a hatch, or
 - (ii) adjacent to a storey or partial storey with a ceiling height of less than 1.2 m;
- (h) floors located at or below finished grade with a ceiling height of less than 1.2 m;
- (i) for any multiple dwelling or mixed-use residential building, all residential storage area above or below base surface, except that if the residential storage area above base surface exceeds 3.7 m² per dwelling unit, there will be no exclusion for any of the residential storage area above base surface for that unit;
- (j) entries, porches and verandahs, and covered porches above the first storey if:
 - (i) the side facing the street, side property line or rear property line is open or protected by guards that do not exceed the required minimum height.
 - (ii) the total area of these exclusions, when combined with the balcony and deck exclusions under section **4.2.2(a)** above, does not exceed 16% of the permitted floor area for multiple dwellings and mixed-use residential building and 13% of the permitted floor area for all other uses, and
 - (iii) the ceiling height, excluding roof structures, of the total area being excluded does not exceed 3.1 m measured from the entry, porch or verandah floor;
- (k) above grade floor area built as open to below, designed in combination with venting skylights, opening clerestory windows or other similar features that, in the opinion of the Director of Planning,

- reduce energy consumption or improve natural light and ventilation, to a maximum exclusion of 1% of permitted floor area; and
- (I) unconditioned floor areas with a ceiling height or height to the underside of joists of less than 2.0 m, located below the floors of entries, porches and verandahs complying with section 4.2.2(j) above, to which there is no access from the interior of the building.

4.3 Site Coverage and Impermeability: Measurement

4.3.1 The maximum area of impermeable materials includes site coverage for all buildings.

4.4 Building Depth: Measurement

4.4.1 Maximum building depth means the maximum distance between the required minimum front yard and the rear of a building.

4.5 Horizontal Angle of Daylight

- 4.5.1 Each habitable room must have at least 1 window on an exterior wall of a building.
- 4.5.2 For the purposes of section **4.5.1** above, habitable room means any room except a bathroom or kitchen.
- 4.5.3 Each exterior window must be located so that a plane or planes extending from the window and formed by an angle of 50 degrees, or 2 angles with a sum of 70 degrees, will encounter no obstruction over a distance of 24.0 m.
- 4.5.4 The plane or planes referred to in section **4.5.3** above must be measured horizontally from the centre of the bottom of each window.
- 4.5.5 An obstruction referred to in section **4.5.3** above means:
 - (a) any part of the same building excluding permitted projections; or
 - (b) the largest building permitted on any adjoining site.
- 4.5.6 The Director of Planning may vary the horizontal angle of daylight requirement if:
 - (a) the Director of Planning considers all applicable Council policies and guidelines; and
 - (b) the minimum distance of unobstructed view is at least:
 - (i) 3.7 m in a triplex, or
 - (ii) 6.1 m in a townhouse, apartment or mixed-use residential building.

4.6 Dedication of Land

4.6.1 Dedication for Lane Purposes

- 4.6.1.1 Where a site does not abut a lane, or abuts a lane that is less than 6.1 m in width, a portion of the site, as determined by the City Engineer, to a maximum of 3.1 m, must be dedicated for lane purposes.
- 4.6.1.2 Where dedication is made, it will be deemed not to reduce the site area for the purpose of calculating floor space ratio.

4.6.2 Dedication for Sidewalk and Boulevard Purposes

- 4.6.2.1 For development sites that adjoin streets set forth below, a portion of the site must be dedicated to the City for sidewalk and boulevard improvements to achieve the following distance from the centre line of the street to the property line of the development site, measured at right angles:
 - (a) Joyce Street, 12.1 m;
 - (b) Payne Street, 7.6 m; and
 - (c) Vanness Street, 7.6 m.
- 4.6.2.2 Where dedication is made, it will be deemed not to reduce the site area for the purpose of calculating floor space ratio.

5 RELAXATIONS

5.1 For triplex, if the existing lot was on record in the Land Title Office prior to January 31, 2018, the Director of Planning may reduce the minimum site area requirements in section 3.3.2.1 of this schedule or the site frontage requirements in section 3.3.2.2 of this schedule, in situations where meeting the exact provisions creates unnecessary hardship, if the Director of Planning considers the quality and liveability of the resulting units.

RM-11 and RM-11N

Districts Schedule

1 INTENT AND OVERVIEW

1.1 Intent

The intent of this schedule is to encourage the development of 4-storey "T"-shaped apartments with dwelling units that are varied in size, composition and tenure, including those suitable for families with children. Common and private outdoor spaces are required. Lower density residential development, in the form of townhouses and triplexes, is only permitted on locked in lots. In the RM-11N district, acoustic regulations in **Section 10** of this by-law apply to dwelling units close to arterial streets or a rapid transit guideway.

Without limitation, applicable Council policies and guidelines for consideration include the RM-11 and RM-11N Guidelines.

1.2 Overview

The table below provides an overview of the outright and conditional approval uses in the RM-11 and RM-11N districts, categorized by the minimum site area required, where applicable. Applicable density, form and placement regulations in section 3 of this schedule are cross-referenced in the third column.

| Minimum Site Area | Use | Density, Form and Placement Regulations |
|------------------------|--|---|
| 1000 m ² | Apartment | 3.1 |
| 1000 111- | Mixed-Use Residential Building | 3.1 |
| 566 m ² | Townhouse | 3.2 |
| 303 m ² | Triplex | 3.3 |
| | Seniors Supportive or Assisted Housing | 3.4 |
| | Other uses in section 2.1 of this schedule | 3.5 |
| Regulated by | Duplex, Duplex with Secondary Suite, Single Detached | Regulated by |
| the RT-5 and | House, Single Detached House with Secondary Suite, Infill | the RT-5 and |
| RT-5N Districts | in combination with retention of a character house, Multiple | RT-5N Districts |
| Schedule | Conversion Dwelling and Secondary Suite | Schedule |

2 USE REGULATIONS

2.1 Outright and Conditional Approval Uses

All outright and conditional approval uses are subject to all other provisions of this by-law, including **Section 2**, **Section 10** and **Section 11**, and compliance with the regulations of this schedule including section **2.2**.

The uses identified in the table below as outright approval uses are permitted in these districts and will be issued a permit.

- (a) the intent of this schedule and all applicable Council policies and guidelines; and
- (b) the submission of any advisory group, property owner or tenant.

Uses are listed under their general land use category. Applicable use-specific regulations in section 2.2 of this schedule are cross-referenced in the third column. Cross-references to applicable use-specific regulations are provided for information purposes only and do not form part of this by-law.

| Use | Approval | Use-Specific Regulations |
|--|-------------|--------------------------------|
| Agricultural Uses | | |
| Urban Farm - Class A | Conditional | |
| Cultural and Recreational Uses | | |
| Artist Studio - Class A | Conditional | 2.2.1 |
| Club | Conditional | |
| Community Centre or Neighbourhood House | Conditional | |
| Library, in combination with Community Centre | Conditional | |
| Park or Playground | Conditional | |
| Plaza | Conditional | |
| Dwelling Uses | | |
| Apartment | Conditional | 2.2.2, 2.2.3, 2.2.4 |
| Duplex | Conditional | 2.2.5, 2.2.6 |
| Duplex with Secondary Suite | Conditional | 2.2.5, 2.2.6 |
| Infill, in combination with retention of a character house existing as of September 18, 2018 | Conditional | 2.2.5, 2.2.6 |
| Laneway House, lawfully existing as of September 18, 2018 | Outright | 2.2.7 |
| Mixed-Use Residential Building | | 2.2.2, 2.2.3, 2.2.4, 2.2.10 |
| Multiple Conversion Dwelling, resulting from the conversion of a character house existing on the site as of September 18, 2018 | Conditional | 2.2.5, 2.2.6, 2.2.8 |
| Principal Dwelling Unit with Lock-Off Unit | Conditional | 2.2.9 |

| Use | Approval | Use-Specific |
|---|-------------|-------------------------------|
| | | Regulations |
| Residential Unit associated with and forming an integral part of an Artist Studio | Conditional | |
| Secondary Suite | Conditional | 2.2.6, 2.2.11 |
| Seniors Supportive or Assisted Housing | Conditional | |
| Single Detached House, lawfully existing as of September 18, 2018 | Outright | 2.2.6 |
| Single Detached House with Secondary Suite, lawfully existing as of September 18, 2018 | Outright | 2.2.6 |
| Townhouse | Conditional | 2.2.2, 2.2.3, 2.2.4, 2.2.5 |
| Triplex | Conditional | 2.2.5 |
| Institutional Uses | | |
| Ambulance Station | Conditional | |
| Child Day Care Facility | Conditional | |
| Church | Conditional | |
| Community Care Facility - Class A | Outright | 2.2.12 |
| Community Care Facility - Class B | Conditional | |
| Group Residence | Conditional | |
| Hospital | Conditional | |
| Public Authority Use, essential in these districts | Conditional | |
| School - Elementary or Secondary | Conditional | |
| Social Service Centre | Conditional | |
| Retail Uses | | |
| Farmers' Market | Conditional | 2.2.13 |
| Neighbourhood Grocery Store | Conditional | |
| Public Bike Share | Conditional | |
| Service Uses | | |
| Short Term Rental Accommodation | Conditional | |
| Utility and Communication Uses | | |
| Public Utility | Conditional | |
| uncategorized | | |
| Accessory Buildings, customarily ancillary to any use listed in this section 2.1, other than Multiple Dwelling or Mixed-Use Residential Building | Outright | 2.2.14 |
| Accessory Buildings, customarily ancillary to any use listed in this section 2.1, other than Multiple Dwelling or Mixed-Use Residential Building, and not permitted as an outright approval use | Conditional | |

| Use | Approval | Use-Specific Regulations |
|--|-------------|-----------------------------|
| Accessory Buildings, customarily ancillary to Multiple Dwelling or Mixed-Use Residential Building | Conditional | 2.2.15 |
| Accessory Uses, customarily ancillary to any outright approval use listed in this section 2.1 | Outright | 2.2.16 |
| Accessory Uses customarily ancillary to any conditional approval use listed in this section 2.1 | Conditional | |
| Deposition or extraction of material, which alters the configuration of the land | Conditional | |

2.2 Use-Specific Regulations

- 2.2.1 Artist studio class A may be permitted only:
 - (a) where there is a residential unit associated with and forming an integral part of that artist studio; or
 - (b) in a mixed-use residential building.
- 2.2.2 In an apartment, townhouse or mixed-use residential building with a floor space ratio less than or equal to 1.20, a minimum of 25% of the total dwelling units must be 3-bedroom units.
- 2.2.3 In an apartment, townhouse or mixed-used residential building with a floor space ratio greater than 1.20, a minimum of:
 - (a) 25% of the total dwelling units must be 2-bedroom units; and
 - (b) 10% of the total dwelling units must be 3-bedroom units,

except that the Director of Planning may vary the distribution of units if no less than 35% of the total dwelling units are 2- or 3-bedroom units, if the Director of Planning considers the intent of this schedule and all applicable Council policies and guidelines.

- 2.2.4 The Director of Planning may permit more than 1 apartment, townhouse or mixed-use residential building on a site if the Director of Planning considers the intent of this schedule and all applicable Council policies and guidelines.
- 2.2.5 The following uses may be permitted only if the Director of Planning considers the development site to consist of locked in lots:
 - (a) townhouse;
 - (b) triplex;
 - (c) duplex;
 - (d) duplex with secondary suite;

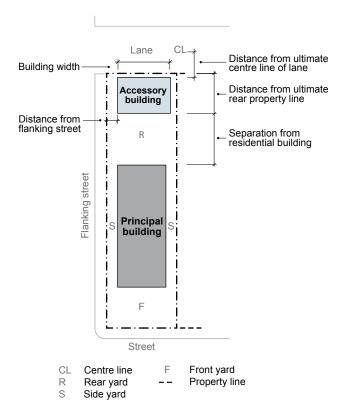
- (e) infill in combination with retention of a character house existing as of September 18, 2018; and
- (f) multiple conversion dwelling resulting from the conversion of a character house existing on the site as of September 18, 2018.
- 2.2.6 The following uses must comply with the RT-5 and RT-5N Districts Schedule:
 - (a) duplex;
 - (b) duplex with secondary suite;
 - (c) single detached house;
 - (d) single detached house with secondary suite;
 - (e) infill in combination with retention of a character house existing as of September 18, 2018;
 - (f) multiple conversion dwelling resulting from the conversion of a character house existing on the site as of September 18, 2018; and
 - (g) secondary suite.
- 2.2.7 Laneway house is regulated by **Section 11** of this by-law and section **3** and **4** of this schedule do not apply.
- 2.2.8 Multiple conversion dwelling that is not permitted as an outright approval use, resulting from the conversion of a character house existing as of September 18, 2018, may be permitted as a conditional approval use if it contains no housekeeping or sleeping units.
- 2.2.9 Principal dwelling unit with lock-off unit may be permitted only in a multiple dwelling or mixed-use residential building and there may be no more than 1 lock-off unit for every 3 principal dwelling units, except that the Director of Planning may permit a higher ratio, if the Director of Planning considers the intent of this schedule and all applicable Council policies and guidelines.
- 2.2.10 The only non-dwelling uses permitted in a mixed-use residential building are:
 - (a) artist studio class A; and
 - (b) neighbourhood grocery store.
- 2.2.11 Secondary suite may be permitted if it is in a single detached house or duplex lawfully existing as of September 18, 2018.
- 2.2.12 Community care facility class A is subject to the regulations, variations and relaxations that apply to a single detached house.
- 2.2.13 Farmers' market may be permitted if the Director of Planning considers the appropriateness of the use with respect to compatibility with nearby sites, parking, traffic, noise, hours of operation, size of facility and pedestrian amenity.

- 2.2.14 Accessory buildings customarily ancillary to any of the uses listed in section 2.1 of this schedule, other than those ancillary to multiple dwelling or mixed-use residential building, are permitted as an outright approval use if:
 - no accessory building exceeds 3.7 m in height, measured to:
 - the highest point of a flat roof,
 - the deck line of a mansard roof, or (ii)
 - (iii) the mean height between the eaves and the ridge of a gable, hip or gambrel roof,

provided that no portion of an accessory building exceeds 4.6 m in building height;

- (b) all accessory buildings are located:
 - within 7.9 m of the ultimate rear property line,
 - (ii) at least 3.6 m from the ultimate centre line of any rear or flanking lane; and
 - (iii) at least 1.5 m from a flanking street;
- (c) the total floor area of all accessory buildings, measured to the extreme outer limits of the building, does not exceed 48 m2;
- (d) the combined building width for all accessory buildings does not exceed 80% of the width of the site at the rear property line;
- (e) the separation from any residential building is at least 3.7 m; and
- roof decks and decks are not located on an accessory building.
- 2.2.15 Accessory buildings customarily ancillary to multiple dwelling or mixed-use residential building may be permitted as a conditional approval use if:
 - no accessory building exceeds 3.7 m in height, measured to:
 - the highest point of a flat roof, (i)
 - the deck line of a mansard roof, or

Diagram: Building placement for accessory **buildings**



- (iii) the mean height between the eaves and the ridge of a gable, hip or gambrel roof, provided that no portion of an accessory building exceeds 4.6 m in building height;
- (b) all accessory buildings are located:
 - (i) within 7.9 m of the ultimate rear property line,
 - (ii) at least 3.6 m from the ultimate centre line of any rear or flanking lane, and
 - (iii) at least 1.5 m from a flanking street;
- (c) the total floor area of all accessory buildings, measured to the extreme outer limits of the building, does not exceed 48 m², except that the Director of Planning may increase the total floor area of all accessory buildings to a maximum of 24 m² for each dwelling unit, not including lock-off units, if the Director of Planning considers the intent of this schedule and all applicable Council policies and guidelines;
- (d) the building width for all accessory buildings does not exceed 30% of the width of the site at the rear property line, except that the Director of Planning may increase the maximum building width up to 80% if the Director of Planning considers the intent of this schedule and all applicable Council policies and guidelines;
- (e) the separation from any residential building is at least 3.7 m; and
- (f) roof decks and decks are not located on an accessory building.
- 2.2.16 Accessory parking spaces customarily ancillary to any outright approval use listed in section **2.1** above must comply with the provisions of section **2.2.14(b)** above.

3 DENSITY, FORM AND PLACEMENT REGULATIONS

This section contains density, form and placement regulations organized by use.

3.1 Apartment and Mixed-Use Residential Building

Apartment and mixed-use residential building are subject to the following regulations.

3.1.1 Density and Floor Area

- 3.1.1.1 The maximum floor space ratio is 0.75, except that on sites with a minimum site frontage of 36.6 m the Director of Planning may increase:
 - (a) the permitted floor space ratio to a maximum of 1.70 where 100% of the residential floor area is either developed as social housing or secured market rental housing secured by a housing agreement that restricts the rates at which rents may be increased; or
 - (b) the permitted floor area by 1 m² per amenity share or per affordable housing share provided to the City at no cost to the City, to a maximum floor space ratio of 1.70,

if the Director of Planning considers the intent of this schedule, all applicable Council policies and guidelines, and the submission of any advisory group, property owner or tenant.

3.1.1.2 Despite section 3.1.1.1(b) above, the maximum floor space ratio achievable as a result of the provision of amenity shares or affordable housing shares must otherwise comply in all respects with this schedule and this by-law.

3.1.2 Building Form and Placement

| | Regulations | RM-11 and RM-11N | |
|---------|--|----------------------|--|
| 3.1.2.1 | Minimum site area | 1,000 m² | |
| 3.1.2.2 | Minimum site frontage for sites along East 1st Avenue, East 12th Avenue and Garden Drive | 36.6 m | |
| 3.1.2.3 | Maximum site frontage | 50 m | |
| 3.1.2.4 | Maximum building height | 13.7 m | |
| 3.1.2.5 | Minimum front yard depth | 3.7 m | |
| 3.1.2.6 | Minimum side yard width | 2.1 m | |
| 3.1.2.7 | Minimum rear yard depth | 6.1 m | |
| 3.1.2.8 | Maximum site coverage for all buildings | 55% of the site area | |

| | Regulations | RM-11 and RM-11N |
|---------|---------------------------------------|----------------------|
| 3.1.2.9 | Maximum area of impermeable materials | 75% of the site area |

Site Frontage

- 3.1.2.10 Despite the minimum site frontage in section
 3.1.2.2 above, for development sites that include a corner lot consolidation where the intervention of a lane prevents the achievement of a 36.6 m site frontage, the Director of Planning may permit a minimum site frontage of 36.6 m along either street frontage for sites along East 1st Avenue or East 12th Avenue, if the Director of Planning considers the intent of this schedule and all applicable Council policies and guidelines.
- 3.1.2.11 The Director of Planning may decrease the minimum site frontage if the Director of Planning considers the intent of this schedule and all applicable Council policies and guidelines.

Side Yard and Side Setback

- 3.1.2.12 Despite the minimum side yard width in section 3.1.2.6 above, if the side of the site adjoins the side yard of a site located in an R1 or RT district, without the intervention of a lane, a setback of 4.6 m is required for portions of a building at or above the fourth storey.
- 3.1.2.13 The Director of Planning may decrease the minimum side yard and minimum side setback for a site with a side that adjoins the side yard of a site located in an R1 or RT district, without the intervention of a lane, if the Director of Planning considers the intent of this schedule and all applicable Council policies and guidelines.

Diagram: Building placement for apartment and mixed-use residential building

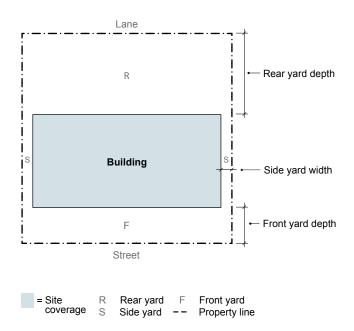
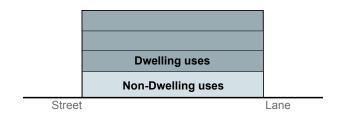


Diagram: Mixed-use residential building



Discretion to Vary Other Regulations

- 3.1.2.14 If the Director of Planning considers the intent of this schedule and all applicable Council policies and guidelines, the Director of Planning may vary:
 - (a) the maximum building height to a height not exceeding 14.7 m;
 - (b) the minimum front yard depth;
 - (c) the maximum site coverage; and
 - (d) the maximum area of impermeable materials.

3.2 Townhouse

Townhouse is subject to the following regulations.

3.2.1 Density and Floor Area

- 3.2.1.1 The maximum floor space ratio is 0.75, except that, where the Director of Planning considers the development site to consist of locked in lots, the Director of Planning may increase:
 - (a) the permitted floor space ratio to a maximum of 1.20 where 100% of the residential floor area is either developed as social housing or secured market rental housing secured by a housing agreement that restricts the rates at which rents may be increased; or
 - (b) the permitted floor area by 1 m² per amenity share or per affordable housing share provided to the City at no cost to the City, to a maximum floor space ratio of 1.20,

if the Director of Planning considers the intent of this schedule, all applicable Council policies and guidelines, and the submission of any advisory group, property owner or tenant.

3.2.1.2 Despite section **3.2.1.1(b)** above, the maximum floor space ratio achievable as a result of the provision of amenity shares or affordable housing shares must otherwise comply in all respects with this schedule and this by-law.

3.2.2 Building Form and Placement

| | Regulations | RM-11 and RM-11N |
|---------|---|----------------------|
| 3.2.2.1 | Minimum site area | 566 m² |
| 3.2.2.2 | Minimum site frontage | 12.8 m |
| 3.2.2.3 | Maximum site frontage | 36.6 m |
| 3.2.2.4 | Maximum building height for: | |
| | (a) a building other than a rear building | 11.5 m |
| | (b) a rear building | 10.1 m |
| 3.2.2.5 | Minimum front yard depth | 3.7 m |
| 3.2.2.6 | Minimum side yard width | 2.1 m |
| 3.2.2.7 | Minimum rear yard depth | 1.8 m |
| 3.2.2.8 | Maximum site coverage for all buildings | 55% of the site area |

| | Regulations | RM-11 and RM-11N |
|----------|---|----------------------|
| 3.2.2.9 | Maximum area of impermeable materials | 75% of the site area |
| 3.2.2.10 | Minimum separation between: | |
| | (a) buildings located on a site frontage | 3.1 m |
| | (b) rear buildings | 3.1 m |
| | (c) buildings located on a site frontage and rear buildings | 7.3 m |

Side Yard and Side Setback

- 3.2.2.11 Despite the minimum side yard width in section 3.2.2.6 above, if the side of the site adjoins the side yard of a site located in an R1 or RT district, without the intervention of a lane, a setback of 4.6 m is required for portions of a building at or above the fourth storey.
- 3.2.2.12 The Director of Planning may decrease the minimum side yard and minimum side setback for a site with a side that adjoins the side yard of a site located in an R1 or RT district, without the intervention of a lane, if the Director of Planning considers the intent of this schedule and all applicable Council policies and guidelines.

Building Separation

- 3.2.2.13 Minimum separation between townhouse buildings must be measured from the closest portion of the exterior side wall of any other townhouse building on the site.
- 3.2.2.14 Despite the minimum building separation in section 3.2.2.10(c) above, where an entrance located at or above 1.5 m of grade, or more than 0.6 m below grade, is connected to grade by stairs that project into a courtyard, the separation between buildings must be at least 9.1 m.

Diagram: Building placement for townhouse in a courtyard configuration

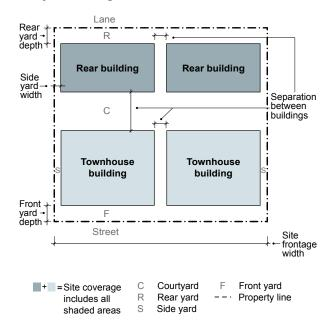
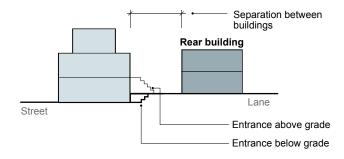


Diagram: Townhouse in a courtyard configuration

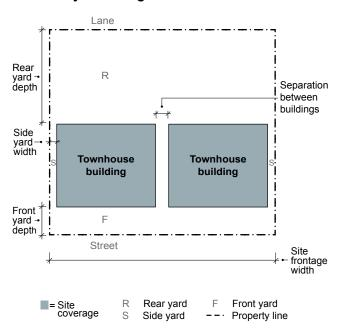


3.2.2.15 The Director of Planning may decrease the minimum building separation if the Director of Planning considers the intent of this schedule and all applicable Council policies and guidelines.

Discretion to Vary Other Regulations

- 3.2.2.16 If the Director of Planning considers the intent of this schedule and all applicable Council policies and guidelines, the Director of Planning may vary:
 - (a) the minimum front yard depth;
 - (b) the maximum site coverage; and
 - (c) the maximum area of impermeable materials.

Diagram: Building placement for townhouse in a non-courtyard configuration



3.3 Triplex

Triplex is subject to the following regulations.

3.3.1 Density and Floor Area

- 3.3.1.1 The maximum floor space ratio is 0.75, except that, where the Director of Planning considers the development site to consist of locked in lots, the Director of Planning may increase:
 - (a) the permitted floor space ratio to a maximum of 0.90 where 100% of the residential floor area is developed as secured market rental housing secured by a housing agreement that restricts the rates at which rents may be increased; or
 - (b) the permitted floor area by 1 m² per amenity share or per affordable housing share provided to the City at no cost to the City, to a maximum floor space ratio of 0.90,

if the Director of Planning considers the intent of this schedule, all applicable Council policies and guidelines, and the submission of any advisory group, property owner or tenant.

3.3.1.2 Despite section **3.3.1.1(b)** above, the maximum floor space ratio achievable as a result of the provision of amenity shares or affordable housing shares must otherwise comply in all respects with this schedule and this by-law.

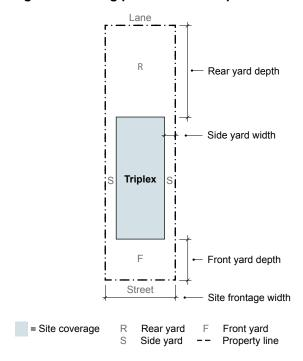
3.3.2 Building Form and Placement

| | Regulations | RM-11 and RM-11N |
|---------|---|----------------------|
| 3.3.2.1 | Minimum site area | 303 m² |
| 3.3.2.2 | Maximum site frontage | 12.8 m |
| 3.3.2.3 | Maximum building height | 10.7 m |
| 3.3.2.4 | Minimum front yard depth | 3.7 m |
| 3.3.2.5 | Minimum side yard width | 1.2 m |
| 3.3.2.6 | Minimum rear yard depth | 10.7 m |
| 3.3.2.7 | Maximum site coverage for all buildings | 55% of the site area |
| 3.3.2.8 | Maximum area of impermeable materials | 75% of the site area |

Discretion to Vary Other Regulations

- 3.3.2.9 If the Director of Planning considers the intent of this schedule and all applicable Council policies and guidelines, the Director of Planning may vary:
 - (a) the maximum site coverage; and
 - (b) the maximum area of impermeable materials.

Diagram: Building placement for triplex



3.4 Seniors Supportive or Assisted Housing

Seniors supportive or assisted housing is subject to the following regulations.

3.4.1 Density and Floor Area

- 3.4.1.1 The maximum floor space ratio is 0.75, except that:
 - (a) on sites with a minimum site area of 1,000 m² and a minimum site frontage of 36.6 m, the Director of Planning may increase:
 - (i) the permitted floor space ratio to a maximum of 1.70 where 100% of the residential floor area is developed as secured market rental housing subject to an agreed upon rental increase limit, or
 - (ii) the permitted floor area by 1 m² per amenity share or per affordable housing share provided to the City at no cost to the City, to a maximum floor space ratio of 1.70,

if the Director of Planning considers the intent of this schedule, all applicable Council policies and guidelines, and the submission of any advisory group, property owner or tenant;

- (b) where the Director of Planning considers the development site to consist of locked in lots, the Director of Planning may increase the permitted floor space ratio to a maximum of 1.20 where 100% of the floor area is developed as secured market rental housing subject to an agreed upon rental increase limit, if the proposed development:
 - (i) is on a site with a minimum site area of 566 m²,
 - (ii) is on a site with a frontage greater than 12.8 m and less than 36.6 m,
 - (iii) has a maximum building height of 11.5 m,
 - (iv) has a maximum building height of 10.1 m for rear buildings, and
 - (v) has a minimum rear yard depth of 1.8 m,

and if the Director of Planning considers the intent of this schedule, all applicable Council policies and guidelines, and the submission of any advisory group, property owner or tenant; or

- (c) where the Director of Planning considers the development site to consist of locked in lots, the Director of Planning may increase the permitted floor area by 1 m² per amenity share or per affordable housing share provided to the City at no cost to the City, to a maximum floor space ratio of 1.20, if the proposed development:
 - (i) is on a site with a minimum site area of 566 m².
 - (ii) is on a site with a frontage greater than 12.8 m and less than 36.6 m,
 - (iii) has a maximum building height of 11.5 m,
 - (iv) has a maximum building height of 10.1 m for rear buildings, and
 - (v) has a minimum rear yard depth of 1.8 m,

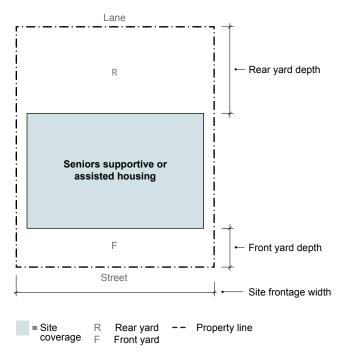
and if the Director of Planning considers the intent of this schedule, all applicable Council policies and guidelines, and the submission of any advisory group, property owner or tenant.

3.4.1.2 Despite sections 3.4.1.1(a)(ii) and 3.4.1.1(c) above, the maximum floor space ratio achievable as a result of the provision of amenity shares or affordable housing shares must otherwise comply in all respects with this schedule and this by-law.

3.4.2 Building Form and Placement

| | Regulations | RM-11 and RM-11N |
|---------|---|----------------------|
| 3.4.2.1 | Minimum front yard depth | 3.7 m |
| 3.4.2.2 | Maximum site coverage for all buildings | 45% of the site area |
| 3.4.2.3 | Maximum area of impermeable materials | 75% of the site area |

Diagram: Building placement for seniors supportive or assisted housing



3.5 Other Uses

Uses not regulated by sections 3.1 to 3.4 of this schedule are subject to the following regulations, except duplex, duplex with secondary suite, single detached house, single detached house with secondary suite, infill in combination with retention of a character house, multiple conversion dwelling, and secondary suite, which are regulated by the RT-5 and RT-5N Districts Schedule.

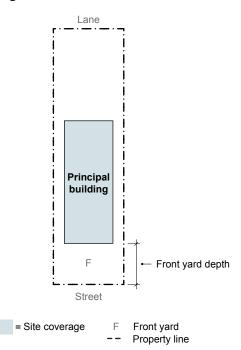
3.5.1 Density and Floor Area

3.5.1.1 The maximum floor space ratio is 0.75.

3.5.2 Building Form and Placement

| | Regulations | RM-11 and RM-11N |
|---------|---|----------------------|
| 3.5.2.1 | Minimum front yard depth | 3.7 m |
| 3.5.2.2 | Maximum site coverage for all buildings | 45% of the site area |
| 3.5.2.3 | Maximum area of impermeable materials | 75% of the site area |

Diagram: Building placement for principal building



4 GENERAL REGULATIONS

All uses in these districts, except duplex, duplex with secondary suite, single detached house, single detached house with secondary suite, infill in combination with retention of a character house, multiple conversion dwelling, and secondary suite, are subject to the following regulations.

4.1 Amenity Shares and Affordable Housing Shares

- 4.1.1 For the purposes of this schedule, amenity has the meaning set out in **Schedule F: Affordable Housing Share and Amenity Share Cost Schedule** of this by-law.
- 4.1.2 For the purposes of this schedule, the cost of an amenity share or affordable housing share is the amount specified per m² in **Schedule F: Affordable Housing and Amenity Share Cost Schedule** of this by-law for the RM-11 and RM-11N zoning districts.

4.2 Computation of Floor Area

- 4.2.1 Computation of floor area must include:
 - (a) all floors, including earthen floor, measured to the extreme outer limits of the building including accessory buildings; and
 - (b) stairways, fire escapes, elevator shafts and other features that the Director of Planning considers similar to the foregoing, measured by their gross cross-sectional areas and included in the measurements for each floor at which they are located.
- 4.2.2 Computation of floor area must exclude:
 - (a) balconies and decks, and any other appurtenances that the Director of Planning considers similar to the foregoing, provided that the total area of these exclusions does not exceed 12% of the permitted floor area for apartment, townhouse or mixed-use residential building and 8% of the permitted floor area for all other uses:
 - (b) patios and roof decks, if the Director of Planning considers the impact on privacy and overlook;
 - (c) for multiple dwelling or mixed-use residential building, where floors are used for:
 - off-street parking and loading, those floors or portions thereof which are located at or below base surface, provided that the maximum exclusion for a parking space does not exceed 7.3 m in length,
 - (ii) bicycle storage located at or below base surface or, if located at or above base surface, are contained in an accessory building customarily ancillary to multiple dwelling or mixed-use residential building, and that complies with section 2.2.15 of this schedule, and
 - (iii) heating and mechanical equipment, or uses that the Director of Planning considers similar to the foregoing, any of which are located at or below base surface;

- (d) for triplex and other dwelling uses other than multiple dwelling or mixed-use residential building, where floors are used for off-street parking and loading, or bicycle storage in multiple conversion dwellings containing 3 or more dwelling units, or uses that the Director of Planning considers similar to the foregoing:
 - (i) those floors or portions thereof not exceeding 7.3 m in length, which are located in an accessory building which complies with section 2.2.14 of this schedule, or in an infill single detached house or principal building located within 7.9 m of the ultimate rear property line, up to a maximum of 48 m², and
 - (ii) on sites with no developed secondary access, those floors or portions thereof not exceeding 7.3 m in length and minimum required manoeuvring aisle, which are located either in a principal building, an accessory building, or an infill building up to a maximum area that the Director of Planning may determine, if the Director of Planning considers all applicable Council policies and guidelines;
- (e) for non-dwelling uses, where floors are used for off-street parking and loading, heating and mechanical equipment, or uses that the Director of Planning considers similar to the foregoing, those floors or portions thereof not exceeding 7.3 m in length, which are located in an accessory building located within 7.9 m of the ultimate rear property line, or below base surface;
- (f) amenity areas, including child day care facilities, recreation facilities, and meeting rooms to a maximum of 10% of the total permitted floor area;
- (g) areas of undeveloped floors that are located:
 - (i) above the highest storey or partial storey and to which there is no permanent means of access other than a hatch, or
 - (ii) adjacent to a storey or partial storey with a ceiling height of less than 1.2 m;
- (h) floors located at or below finished grade with a ceiling height of less than 1.2 m;
- (i) for multiple dwelling and mixed-use residential building, all residential storage area above or below base surface, except that if residential storage area above base surface exceeds 3.7 m² per dwelling unit, there will be no exclusion for any of the residential storage area above base surface for that unit;
- (j) entries, porches and verandahs and covered porches above the first storey, if:
 - (i) the side facing the street, side property line or rear property line is open or protected by guards that do not exceed the required minimum height,
 - (ii) the total area of these exclusions, when combined with the balcony and deck exclusions under section **4.2.2(a)** above, does not exceed 16% of the permitted floor area for multiple dwelling and mixed-use residential building and 13% of the permitted floor area for all other uses, and
 - (iii) the ceiling height, excluding roof structures, of the total area being excluded does not exceed 3.1 m measured from the entry, porch or verandah floor;
- (k) above grade floor area built as open to below, designed in combination with venting skylights, opening clerestory windows or other similar features that, in the opinion of the Director of Planning,

- reduce energy consumption or improve natural light and ventilation to a maximum exclusion of 1% of permitted floor area; and
- (I) unconditioned floor areas with a ceiling height or height to the underside of joists of less than 2.0 m, located below the floors of entries, porches and verandahs complying with section **4.2.2(j)** above, to which there is no access from the interior of the building.

4.3 Site Coverage and Impermeability: Measurement

4.3.1 The maximum area of impermeable materials includes site coverage for all buildings.

4.4 Horizontal Angle of Daylight

- 4.4.1 Each habitable room must have at least 1 window on an exterior wall of a building.
- 4.4.2 For the purposes of section **4.4.1** above, habitable room means any room except a bathroom or kitchen.
- 4.4.3 Each exterior window must be located so that a plane or planes extending from the window and formed by an angle of 50 degrees, or 2 angles with a sum of 70 degrees, will encounter no obstruction over a distance of 24.0 m.
- 4.4.4 The plane or planes referred to in section **4.4.3** above must be measured horizontally from the centre of the bottom of each window.
- 4.4.5 An obstruction referred to in section 4.4.3 above means:
 - (a) any part of the same building excluding permitted projections; or
 - (b) the largest building permitted on any adjoining site.
- 4.4.6 The Director of Planning may vary the horizontal angle of daylight requirement if:
 - (a) the Director of Planning considers all applicable Council policies and guidelines;
 - (b) the minimum distance of unobstructed view in a triplex is at least 3.7 m; and
 - (c) the minimum distance of unobstructed view in an apartment, townhouse or mixed-use residential building is at least 6.1 m.

4.5 Dedication of Land

4.5.1 Dedication for Lane Purposes

4.5.1.1 Where a site does not abut a lane, or abuts a lane that is less than 6.1 m in width, a portion of the site, as determined by the City Engineer, to a maximum of 3.1 m, must be dedicated for lane purposes.

4.5.1.2 Where dedication is made, it will be deemed not to reduce the site area for the purpose of calculating floor space ratio.

4.5.2 Dedication for Sidewalk and Boulevard Purposes

- 4.5.2.1 For development sites that adjoin the streets set forth below, a portion of the site must be dedicated to the City for sidewalk and boulevard improvements to achieve the following distance from the centre line of the street to the property line of the development site, measured at right angles:
 - (a) East 1st Avenue, from Commercial Drive to Salsbury Drive, 12.7 m;
 - (b) East 1st Avenue, from Salsbury Drive to Semlin Drive, 12.2 m; and
 - (c) East 12th Avenue, 12.2 m.
- 4.5.2.2 Where dedication is made, it will be deemed not to reduce the site area for the purpose of calculating floor space ratio.

5 RELAXATIONS

The Director of Planning may relax the acoustic regulations in **Section 10** of this by-law and the provisions of this schedule regarding site area, site frontage, building height, required yards and setbacks, site coverage, horizontal angle of daylight, external design, and number of buildings on a site when a building listed on the Vancouver Heritage Register is retained, if the Director of Planning considers the intent of this schedule and all applicable Council policies and guidelines.

RM-12N

District Schedule

1 INTENT AND OVERVIEW

1.1 Intent

The intent of this schedule is to encourage the development of 4-storey townhouses, including hybrid townhouses. 4-storey apartments are permitted on larger sites. Mixed-use residential buildings are permitted on certain larger sites, primarily sites fronting Nanaimo Street. Siting and massing of new development are intended to be compatible with pre-existing residential development. Acoustic regulations in Section 10 of this by-law apply to dwelling units close to arterial streets.

Without limitation, applicable Council policies and guidelines for consideration include the RM-12N Guidelines.

1.2 Overview

The table below provides an overview of the outright and conditional approval uses in the RM-12N district, categorized by the minimum site area required, where applicable. Applicable density, form and placement regulations in section 3 of this schedule are cross-referenced in the third column.

| Minimum Site Area | Use | Density, Form and Placement Regulations |
|------------------------|--|---|
| 1000 m ² | Apartment | 3.1 |
| 1000 111- | Mixed-Use Residential Building | 3.1 |
| 910 m ² | Townhouse | 3.2 |
| 910111 | Seniors Supportive or Assisted Housing | 3.4 |
| 306 m ² | Triplex | 3.3 |
| | Other uses in section 2.1 of this schedule | 3.5 |
| Regulated by | Duplex, Duplex with Secondary Suite, Single Detached | Regulated by |
| the RT-5 and | House, Single Detached House with Secondary Suite, Infill | the RT-5 and |
| RT-5N Districts | in combination with retention of a character house, Multiple | RT-5N Districts |
| Schedule | Conversion Dwelling, and Secondary Suite | Schedule |

2 USE REGULATIONS

2.1 Outright and Conditional Approval Uses

All outright and conditional approval uses are subject to all other provisions of this by-law, including **Section 2**, **Section 10** and **Section 11**, and compliance with the regulations of this schedule including section **2.2**.

The uses identified in the table below as outright approval uses are permitted in this district and will be issued a permit.

The uses identified in the table below as conditional approval uses may be approved in this district by the Director of Planning, with or without conditions, if the Director of Planning considers:

- (a) the intent of this schedule and all applicable Council policies and guidelines; and
- (b) the submission of any advisory group, property owner or tenant.

Uses are listed under their general land use category. Applicable use-specific regulations in section 2.2 of this schedule are cross-referenced in the third column. Cross-references to applicable use-specific regulations are provided for information purposes only and do not form part of this by-law.

| Use | Approval | Use-Specific Regulations |
|--|-------------|---|
| Agricultural Uses | | |
| Urban Farm - Class A | Conditional | |
| Cultural and Recreational Uses | | |
| Artist Studio - Class A | Conditional | 2.2.1 |
| Club | Conditional | |
| Community Centre or Neighbourhood House | Conditional | |
| Library, in combination with Community Centre | Conditional | |
| Park or Playground | Conditional | |
| Plaza | Conditional | |
| Dwelling Uses | | |
| Apartment | Conditional | 2.2.2 |
| Duplex | Outright | 2.2.3 |
| Duplex with Secondary Suite | Conditional | 2.2.3 |
| Infill, in combination with retention of a character house existing as of September 18, 2018 | Conditional | 2.2.3 |
| Laneway House, lawfully existing as of September 18, 2018 | Outright | 2.2.4 |
| Mixed-Use Residential Building | Conditional | 2.2.2, 2.2.5, 2.2.6, 2.2.7, 2.2.8, 2.2.13 |

| Use | Approval | Use-Specific Regulations |
|--|-------------|--------------------------|
| Multiple Conversion Dwelling, containing 2 dwelling units | Outright | 2.2.3, 2.2.9 |
| Multiple Conversion Dwelling, not permitted as an outright approval use and resulting from the conversion of a character house existing on the site as of September 18, 2018 | Conditional | 2.2.3, 2.2.10 |
| Principal Dwelling Unit with Lock-off Unit | Conditional | 2.2.8 |
| Residential Unit associated with and forming an integral part of an Artist Studio limited to Artist Studio - Class A | Conditional | 2.2.1 |
| Secondary Suite | Conditional | 2.2.3, 2.2.11 |
| Seniors Supportive or Assisted Housing | Conditional | |
| Single Detached House, lawfully existing as of September 18, 2018 | Outright | 2.2.3 |
| Single Detached House with Secondary Suite, lawfully existing as of September 18, 2018 | Outright | 2.2.3 |
| Townhouse | Conditional | 2.2.7, 2.2.12, 2.2.13 |
| Triplex | Conditional | |
| Institutional Uses | | |
| Ambulance Station | Conditional | |
| Child Day Care Facility | Conditional | |
| Church | Conditional | |
| Community Care Facility - Class A | Outright | 2.2.14 |
| Community Care Facility - Class B | Conditional | |
| Group Residence | Conditional | |
| Hospital | Conditional | |
| Public Authority Use, essential in this district | Conditional | |
| School - Elementary or Secondary | Conditional | |
| Social Service Centre | Conditional | |
| Retail Uses | | |
| Farmers' Market | Conditional | 2.2.15 |
| Neighbourhood Grocery Store | Conditional | |
| Public Bike Share | Conditional | |
| Service Uses | | |
| Bed and Breakfast Accommodation | Conditional | |
| Short Term Rental Accommodation | Conditional | |
| Utility and Communication Uses | | |
| Public Utility | Conditional | |

| Use | Approval | Use-Specific Regulations |
|---|-------------|-----------------------------|
| uncategorized | | |
| Accessory Buildings, customarily ancillary to any use listed in this section 2.1, other than Multiple Dwelling or Mixed-Use Residential Building | Outright | 2.2.16 |
| Accessory Buildings, customarily ancillary to any use listed in this section 2.1, other than Multiple Dwelling or Mixed-Use Residential Building, and not permitted as an outright approval use | Conditional | |
| Accessory Buildings, customarily ancillary to Multiple Dwelling or Mixed-Use Residential Building | Conditional | 2.2.17 |
| Accessory Uses, customarily ancillary to any outright approval use listed in this section 2.1 | Outright | 2.2.18 |
| Accessory Uses, customarily ancillary to any conditional approval use listed in this section 2.1 | Conditional | |
| Deposition or extraction of material, which alters the configuration of the land | Conditional | |
| Live-Work Use | Conditional | |

2.2 Use-Specific Regulations

- 2.2.1 Artist studio class A may be permitted only:
 - (a) where there is a residential unit associated with and forming an integral part of that artist studio; or
 - (b) in a mixed-use residential building.
- 2.2.2 In an apartment or mixed-use residential building with a floor space ratio greater than 1.45, a minimum of:
 - (a) 25% of the total dwelling units must be 2-bedrom units; and
 - (b) 10% of the total dwelling units must be 3-bedroom units,

except that the Director of Planning may vary the distribution of units if no less than 35% of the total dwelling units are 2- or 3-bedroom units, and provided the Director of Planning considers the intent of this schedule and all applicable Council policies and guidelines.

- 2.2.3 The following uses must comply with the RT-5 and RT-5N Districts Schedule:
 - (a) duplex;
 - (b) duplex with secondary suite;
 - (c) single detached house;
 - (d) single detached house with secondary suite;

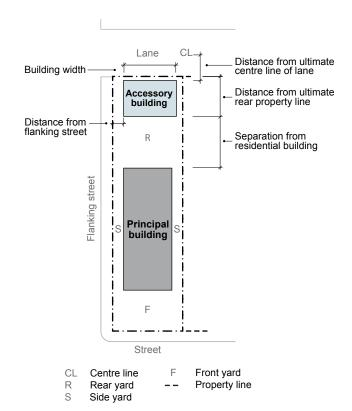
- (e) infill in combination with retention of a character house;
- (f) multiple conversion dwelling; and
- (g) secondary suite.
- 2.2.4 Laneway house is regulated by **Section 11** of this by-law and section **3** and **4** of this schedule do not apply.
- 2.2.5 The only non-dwelling uses permitted in a mixed-use residential building are:
 - (a) artist studio class A;
 - (b) barber shop or beauty salon;
 - (c) beauty and wellness centre;
 - (d) grocery or drug store;
 - (e) live-work use;
 - (f) neighbourhood grocery store;
 - (g) residential unit associated with and forming an integral part of an artist studio class A;
 - (h) restaurant class 1; and
 - (i) retail store.
- 2.2.6 A mixed-use residential building is only permitted on sites located along Nanaimo Street and on the northwest corner of East 1st Avenue and Lakewood Drive, as identified in Map 1: Sites where mixed-use residential building is permitted at the end of this schedule.
- 2.2.7 The Director of Planning may permit more than 1 townhouse building or mixed-use residential building on a site, if the Director of Planning considers the intent of this schedule and all applicable Council policies and guidelines.
- 2.2.8 Principal dwelling unit with lock-off unit may be permitted only in a multiple dwelling or mixed-use residential building and there may be no more than 1 lock-off unit for every 3 principal dwelling units, except that the Director of Planning may permit a higher ratio after considering the intent of this schedule and all applicable Council policies and guidelines.
- 2.2.9 Multiple conversion dwelling containing 2 dwelling units is permitted as an outright approval use if:
 - (a) there are no additions to the building; and
 - (b) no housekeeping or sleeping units are created.

- 2.2.10 Multiple conversion dwelling that is not permitted as an outright approval use, resulting from the conversion of a character house existing as of September 18, 2018, may be permitted as a conditional approval use if it contains no housekeeping or sleeping units.
- 2.2.11 Secondary suite may be permitted if it is in a single detached house lawfully existing as of September 18, 2018.
- 2.2.12 The Director of Planning may permit a townhouse building where the lower units have direct access to grade and the upper units are accessed by way of a common main entrance and corridor, referred to as a "hybrid townhouse" for the purposes of this schedule, if the Director of Planning first considers the intent of this schedule and all applicable Council policies and guidelines.
- 2.2.13 In a townhouse or mixed-use residential building with a floor space ratio less than or equal to 1.45, a minimum of 25% of the total dwelling units must be 3-bedroom units.
- 2.2.14 Community care facility class A is subject to the regulations, variations and relaxations that apply to single detached house.
- 2.2.15 Farmers' market may be permitted if the Director of Planning considers the appropriateness of the use with respect to compatibility with nearby sites, parking, traffic, noise, hours of operation, size of facility and pedestrian amenity.
- 2.2.16 Accessory buildings customarily ancillary to any use listed in section 2.1 of this schedule, other than those ancillary to multiple dwelling or mixed-use residential building, are permitted as an outright approval use if:
 - (a) no accessory building exceeds 3.7 m in height, measured to:
 - (i) the highest point of a flat roof,
 - (ii) the deck line of a mansard roof, or
 - (iii) the mean height between the eaves and the ridge of a gable, hip or gambrel roof,

provided that no portion of an accessory building exceeds 4.6 m in building height;

- (b) all accessory buildings are located:
 - (i) within 7.9 m of the ultimate rear property line,

Diagram: Building placement for accessory buildings



- (ii) at least 3.6 m from the ultimate centre line of any rear or flanking lane, and
- (iii) at least 1.5 m from a flanking street;
- (c) the total floor area of all accessory buildings, measured to the extreme outer limits of the building, does not exceed 48 m²;
- (d) the combined building width for all accessory buildings does not exceed 80% of the width of the site at the rear property line;
- (e) the separation from any residential building is at least 3.7 m; and
- (f) roof decks and decks are not located on an accessory building.
- 2.2.17 Accessory buildings customarily ancillary to multiple dwelling or mixed-use residential building may be permitted as a conditional approval use if:
 - (a) no accessory building exceeds 3.7 m in height, measured to:
 - the highest point of a flat roof,
 - (ii) the deck line of a mansard roof, or
 - (iii) the mean height between the eaves and the ridge of a gable, hip or gambrel roof,
 - except that no portion of an accessory building may exceed 4.6 m in building height;
 - (b) all accessory buildings are located:
 - (i) within 7.9 m of the ultimate rear property line,
 - (ii) at least 3.6 m from the ultimate centre line of any rear or flanking lane, and
 - (iii) at least 1.5 m from a flanking street;
 - (c) the total floor area of all accessory buildings, measured to the extreme outer limits of the building, does not exceed 48 m², except that the Director of Planning may increase the total floor area of all accessory buildings to a maximum of 24 m² for each dwelling unit, not including lock-off units, if the Director of Planning considers the intent of this schedule and all applicable Council policies and guidelines;
 - (d) the combined building width for all accessory buildings does not exceed 30% of the width of the site at the rear property line, except that the Director of Planning may increase the maximum building width up to 80%, if the Director of Planning considers the intent of this schedule and all applicable Council policies and guidelines;
 - (e) the separation from any residential building is at least 3.7 m; and
 - (f) roof decks and decks are not located on an accessory building.
- 2.2.18 Accessory parking spaces customarily ancillary to any outright approval use listed in section 2.1 of this schedule must comply with the provisions of section 2.2.16(b) above.

3 DENSITY, FORM AND PLACEMENT REGULATIONS

This section contains density, form and placement regulations organized by use.

3.1 Apartment and Mixed-Use Residential Building

Apartment and mixed-use residential building are subject to the following regulations.

3.1.1 Density and Floor Area

- 3.1.1.1 The maximum floor space ratio is 0.75, except that the Director of Planning may increase:
 - (a) the permitted floor space ratio to a maximum of 1.70 where 100% of the residential floor area is either developed as social housing or secured market rental housing secured by a housing agreement that restricts the rates at which rents may be increased; or
 - (b) the permitted floor area by 1 m² per amenity share or per affordable housing share provided to the City at no cost to the City, to a maximum floor space ratio of 1.70,

if the Director of Planning considers the intent of this schedule, all applicable Council policies and guidelines, and the submission of any advisory group, property owner or tenant.

3.1.1.2 Despite section 3.1.1.1 above, the maximum floor space ratio achievable as a result of the provision of amenity shares or affordable housing shares must otherwise comply in all respects with this schedule and this by-law.

3.1.2 Building Form and Placement

| | Regulations | RM-12N |
|---------|---|----------------------|
| 3.1.2.1 | Minimum site area | 1,000 m² |
| 3.1.2.2 | Minimum site frontage | 36.6 m |
| 3.1.2.3 | Maximum building height for: | |
| | (a) apartment | 13.7 m and 4 storeys |
| | (b) mixed-use residential building other than a rear building | 13.7 m and 4 storeys |
| | (c) mixed-use residential building that is a rear building | 9.5 m and 3 storeys |
| 3.1.2.4 | Minimum front yard depth | 3.7 m |
| 3.1.2.5 | Minimum side yard width | 2.1 m |

| | Regulations | RM-12N |
|----------|--|----------------------|
| 3.1.2.6 | Minimum rear yard depth | 6.1 m |
| 3.1.2.7 | Maximum site coverage for all buildings | 55% of the site area |
| 3.1.2.8 | Maximum area of impermeable materials | 70% of the site area |
| 3.1.2.9 | Maximum building width | 26.0 m |
| 3.1.2.10 | Minimum separation between mixed-use residential buildings that are: | |
| | (a) located on a site frontage | 3.1 m |
| | (b) rear buildings | 3.1 m |
| | (c) located on a site frontage and rear buildings | 7.3 m |

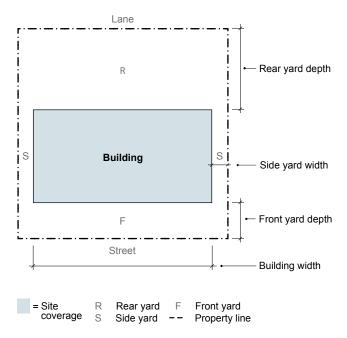
Unit Frontage

3.1.2.11 In a mixed-use residential building, the maximum unit frontage for all non-dwelling uses is 15.3 m, except that the Director of Planning may increase the maximum unit frontage, if the Director of Planning considers the intent of this schedule and all applicable Council policies and guidelines.

Building Height

- 3.1.2.12 Despite the maximum building height in section 3.1.2.3(c) above, the third storey of a mixed-use residential building that is a rear building must be a partial storey not exceeding 60% of the storey immediately below.
- 3.1.2.13 The Director of Planning may vary the maximum building height for a rear building to a height not exceeding 10.7 m and 3 storeys, where the third storey is a partial storey not exceeding 60% of the storey immediately below, if the Director of Planning considers the intent of this schedule and all applicable Council policies and guidelines.

Diagram: Building placement for apartment and mixed-use residential building



Building Separation

- 3.1.2.14 Minimum separation between mixed-use residential buildings must be measured from the closest portion of the exterior side wall of any other mixed-use residential building on the site.
- 3.1.2.15 Despite the minimum building separation in section 3.1.2.10(c) above, where an entrance located at or above 1.5 m of grade, or more than 0.6 m below grade, is connected to grade by stairs that project into a courtyard, the separation between mixed-use residential buildings must be at least 9.1 m.
- 3.1.2.16 The Director of Planning may vary the minimum building separation if the Director of Planning considers the intent of this schedule and all applicable Council policies and guidelines.

Discretion to Vary Other Regulations

- 3.1.2.17 If the Director of Planning considers the intent of this schedule and all applicable Council policies and guidelines, the Director of Planning may vary:
 - (a) the minimum front yard depth;
 - (b) the maximum site coverage;
 - (c) the maximum area of impermeable materials; and
 - (d) the maximum building width.

Diagram: Building placement for mixed-use residential building in a courtyard configuration

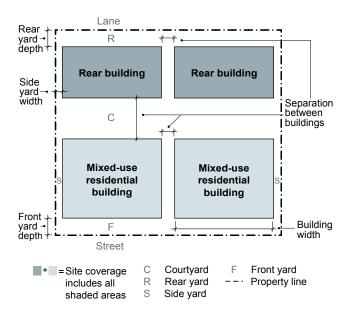
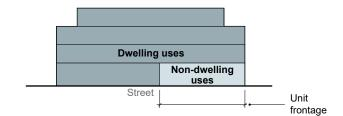


Diagram: Unit frontage for non-dwelling uses in a mixed-use residential building



3.2 Townhouse

Townhouse is subject to the following regulations.

3.2.1 Density and Floor Area

- 3.2.1.1 The maximum floor space ratio is 0.75, except that the Director of Planning may increase:
 - (a) the permitted floor space ratio to a maximum of 1.45 where 100% of the residential floor area is either developed as social housing or secured market rental housing secured by a housing agreement that restricts the rates at which rents may be increased; or
 - (b) the permitted floor area by 1 m² per amenity share or per affordable housing share provided to the City at no cost to the City, to a maximum floor space ratio of 1.45,

if the Director of Planning considers the intent of this schedule, all applicable Council policies and guidelines, and the submission of any advisory group, property owner or tenant.

- 3.2.1.2 Despite section **3.2.1.1** above, for a hybrid townhouse the Director of Planning may increase:
 - (a) the permitted floor space ratio to a maximum of 1.70 where 100% of the residential floor area is either developed as social housing or secured market rental housing secured by a housing agreement that restricts the rates at which rents may be increased; or
 - (b) the permitted floor area by 1 m² per amenity share or per affordable housing share provided to the City at no cost to the City, to a maximum floor space ratio of 1.70,

if the Director of Planning considers the intent of this schedule, all applicable Council policies and guidelines, and the submission of any advisory group, property owner or tenant.

3.2.1.3 Despite sections 3.2.1.1(b) and 3.2.1.2(b) above, the maximum floor space ratio achievable as a result of the provision of amenity shares or affordable housing shares must otherwise comply in all respects with this schedule and this by-law.

3.2.2 Building Form and Placement

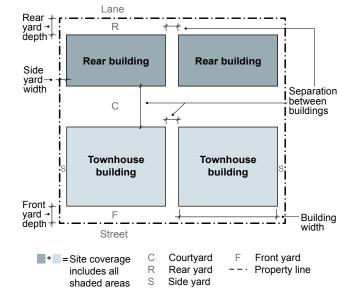
| | Regulations | RM-12N |
|---------|---|----------------------|
| 3.2.2.1 | Minimum site area | 910 m² |
| 3.2.2.2 | Minimum site frontage | 27.4 m |
| 3.2.2.3 | Maximum building height for: | |
| | (a) a building other than a rear building | 12.2 m and 4 storeys |

| | Regulations | RM-12N |
|----------|---|----------------------|
| | (b) a rear building | 9.5 m and 3 storeys |
| 3.2.2.4 | Minimum front yard depth | 3.7 m |
| 3.2.2.5 | Minimum side yard width | 1.2 m |
| 3.2.2.6 | Minimum rear yard depth | 1.8 m |
| 3.2.2.7 | Maximum site coverage for all buildings | 55% of the site area |
| 3.2.2.8 | Maximum area of impermeable materials | 70% of the site area |
| 3.2.2.9 | Maximum building width | 26.0 m |
| 3.2.2.10 | Minimum separation between: | |
| | (a) buildings located on a site frontage | 3.1 m |
| | (b) rear buildings | 3.1 m |
| | (c) buildings located on a site frontage and rear buildings | 7.3 m |

Building Height

- 3.2.2.11 Despite the maximum building height in section 3.2.2.3(a) above, the fourth storey of a building other than a rear building must be a partial storey not exceeding 60% of the storey immediately below.
- 3.2.2.12 Despite the maximum building height in section 3.2.2.3(b) above, the third storey of a rear building must be a partial storey not exceeding 60% of the storey immediately below.
- 3.2.2.13 The Director of Planning may vary the maximum building height for a rear building to a height not exceeding 10.7 m and 3 storeys, where the third storey is a partial storey not exceeding 60% of the storey immediately below, if the Director of Planning considers the intent of this schedule and all applicable Council policies and guidelines.

Diagram: Building placement for townhouse in a courtyard configuration



Building Separation

- 3.2.2.14 Minimum separation between townhouse buildings must be measured from the closest portion of the exterior side wall of any other townhouse building on the site.
- 3.2.2.15 Despite the minimum building separation in section 3.2.2.10(c) above, where an entrance located at or above 1.5 m of grade, or more than 0.6 m below grade, is connected to grade by stairs that project into a courtyard, the separation between buildings must be at least 9.1 m.
- 3.2.2.16 The Director of Planning may vary the minimum building separation if the Director of Planning considers the intent of this schedule and all applicable Council policies and guidelines.

Discretion to Vary Other Regulations

- 3.2.2.17 If the Director of Planning considers the intent of this schedule and all applicable Council policies and guidelines, the Director of Planning may vary:
 - (a) the minimum site area;
 - (b) the minimum front yard depth;
 - (c) the maximum site coverage;
 - (d) the maximum area of impermeable materials; and
 - (e) the maximum building width.

Diagram: Building placement for townhouse not in a courtyard configuration

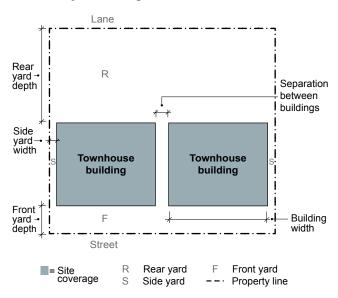


Diagram: Townhouse in a courtyard configuration

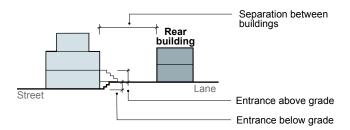
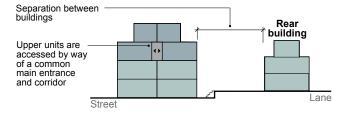


Diagram: Hybrid townhouse in a courtyard configuration



3.3 Triplex

Triplex is subject to the following regulations.

3.3.1 Density and Floor Area

- 3.3.1.1 The maximum floor space ratio is 0.75, except that the Director of Planning may increase:
 - (a) the permitted floor space ratio to a maximum of 0.90 where 100% of the residential floor area is developed as secured market rental housing secured by a housing agreement that restricts the rates at which rents may be increased; or
 - (b) the permitted floor area by 1 m² per amenity share or per affordable housing share provided to the City at no cost to the City, to a maximum floor space ratio of 0.90,

if the Director of Planning considers the intent of this schedule, all applicable Council policies and guidelines, and the submission of any advisory group, property owner or tenant.

3.3.1.2 Despite section 3.3.1.1(b) above, the maximum floor space ratio achievable as a result of the provision of amenity shares or affordable housing shares must otherwise comply in all respects with this schedule and this by-law.

3.3.2 Building Form and Placement

| | Regulations | RM-12N |
|---------|---|----------------------|
| 3.3.2.1 | Minimum site area | 306 m² |
| 3.3.2.2 | Minimum site frontage | 12.8 m |
| 3.3.2.3 | Maximum building height | 10.7 m and 3 storeys |
| 3.3.2.4 | Minimum front yard depth | 3.7 m |
| 3.3.2.5 | Minimum side yard width | 1.2 m |
| 3.3.2.6 | Minimum rear yard depth | 1.8 m |
| 3.3.2.7 | Maximum site coverage for all buildings | 55% of the site area |
| 3.3.2.8 | Maximum area of impermeable materials | 70% of the site area |

Building Height

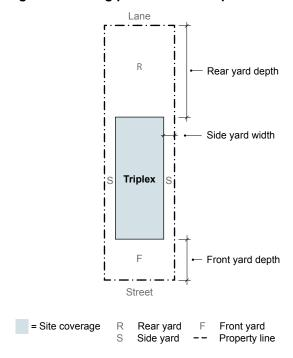
3.3.2.9 Despite the maximum building height in section **3.3.2.3** above, the third storey of a building must be a partial storey not exceeding 50% of the storey immediately below.



Discretion to Vary Other Regulations

- 3.3.2.10 If the Director of Planning considers the intent of this schedule and all applicable Council policies and guidelines, the Director of Planning may vary:
 - (a) the minimum front yard depth;
 - (b) the maximum site coverage; and
 - (c) the maximum area of impermeable materials.

Diagram: Building placement for triplex



3.4 Seniors Supportive or Assisted Housing

Seniors supportive or assisted housing is subject to the following regulations.

3.4.1 Density and Floor Area

- 3.4.1.1 The maximum floor space ratio is 0.75, except that:
 - (a) the Director of Planning may increase:
 - (i) the permitted floor space ratio to a maximum of 1.45 where 100% of the residential floor area is developed as secured market rental housing subject to an agreed upon rental increase limit, or
 - (ii) the permitted floor area by 1 m² per amenity share or per affordable housing share provided to the City at no cost to the City, to a maximum floor space ratio of 1.45; and
 - (b) on sites with a minimum site area of 1,000 m² and a minimum site frontage of 36.6 m, the Director of Planning may increase:
 - (i) the permitted floor space ratio to a maximum of 1.70 where 100% of the residential floor area is developed as secured market rental housing subject to an agreed upon rental increase limit, or
 - (ii) the permitted floor area by 1 m² per amenity share or per affordable housing share provided to the City at no cost to the City, to a maximum floor space ratio of 1.70,

if the Director of Planning considers the intent of this schedule, all applicable Council policies and guidelines, and the submission of any advisory group, property owner or tenant.

3.4.1.2 Despite sections 3.4.1.1(a)(ii) and 3.4.1.1(b)(ii) above, the maximum floor space ratio achievable as a result of the provision of amenity shares or affordable housing shares must otherwise comply in all respects with this schedule and this by-law.

3.4.2 Building Form and Placement

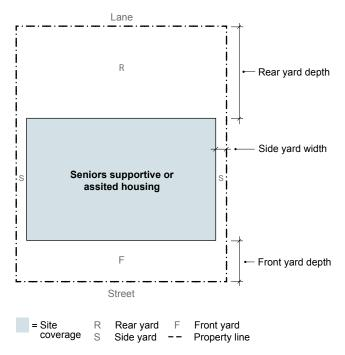
| | Regulations | RM-12N |
|---------|--------------------------|----------------------|
| 3.4.2.1 | Minimum site area | 910 m² |
| 3.4.2.2 | Minimum site frontage | 27.4 m |
| 3.4.2.3 | Maximum building height | 12.2 m and 4 storeys |
| 3.4.2.4 | Minimum front yard depth | 3.7 m |
| 3.4.2.5 | Minimum side yard width | 1.2 m |
| 3.4.2.6 | Minimum rear yard depth | 1.8 m |

| | Regulations | RM-12N |
|---------|---|----------------------|
| 3.4.2.7 | Maximum site coverage for all buildings | 45% of the site area |
| 3.4.2.8 | Maximum area of impermeable materials | 70% of the site area |

Building Height

- 3.4.2.9 Despite the maximum building height in section 3.4.2.3 above, the fourth storey of a building must be a partial storey not exceeding 60% of the storey immediately below.
- 3.4.2.10 Despite the maximum building height in section 3.4.2.3 above, for sites with a minimum site frontage of 36.6 m and a minimum site area of 1000 m², the Director of Planning may vary the maximum building height to a height not exceeding 13.7 m if the Director of Planning considers the intent of this schedule and all applicable Council policies and guidelines.

Diagram: Building placement for senior supportive or assisted housing



3.5 Other Uses

Uses not regulated by sections 3.1 to 3.4 of this schedule are subject to the following regulations, except duplex, duplex with secondary suite, single detached house, single detached house with secondary suite, infill, multiple conversion dwelling and secondary suite, which are regulated by the RT-5 and RT-5N Districts Schedule.

3.5.1 Density and Floor Area

3.5.1.1 The maximum floor space ratio is 0.75.

3.5.2 Building Form and Placement

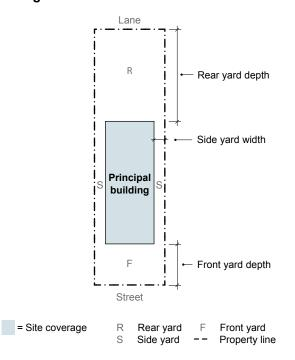
| | Regulations | RM-12N |
|---------|---|----------------------|
| 3.5.2.1 | Maximum building height | 10.7 m and 3 storeys |
| 3.5.2.2 | Minimum front yard depth | 3.7 m |
| 3.5.2.3 | Minimum side yard width | 1.2 m |
| 3.5.2.4 | Minimum rear yard depth | 1.8 m |
| 3.5.2.5 | Maximum site coverage for all buildings | 45% of the site area |
| 3.5.2.6 | Maximum area of impermeable materials | 70% of the site area |

Building Height

3.5.2.7 Despite the maximum building height in section 3.5.2.1 above, the third storey of a building must be a partial storey not exceeding 50% of the storey immediately below.



Diagram: Building placement for principal building



4 GENERAL REGULATIONS

All uses in this district, except duplex, duplex with secondary suite, single detached house, single detached house with secondary suite, infill in combination with retention of a character house, multiple conversion dwelling and secondary suite, are subject to the following regulations.

4.1 Amenity Shares and Affordable Housing Shares

- 4.1.1 For the purposes of this schedule, amenity has the meaning set out in **Schedule F: Affordable Housing Share and Amenity Share Cost Schedule** of this by-law.
- 4.1.2 For the purposes of this schedule, the cost of an amenity share or affordable housing share is the amount specified per m² in **Schedule F: Affordable Housing and Amenity Share Cost Schedule** of this by-law for the RM-12N zoning district.

4.2 Computation of Floor Area

- 4.2.1 Computation of floor area must include:
 - (a) all floors, including earthen floor, measured to the extreme outer limits of the building including accessory buildings;
 - (b) stairways, fire escapes, elevator shafts and other features that the Director of Planning considers similar to the foregoing, measured by their gross cross-sectional areas and included in the measurements for each floor at which they are located; and
 - (c) where the distance from a floor located no more than 2.0 m above finished grade to the floor above, or where there is no floor above, to the top of the roof joists, exceeds 3.7 m, an amount equal to the area of the floor below the excess height, except that the Director of Planning may exclude an area designed with venting skylights, opening clerestory windows or other similar features if:
 - in the opinion of the Director of Planning, the area is designed to reduce energy consumption or improve natural light and ventilation, and
 - (ii) the area excluded does not exceed 1% of the permitted floor area.
- 4.2.2 Computation of floor area must exclude:
 - (a) balconies and decks, and any other appurtenances that the Director of Planning considers similar to the foregoing, provided that the total area of these exclusions does not exceed 12% of the permitted floor area for multiple dwelling or mixed-use residential building;
 - (b) patios and roof decks, if the Director of Planning considers the impact on privacy and overlook;
 - (c) for multiple dwelling or mixed-use residential building, where floors are used for:
 - off-street parking and loading, those floors or portions thereof which are located at or below base surface, provided that the maximum exclusion for a parking space does not exceed 7.3 m in length,

- (ii) bicycle storage located at or below base surface or, if located at or above base surface, are contained in an accessory building customarily ancillary to multiple dwelling or mixed-use residential building, and that complies with section 2.2.17 of this schedule, and
- (iii) heating and mechanical equipment or uses that the Director of Planning considers similar to the foregoing, any of which are located at or below base surface;
- (d) for triplex and other dwelling uses other than multiple dwelling, where floors are used for off-street parking and loading, or bicycle storage in multiple conversion dwellings containing 3 or more dwelling units, or uses that the Director of Planning considers similar to the foregoing:
 - (i) those floors or portions thereof not exceeding 7.3 m in length, which are located in an accessory building that complies with section 2.2.16 of this schedule, or in an infill single detached house or principal building located within 7.9 m of the ultimate rear property line, up to a maximum of 48 m², and
 - (ii) on sites with no developed secondary access, those floors or portions thereof not exceeding 7.3 m in length and minimum required manoeuvring aisle, which are located either in a principal building, an accessory building, or an infill single detached house up to a maximum area that the Director of Planning may determine, if the Director of Planning considers the intent of this schedule and all applicable Council policies and guidelines;
- (e) for non-dwelling uses, where floors are used for off-street parking and loading, heating and mechanical equipment, or uses that the Director of Planning considers similar to the foregoing, those floors or portions thereof not exceeding 7.3 m in length, which are located in an accessory building located within 7.9 m of the ultimate rear property line, or below base surface;
- (f) areas of undeveloped floors that are located:
 - (i) above the highest storey or partial storey, and to which there is no permanent means of access other than a hatch, or
 - (ii) adjacent to a storey or partial storey with a ceiling height of less than 1.2 m;
- (g) floors located at or below finished grade with a ceiling height of less than 1.2 m;
- (h) entries, porches and verandahs, and covered porches above the storey if:
 - (i) the side facing the street, rear property line, courtyard, park or school is open or protected by guards that do not exceed the required minimum height,
 - (ii) the total area of these exclusions, when combined with the balcony and deck exclusions under section 4.2.2(a) above, does not exceed 16% of the permitted floor area for multiple dwelling or mixed-use residential building and 13% of the permitted floor area for all other uses, and
 - (iii) the ceiling height, excluding roof structures, of the total area being excluded does not exceed 3.1 m measured from the entry, porch or verandah floor;
- (i) for multiple dwelling or mixed-use residential building, all residential storage area above or below base surface, except that if residential storage area above base surface exceeds 3.7 m² per dwelling unit, there will be no exclusion for any of the residential storage area above base surface for that unit;

- (j) above grade floor area built as open to below, designed in combination with venting skylights, opening clerestory windows or other similar features that, in the opinion of the Director of Planning, reduce energy consumption or improve natural light and ventilation to a maximum exclusion of 1% of permitted floor area; and
- (k) unconditioned floor areas with a ceiling height or height to the underside of joists of less than 2.0 m, located below the floors of entries, porches and verandahs complying with section 4.2.2(h) above, to which there is no access from the interior of the building.

4.3 Site Coverage and Impermeability: Measurement

4.3.1 The maximum area of impermeable materials includes site coverage for all buildings.

4.4 Horizontal Angle of Daylight

- 4.4.1 Each habitable room must have at least 1 window on an exterior wall of a building.
- 4.4.2 For the purposes of section 4.4.1 above, habitable room means any room except a bathroom or kitchen.
- 4.4.3 Each exterior window must be located so that a plane or planes extending from the window and formed by an angle of 50 degrees, or 2 angles with a sum of 70 degrees, will encounter no obstruction over a distance of 24.0 m.
- 4.4.4 The plane or planes referred to in section **4.4.3** above must be measured horizontally from the centre of the bottom of each window.
- 4.4.5 An obstruction referred to in section 4.4.3 above means:
 - (a) any part of the same building excluding permitted projections; or
 - (b) the largest building permitted on any adjoining site.
- 4.4.6 The Director of Planning may vary the horizontal angle of daylight requirement if:
 - (a) the Director of Planning considers the intent of this schedule and all applicable Council policies and guidelines; and
 - (b) the minimum distance of unobstructed view is at least 2.4 m.

4.5 Dedication of Land

4.5.1 Dedication for Lane Purposes

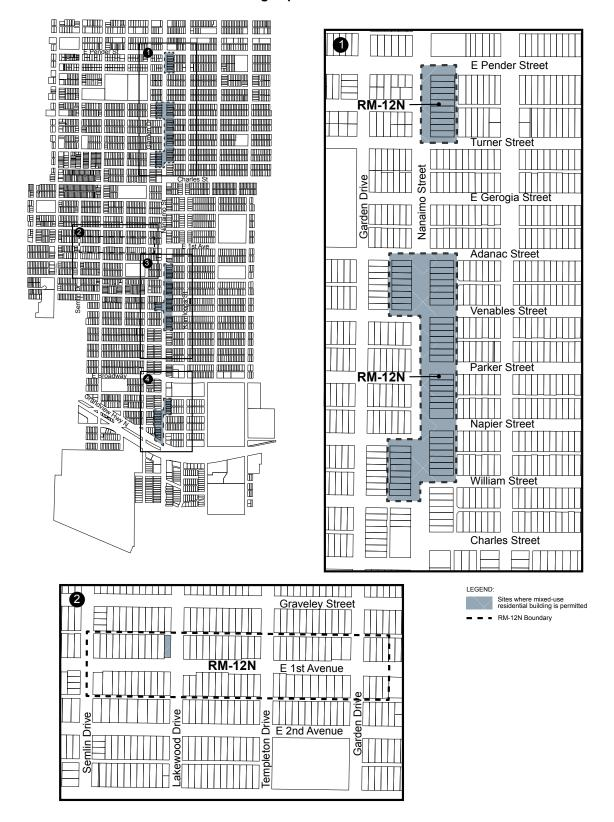
4.5.1.1 Where a site does not abut a lane, or abuts a lane that is less than 6.1 m in width, a portion of the site, as determined by the City Engineer, to a maximum of 3.1 m, must be dedicated for lane purposes.

4.5.1.2 Where dedication is made, it will be deemed not to reduce the site area for the purpose of calculating floor space ratio.

4.5.2 Dedication for Sidewalk and Boulevard Purposes

- 4.5.2.1 For development sites that adjoin the streets set forth below, a portion of the site must be dedicated to the City for sidewalk and boulevard improvements to achieve the following distance from the centre line of the street to the property line of the development site, measured at right angles:
 - (a) East 1st Avenue, 12.2 m;
 - (b) East 1st Avenue, from Garden Drive to Nanaimo Street, 13.4 m;
 - (c) Nanaimo Street, from East Pender Street to William Street, 15.1 m; and
 - (d) Nanaimo Street, from East 2nd Avenue to Grandview Highway North, 16.1 m.
- 4.5.2.2 Where dedication is made, it will be deemed not to reduce the site area for the purpose of calculating floor space ratio.

Map 1: Sites where mixed-use residential building is permitted



FM-1

District Schedule

1 INTENT AND OVERVIEW

1.1 Intent

The intent of this schedule is to enhance the small-scale residential character of the Fairview Slopes neighbourhood by encouraging retention of the existing houses and permitting new low-profile residential development, which may include some compatible commercial, light industrial, and ancillary uses, designed to optimize the amenities inherent in the topography and location of this central neighbourhood.

Without limitation, applicable Council policies and guidelines for consideration include the **Fairview Slopes FM-1 Guidelines**.

1.2 Overview

The table below provides an overview of the outright and conditional approval uses in the FM-1 district, categorized by the minimum site area required, where applicable. Applicable density, form and placement regulations in section 3 of this schedule are cross-referenced in the third column.

| Minimum Site Area | Use | Density, Form and Placement Regulations |
|----------------------|--|---|
| | All uses in section 2.1 of this schedule | 3.1 |

2 USE REGULATIONS

2.1 Outright and Conditional Approval Uses

All outright and conditional approval uses are subject to all other provisions of this by-law, including **Section 2**, **Section 10** and **Section 11**, and compliance with the regulations of this schedule including section **2.2**.

The uses identified in the table below as outright approval uses are permitted in this district and will be issued a permit.

The uses identified in the table below as conditional approval uses may be approved in this district by the Director of Planning or Development Permit Board, with or without conditions, if the Director of Planning or Development Permit Board considers:

- (a) the intent of this schedule and all applicable Council policies and guidelines; and
- (b) the submission of any advisory group, property owner or tenant.

Uses are listed under their general land use category. Applicable use-specific regulations in section 2.2 of this schedule are cross-referenced in the third column. Cross-references to applicable use-specific regulations are provided for information purposes only and do not form part of this by-law.

| Use | Approval | Use-Specific Regulations |
|--|-------------|-----------------------------|
| Agricultural Uses | | |
| Urban Farm - Class A | Conditional | |
| Cultural and Recreational Uses | | |
| Club | Conditional | 2.2.1 |
| Community Centre or Neighbourhood House | Conditional | |
| Library, in combination with Community Centre | Conditional | |
| Park or Playground | Conditional | |
| Dwelling Uses | | |
| Duplex | Outright | |
| Infill Duplex | Conditional | |
| Infill Multiple Dwelling | Conditional | 2.2.2 |
| Infill Single Detached Dwelling | Conditional | |
| Mixed-Use Residential Building | Conditional | 2.2.2, 2.2.3 |
| Multiple Conversion Dwelling, containing 2 dwelling units | Outright | 2.2.4 |
| Multiple Conversion Dwelling, not permitted as an outright approval use and resulting from the conversion of a building existing on the site as of June 18, 1956 | Conditional | 2.2.2, 2.2.5 |
| Multiple Dwelling | Conditional | 2.2.2 |
| Rooming House | Outright | |
| Seniors Supportive or Assisted Housing | Conditional | |
| Single Detached House | Outright | |
| Single Detached House with Secondary Suite | Conditional | |
| Institutional Uses | | |
| Ambulance Station | Conditional | |
| Child Day Care Facility | Conditional | |
| Church | Conditional | |

| Use | Annrovol | Use-Specific |
|--|-------------|------------------------|
| USE | Approval | Regulations |
| Community Care Facility - Class A | Outright | 2.2.6 |
| Community Care Facility - Class B | Conditional | |
| Group Residence | Conditional | |
| Hospital | Conditional | |
| Public Authority Use, essential in this district | Conditional | |
| School - Elementary or Secondary | Conditional | |
| Social Service Centre | Conditional | |
| Manufacturing Uses | | |
| Jewellery Manufacturing | Conditional | |
| Office Uses | | |
| General Office | Conditional | 2.2.7, 2.2.8 |
| Retail Uses | | |
| Farmers' Market | Conditional | 2.2.7, 2.2.8, 2.2.9 |
| Grocery or Drug Store | Conditional | 2.2.7, 2.2.8 |
| Grocery Store with Liquor Store | Conditional | 2.2.7, 2.2.8 |
| Liquor Store | Conditional | 2.2.7, 2.2.8 |
| Pawnshop | Conditional | 2.2.7, 2.2.8 |
| Public Bike Share | Conditional | 2.2.7, 2.2.8 |
| Retail Store | Conditional | 2.2.7, 2.2.8 |
| Secondhand Store | Conditional | 2.2.7, 2.2.8 |
| Small-Scale Pharmacy | Conditional | 2.2.7, 2.2.8 |
| Service Uses | | |
| Barber Shop or Beauty Salon | Conditional | 2.2.7, 2.2.8 |
| Beauty and Wellness Centre | Conditional | 2.2.7, 2.2.8 |
| Bed and Breakfast Accommodation | Conditional | 2.2.7, 2.2.8 |
| Laundromat or Dry Cleaning Establishment | Conditional | 2.2.7, 2.2.8 |
| Repair Shop - Class B | Conditional | 2.2.7, 2.2.8 |
| Restaurant - Class 1 | Conditional | 2.2.7, 2.2.8 |
| Short Term Rental Accommodation | Conditional | 2.2.7, 2.2.8 |
| Utility and Communication Uses | | |
| Public Utility | Conditional | |
| uncategorized | | |

| Use | Approval | Use-Specific Regulations |
|--|-------------|-----------------------------|
| Accessory Buildings, customarily ancillary to any use listed in this section 2.1 | Outright | 2.2.10 |
| Accessory Uses, customarily ancillary to any outright approval use listed in this section 2.1 | Outright | |
| Accessory Uses, customarily ancillary to any conditional approval use listed in this section 2.1 | Conditional | |
| Deposition or extraction of material which alters the configuration of the land | Conditional | |

2.2 Use-Specific Regulations

- 2.2.1 Club may be permitted if no commercial activities are carried on and the use does not adversely impact dwelling uses.
- 2.2.2 Development on any site consisting of 3 or more dwelling units that:
 - (a) requires the demolition, or change of use or occupancy of a rental housing unit on that site; or
 - (b) would have required such demolition, or change of use or occupancy had a person, during the 3 years preceding the date of application for a development permit, not demolished 1 or more rental housing units or changed their use or occupancy,

is subject to the Rental Housing Stock Official Development Plan.

- 2.2.3 Any of the non-dwelling uses listed in section **2.1** of this schedule may be permitted in a mixed-use residential building.
- 2.2.4 Multiple conversion dwelling containing 2 dwelling units is permitted as an outright approval use if:
 - (a) there are no additions to the building;
 - (b) no housekeeping or sleeping units are created; and
 - (c) no development permit is issued until the requisite permits required by other by-laws that relate to design, construction and safety of buildings are issuable.
- 2.2.5 Multiple conversion dwelling that is not permitted as an approval outright use, resulting from the conversion of a building existing as of June 18, 1956, may be permitted as a conditional approval use, if:
 - (a) the Director of Planning considers the quality and liveability of the resulting units, the suitability of the building for conversion in terms of age and size, and the impact of the conversion on adjacent properties and the character of the area; and

- (b) building additions resulting in a total floor space ratio greater than 0.6 are in keeping with the character of the building.
- 2.2.6 Community care facility class A is subject to the regulations, variations, and relaxations that apply to single detached house.
- 2.2.7 Any office, retail or service use listed in section 2.1 above may be permitted as a conditional approval use if
 - (a) the Director of Planning or Development Permit Board is satisfied that they are compatible with the residential character, are at a neighbourhood scale, and serve the local residential population; and
 - (b) they do not exceed the maximum permitted floor area as follows:
 - (i) up to 50% of the gross floor area in buildings located in sub-area 1 identified in Map 1: Sub-Areas and Map 2: Sub-Areas at the end of this schedule,
 - (ii) up to 15% of the gross floor area, or 130 m², whichever is lesser, in buildings located in sub-area 2 identified in Map 1: Sub-Areas and Map 2: Sub-Areas at the end of this schedule,
 - (iii) up to 100% of the gross floor area in buildings located in sub-area 3 identified in Map 1: Sub-Areas and Map 2: Sub-Areas at the end of this schedule,
 - (iv) up to 100% of the gross floor area in buildings protected by a heritage designation by-law, subject to the building being renovated to the satisfaction of the Development Permit Board, and
 - (v) up to 50% of the gross floor area or 700 m², whichever is lesser, in residential buildings existing prior to December 1, 1973, subject to the building being renovated to the satisfaction of the Director of Planning or Development Permit Board.
- 2.2.8 Subject to the approval of Council, the Development Permit Board may increase the maximum permitted floor area for office, retail or service uses as established in section 2.2.7 above, for development on consolidated sites that comprise land in 2 or more sub-areas as illustrated in Map 1: Sub-Areas and Map 2: Sub-Areas at the end of this schedule, provided that:
 - (a) any increase must be limited to the transfer of the permitted office, retail or service use floor area of 1 sub-area to other sub-areas;
 - (b) the Board considers the overall quality of the development, the surrounding developments and potential for redevelopment both within the FM-1 district and other zoning districts that are adjacent to the consolidated site, surrounding traffic patterns, and the intent of this schedule and all applicable Council policies and guidelines; and
 - (c) there is no transfer of permitted floor area across future lanes, irrespective of existing property consolidation.
- 2.2.9 Farmers' market may be permitted if the Director of Planning considers the appropriateness of the use with respect to compatibility with nearby sites, parking, traffic, noise, hours of operation, size of facility and pedestrian amenity.

- 2.2.10 Accessory buildings customarily ancillary to any use listed in section **2.1** of this schedule are permitted as an outright approval use if:
 - (a) no accessory building exceeds 3.7 m in height measured to:
 - (i) the highest point of a flat roof,
 - (ii) the deck line of a mansard roof, or
 - (iii) the mean height between the eaves and the ridge of a gable, hip or gambrel roof,

provided that no portion of an accessory building exceeds 4.6 m in building height;

- (b) all accessory buildings are located:
 - (i) in the rear yard, and
 - (ii) at least 1.5 m from a flanking street;
- (c) the total floor area of all accessory buildings, measured to the extreme outer limits of the building, does not exceed 35% of the minimum rear yard required in this schedule, or 48 m², whichever is greater; and
- (d) the combined building width for all accessory buildings does not exceed 80% of the width of the site at the rear property line,

except that the Director of Planning may vary the maximum height, floor area and location regulations, provided that the varied height does not exceed 10.7 m and the varied floor area does not exceed 33.3% of the gross floor area of the principal use.

3 DENSITY, FORM AND PLACEMENT REGULATIONS

This section contains density, form and placement regulations organized by use.

3.1 All Uses

All uses in this district are subject to the following regulations.

3.1.1 Density and Floor Area

- 3.1.1.1 The maximum floor space ratio is 0.60, except that:
 - (a) for a building existing prior to December 1, 1973 and approved for dwelling use only, the floor area may be increased by 20% of the existing floor area, provided that in no case may the maximum floor space ratio exceed 1.00 and the increase in floor area is for dwelling use only; and
 - (b) the Director of Planning or Development Permit Board may increase the permitted floor space ratio to a maximum of 1.50, if the Director of Planning or Development Permit Board considers the intent of this schedule, all applicable Council policies and guidelines, the nature and size of the site, adequacy of open space, overall design and the provision of amenities which would result in community benefits.

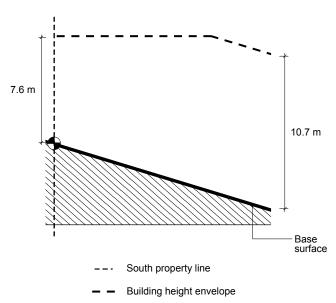
3.1.2 Building Form and Placement

| | Regulations | FM-1 |
|---------|-------------------------|--------|
| 3.1.2.1 | Maximum building height | 10.7 m |

Building Height

- 3.1.2.2 Building height will be calculated from the building grades as established by the City Engineer and measured at the ultimate property line at the lane.
- 3.1.2.3 Despite the maximum building height in section 3.1.2.1 above, in the case of a site fronting on a street running east and west, no portion of the building may extend above an envelope formed by a vertical line measuring 7.6 m in height at the south property line and a line extended horizontally from the vertical line to intersect a line representing the maximum height.

Diagram: Maximum building height for all the uses



- 3.1.2.4 Subject to approval of Council, the Development Permit Board may increase the maximum permitted building height in section **3.1.2.1** above, if the Development Permit Board considers:
 - (a) the height, bulk, location and overall design of the building and its impacts on the site, surrounding buildings and streets, and views;
 - (b) the amount of open space and the impact of the overall design on the general amenity of the area;
 - (c) the peculiarities of the site with respect to traffic, surrounding developments, topography, the potential for development both within the FM-1 district and other zoning districts that are adjacent to the site, and other factors not characteristic of the FM-1 district; and
 - (d) the intent of this schedule, all applicable Council policies and guidelines, and the compatibility of the development with adjacent buildings.

4 GENERAL REGULATIONS

All uses in this district are subject to the following regulations.

4.1 Computation of Floor Area

4.1.1 Computation of floor area must include:

- (a) all floors, including earthen floor, having a minimum ceiling height of 1.2 m, both above and below ground level, measured to the extreme outer limits of the building including accessory buildings; and
- (b) stairways, fire escapes, elevator shafts and other features that the Director of Planning considers similar to the foregoing, measured by their gross cross-sectional areas and included in the measurements for each floor at which they are located.

4.1.2 Computation of floor area must exclude:

- (a) balconies and decks, and any other appurtenances that the Director of Planning considers similar to the foregoing;
- (b) patios and roof decks, if the Director of Planning considers the impact on privacy and overlook;
- (c) floors or portions of floors used for off-street parking and loading, the taking on or discharging of passengers, bicycle storage, heating and mechanical equipment, or uses that the Director of Planning considers similar to the foregoing, which:
 - (i) are at or below the base surface, provided that the maximum exclusion for a parking space does not exceed 7.3 m in length, or
 - (ii) are above the base surface and where developed as off-street parking are located in an accessory building situated in the rear yard, provided that the maximum exclusion for a parking space does not exceed 7.3 m in length;
- (d) child day care facilities to a maximum floor area of 10% of the total permitted floor area, if the Director of Planning is satisfied that there is a need for a child day care facility in the immediate neighbourhood;
- (e) areas of undeveloped floors that are located:
 - (i) above the highest storey or partial storey, and to which there is no permanent means of access other than a hatch, or
 - (ii) adjacent to a storey or partial storey with a ceiling height of less than 1.2 m;
- (f) basement and cellar areas in a building existing prior to June 18, 1956, and approved for dwelling use only;
- (g) all residential storage area above or below base surface, except that if the residential storage area above base surface exceeds 3.7 m² per dwelling unit, there will be no exclusion for any of the residential storage area above base surface for that unit; and

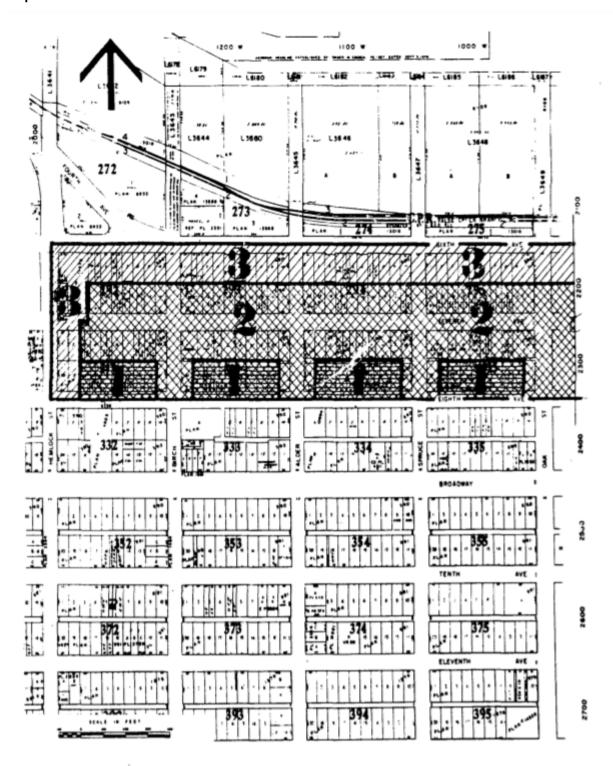
- (h) above grade floor area built as open to below, designed in combination with venting skylights, opening clerestory windows or other similar features that, in the opinion of the Director of Planning, reduce energy consumption or improve natural light and ventilation to a maximum exclusion of 1% of permitted floor area.
- 4.1.3 In computing the floor area, site area must be measured to the rear property line on sites where there has been no dedication for lane purposes or the ultimate centre line of the lane on sites where land has been dedicated for lane purposes.

4.2 Dedication of Land

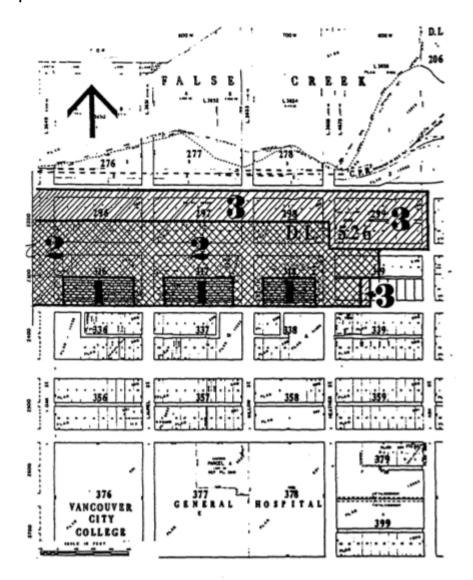
4.2.1 Dedication for Lane Purposes

- 4.2.1.1 Where a site does not abut a lane, a portion of the rear of the site, as determined by the City Engineer, to a maximum of 3.1 m, must be dedicated for lane purposes.
- 4.2.1.2 Where dedication is made, it will be deemed not to reduce the site area for the purpose of calculating floor space ratio.

Map 1: Sub-Areas



Map 2: Sub-Areas



R1-1

District Schedule

1 INTENT AND OVERVIEW

1.1 Intent

The intent of this Residential Inclusive district schedule is to enable a variety of small-scale housing options while retaining the single lot character of the area. Housing options include multiple dwellings ("multiplex" up to 6 dwelling units, or up to 8 rental dwelling units), duplexes and single detached houses. Duplexes and single detached houses may include additional dwelling units such as secondary suites, lock-off units and laneway houses. Retention of character houses is encouraged by permitting infill and multiple conversion dwellings where a character house is retained.

Without limitation, applicable Council policies and guidelines for consideration include the Guidelines for Additions, Infill and Multiple Conversion Dwelling in Association with the Retention of a Character House in the R1-1 Zone and Flood Plain Standards and Requirements.

1.2 Overview

The table below provides an overview of the outright and conditional approval uses in the R1-1 district, categorized by the minimum site area required, where applicable. Applicable density, form and placement regulations in section 3 of this schedule are cross-referenced in the third column.

| Minimum Site Area | Use | Density, Form and Placement Regulations |
|----------------------|---|---|
| 557 m ² | Multiple dwelling containing 6, 7 or 8 dwelling units | 3.1 |
| 464 m² | Multiple dwelling containing 5 dwelling units | 3.1 |
| | Multiple dwelling containing 3 or 4 dwelling units | 3.1 |
| 306 m ² | Duplex or Duplex with Secondary Suite | 3.2 |
| 000 111 | Single Detached House or Single Detached House with Secondary Suite | 3.2 |
| | Other uses in section 2.1 of this schedule | 3.2 |

2 USE REGULATIONS

2.1 Outright and Conditional Approval Uses

All outright and conditional approval uses are subject to all other provisions of this by-law, including **Section 2**, **Section 10** and **Section 11**, and compliance with the regulations of this schedule including section **2.2**.

The uses identified in the table below as outright approval uses are permitted in this district and will be issued a permit.

The uses identified in the table below as conditional approval uses may be approved in this district by the Director of Planning, with or without conditions, if the Director of Planning considers the intent of this schedule and all applicable Council policies and guidelines.

Uses are listed under their general land use category. Applicable use-specific regulations in section 2.2 of this schedule are cross-referenced in the third column. Cross-references to applicable use-specific regulations are provided for information purposes only and do not form part of this by-law.

| Use | Approval | Use-Specific Regulations |
|--|-------------|--------------------------|
| Agricultural Uses | | |
| Urban Farm - Class A | Conditional | |
| Cultural and Recreational Uses | | |
| Community Centre or Neighbourhood House | Conditional | |
| Golf Course or Driving Range | Conditional | |
| Library, in combination with Community Centre | Conditional | |
| Marina | Conditional | |
| Park or Playground | Conditional | |
| Stadium or Arena | Conditional | |
| Zoo or Botanical Garden | Conditional | |
| Dwelling Uses | | |
| Duplex | Outright | |
| Duplex with Secondary Suite | Conditional | 2.2.1, 2.2.2, 2.2.3 |
| Infill, in combination with the retention of a character house | Conditional | 2.2.1, 2.2.2 |
| Infill, existing as of October 17, 2023 | Conditional | |
| Laneway House | Conditional | 2.2.1, 2.2.2, 2.2.4 |
| Mixed-Use Residential Building | Conditional | 2.2.5 |
| Multiple Conversion Dwelling, resulting from the conversion of a character house | Conditional | 2.2.1, 2.2.2, 2.2.6 |

| Use | Approval | Use-Specific Regulations |
|--|-------------|---|
| Multiple Conversion Dwelling, existing as of October 17, 2023 | Conditional | |
| Multiple Dwelling, containing no more than 8 dwelling units | Conditional | 2.2.1, 2.2.2, 2.2.7, 2.2.8, 2.2.9, 2.2.10 |
| Principal Dwelling Unit with Lock-Off Unit | Conditional | 2.2.11 |
| Seniors Supportive or Assisted Housing | Conditional | |
| Single Detached House | Outright | |
| Single Detached House with Secondary Suite | Conditional | 2.2.1, 2.2.2 |
| Single Detached House in combination with another Single Detached House, existing as of October 17, 2023 | Conditional | |
| Institutional Uses | | |
| Ambulance Station | Conditional | |
| Child Day Care Facility | Conditional | |
| Church | Conditional | |
| Community Care Facility - Class A | Outright | 2.2.12 |
| Community Care Facility - Class B | Conditional | |
| Group Residence | Conditional | |
| Hospital | Conditional | |
| Public Authority Use, essential in this district | Conditional | |
| School - Elementary or Secondary | Conditional | |
| Social Service Centre | Conditional | |
| Office Uses | | |
| Temporary Sales Office | Conditional | |
| Parking Uses | | |
| Parking Area, ancillary to a principal use on an adjacent site | Conditional | |
| Retail Uses | | |
| Farmers' Market | Conditional | 2.2.13 |
| Neighbourhood Grocery Store | Conditional | |
| Public Bike Share | Conditional | |
| Service Uses | | |
| Bed and Breakfast Accommodation | Conditional | |
| Short Term Rental Accommodation | Conditional | |
| Utility and Communication Uses | | |
| Public Utility | Conditional | |

| Use | Approval | Use-Specific Regulations |
|--|-------------|-----------------------------|
| uncategorized | | |
| Accessory Buildings, customarily ancillary to any use listed in this section 2.1 | Outright | 2.2.14 |
| Accessory Buildings, customarily ancillary to any use listed in this section 2.1 and not permitted as an outright approval use | Conditional | |
| Accessory Uses, customarily ancillary to any outright approval use listed in this section 2.1 | Outright | 2.2.15 |
| Accessory Uses, customarily ancillary to any conditional approval use listed in this section 2.1 | Conditional | |
| Deposition or extraction of material, which alters the configuration of the land | Conditional | |

2.2 Use-Specific Regulations

- 2.2.1 A new multiple dwelling, duplex with secondary suite, single detached house with secondary suite, laneway house, infill in combination with the retention of a character house, or multiple conversion dwelling resulting from the conversion of a character house may only be permitted if:
 - (a) on a site less than 15.1 m in width, a minimum of 1 existing tree located in the front yard is retained or, where an existing tree in the front yard cannot be retained or where there are no existing trees in the front yard, a minimum of 1 tree is planted in the front yard; and
 - (b) on a site 15.1 m in width or wider, a minimum of 2 existing trees located in the front yard of the site are retained or, where an existing tree in the front yard cannot be retained or where there are no existing trees in the front yard, a minimum of 1 tree in the case where 1 existing tree could be retained, or 2 trees in the case where no trees could be retained or there were no existing trees, are planted in the front yard,

except that for a site without access to a lane, the Director of Planning may vary any requirement in this section **2.2.1**.

- 2.2.2 For the purposes of fulfilling the requirements of section **2.2.1** above:
 - (a) existing trees that are retained must have a trunk or stem the diameter of which, or 2 or more trunks or stems the combined diameter of the 2 or 3 largest trunks or stems of which, measured 1.4 m above the existing grade of the ground adjoining its base, is 20 cm or more; and
 - (b) for each tree that must be planted, any of the following may be planted:
 - (i) 1 tree as described in Part 1 of Schedule D of the Protection of Trees By-law,
 - (ii) 2 trees as described in Part 2 of Schedule D of the Protection of Trees By-law, or

- (iii) a tree or trees acceptable to the Director of Planning,
- except that in the case of a sloping site, 1 tree as described in Part 2 of Schedule D of the **Protection** of Trees By-law may be planted.
- 2.2.3 Duplex with secondary suite must have no more than 1 secondary suite for each dwelling unit.
- 2.2.4 Laneway house is regulated by **Section 11** of this by-law and sections **3** and **4** of this schedule do not apply.
- 2.2.5 The only non-dwelling use permitted in a mixed-use residential building is neighbourhood grocery store.
- 2.2.6 Multiple conversion dwelling resulting from the conversion of a character house, may be permitted if it contains no housekeeping or sleeping units.
- 2.2.7 Multiple dwelling containing 7 or 8 dwelling units is only permitted where all of the dwelling units are nonstratified and secured as residential rental tenure.
- 2.2.8 Multiple dwelling is only permitted on a site that:
 - (a) is a single lot on record in the Land Title Office prior to October 17, 2023;
 - (b) provides vehicular access from the rear of the site; and
 - (c) is not located partially or fully within a designated flood plain.
- 2.2.9 Multiple dwellings containing the number of dwelling units specified in the first column below must have a minimum number of dwelling units with 2 or more bedrooms according to the second or third column below:

| Number of dwelling units | Multiple dwellings where all of the dwelling units except a dwelling unit occupied by a registered owner are secured as residential rental tenure | All other multiple dwellings |
|---|---|------------------------------------|
| Multiple dwelling containing 3 dwelling units | 1 dwelling unit | 2 dwelling units |
| Multiple dwelling containing 4 dwelling units | 1 dwelling unit | 2 dwelling units |
| Multiple dwelling containing 5 dwelling units | 2 dwelling units | 3 dwelling units |
| Multiple dwelling containing 6 dwelling units | 2 dwelling units | 3 dwelling units |
| Multiple dwelling containing 7 dwelling units | 2 dwelling units | Not applicable |
| Multiple dwelling containing 8 dwelling units | 3 dwelling units | Not applicable |

2.2.10 For multiple dwelling, the Director of Planning may permit more than 1 principal building on a site, if the Director of Planning considers the intent of this schedule and all applicable Council policies and guidelines.

- 2.2.11 Principal dwelling unit with lock-off unit may be permitted only in:
 - (a) a duplex and there may be no more than 1 lock-off unit for each dwelling unit; and
 - (b) a duplex with secondary suite if there is only 1 secondary suite and only 1 lock-off unit, and the lock-off unit is in the dwelling unit without a secondary suite.
- 2.2.12 Community care facility class A is subject to the regulations, variations and relaxations that apply to single detached house.
- 2.2.13 Farmers' market may be permitted if the Director of Planning considers the appropriateness of the use with respect to compatibility with nearby sites, parking, traffic, noise, hours of operation, size of facility and pedestrian amenity.
- 2.2.14 Accessory buildings customarily ancillary to any use listed in section **2.1** of this schedule are permitted as an outright approval use if:
 - (a) no accessory building exceeds a building height of 4.6 m;
 - (b) all accessory buildings are located at least:
 - (i) 3.1 m from the ultimate centre line of any rear or flanking lane, and
 - (ii) 0.6 m from the ultimate rear property line; and
 - (c) the total floor area of all accessory buildings, measured to the extreme outer limits of the building, does not exceed 48 m².
- 2.2.15 Accessory parking spaces customarily ancillary to any outright approval use listed in section 2.1 of this schedule must comply with the provisions of section 2.2.14(b) above.

building Lane Distance from ultimate centre Distance from line of lane ultimate rear property line Accessory building R **Principal** building Street CI Centre line F Front yard Rear yard Property line

Side yard

Diagram: Building placement for accessory

3 DENSITY, FORM AND PLACEMENT REGULATIONS

This section contains density, form and placement regulations organized by use.

3.1 Multiple dwelling, containing no more than 8 dwelling units

Multiple dwelling containing no more than 8 dwelling units is subject to the following regulations.

3.1.1 Density and Floor Area

- 3.1.1.1 The maximum floor space ratio is 0.70, except that the Director of Planning may increase:
 - (a) the permitted floor space ratio to a maximum of 1.00 for multiple dwelling containing no more than 8 dwelling units where all of the dwelling units are secured as residential rental tenure, except that 1 dwelling unit may be occupied by a registered owner of the site;
 - (b) the permitted floor space ratio to a maximum of 1.00 for multiple dwelling containing no more than 6 dwelling units where at least 1 dwelling unit is developed as a below-market homeownership unit, if a partnering agreement between the City and the BC Housing Management Commission that establishes terms and conditions related to a below-market homeownership program has been entered into and is in effect; or
 - (c) the permitted floor area by 1 m² per amenity share or per affordable housing share provided to the City at no cost to the City, to a maximum floor space ratio of 1.00 for multiple dwelling containing no more than 6 dwelling units,

if the Director of Planning considers the intent of this schedule and all applicable Council policies and guidelines.

- 3.1.1.2 For the purposes of this schedule, below-market homeownership unit means a dwelling unit with:
 - (a) at least 2 bedrooms; and
 - (b) a floor area of not less than 90 m²,

that is subject to a registered agreement with the BC Housing Management Commission with terms that ensure the dwelling unit will be sold at an initial price of a minimum of 50% below fair market value to purchasers that meet income and other eligibility criteria as specified by the BC Housing Management Commission in consultation with the Director of Planning, and that is in compliance with a partnering agreement between the City and the BC Housing Management Commission.

3.1.1.3 Despite section 3.1.1.1(c) above, the maximum floor space ratio achievable as a result of the provision of amenity shares or affordable housing shares must otherwise comply in all respects with this schedule and this by-law.

3.1.2 Building Form and Placement

| | Regulations | R1-1 |
|---------|--|----------------------|
| 3.1.2.1 | Site area and site frontage for multiple dwelling containing 6 or more dwelling units: | |
| | (a) minimum site area | 557 m² |
| | (b) minimum site frontage | 15.1 m |
| 3.1.2.2 | Site area and site frontage for multiple dwelling containing 5 dwelling units: | |
| | (a) minimum site area | 464 m² |
| | (b) minimum site frontage | 13.4 m |
| 3.1.2.3 | Site area and site frontage for multiple dwelling containing 3 or 4 dwelling units: | |
| | (a) minimum site area | 306 m² |
| | (b) minimum site frontage | 10.0 m |
| | (c) maximum site area for multiple dwelling containing 3 dwelling units | 463 m² |
| | (d) maximum site frontage for multiple dwelling containing 3 dwelling units | 13.3 m |
| 3.1.2.4 | Minimum site depth for: | |
| | (a) buildings in a courtyard configuration | 33.5 m |
| | (b) all other buildings | 30.4 m |
| 3.1.2.5 | Maximum building height for: | |
| | (a) rear buildings | 8.5 m and 2 storeys |
| | (b) all other buildings | 11.5 m and 3 storeys |
| 3.1.2.6 | Minimum front yard depth | 4.9 m |
| 3.1.2.7 | Minimum side yard width | 1.2 m |
| 3.1.2.8 | Minimum rear yard depth for: | |
| | (a) buildings in a courtyard configuration | 0.9 m |

| | Regulations | R1-1 |
|----------|---|--------|
| | (b) all other buildings | 10.7 m |
| 3.1.2.9 | Maximum building depth | 19.8 m |
| 3.1.2.10 | Maximum building width | 17.4 m |
| 3.1.2.11 | Minimum separation between: | |
| | (a) buildings located on a site frontage | 2.4 m |
| | (b) rear buildings | 2.4 m |
| | (c) buildings located on a site frontage and rear buildings | 6.1 m |

Building Depth

3.1.2.12 For corner sites, the Director of Planning may increase the maximum building depth if the Director of Planning first considers the intent of this schedule and all applicable Council policies and guidelines.

Building Separation

3.1.2.13 Minimum separation between buildings must be measured from the closest portion of the exterior walls of any other building on the site.

Diagram: Multiple dwelling – courtyard configuration

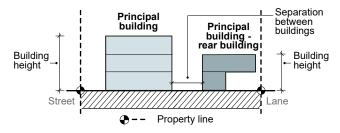


Diagram: Building placement for multiple dwelling in a courtyard configuration

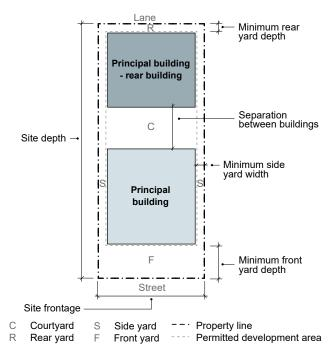


Diagram: Building placement for multiple dwelling on a smaller site frontage

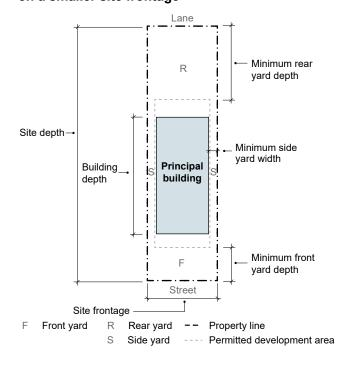
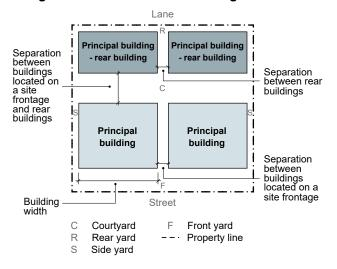


Diagram: Separation between buildings and building width for multiple dwelling in a courtyard configuration on a wider site frontage



3.2 Other Uses

All other uses not regulated by section 3.1 of this schedule are subject to the following regulations.

3.2.1 Density and Floor Area

- 3.2.1.1 The maximum floor space ratio is 0.60, except that for duplex and duplex with secondary suite, the maximum floor space ratio is 0.70.
- 3.2.1.2 Despite section **3.2.1.1** above, the Director of Planning may increase the permitted floor space ratio to a maximum of:
 - (a) 0.65 for single detached house and single detached house with secondary suite to facilitate an addition to a character house;
 - (b) 0.75 for multiple conversion dwelling to facilitate an addition to a character house; or
 - (c) 0.85 for infill in combination with the retention of a character house,

if the Director of Planning considers the intent of this schedule and all applicable Council policies and guidelines.

3.2.2 Building Form and Placement

| | Regulations | R1-1 |
|---------|--|----------------------|
| 3.2.2.1 | Minimum site area for duplex, duplex with secondary suite, single detached house, and single detached house with secondary suite | 306 m² |
| 3.2.2.2 | Minimum site frontage for duplex, duplex with secondary suite, single detached house, and single detached house with secondary suite | 7.3 m |
| 3.2.2.3 | Maximum building height | 11.5 m and 3 storeys |
| 3.2.2.4 | Minimum front yard depth | 4.9 m |
| 3.2.2.5 | Minimum side yard width | 1.2 m |
| 3.2.2.6 | Minimum rear yard depth | 10.7 m |
| 3.2.2.7 | Maximum site coverage for all buildings | 50% of the site area |
| 3.2.2.8 | Maximum area of impermeable materials | 75% of the site area |

Site Area and Site Frontage

3.2.2.9 The Director of Planning may reduce the minimum site area and minimum site frontage for a building containing a dwelling use if the Director of Planning is satisfied with the liveability of the dwelling units.

Building Height

3.2.2.10 Despite the maximum building height in section 3.2.2.3 above, the third storey must be a partial storey not exceeding 50% of the storey immediately below.

Side Yard

- 3.2.2.11 For a site frontage less than 10.1 m in width, the Director of Planning may reduce the minimum side yard width to 1.0 m.
- 3.2.2.12 For sites less than 7.3 m in width, the minimum side yard width will be reduced to permit the construction of a single detached house on an existing lot that was on record in the Land Title Office as of June 24, 2014, if the use was previously approved under issued development or building permits.

Site Coverage and Impermeability

- 3.2.2.13 Except where the principal use of the site is a parking area, the maximum site coverage for any portion of the site used as a parking area is 30%.
- 3.2.2.14 The Director of Planning may increase the maximum area of impermeable materials for non-dwelling uses if:
 - (a) there is a demonstrated need for increased paved or otherwise impermeable surface area to the satisfaction of the Director of Planning; and

Diagram: Building height

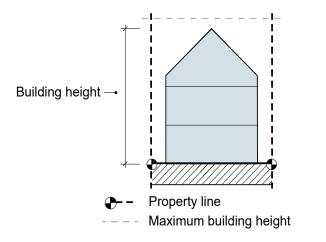
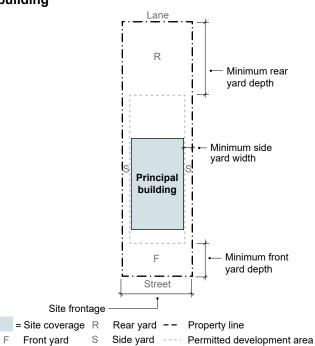


Diagram: Building placement for principal building



(b) the Director of Planning considers the intent of this schedule and all applicable Council policies and guidelines.

4 GENERAL REGULATIONS

All uses in this district are subject to the following regulations.

4.1 Amenity Shares and Affordable Housing Shares

- 4.1.1 For the purposes of this schedule, amenity has the meaning set out in **Schedule F: Affordable Housing Share and Amenity Share Cost Schedule** of this by-law.
- 4.1.2 For the purposes of this schedule, the cost of an amenity share or affordable housing share is the amount specified per m² in **Schedule F: Affordable Housing and Amenity Share Cost Schedule** of this by-law for the R1-1 zoning district.

4.2 Computation of Floor Area

- 4.2.1 Computation of floor area must include:
 - (a) all floors, including earthen floor, measured to the extreme outer limits of the building including accessory buildings;
 - (b) stairways, fire escapes, elevator shafts, and other features that the Director of Planning considers similar to the foregoing, measured by their gross cross-sectional areas and included in the measurements for each floor at which they are located; and
 - (c) where the distance from a floor to the floor above, or where there is no floor above, to the top of the roof joists, exceeds 3.7 m, an amount equal to the area of the floor below the excess height.
- 4.2.2 Computation of floor area must exclude:
 - (a) the floor area of a laneway house;
 - (b) for multiple dwelling, where floors are used for off-street parking or bicycle storage, those floors or portions thereof that are contained within an accessory building or a rear building, provided that:
 - (i) each parking space is open on at least 2 sides and does not exceed 7.3 m in length, and
 - (ii) bicycle storage to a maximum of 24 m²;
 - (c) for all other uses, where floors are used for off-street parking, loading and bicycle storage, those floors or portions thereof up to a maximum of 48 m², that are located in:
 - (i) an accessory building or a rear building,
 - (ii) a principal building where a site has no developed secondary access, or
 - (iii) a principal building on a corner site where the rear property line of a site adjoins, without the intervention of a lane, the side yard of a site in an R district,

provided that each parking space does not exceed 7.3 m in length;

- (d) for multiple dwelling, floors or portions thereof that are used for heating and mechanical equipment, or uses that the Director of Planning considers similar to the foregoing, up to a maximum of 3.7 m² per dwelling unit;
- (e) patios and roof decks, if the Director of Planning considers the impact on privacy and overlook;
- (f) balconies and decks, and any other appurtenances that the Director of Planning considers similar to the foregoing, provided that the total area of these exclusions does not exceed:
 - (i) 12% of the permitted floor area for multiple dwelling, and
 - (ii) 8% of the permitted floor area for all other uses;
- (g) entries, porches and verandahs, and covered porches above the first storey, if:
 - (i) they are open or protected by guards that do not exceed the required minimum height,
 - (ii) the total area of these exclusions, when combined with the balcony and deck exclusions under section **4.2.2(f)** above, does not exceed:
 - (A) 16% of the permitted floor area for multiple dwelling, or
 - (B) 13% of the permitted floor area for all other uses,
 - (iii) the depth of the total area being excluded for covered porches above the first storey does not exceed 1.8 m, and
 - (iv) the ceiling height, excluding roof structure, of the total area being excluded does not exceed 3.1 m measured from the entry, porch or verandah floor;
- (h) unconditioned floor areas with a ceiling height or height to the underside of joists of less than 2.0 m, located below the floors of entries, porches and verandahs complying with section 4.2.2(g) above, to which there is no access from the interior of the building;
- (i) areas of floors existing, proposed or as may be extended over open-to-below space located directly below sloping roof rafters or a sloping ceiling where the ceiling is directly attached to the underside of sloping roof rafters, and where the roof joists have a minimum 7:12 pitch and the related ceiling maintains the same pitch as the roof joists, if:
 - (i) the distance from the floor to any part of the roof rafters or ceiling is no higher than 2.3 m and no lower than 1.2 m, both measured vertically, and
 - (ii) the excluded floor area does not exceed 10% of the permitted total floor area,
 - and despite the definition of "partial storey" in Section 2 of this by-law, for the purposes of this schedule the maximum permitted floor area contained in a partial storey must not include floor area excluded in this section **4.2.2(i)**;
- (j) areas of undeveloped floors that are located:
 - (i) above the highest storey or partial storey, and to which there is no permanent means of access other than a hatch, or

- (ii) adjacent to a storey or partial storey with a ceiling height of less than 1.2 m;
- (k) floors located at or below finished grade with a ceiling height of less than 1.2 m;
- (I) despite section **4.2.1(b)** above, for multiple dwelling, where a dwelling unit is located above another dwelling unit in a multiple dwelling, an area of 7.5 m² per dwelling unit for an internal stairway that provides access to the upper dwelling unit and the area located immediately below the internal stairway; and
- (m) child day care facilities to a maximum floor area of 10% of the permitted floor area, if the Director of Planning is satisfied that there is a need for a child day care facility in the immediate neighbourhood.

4.3 Measurements

- 4.3.1 Where a building line has been established pursuant to section **8.1.2** of this by-law, such building line will be deemed to be the southerly boundary of any required rear yard on lands described in "Plan A" of Part III of **Schedule E** to this by-law, despite any dimension contained herein.
- 4.3.2 The maximum area of impermeable materials includes site coverage for all buildings.
- 4.3.3 For the purposes of section **3.1** of this schedule, building depth means the maximum distance from the front exterior wall to the rear exterior wall, except that balconies and entries, porches and verandahs that comply with **Section 10** of this by-law and sections **4.2.2(f)** and **4.2.2(g)** of this schedule may be excluded from the measurement of building depth.

4.4 External Design

- 4.4.1 No portion of the basement or cellar may project horizontally beyond the perimeter of the first storey, including entries, porches and verandahs.
- 4.4.2 The surface of the ground adjoining a building may be lowered only for the purpose of providing:
 - (a) a window well for a basement or a cellar, if the lowered surface does not extend more than 1.0 m from the surface of a wall;
 - (b) a sunken entrance for a basement, if:
 - (i) the portion of the building abutting the lowered surface faces either the front street or the rear property line,
 - (ii) the lowered surface does not extend more than 3.1 m into the required front or rear yard, measured from the street-facing wall and including stair runs or vertical change in grade between the basement and the existing grade, and
 - (iii) the sum of the widths of all lowered surfaces abutting the building is not greater than half the building width or 4.6 m, whichever is the lesser; or
 - (c) a sunken entrance for a cellar in buildings existing prior to June 23, 2020, if:

- (i) it complies with section 4.4.2(b) above, and
- (ii) the depth of the lowered surface does not exceed 1.8 m below the average finished grade,

except that the Director of Planning may vary the requirements of this section **4.4.2** if, in the opinion of the Director of Planning, the design meets the intent of the regulations for quality and durability of design and architectural expression.

- 4.4.3 Exterior windows in a secondary suite or lock-off unit must have a minimum total glazing area of:
 - (a) 10% of the total floor area of the room, in each of the kitchen, living room and dining room; and
 - (b) 5% of the total floor area of the room, in all other rooms, except bathrooms and laundry rooms.
- 4.4.4 For multiple dwelling, no exterior stairway can exceed the length of 2.4 m.
- 4.4.5 For multiple dwelling, a minimum area of 7.4 m² per dwelling unit must be provided in the form of balconies, decks, roof decks, patios, or other outdoor spaces to the satisfaction of the Director of Planning.

RR-1

District Schedule

1 INTENT AND OVERVIEW

1.1 Intent

The intent of this schedule is to permit triplexes and townhouses where all dwelling units are secured as residential rental tenure. Acoustic regulations in **Section 10** of this by-law apply to dwelling units close to arterial streets.

Without limitation, applicable Council policies and guidelines for consideration include the **Residential Rental Districts Schedules Design Guidelines**.

1.2 Overview

The table below provides an overview of outright and conditional approval uses in the RR-1 district, categorized by the minimum site area required, where applicable. Applicable density, form and placement regulations in section 3 of this schedule are cross-referenced in the third column.

| Minimum Site Area | Use | Density, Form and Placement Regulations |
|----------------------|--|---|
| 920 m² | 4-storey Townhouse, containing more than 8 dwelling units | 3.1 |
| 613 m ² | 3-storey Townhouse, containing more than 8 dwelling units | 3.1 |
| 465 m² | Townhouse, containing not less than 5 and not more than 8 dwelling units | 3.1 |
| 303 m² | Townhouse, containing 4 dwelling units | 3.1 |
| 303 111 | Triplex | 3.1 |

2 USE REGULATIONS

2.1 Outright and Conditional Approval Uses

All outright and conditional approval uses are subject to all other provisions of this by-law, including **Section 2**, **Section 10** and **Section 11**, and compliance with the regulations of this schedule including section **2.2**.

The uses identified in the table below as outright approval uses are permitted in this district and will be issued a permit.

The uses identified in the table below as conditional approval uses may be approved in this district by the Director of Planning or Development Permit Board, with or without conditions, if the Director of Planning or Development Permit Board considers:

- (a) the intent of this schedule and all applicable Council policies and guidelines; and
- (b) the submission of any advisory group, property owner or tenant.

Uses are listed under their general land use category. Applicable use-specific regulations in section 2.2 of this schedule are cross-referenced in the third column. Cross-references to applicable use-specific regulations are provided for information purposes only and do not form part of this by-law.

| Use | Approval | Use-Specific Regulations | |
|--|-------------|-----------------------------|--|
| Dwelling Uses | | | |
| Townhouse | Conditional | 2.2.1, 2.2.2, 2.2.3 | |
| Triplex | Conditional | 2.2.1, 2.2.2 | |
| uncategorized | | | |
| Accessory Buildings, customarily ancillary to any use listed in this section 2.1 | Conditional | 2.2.4 | |

2.2 Use-Specific Regulations

- 2.2.1 All dwelling units must be secured as residential rental tenure, except that 1 dwelling unit in a townhouse or triplex containing up to 8 units may be occupied by a registered owner of the site.
- 2.2.2 At least 35% of the dwelling units must have 2 or more bedrooms.
- 2.2.3 The Director of Planning may permit more than 1 principal building on a site if the Director of Planning considers the intent of this schedule and all applicable Council policies and guidelines.
- 2.2.4 Accessory buildings customarily ancillary to any use listed in section **2.1** of this schedule may be permitted if:
 - (a) no accessory building exceeds 3.7 m in building height; and
 - (b) all accessory buildings are located at least 0.6 m from the ultimate rear property line.

3 DENSITY, FORM AND PLACEMENT REGULATIONS

This section contains density, form and placement regulations organized by use.

3.1 All Uses

All uses in this district are subject to the following regulations.

3.1.1 Density and Floor Area

- 3.1.1.1 The maximum floor space ratio is:
 - (a) 1.45 for 4-storey townhouse containing more than 8 dwelling units;
 - (b) 1.20 for 3-storey townhouse containing more than 8 dwelling units;
 - (c) 1.00 for townhouse containing not less than 5 and not more than 8 dwelling units; and
 - (d) 1.00 for townhouse containing 4 dwelling units or triplex.

3.1.2 Building Form and Placement

| | Regulations | RR-1 |
|---------|---|----------|
| 3.1.2.1 | Minimum site area for: | |
| | (a) 4-storey townhouse containing more than 8 dwelling units | 920 m² |
| | (b) 3-storey townhouse containing more than 8 dwelling units | 613 m² |
| | (c) townhouse containing not less than 5 and not more than 8 dwelling units | 465 m² |
| | (d) townhouse containing 4 dwelling units or triplex | 303 m² |
| 3.1.2.2 | Maximum site area for: | |
| | (a) 4-storey townhouse containing more than 8 dwelling units | 1,500 m² |
| | (b) 3-storey townhouse containing more than 8 dwelling units | 1,500 m² |
| 3.1.2.3 | Minimum site frontage for: | |
| | (a) 4-storey townhouse containing more than 8 dwelling units | 30.1 m |
| | (b) 3-storey townhouse containing more than 8 dwelling units | 20.1 m |

| | Regulations | RR-1 |
|----------|---|----------------------|
| | (c) townhouse containing not less than 5 and not more than 8 dwelling units | 15.2 m |
| | (d) townhouse containing 4 dwelling units or triplex | 10.0 m |
| 3.1.2.4 | Maximum site frontage for: | |
| | (a) 4-storey townhouse containing more than 8 dwelling units | 40.2 m |
| | (b) 3-storey townhouse containing more than 8 dwelling units | 40.2 m |
| 3.1.2.5 | Maximum building height for: | |
| | (a) 4-storey townhouse containing more than 8 dwelling units other than a rear building | 13.7 m and 4 storeys |
| | (b) all other dwelling uses other than a rear building | 11.5 m and 3 storeys |
| | (c) a rear building | 10.7 m and 3 storeys |
| 3.1.2.6 | Minimum front yard depth | 3.7 m |
| 3.1.2.7 | Minimum side yard width | 1.2 m |
| 3.1.2.8 | Minimum rear yard depth | 3.1 m |
| 3.1.2.9 | Maximum building depth for townhouse containing not more than 8 dwelling units | 19.8 m |
| 3.1.2.10 | Minimum separation between: | |
| | (a) buildings located on a site frontage | 3.1 m |
| | (b) rear buildings | 3.1 m |
| | (c) buildings located on a site frontage and rear buildings | 7.3 m |
| | (d) a building facing a flanking street and any other townhouse building | 4.6 m |

Building Height and Floor-to-Floor Height

- 3.1.2.11 Despite the maximum building height in section **3.1.2.5(a)** above, the fourth storey must be a partial storey not exceeding 60% of the storey immediately below.
- 3.1.2.12 Despite the maximum building height in section **3.1.2.5(c)** above, the third storey must be a partial storey not exceeding 60% of the storey immediately below.

- 3.1.2.13 The maximum floor-to-floor height is 3.1 m.
- 3.1.2.14 The Director of Planning may increase the maximum building height and floor-to-floor height if the Director of Planning considers the intent of this schedule and all applicable Council policies and guidelines.

Side Yard

- 3.1.2.15 Despite the minimum side yard width in section 3.1.2.7 above, on a corner site, the front yard regulations in section 3.1.2.6 above apply to the exterior side yard.
- 3.1.2.16 The Director of Planning may decrease the minimum side yard width if the Director of Planning considers the intent of this schedule and all applicable Council policies and guidelines.

Building Separation

- 3.1.2.17 Minimum separation between buildings must be measured from the closest portion of the exterior walls of any other building on the site.
- 3.1.2.18 Despite the minimum building separation in section 3.1.2.10(c) above, where an entrance located at or above 1.5 m of grade, or more than 0.6 m below grade, is connected to grade by stairs that project into a courtyard, the separation between buildings must be at least 9.1 m.

Diagram: Building placement for a corner site - courtyard configuration

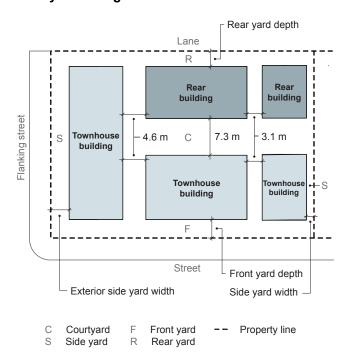
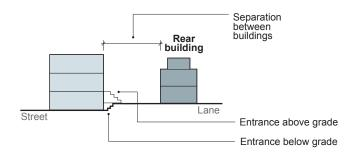


Diagram: Minimum separation between buildings projecting into a courtyard



3.1.2.19 The Director of Planning may decrease the minimum separation between buildings if the Director of Planning considers the intent of this schedule and all applicable Council policies and guidelines.

Discretion to Vary Other Regulations

- 3.1.2.20 If the Director of Planning considers the intent of this schedule and all applicable Council policies and guidelines, the Director of Planning may vary:
 - (a) the minimum and maximum site area;
 - (b) the minimum and maximum site frontage;

- (c) the minimum front yard depth;
- (d) the minimum rear yard depth; and
- (e) the maximum building depth.

4 GENERAL REGULATIONS

All uses in this district are subject to the following regulations.

4.1 Computation of Floor Area

4.1.1 Computation of floor area must include:

- (a) all floors, including earthen floor, measured to the extreme outer limits of the building including accessory buildings; and
- (b) stairways, fire escapes, elevator shafts, and other features that the Director of Planning considers similar to the foregoing, measured by their gross cross-sectional areas and included in the measurements for each floor at which they are located.

4.1.2 Computation of floor area must exclude:

- balconies, decks, exterior passageways for townhouse access, and any other appurtenances that the
 Director of Planning considers similar to the foregoing, provided that the total area of these exclusions
 does not exceed 12% of the permitted floor area;
- (b) patios and roof decks, if the Director of Planning considers the impact on privacy and overlook;
- (c) off-street parking and loading located at or below base surface, provided that the maximum exclusion for a parking space does not exceed 7.3 m in length;
- (d) bicycle storage located in a principal building or an accessory building;
- (e) heating and mechanical equipment, or uses that the Director of Planning considers similar to the foregoing;
- (f) areas of undeveloped floors that are located:
 - (i) above the highest storey or partial storey and to which there is no permanent means of access other than a hatch, or
 - (ii) adjacent to a storey or partial storey with a ceiling height of less than 1.2 m;
- (g) floors located at or below finished grade with a ceiling height of less than 1.2 m;
- (h) entries, porches and verandahs, if:
 - the side facing the street, rear property line or courtyard is open or protected by guards that do not exceed the required minimum height,
 - (ii) the total excluded area, when combined with the balcony and deck exclusions under section **4.1.2(a)** above, does not exceed 16% of the permitted floor area, and
 - (iii) the ceiling height, excluding roof structures, of the total area being excluded does not exceed 3.1 m measured from the entry, porch or verandah floor;

- (i) all residential storage area above or below base surface, except that if residential storage area above base surface exceeds 3.7 m² per dwelling unit, there will be no exclusion for any of the residential storage area above base surface for that unit; and
- (j) amenity areas, including recreation facilities and meeting rooms, accessory to a dwelling use, to a maximum area of 10% of the total permitted floor area.

4.2 Yards: Projections

- 4.2.1 No portion of underground parking is permitted to project into any required yard except for an access ramp, except that the Director of Planning may vary this requirement if the Director of Planning considers the intent of this schedule and all applicable Council policies and guidelines.
- 4.2.2 Entries, porches and verandahs complying with section **4.1.2(h)** of this schedule may project up to 1.8 m into the required rear yard.

4.3 Building Depth: Measurement

4.3.1 Building depth means the distance from the front exterior wall measured in a straight line to a point directly opposite on the rear exterior wall, except that balconies and entries, porches and verandahs that comply with section 10.8 of this by-law and section 4.2.2 of this schedule may be excluded from the measurement of building depth.

4.4 Horizontal Angle of Daylight

- 4.4.1 Each habitable room must have at least 1 window on an exterior wall of a building.
- 4.4.2 For the purposes of section **4.4.1** above, habitable room means any room except a bathroom or kitchen.
- 4.4.3 Each exterior window must be located so that a plane or planes extending from the window and formed by an angle of 50 degrees, or 2 angles with a sum of 70 degrees, will encounter no obstruction over a distance of 24.0 m.
- 4.4.4 The plane or planes referred to in section **4.4.3** above must be measured horizontally from the centre of the bottom of each window.
- 4.4.5 An obstruction referred to in section 4.4.3 above means:
 - (a) any part of the same building excluding permitted projections; or
 - (b) the largest building permitted on any adjoining site.
- 4.4.6 The Director of Planning may vary the horizontal angle of daylight requirement if:
 - (a) the Director of Planning considers the intent of this schedule and all applicable Council policies and guidelines; and

(b) the minimum distance of unobstructed view is at least 2.4 m.

4.5 External Design

- 4.5.1 The following features are permitted in the courtyard:
 - (a) the features permitted in section 10.8 of this by-law, except balconies; and
 - (b) entries, porches and verandahs complying with section 4.1.2(h) of this schedule.
- 4.5.2 The minimum width of a dwelling unit in a townhouse must be at least 4.2 m, measured between finished wall surfaces.
- 4.5.3 The Director of Planning may vary the requirements of this section **4.5** if the Director of Planning considers the intent of this schedule and all applicable Council policies and guidelines.

RR-2A, RR-2B and RR-2C

Districts Schedule

1 INTENT AND OVERVIEW

1.1 Intent

The intent of this schedule is to permit apartments where all dwelling units are secured as residential rental tenure as follows:

- in the RR-2A district, up to 4 storeys;
- · in the RR-2B district, up to 5 storeys; and
- in the RR-2C district, up to 6 storeys if a minimum of 20% of the floor area is secured as below-market rental dwelling units.

On sites of sufficient depth, 3-storey townhouses may be permitted in combination with an apartment if townhouses are located at the rear of the site. Acoustic regulations in **Section 10** of this by-law apply to dwelling units close to arterial streets.

Without limitation, applicable Council policies and guidelines for consideration include the **Residential Rental Districts Schedules Design Guidelines**.

1.2 Overview

The table below provides an overview of outright and conditional approval uses in the RR-2A, RR-2B and RR-2C districts, categorized by the minimum site area required, where applicable. Applicable density, form and placement regulations in section 3 of this schedule are cross-referenced in the third column.

| Minimum Site Area | Use | Density, Form and Placement Regulations |
|----------------------|---|---|
| 920 m² | Apartment, up to 6 storeys in the RR-2C district | 3.1 |
| 920 111- | Apartment in combination with Townhouse in the RR-2C district | 3.1 |

| Minimum Site Area | Use | Density, Form and Placement Regulations |
|----------------------|--|---|
| | Apartment, up to 5 storeys in the RR-2B district | 3.1 |
| 613 m ² | Apartment, up to 4 storeys in the RR-2A district | 3.1 |
| 013111 | Apartment in combination with Townhouse in the RR-2A and RR-2B districts | 3.1 |

2 USE REGULATIONS

2.1 Outright and Conditional Approval Uses

All outright and conditional approval uses are subject to all other provisions of this by-law, including **Section 2**, **Section 10** and **Section 11**, and compliance with the regulations of this schedule including section **2.2**.

The uses identified in the table below as outright approval uses are permitted in these districts and will be issued a permit.

The uses identified in the table below as conditional approval uses may be approved in these districts by the Director of Planning or Development Permit Board, with or without conditions, if the Director of Planning or Development Permit Board considers:

- (a) the intent of this schedule and all applicable Council policies and guidelines; and
- (b) the submission of any advisory group, property owner or tenant.

Uses are listed under their general land use category. Applicable use-specific regulations in section 2.2 of this schedule are cross-referenced in the third column. Cross-references to applicable use-specific regulations are provided for information purposes only and do not form part of this by-law.

| Use | Approval | Use-Specific Regulations |
|--|-------------|---|
| Dwelling Uses | | |
| Apartment | Conditional | 2.2.1, 2.2.2, 2.2.3, 2.2.4 |
| Townhouse | Conditional | 2.2.1, 2.2.2, 2.2.3, 2.2.4, 2.2.5 |
| uncategorized | | |
| Accessory Buildings, customarily ancillary to any use listed in this section 2.1 | Conditional | 2.2.6 |

2.2 Use-Specific Regulations

- 2.2.1 All dwelling units must be secured as residential rental tenure.
- 2.2.2 At least 35% of the dwelling units must have 2 or more bedrooms.
- 2.2.3 In the RR-2C district, a minimum of 20% of the floor area must be secured as below-market rental dwelling units which, for the purposes of this schedule, means dwelling units where:
 - (a) the maximum starting rents and rents at unit turnover are at least 10% less than the average rents for all private rental apartment units, city-wide as published by the Canada Mortgage and Housing Corporation in the Rental Market Report in the previous calendar year; and
 - (b) the starting rent and turnover rent requirements are secured through a housing agreement.
- 2.2.4 The Director of Planning may permit more than 1 principal building on a site if the Director of Planning considers the intent of this schedule and all applicable Council policies and guidelines.
- 2.2.5 Townhouse is only permitted in combination with apartment and must be located at the rear of the site.
- 2.2.6 Accessory buildings customarily ancillary to any use listed in section **2.1** of this schedule may be permitted if
 - (a) no accessory building exceeds 3.7 m in building height; and
 - (b) all accessory buildings are located at least 0.6 m from the ultimate rear property line.

3 DENSITY, FORM AND PLACEMENT REGULATIONS

This section contains density, form and placement regulations organized by use.

3.1 All Uses

All uses in these districts are subject to the following regulations.

3.1.1 Density and Floor Area

- 3.1.1.1 The maximum floor space ratio is:
 - (a) 1.75 in the RR-2A district;
 - (b) 2.20 in the RR-2B district; and
 - (c) 2.40 in the RR-2C district.
- 3.1.1.2 Despite section **3.1.1.1** above, the Director of Planning may increase the permitted floor space ratio to a maximum of 2.00 in the RR-2A district, 2.40 in the RR-2B district, and 2.70 in the RR-2C district, if:
 - (a) the site depth does not exceed 33.5 m; or
 - (b) the site is a corner site that:
 - (i) adjoins a lane at the rear or is a double-fronting site,
 - (ii) has a minimum site frontage of 40.2 m, and
 - (iii) has a minimum site area of 1,470 m²,

and if the Director of Planning considers the intent of this schedule and all applicable Council policies and guidelines.

- 3.1.1.3 Despite sections **3.1.1.1** and **3.1.1.2** above, the Director of Planning may increase the permitted floor space ratio in the RR-2C district for social housing to:
 - (a) a maximum of 2.70; or
 - (b) a maximum of 3.00 for a corner site that:
 - (i) adjoins a lane at the rear or is a double-fronting site,
 - (ii) has a minimum site frontage of 40.2 m, and
 - (iii) has a minimum site area of 1,470 m²,

if the Director of Planning considers the intent of this schedule and all applicable Council policies and guidelines.

3.1.2 Building Form and Placement

| | Regulations | RR-2A | RR-2B | RR-2C |
|----------|---|-------------------------|-------------------------|-------------------------|
| 3.1.2.1 | Minimum site area | 613 m² | 613 m² | 920 m² |
| 3.1.2.2 | Minimum site frontage | 20.1 m | 20.1 m | 30.1 m |
| 3.1.2.3 | Maximum site frontage for: | <u>'</u> | | |
| | (a) a corner site | 45.7 m | no maximum | no maximum |
| | (b) all sites other than a corner site | 30.5 m | no maximum | no maximum |
| 3.1.2.4 | Minimum site depth for: | | | |
| | (a) apartment | | 30.5 m | |
| | (b) apartment in combination with townhouse | e 41.1 m | | |
| 3.1.2.5 | Maximum building height for: | | | |
| | (a) apartment | 13.7 m and 4 storeys | 16.8 m and 5 storeys | 19.8 m and 6 storeys |
| | (b) townhouse | | 10.7 m and 3 storeys | 3 |
| 3.1.2.6 | Minimum front yard depth | | 3.7 m | |
| 3.1.2.7 | Minimum side yard width | 1.8 m | 2.4 m | 2.4 m |
| 3.1.2.8 | Minimum rear yard depth for: | | | |
| | (a) apartment | | 7.6 m | |
| | (b) apartment in combination with townhouse | e 3.1 m | | |
| 3.1.2.9 | Minimum setback of all exterior walls of the sixth storey from the exterior face of the wall of the storey below, for apartment | 2.4 m | | |
| 3.1.2.10 | Maximum building depth for apartment | 22.8 m | | |
| 3.1.2.11 | Maximum building width | 45.7 m | | |

| | Regulations | RR-2A | RR-2B | RR-2C |
|----------|--|-------|-------|-------|
| 3.1.2.12 | Minimum separation between: | | | |
| | (a) apartment buildings located on a site frontage | | 7.3 m | |
| | (b) apartment and townhouse buildings | | 7.3 m | |
| | (c) townhouse buildings | | 3.1 m | |

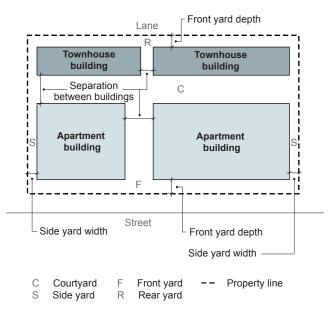
Building Height and Floor-to-Floor Height

- 3.1.2.13 Despite the maximum building height in section 3.1.2.5(b) above, the third storey of a townhouse must be a partial storey not exceeding 60% of the storey immediately below.
- 3.1.2.14 The maximum floor-to-floor height is 3.1 m.
- 3.1.2.15 The Director of Planning may increase the maximum building height and floor-to-floor height if the Director of Planning considers the intent of this schedule and all applicable Council policies and guidelines.

Side Yard

3.1.2.16 Despite the minimum side yard width in section 3.1.2.7 above, in the case of a corner site, the front yard regulations in section3.1.2.6 above apply to the exterior side yard.

Diagram: Building placement - courtyard configuration



3.1.2.17 The Director of Planning may decrease the minimum side yard width if the Director of Planning considers the intent of this schedule and all applicable Council policies and guidelines.

Rear Yard

- 3.1.2.18 Despite the minimum rear yard depth in section 3.1.2.8(a) above, in the case of an apartment on a corner site, the minimum depth of the rear yard may be decreased to 4.6 m, if the portion of the building for which the rear yard is decreased:
 - (a) is located a minimum distance of 15.3 m from an adjoining site with or without the intervention of a lane, measured from the side property line; and
 - (b) does not exceed 22.8 m in width.

3.1.2.19 The Director of Planning may decrease the minimum rear yard depth if the Director of Planning considers the intent of this schedule and all applicable Council policies and guidelines.

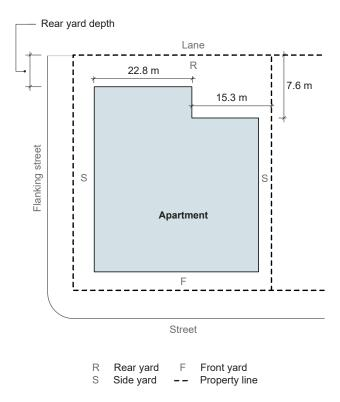
Setback

- 3.1.2.20 The minimum setback of all exterior walls in section 3.1.2.9 above is not required if dwelling units are secured as social housing.
- 3.1.2.21 The Director of Planning may decrease the minimum setback of all exterior walls if the Director of Planning considers the intent of this schedule and all applicable Council policies and guidelines.

Building Separation

3.1.2.22 Minimum separation between buildings in section 3.1.2.12(a) above must be measured from the closest portion of the exterior side wall of any other apartment on the site.

Diagram: Decreased minimum rear yard depth for apartment on a corner site



- 3.1.2.23 Minimum separation between buildings in sections 3.1.2.12(b) and 3.1.2.12(c) above must be measured from the closest portion of the exterior walls of the buildings.
- 3.1.2.24 The Director of Planning may decrease the minimum separation between buildings if the Director of Planning considers the intent of this schedule and all applicable Council policies and guidelines.

Discretion to Vary Other Regulations

- 3.1.2.25 If the Director of Planning considers the intent of this schedule and all applicable Council policies and guidelines, the Director of Planning may vary:
 - (a) the minimum site area;
 - (b) the minimum and maximum site frontage;
 - (c) the minimum site depth;
 - (d) the minimum front yard depth;
 - (e) the maximum building depth; and
 - (f) the maximum building width.

4 GENERAL REGULATIONS

All uses in these districts are subject to the following regulations.

4.1 Computation of Floor Area

4.1.1 Computation of floor area must include:

- (a) all floors, including earthen floor, measured to the extreme outer limits of the building including accessory buildings; and
- (b) stairways, fire escapes, elevator shafts, and other features that the Director of Planning considers similar to the foregoing, measured by their gross cross-sectional areas and included in the measurements for each floor at which they are located.

4.1.2 Computation of floor area must exclude:

- balconies, decks, exterior passageways for townhouse access, and any other appurtenances that the
 Director of Planning considers similar to the foregoing, provided that the total area of these exclusions
 does not exceed 12% of the permitted floor area;
- (b) patios and roof decks, if the Director of Planning considers the impact on privacy and overlook;
- (c) off-street parking and loading located at or below base surface, provided that the maximum exclusion for a parking space does not exceed 7.3 m in length;
- (d) bicycle storage located in a principal building or an accessory building;
- (e) heating and mechanical equipment, or uses that the Director of Planning considers similar to the foregoing;
- (f) areas of undeveloped floors that are located:
 - (i) above the highest storey or partial storey and to which there is no permanent means of access other than a hatch, or
 - (ii) adjacent to a storey or partial storey with a ceiling height of less than 1.2 m;
- (g) floors located at or below finished grade with a ceiling height of less than 1.2 m;
- (h) entries, porches and verandahs, if:
 - the side facing the street, rear property line or courtyard is open or protected by guards that do not exceed the required minimum height,
 - (ii) the total excluded area, when combined with the balcony and deck exclusions under section **4.1.2(a)** above, does not exceed 16% of the permitted floor area, and
 - (iii) the ceiling height, excluding roof structures, of the total area being excluded does not exceed 3.1 m measured from the entry, porch or verandah floor;

- (i) all residential storage area above or below base surface, except that if residential storage area above base surface exceeds 3.7 m² per dwelling unit, there will be no exclusion for any of the residential storage area above base surface for that unit; and
- (j) amenity areas, including recreation facilities and meeting rooms, accessory to a dwelling use, to a maximum area of 10% of the total permitted floor area.

4.2 Yards: Projections

- 4.2.1 No portion of underground parking is permitted to project into any required yard except for an access ramp, except that the Director of Planning may vary this requirement if the Director of Planning considers the intent of this schedule and all applicable Council policies and guidelines.
- 4.2.2 Entries, porches and verandahs complying with section **4.1.2(h)** of this schedule may project up to 1.8 m into the required rear yard.

4.3 Building Depth: Measurement

4.3.1 Building depth means the distance from the front exterior wall measured in a straight line to a point directly opposite on the rear exterior wall, except that balconies and entries, porches and verandahs that comply with section 10.8 of this by-law and section 4.2.2 of this schedule may be excluded from the measurement of building depth.

4.4 Horizontal Angle of Daylight

- 4.4.1 Each habitable room must have at least 1 window on an exterior wall of a building.
- 4.4.2 For the purposes of section **4.4.1** above, habitable room means any room except a bathroom or kitchen.
- 4.4.3 Each exterior window must be located so that a plane or planes extending from the window and formed by an angle of 50 degrees, or 2 angles with a sum of 70 degrees, will encounter no obstruction over a distance of 24.0 m.
- 4.4.4 The plane or planes referred to in section **4.4.3** above must be measured horizontally from the centre of the bottom of each window.
- 4.4.5 An obstruction referred to in section 4.4.3 above means:
 - (a) any part of the same building excluding permitted projections; or
 - (b) the largest building permitted on any adjoining site.
- 4.4.6 The Director of Planning may vary the horizontal angle of daylight requirement if:
 - (a) the Director of Planning considers the intent of this schedule and all applicable Council policies and guidelines; and

(b) the minimum distance of unobstructed view is at least 2.4 m.

4.5 External Design

- 4.5.1 The following features are permitted in the courtyard:
 - (a) the features permitted in section 10.8 of this by-law, except balconies; and
 - (b) entries, porches and verandahs complying with section 4.1.2(h) of this schedule.
- 4.5.2 The minimum width of a dwelling unit in a townhouse is 4.2 m, measured between finished wall surfaces.
- 4.5.3 The Director of Planning may vary the requirements of this section **4.5** if the Director of Planning considers the intent of this schedule and all applicable Council policies and guidelines.

RR-3A and RR-3B

Districts Schedule

1 INTENT AND OVERVIEW

1.1 Intent

The intent of this schedule is to permit mixed-use residential buildings where all dwelling units are secured as residential rental tenure. In the RR-3A district, developments are permitted up to 4 storeys. In the RR-3B district, developments are permitted up to 6 storeys if a minimum of 20% of the residential floor area is secured as below-market rental dwelling units. Acoustic regulations in **Section 10** of this by-law apply to dwelling units close to arterial streets.

Without limitation, applicable Council policies and guidelines for consideration include the **Residential Rental Districts Schedules Design Guidelines**.

1.2 Overview

The table below provides an overview of outright and conditional approval uses in the RR-3A and RR-3B districts, categorized by the minimum site area required, where applicable. Applicable density, form and placement regulations in section 3 of this schedule are cross-referenced in the third column.

| Minimum Site Area | Use | Density, Form and Placement Regulations |
|----------------------|--------------------------------|---|
| 920 m² | Mixed-Use Residential Building | 3.1 |

2 USE REGULATIONS

2.1 Outright and Conditional Approval Uses

All outright and conditional approval uses are subject to all other provisions of this by-law, including **Section 2**, **Section 10** and **Section 11**, and compliance with the regulations of this schedule including section **2.2**.

The uses identified in the table below as outright approval uses are permitted in these districts and will be issued a permit.

The uses identified in the table below as conditional approval uses may be approved in these districts by the Director of Planning or Development Permit Board, with or without conditions, if the Director of Planning or Development Permit Board considers:

- (a) the intent of this schedule and all applicable Council policies and guidelines; and
- (b) the submission of any advisory group, property owner or tenant.

Uses are listed under their general land use category. Applicable use-specific regulations in section 2.2 of this schedule are cross-referenced in the third column. Cross-references to applicable use-specific regulations are provided for information purposes only and do not form part of this by-law.

| Use | Approval | Use-Specific Regulations | | |
|---|-------------|--|--|--|
| Dwelling Uses | | | | |
| Mixed-Use Residential Building | Conditional | 2.2.1, 2.2.2, 2.2.3, 2.2.4, 2.2.5, 2.2.6, 2.2.7 | | |
| uncategorized | | | | |
| Accessory Uses, customarily ancillary to any use listed in this section 2.1 | Conditional | | | |

2.2 Use-Specific Regulations

- 2.2.1 All dwelling units must be secured as residential rental tenure.
- 2.2.2 The only non-dwelling uses permitted in a mixed-use residential building are:
 - (a) cultural and recreational uses;
 - (b) institutional uses;
 - (c) office uses;
 - (d) retail uses;
 - (e) service uses; or
 - (f) any other use that the Director of Planning considers comparable in nature to the uses listed in this section 2.2.2, having regard to the intent of this schedule.
- 2.2.3 At least 35% of the dwelling units must have 2 or more bedrooms.
- 2.2.4 In a mixed-use residential building, dwelling uses are not permitted within a depth of 10.7 m from the front wall of the first storey of a building, extending across the full width of the building, except for entrances to the portion containing dwelling uses.

- 2.2.5 In the RR-3A district, the second storey and above, measured from the front property line, is limited to dwelling uses only.
- 2.2.6 In the RR-3B district, the third storey and above, measured from the front property line, is limited to dwelling uses only.
- 2.2.7 In the the RR-3B district, a minimum of 20% of the residential floor area must be secured as below-market rental dwelling units which, for the purposes of this schedule, means dwelling units where:
 - (a) the maximum starting rents and rents at unit turnover are at least 20% less than the average rents for all private rental apartment units, city-wide as published by the Canada Mortgage and Housing Corporation in the Rental Market Report in the previous calendar year; and
 - (b) the starting rent and turnover rent requirements are secured through a housing agreement.

3 DENSITY, FORM AND PLACEMENT REGULATIONS

This section contains density, form and placement regulations organized by use.

3.1 All Uses

All uses in these districts are subject to the following regulations.

3.1.1 Density and Floor Area

- 3.1.1.1 The maximum floor space ratio is:
 - (a) 2.40 in the RR-3A district; and
 - (b) 3.40 in the RR-3B district,

except that the floor space ratio for non-dwelling uses must be at least 0.35.

- 3.1.1.2 Despite section **3.1.1.1** above, the Director of Planning may increase the permitted floor space ratio to a maximum of 2.50 in the RR-3A district and 3.50 in the RR-3B district, if the site is a corner site that:
 - (a) adjoins a lane at the rear or is a double-fronting site;
 - (b) has a minimum site frontage of 40.2 m; and
 - (c) has a minimum site area of 1,470 m²,

and if the Director of Planning first considers the intent of this schedule and all applicable Council policies and guidelines.

3.1.2 Building Form and Placement

| | Regulations | RR-3A | RR-3B | |
|---|--|-------------------------|-------------------------|--|
| 3.1.2.1 | 3.1.2.1 Minimum site area | | 920 m² | |
| 3.1.2.2 | Minimum site frontage | 30. | 1 m | |
| 3.1.2.3 | Maximum building height | 15.3 m and 4 storeys | 22.0 m and 6 storeys | |
| 3.1.2.4 Minimum front yard depth | | 2.5 | i m | |
| 3.1.2.5 Minimum side yard width for a side yard that: | | | | |
| | (a) adjoins the side yard of a site located in an R district, without the intervention of a lane | | m | |
| | (b) does not adjoin the side yard of a site located in an R district | | quired | |

| | Regulations | RR-3A | RR-3B |
|------------------------------------|---|----------------|-------|
| 3.1.2.6 | Minimum rear yard depth for portions of a building not containing dwelling uses, with a building height less than 6.1 m | 1.5 m | |
| 3.1.2.7 | Minimum rear setback for portions of a building: | | |
| | (a) not containing dwelling uses, and with a building height of6.1 m or more | 6.1 m | |
| (b) containing dwelling uses 6.1 m | | l m | |
| 3.1.2.8 | Minimum setback of all exterior walls of the 6th storey from the exterior face of the wall of the storey below | not applicable | 2.4 m |

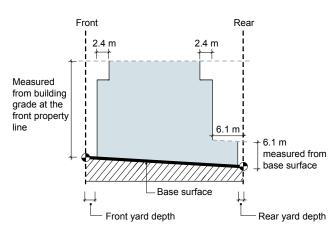
Building Height and Floor-to-Floor Height

- 3.1.2.9 The maximum height of a building is measured from a plane formed by lines extending horizontally back from the officially established building grades at the front property line.
- 3.1.2.10 Despite the maximum building height in sections 3.1.2.3 and 3.1.2.9 above, portions of a building located within 6.1 m of the ultimate rear property line must not exceed 6.1 m in building height measured from base surface, except for portions of a building where the rear yard may be decreased under section 3.1.2.16 below.
- 3.1.2.11 The minimum floor-to-floor height is 5.2 m for non-dwelling uses.
- 3.1.2.12 The Director of Planning may increase the maximum building height and decrease the minimum floor-to-floor height if the Director of Planning considers the intent of this schedule and all applicable Council policies and guidelines.

Side Yard

3.1.2.13 Despite the minimum side yard width in section 3.1.2.5 above, in the case of a corner site, the front yard regulations in section
3.1.2.4 above and section 3.1.2.19(c) below, apply to the exterior side yard.

Diagram: Maximum building height for a 6-storey building in RR-3B



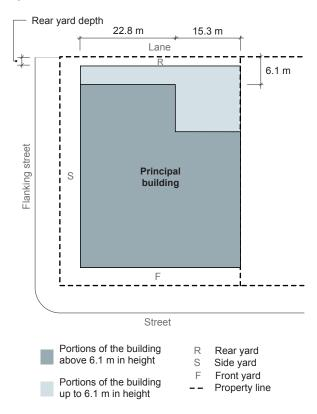
♣ - - Property line---- Maximum building height

3.1.2.14 The Director of Planning may decrease the minimum side yard width if the Director of Planning considers the intent of this schedule and all applicable Council policies and guidelines.

Rear Yard and Rear Setback

- 3.1.2.15 Despite the minimum rear yard depth in section 3.1.2.6 above, in the case of a corner site where the rear of the site adjoins with the side yard of a site located in an R district, without the intervention of a lane, the minimum depth of the rear yard must be 3.1 m.
- 3.1.2.16 Despite the minimum rear setback in section 3.1.2.7 above, in the case of a corner site, for portions of a building above 6.1 m in height, the rear setback may be decreased to a minimum depth of 4.6 m if the portion of the building for which the rear setback is decreased:
 - (a) is located a minimum distance of 15.3 m from an adjoining site; and
 - (b) does not exceed 22.8 m in width.

Diagram: Decreased minimum rear yard requirements on a corner site

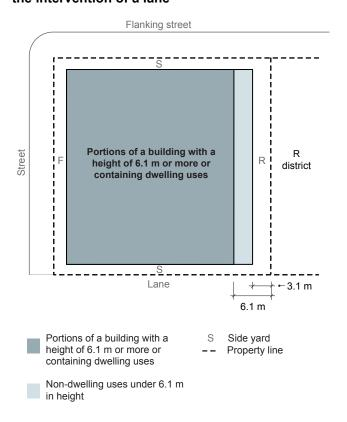


- 3.1.2.17 Despite the minimum rear setback in section 3.1.2.7(b) above, roof decks may project into the setback.
- 3.1.2.18 The Director of Planning may decrease the minimum rear yard depth or rear setback if the Director of Planning considers the intent of this schedule and all applicable Council policies and guidelines.

Discretion to Vary Other Regulations

- 3.1.2.19 If the Director of Planning considers the intent of this schedule and all applicable Council policies and guidelines, the Director of Planning may vary:
 - (a) the minimum site area;
 - (b) the minimum site frontage;
 - (c) the minimum front yard depth; and
 - (d) the minimum setback of exterior walls.

Diagram: Minimum rear yard and rear setback for a corner site adjacent to an R district site without the intervention of a lane



4 GENERAL REGULATIONS

All uses in these districts are subject to the following regulations.

4.1 Computation of Floor Area

- 4.1.1 Computation of floor area must include:
 - (a) all floors, including earthen floor, measured to the extreme outer limits of the building including accessory buildings; and
 - (b) stairways, fire escapes, elevator shafts, and other features that the Director of Planning considers similar to the foregoing, measured by their gross cross-sectional areas and included in the measurements for each floor at which they are located.
- 4.1.2 Computation of floor area must exclude:
 - (a) balconies and decks, and any other appurtenances that the Director of Planning considers similar to the foregoing, provided that the total area of these exclusions does not exceed 12% of the permitted floor area:
 - (b) patios and roof decks, if the Director of Planning considers the impact on privacy and overlook;
 - (c) off-street parking and loading located at or below base surface, provided that the maximum exclusion for a parking space does not exceed 7.3 m in length;
 - (d) bicycle storage located in a principal building or an accessory building;
 - (e) heating and mechanical equipment, or uses that the Director of Planning considers similar to the foregoing;
 - (f) all residential storage area above or below base surface, except that if residential storage area above base surface exceeds 3.7 m² per dwelling unit, there will be no exclusion for any of the residential storage area above base surface for that unit; and
 - (g) amenity areas, including recreation facilities and meeting rooms, accessory to a dwelling use, to a maximum area of 10% of the total permitted floor area.

4.2 Horizontal Angle of Daylight

- 4.2.1 Each habitable room must have at least 1 window on an exterior wall of a building.
- 4.2.2 For the purposes of section **4.2.1** above, habitable room means any room except a bathroom or kitchen.
- 4.2.3 Each exterior window must be located so that a plane or planes extending from the window and formed by an angle of 50 degrees, or 2 angles with a sum of 70 degrees, will encounter no obstruction over a distance of 24.0 m.

- 4.2.4 The plane or planes referred to in section **4.2.3** above must be measured horizontally from the centre of the bottom of each window.
- 4.2.5 An obstruction referred to in section **4.2.3** above means:
 - (a) any part of the same building excluding permitted projections; or
 - (b) the largest building permitted on any adjoining site.
- 4.2.6 The Director of Planning may vary the horizontal angle of daylight requirement if:
 - (a) the Director of Planning considers the intent of this schedule and all applicable Council policies and guidelines; and
 - (b) the minimum distance of unobstructed view is at least 2.4 m.

C-1

District Schedule

1 INTENT AND OVERVIEW

1.1 Intent

The intent of this schedule is to provide for small-scale convenience commercial establishments, catering typically to the needs of a local neighbourhood and consisting primarily of retail sales and limited service functions, and to provide for dwelling uses designed to be compatible with commercial uses.

Without limitation, applicable Council policies and guidelines for consideration include the C-1 Residential Guidelines.

1.2 Overview

The table below provides an overview of outright and conditional approval uses in the C-1 district, categorized by the minimum site area required, where applicable. Applicable density, form and placement regulations in section 3 of this schedule are cross-referenced in the third column.

| Minimum Site Area | Use | Density, Form and Placement Regulations |
|----------------------|--|---|
| | All uses in section 2.1 of this schedule | 3.1 |

2 USE REGULATIONS

2.1 Outright and Conditional Approval Uses

All outright and conditional approval uses are subject to all other provisions of this by-law, including **Section 2**, **Section 10** and **Section 11**, and compliance with the regulations of this schedule including section **2.2**.

The uses identified in the table below as outright approval uses are permitted in this district and will be issued a permit.

The uses identified in the table below as conditional approval uses may be approved in this district by the Director of Planning or Development Permit Board, with or without conditions, if the Director of Planning or Development Permit Board considers:

- (a) the intent of this schedule and all applicable Council policies and guidelines; and
- (b) the submission of any advisory group, property owner or tenant.

Uses are listed under their general land use category. Applicable use-specific regulations in section 2.2 of this schedule are cross-referenced in the third column. Cross-references to applicable use-specific regulations are provided for information purposes only and do not form part of this by-law.

| Use | Approval | Use-Specific Regulations |
|---|-------------|--------------------------|
| Agricultural Uses | | |
| Urban Farm - Class B | Conditional | |
| Cultural and Recreational Uses | | |
| Artist Studio | Conditional | 2.2.1 |
| Billiard Hall | Conditional | 2.2.1 |
| Bowling Alley | Conditional | 2.2.1 |
| Club | Conditional | 2.2.1 |
| Community Centre or Neighbourhood House | Conditional | 2.2.1 |
| Fitness Centre | Conditional | 2.2.1 |
| Library | Conditional | 2.2.1 |
| Park or Playground | Conditional | |
| Rink | Conditional | 2.2.1 |
| Swimming Pool | Conditional | 2.2.1 |
| Dwelling Uses | | |
| Mixed-Use Residential Building | Conditional | 2.2.2, 2.2.3, 2.2.4 |
| Multiple Conversion Dwelling, resulting from the conversion of a building existing prior to June 18, 1956 | Conditional | 2.2.5 |
| Residential Unit associated with and forming an integral part of an Artist Studio | Conditional | |
| Seniors Supportive or Assisted Housing | Conditional | |
| Institutional Uses | | |
| Child Day Care Facility | Conditional | 2.2.1 |
| Church | Conditional | 2.2.1 |
| Community Care Facility - Class B | Conditional | 2.2.1 |
| Group Residence | Conditional | 2.2.1 |
| Hospital | Conditional | 2.2.1 |

| | | Use-Specific |
|--|-------------|--------------|
| Use | Approval | Regulations |
| Public Authority Use | Conditional | 2.2.1 |
| School - Elementary or Secondary | Conditional | 2.2.1 |
| Social Service Centre | Conditional | 2.2.1 |
| Office Uses | | |
| Financial Institution | Conditional | 2.2.1 |
| General Office | Outright | 2.2.1, 2.2.6 |
| Health Care Office | Conditional | 2.2.1 |
| Health Enhancement Centre | Conditional | 2.2.1 |
| Parking Uses | | |
| Parking Uses | Conditional | |
| Retail Uses | | |
| Cannabis Store | Conditional | 2.2.1 |
| Farmers' Market | Conditional | 2.2.7 |
| Gasoline Station - Full Serve | Conditional | |
| Gasoline Station - Split Island | Conditional | |
| Grocery or Drug Store, except for Small-Scale Pharmacy | Outright | 2.2.1, 2.2.6 |
| Grocery Store with Liquor Store | Conditional | 2.2.1 |
| Liquor Store | Conditional | 2.2.1 |
| Pawnshop | Conditional | 2.2.1 |
| Public Bike Share | Conditional | |
| Retail Store | Outright | 2.2.1, 2.2.6 |
| Secondhand Store | Conditional | 2.2.1 |
| Small-Scale Pharmacy | Conditional | 2.2.1 |
| Service Uses | | |
| Barber Shop or Beauty Salon | Outright | 2.2.1, 2.2.6 |
| Beauty and Wellness Centre | Outright | 2.2.1, 2.2.6 |
| Bed and Breakfast Accommodation | Conditional | 2.2.1 |
| Laundromat or Dry Cleaning Establishment | Outright | 2.2.1, 2.2.6 |
| Neighbourhood Public House | Conditional | |
| Photofinishing or Photography Studio | Outright | 2.2.1, 2.2.6 |
| Print Shop | Conditional | 2.2.1 |
| Repair Shop - Class B | Outright | 2.2.1, 2.2.6 |
| Restaurant - Class 1 | Outright | 2.2.6 |
| Short Term Rental Accommodation | Conditional | 2.2.1 |

| Use | Approval | Use-Specific Regulations |
|---|-------------|-----------------------------|
| Utility and Communication Uses | | |
| Public Utility | Conditional | 2.2.1 |
| Radiocommunication Station | Conditional | 2.2.1 |
| Recycling Depot | Conditional | 2.2.1 |
| uncategorized | | |
| Accessory Buildings, customarily ancillary to any use listed in this section 2.1 | Outright | 2.2.1, 2.2.8 |
| Accessory Uses, customarily ancillary to any outright approval use listed in this section 2.1 | Outright | 2.2.1, 2.2.9 |
| Accessory Uses, customarily ancillary to any use listed in this section 2.1 | Conditional | 2.2.1, 2.2.10 |
| Any other use that is not specifically listed and defined as a use in Section 2 of this by-law | Conditional | 2.2.1, 2.2.11 |
| Deposition or extraction of material, which alters the configuration of the land | Conditional | |

2.2 Use-Specific Regulations

- 2.2.1 All commercial uses listed in section **2.1** of this schedule must be carried on wholly within a completely enclosed building, other than the following:
 - (a) display of flowers, plants, fruits and vegetables;
 - (b) farmers' market;
 - (c) gasoline station full serve;
 - (d) gasoline station split island;
 - (e) neighbourhood public house;
 - (f) outdoor eating area in combination with a club, grocery or drug store, or retail store;
 - (g) parking and loading facilities;
 - (h) public bike share;
 - (i) restaurant class 1; and
 - (j) urban farm class B,

except that the Director of Planning may vary this regulation to permit the outdoor display of retail goods and the Director of Planning may impose any conditions that the Director of Planning considers necessary,

having regard to the types of merchandise, the area and location of the display or eating area with respect to adjoining sites, the hours of operation and the intent of this schedule.

- 2.2.2 Any of the non-dwelling uses listed in section **2.1** of this schedule are permitted in a mixed-use residential building.
- 2.2.3 Mixed-use residential building may be permitted if the Director of Planning considers the design and liveability of the dwelling units.
- 2.2.4 No portion of the first storey of a mixed-use residential building, to a depth of 10.7 m from the front wall of the building and extending across its full width, may be used for residential purposes except for entrances to the residential portion.
- 2.2.5 Multiple conversion dwelling, resulting from the conversion of a building existing prior to June 18, 1956, may be permitted if:
 - (a) the Director of Planning considers:
 - (i) the quality and liveability of the resulting units,
 - (ii) the suitability of the building for conversion in terms of age and size, and
 - (iii) the impact of the conversion on adjacent properties and the character of the area;
 - (b) there are no additions to the building; and
 - (c) no housekeeping or sleeping units are created.
- 2.2.6 All outright approval office, retail and service uses must cater to the day-to-day needs of residents of the local neighbourhood.
- 2.2.7 Farmers' market may be permitted if the Director of Planning considers the appropriateness of the use with respect to compatibility with nearby sites, parking, traffic, noise, hours of operation, size of facility and pedestrian amenity.
- 2.2.8 Accessory buildings customarily ancillary to any use listed in section **2.1** of this schedule are permitted as an outright approval use if:
 - (a) no accessory building exceeds 3.7 m in height measured to:
 - (i) the highest point of a flat roof,
 - (ii) the deck line of a mansard roof, or
 - (iii) the mean height between the eaves and the ridge of a gable, hip or gambrel roof,
 - provided that no portion of an accessory building exceeds 4.6 m in building height;
 - (b) all accessory buildings are located:
 - (i) in the rear yard, and

- (ii) at least 3.1 m from the ultimate centre line of any rear or flanking lane; and
- (c) the total floor area of all accessory buildings, measured to the extreme outer limits of the building, does not exceed 15% of the total site area,

except that the Director of Planning may vary the maximum height, the location regulations, and the floor area regulations to a maximum total floor area not exceeding 33.3% of the gross floor area of the principal use.

- 2.2.9 Accessory uses customarily ancillary to any outright approval use listed in section **2.1** of this schedule are permitted provided that the total floor area of all accessory uses does not exceed 25% of the gross floor area of the principal use, unless permitted as an outright approval use pursuant to section **2.1** of this schedule, except that the Director of Planning may vary the floor area regulations to a total floor area not exceeding 33.3% of the gross floor area of the principal use.
- 2.2.10 Accessory uses customarily ancillary to any conditional approval use listed in section **2.1** of this schedule must comply with the provisions in section **2.2.9** above.
- 2.2.11 Any other use that is not specifically listed and defined as a use in **Section 2** of this by-law may be permitted if the Director of Planning considers the use to be comparable in nature to the uses listed in this schedule, having regard to the intent of this schedule.

3 DENSITY, FORM AND PLACEMENT REGULATIONS

This section contains density, form and placement regulations organized by use.

3.1 All Uses

All uses in this district are subject to the following regulations.

3.1.1 Density and Floor Area

- 3.1.1.1 The maximum floor space ratio is 1.20, except that the floor space ratio for dwelling uses must not exceed 0.75.
- 3.1.1.2 For the purposes of section **3.1.1.1** above, where there is a residential unit associated with and forming an integral part of an artist studio, the artist studio is also considered a dwelling use.

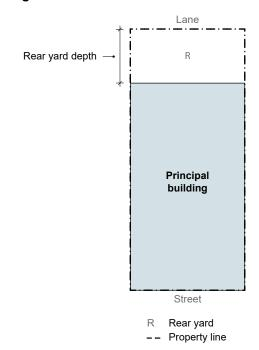
3.1.2 Building Form and Placement

| | Regulations | C-1 |
|---------|---|-----------------------|
| 3.1.2.1 | Maximum building height | 9.2 m |
| 3.1.2.2 | Minimum front yard depth for a front yard that: | |
| | (a) adjoins the front yard of a site located in an R district, without the intervention of a lane | 3.7 m |
| | (b) does not adjoin the front yard of a site located in an R district | not required |
| 3.1.2.3 | Minimum side yard depth for a side yard that: | |
| | (a) adjoins the side yard of a site located in an R district, without the intervention of a lane, and where the site width: | |
| | (i) does not exceed 9.0 m | 0.9 m |
| | (ii) exceeds 9.0 m but does not exceed 15.0 m | 10% of the site width |
| | (iii) exceeds 15.0 m | 1.5 m |
| | (b) does not adjoin the side yard of a site located in an R district | not required |
| 3.1.2.4 | Minimum rear yard depth | 10.7 m |

Building Height

- 3.1.2.5 The Director of Planning or Development
 Permit Board may increase the maximum
 building height to a height not exceeding 10.7
 m, if the Director of Planning or Development
 Permit Board considers:
 - the height, bulk and location of the building and its impact on the site, surrounding buildings and streets, and existing views;
 - (b) the extent to which the increase in maximum building height allows for roof forms and building design that is sympathetic to buildings in the surrounding neighbourhood;
 - (c) the relationship of the development with nearby residential areas; and
 - (d) the intent of this schedule, all applicable Council policies and guidelines, and the submission of any advisory group, property owner or tenant.

Diagram: Building placement for principal building



Front Yard

- 3.1.2.6 No parking or loading of vehicles is permitted in a front yard or front setback.
- 3.1.2.7 The Director of Planning may decrease the minimum front yard depth to permit the outdoor display of retail goods or an outdoor eating area in combination with a restaurant class 1, and the Director of Planning may impose any conditions that the Director of Planning considers necessary, having regard to the types of merchandise, the area and location of the display or eating area with respect to adjoining sites, the hours of operation and the intent of this schedule.

Side Yard

- 3.1.2.8 Despite the minimum side yard width in section **3.1.2.3(b)** above, where a side yard is provided, although not required, the minimum side yard width is 0.9 m.
- 3.1.2.9 For any parking area on a corner site, a setback of 1.2 m from the side property line abutting the flanking street is required.

Rear Yard

3.1.2.10 Despite the minimum rear yard depth in section **3.1.2.4** above, where the rear of the site abuts a lane, the required minimum rear yard depth will be decreased by the distance between the rear property line and the ultimate centre line of the lane.

4 GENERAL REGULATIONS

All uses in this district are subject to the following regulations.

4.1 Computation of Floor Area

- 4.1.1 Computation of floor area must include all floors of all buildings, including accessory buildings, both above and below ground level, measured to the extreme outer limits of the building.
- 4.1.2 Computation of floor area must exclude:
 - (a) balconies and decks, and any other appurtenances that the Director of Planning considers similar to the foregoing, provided that the total area of these exclusions does not exceed 8% of the permitted floor area:
 - (b) patios and roof decks, if the Director of Planning considers the impact on privacy and overlook;
 - (c) where floors are used for off-street parking and loading, the taking on or discharging of passengers, bicycle storage, heating and mechanical equipment or uses that the Director of Planning considers similar to the foregoing, those floors or portions thereof, which are located:
 - (i) at or below the base surface, provided that the maximum exclusion for a parking space does not exceed 7.3 m in length, or
 - (ii) above the base surface and where developed as off-street parking are located in an accessory building situated in the rear yard, provided that the maximum exclusion for parking space does not exceed 7.3 m in length;
 - (d) amenity areas, including child day care facilities, recreational facilities and meeting rooms accessory to a dwelling use, to a maximum floor area of 10% of the total permitted floor area, if in the case of child day care facilities the Director of Planning is satisfied that there is a need for a child day care facility in the immediate neighbourhood; and
 - (e) all residential storage area above or below base surface, except that if the residential storage area above base surface exceeds 3.7 m² per dwelling unit, there will be no exclusion for any of the residential storage area above base surface for that unit.
- 4.1.3 The Director of Planning may permit enclosed residential balconies to be excluded in the computation of floor area, if the Director of Planning considers the intent of this schedule and all applicable Council policies and guidelines and approves the design of any balcony enclosure, except that:
 - (a) the total area of all open and enclosed balcony or deck exclusions may not exceed 8% of the permitted residential floor area; and
 - (b) no more than 50% of the excluded balcony floor area may be enclosed.

4.2 Horizontal Angle of Daylight

- 4.2.1 Each habitable room must have at least 1 window on an exterior wall of a building.
- 4.2.2 For the purposes of section 4.2.1 above, habitable room means any room except a bathroom or kitchen.
- 4.2.3 Each exterior window must be located so that a plane or planes extending from the window and formed by an angle of 50 degrees, or 2 angles with a sum of 70 degrees, will encounter no obstruction over a distance of 24.0 m.
- 4.2.4 The plane or planes referred to in section **4.2.3** above must be measured horizontally from the centre of the bottom of each window.
- 4.2.5 An obstruction referred to in section **4.2.3** above means:
 - (a) any part of the same building excluding permitted projections; or
 - (b) the largest building permitted on any adjoining site.
- 4.2.6 The Director of Planning may vary the horizontal angle of daylight requirement if:
 - (a) the Director of Planning considers all applicable Council policies and guidelines; and
 - (b) the minimum distance of unobstructed view is at least 3.7 m.

C-2

District Schedule

1 INTENT AND OVERVIEW

1.1 Intent

The intent of this schedule is to provide for a wide range of commercial uses serving both local and city-wide needs, as well as dwelling uses along arterial streets. This schedule emphasizes building design that promotes compatibility among uses, ensures liveability, limits impact on adjacent residential sites, and contributes to pedestrian interest and amenity. In addition, this schedule encourages mixed-use residential buildings that contain secure rental housing by including provisions for residential rental tenure buildings. Acoustic regulations in **Section 10** of this by-law apply to dwelling units.

Without limitation, applicable Council policies and guidelines for consideration include the C-2 Guidelines, Fraser Street C-2 Guidelines and C-2, C-2B, C-2C, and C-2C1 Guidelines for Residential Rental Tenure Buildings.

1.2 Overview

The table below provides an overview of outright and conditional approval uses in the C-2 district, categorized by the minimum site area required, where applicable. Applicable density, form and placement regulations in section 3 of this schedule are cross-referenced in the third column.

| Minimum Site Area | Use | Density, Form and Placement Regulations |
|----------------------|---|---|
| | Mixed-Use Residential Building that is a residential rental tenure building | 3.1 |
| | Other uses in section 2.1 of this schedule | 3.2 |

2 USE REGULATIONS

2.1 Outright and Conditional Approval Uses

All outright and conditional approval uses are subject to all other provisions of this by-law, including Section 2, Section 10 and Section 11, and compliance with the regulations of this schedule including section 2.2.

The uses identified in the table below as outright approval uses are permitted in this district and will be issued a permit.

The uses identified in the table below as conditional approval uses may be approved in this district by the Director of Planning or Development Permit Board, with or without conditions, if the Director of Planning or Development Permit Board considers:

- (a) the intent of this schedule and all applicable Council policies and guidelines; and
- (b) the submission of any advisory group, property owner or tenant.

Uses are listed under their general land use category. Applicable use-specific regulations in section 2.2 of this schedule are cross-referenced in the third column. Cross-references to applicable use-specific regulations are provided for information purposes only and do not form part of this by-law.

| Use | Approval | Use-Specific Regulations |
|---|-------------|--------------------------|
| Agricultural Uses | | |
| Urban Farm - Class B | Conditional | |
| Cultural and Recreational Uses | | |
| Arcade | Conditional | 2.2.1 |
| Artist Studio | Conditional | 2.2.1 |
| Arts and Culture Event | Outright | 2.2.1 |
| Billiard Hall | Conditional | 2.2.1 |
| Bowling Alley | Outright | 2.2.1 |
| Club | Conditional | 2.2.1 |
| Community Centre or Neighbourhood House | Conditional | 2.2.1 |
| Fitness Centre | Outright | 2.2.1 |
| Hall | Conditional | 2.2.1 |
| Library | Outright | 2.2.1 |
| Museum or Archives | Outright | 2.2.1 |
| Park or Playground | Conditional | |
| Rink | Outright | 2.2.1 |
| Swimming Pool | Outright | 2.2.1 |
| Theatre | Conditional | 2.2.1 |
| Zoo or Botanical Garden | Conditional | 2.2.1 |
| Dwelling Uses | | |
| Mixed-Use Residential Building | Conditional | 2.2.2, 2.2.3, 2.2.4 |
| Multiple Conversion Dwelling, resulting from the conversion of a building existing prior to June 18, 1956 | Conditional | 2.2.4, 2.2.5 |

| Use | Approval | Use-Specific Regulations |
|---|-------------|--------------------------|
| Multiple Dwelling | Conditional | 2.2.4, 2.2.6 |
| Principal Dwelling Unit with Lock-Off Unit | Conditional | 2.2.7 |
| Residential Unit associated with and forming an integral part of an Artist Studio | Conditional | |
| Seniors Supportive or Assisted Housing | Conditional | |
| Institutional Uses | | |
| Ambulance Station | Conditional | 2.2.1 |
| Child Day Care Facility | Conditional | 2.2.1 |
| Church | Conditional | 2.2.1 |
| Community Care Facility – Class B | Conditional | 2.2.1 |
| Detoxification Centre | Conditional | 2.2.1 |
| Group Residence | Conditional | 2.2.1 |
| Hospital | Conditional | 2.2.1 |
| Public Authority Use | Conditional | 2.2.1 |
| School - Elementary or Secondary | Conditional | 2.2.1 |
| School - University or College | Conditional | 2.2.1 |
| Social Service Centre | Conditional | 2.2.1 |
| Manufacturing Uses | | |
| Jewellery Manufacturing | Conditional | 2.2.1 |
| Printing and Publishing | Conditional | 2.2.1 |
| Office Uses | | |
| Financial Institution | Outright | 2.2.1 |
| General Office | Outright | 2.2.1 |
| Health Care Office | Outright | 2.2.1 |
| Health Enhancement Centre | Conditional | 2.2.1 |
| Parking Uses | | |
| Parking Uses | Conditional | |
| Retail Uses | | |
| Adult Retail Store | Conditional | 2.2.1 |
| Cannabis Store | Conditional | 2.2.1 |
| Farmers' Market | Conditional | 2.2.8 |
| Furniture or Appliance Store | Conditional | 2.2.1 |
| Gasoline Station - Full Serve | Conditional | |
| Gasoline Station - Split Island | Conditional | |

| Use | Approval | Use-Specific Regulations |
|--|-------------|-----------------------------|
| Grocery or Drug Store, except for Small-Scale Pharmacy | Outright | 2.2.1 |
| Grocery Store with Liquor Store | Conditional | 2.2.1 |
| Liquor Store | Conditional | 2.2.1 |
| Pawnshop | Conditional | 2.2.1 |
| Public Bike Share | Conditional | |
| Retail Store | Outright | 2.2.1 |
| Secondhand Store | Conditional | 2.2.1 |
| Small-Scale Pharmacy | Conditional | 2.2.1 |
| Vehicle Dealer | Conditional | |
| Service Uses | | |
| Animal Clinic | Conditional | 2.2.1 |
| Auction Hall | Outright | 2.2.1 |
| Barber Shop or Beauty Salon | Outright | 2.2.1 |
| Beauty and Wellness Centre | Outright | 2.2.1 |
| Bed and Breakfast Accommodation | Conditional | 2.2.1 |
| Cabaret | Conditional | 2.2.1 |
| Catering Establishment | Outright | 2.2.1 |
| Drive-Through Service | Conditional | |
| Funeral Home | Conditional | 2.2.1 |
| Hotel | Conditional | 2.2.1 |
| Laundromat or Dry Cleaning Establishment | Outright | 2.2.1 |
| Motor Vehicle Repair Shop | Conditional | 2.2.1 |
| Motor Vehicle Wash | Conditional | 2.2.1 |
| Neighbourhood Public House | Conditional | |
| Photofinishing or Photography Laboratory | Conditional | 2.2.1 |
| Photofinishing or Photography Studio | Outright | 2.2.1 |
| Print Shop | Outright | 2.2.1 |
| Repair Shop - Class A | Conditional | 2.2.1 |
| Repair Shop - Class B | Outright | 2.2.1 |
| Restaurant - Class 1 | Outright | |
| Restaurant - Class 2 | Conditional | 2.2.1 |
| Restaurant - Drive-In | Conditional | |
| School - Arts or Self-Improvement | Conditional | 2.2.1 |
| School - Business | Outright | 2.2.1 |

| Use | Approval | Use-Specific Regulations |
|---|-------------|-----------------------------|
| School - Vocational or Trade | Conditional | 2.2.1 |
| Short Term Rental Accommodation | Conditional | 2.2.1 |
| Sign Painting Shop | Conditional | 2.2.1 |
| Wedding Chapel | Conditional | 2.2.1 |
| Transportation and Storage Uses | | |
| Taxicab or Limousine Station | Conditional | |
| Utility and Communication Uses | | |
| Public Utility | Conditional | 2.2.1 |
| Radiocommunication Station | Conditional | 2.2.1 |
| Recycling Depot | Conditional | 2.2.1 |
| Wholesale Uses | | |
| Lumber and Building Materials Establishment | Conditional | |
| Wholesaling - Class A | Conditional | 2.2.1 |
| Wholesaling - Class B | Conditional | 2.2.1 |
| uncategorized | | |
| Accessory Buildings, customarily ancillary to any use listed in this section 2.1 | Outright | 2.2.1, 2.2.9 |
| Accessory Uses, customarily ancillary to any outright approval use listed in this section 2.1 | Outright | 2.2.1, 2.2.10 |
| Accessory Uses, customarily ancillary to any use listed in this section 2.1 | Conditional | 2.2.1, 2.2.11 |
| Any other use that is not specifically listed and defined as a use in Section 2 of this by-law | Conditional | 2.2.1, 2.2.12 |
| Deposition or extraction of material, which alters the configuration of the land | Conditional | |

2.2 Use-Specific Regulations

- 2.2.1 All commercial uses listed in section **2.1** of this schedule must be carried on wholly within a completely enclosed building, other than the following:
 - (a) arts and culture event;
 - (b) display of flowers, plants, fruits and vegetables;
 - (c) drive-through service;
 - (d) farmers' market;

- (e) gasoline station full serve;
- (f) gasoline station split island;
- (g) lumber and buildings material establishment;
- (h) neighbourhood public house:
- (i) outdoor eating area in combination with a cabaret, club, grocery or drug store, restaurant class 2, or retail store, subject to any conditions that the Director of Planning considers necessary, having regard to the area and location of the eating area with respect to adjoining sites, the hours of operation and the intent of this schedule;
- (j) parking and loading facilities;
- (k) public bike share;
- (I) restaurant class 1;
- (m) restaurant drive-in;
- (n) taxicab or limousine station;
- (o) urban farm class B; and
- (p) vehicle dealer,

except that the Director of Planning may vary this regulation to permit the outdoor display of retail goods and the Director of Planning may impose any conditions that the Director of Planning considers necessary, having regard to the types of merchandise, the area and location of the display with respect to adjoining sites, the hours of operation and the intent of this schedule.

- 2.2.2 Any of the non-dwelling uses listed in section **2.1** of this schedule are permitted in a mixed-use residential building.
- 2.2.3 No portion of the first storey of a mixed-use residential building, to a depth of 10.7 m from the front wall of the building and extending across its full width, may be used for residential purposes except for entrances to the residential portion.
- 2.2.4 Development on any site consisting of 3 or more dwelling units that:
 - (a) requires the demolition, or change of use or occupancy of a rental housing unit on that site; or
 - (b) would have required such demolition, or change of use or occupancy had a person, during the 3 years preceding the date of application for a development permit, not demolished 1 or more rental housing units or changed their use or occupancy,

is subject to the Rental Housing Stock Official Development Plan.

2.2.5 Multiple conversion dwelling, resulting from the conversion of a building existing prior to June 18, 1956, may be permitted if:

- (a) the Director of Planning considers:
 - (i) the quality and liveability of the resulting units,
 - (ii) the suitability of the building for conversion in terms of age and size, and
 - (iii) the impact of the conversion on adjacent properties and the character of the area; and
- (b) there are no additions to the building.
- 2.2.6 Multiple dwelling may be permitted if the Director of Planning considers the site suitable for dwelling use.
- 2.2.7 Principal dwelling unit with lock-off unit is permitted only in a multiple dwelling or mixed-use residential building.
- 2.2.8 Farmers' market may be permitted if the Director of Planning considers the appropriateness of the use with respect to compatibility with nearby sites, parking, traffic, noise, hours of operation, size of facility and pedestrian amenity.
- 2.2.9 Accessory buildings customarily ancillary to any use listed in section **2.1** of this schedule are permitted as an outright approval use if:
 - (a) no accessory building exceeds 3.7 m in height measured to:
 - (i) the highest point of a flat roof,
 - (ii) the deck line of a mansard roof, or
 - (iii) the mean height between the eaves and the ridge of a gable, hip or gambrel roof,
 - provided that no portion of an accessory building exceeds 4.6 m in building height;
 - (b) all accessory buildings are located:
 - (i) in the rear yard, and
 - (ii) at least 3.1 m from the ultimate centre line of any rear or flanking lane; and
 - (c) the total floor area of all accessory buildings, measured to the extreme outer limits of the building, does not exceed 15% of the total site area.

except that the Director of Planning may vary the maximum height, the location regulations, and the floor area regulations to a maximum total floor area not exceeding 33.3% of the gross floor area of the principal use.

2.2.10 Accessory uses customarily ancillary to any outright approval use listed in section 2.1 of this schedule are permitted provided that the total floor area of all accessory uses does not exceed 25% of the gross floor area of the principal use, unless permitted as an outright approval use pursuant to section 2.1 of this schedule, except that the Director of Planning may vary the floor area regulations to a total floor area not exceeding 33.3% of the gross floor area of the principal use.

- 2.2.11 Accessory uses customarily ancillary to any conditional approval use listed in section **2.1** of this schedule must comply with the provisions in section **2.2.10** above.
- 2.2.12 Any other use that is not specifically listed and defined as a use in **Section 2** of this by-law may be permitted if the Director of Planning considers the use to be comparable in nature to the uses listed in this schedule, having regard to the intent of this schedule.

3 DENSITY, FORM AND PLACEMENT REGULATIONS

This section contains density, form and placement regulations organized by use.

3.1 Mixed-Use Residential Building that is a Residential Rental Tenure Building

Mixed-use residential building that is a residential rental tenure building is subject to the following regulations. For the purposes of this schedule, "residential rental tenure building" means a building:

- (a) that is located outside of sub-area A, which is illustrated in Map 1: Sub-Area A at the end of this schedule:
- (b) that is a mixed-use residential building and contains at least 3 dwelling units;
- (c) where all of the dwelling units are non-stratified and secured as residential rental tenure;
- (d) where at least 35% of the total dwelling units have 2 or more bedrooms; and
- (e) where the third storey and above, measured from the front property line, is limited to dwelling use only.

3.1.1 Density and Floor Area

- 3.1.1.1 The maximum floor space ratio is 3.50 for all uses combined, provided that the floor space ratio for non-dwelling uses on the first storey facing the street is at least 0.35.
- 3.1.1.2 Despite section **3.1.1.1** above, for a corner site, the maximum floor space ratio is 3.70 for all uses combined, provided that:
 - (a) the floor space ratio for non-dwelling uses on the first storey facing the street is at least 0.35;
 - (b) the length of the front property line facing the street is at least 45.7 m; and
 - (c) the site has a minimum site area of 1,672 m².
- 3.1.1.3 Despite sections **3.1.1.1** and **3.1.1.2** above, the Director of Planning may increase the permitted floor space ratio by up to 0.05 for exterior circulation located above the first storey.

3.1.2 Building Form and Placement

| | Regulations | C-2 |
|---------|--|----------------------|
| 3.1.2.1 | Maximum building height: | |
| | (a) where the floor-to-floor height for non-dwelling uses located on the first storey, facing the street is: | |
| | (i) 5.2 m or greater | 22.0 m and 6 storeys |
| | (ii) less than 5.2 m | 19.8 m and 6 storeys |
| | (b) for portions of a building located within 4.6 m of the ultimate rear property line | 6.1 m |
| 3.1.2.2 | Minimum front yard depth for: | |
| | (a) buildings located in sub-area B on Map 3: Sub-Area B at the end of this schedule | 4.6 m |
| | (b) all other buildings | 2.5 m |
| 3.1.2.3 | Minimum side yard width or setback for a side yard that: | |
| | (a) adjoins a site located in any R district, without the intervention of a lane, for portions of a building below the fourth storey | 3.7 m |
| | (b) adjoins a site located in any R district, without the intervention of a lane, for portions of a building at or above the fourth storey | 10.7 m |
| | (c) does not adjoin a site located in an R district | not required |
| 3.1.2.4 | Minimum rear yard depth and rear setback for portions of a building: | |
| | (a) containing non-dwelling uses only, and less than 6.1 m in height | 1.5 m |
| | (b) containing non-dwelling uses only, and 6.1 m or more in height | 4.6 m |
| | (c) containing dwelling uses | 4.6 m |

Building Height

- 3.1.2.5 Building height in section 3.1.2.1(a) above is measured from a plane formed by lines extending horizontally back from the officially established building grades at the front property line.
- 3.1.2.6 The maximum building height in section 3.1.2.1(b) above does not apply to portions of buildings where the rear yard has been decreased under section 3.1.2.13 below.
- 3.1.2.7 Despite the maximum building height in sections 3.1.2.1 and 3.1.2.6 above, no portion of the building may extend above an envelope formed by a vertical line measuring 15.3 m in height at the front property line and a plane formed by an angle of 135 degrees measured from the vertical, except where:
 - (a) the site frontage faces a street:
 - (i) with a total width measuring 24.4 m or greater, measured from property line to property line or, where any building lines exist, measured from the building line or lines, and
 - (ii) generally running north-south; or
 - (b) the site frontage faces a street with a total width measuring more than 27.5 m, measured from property line to property line or, where any building lines exist, measured from the building line or lines.
- 3.1.2.8 The Director of Planning or Development
 Permit Board may increase the maximum
 building height if the Director of Planning or
 Development Permit Board considers the
 intent of this schedule and all applicable
 Council policies and guidelines.

Diagram: Maximum building height for residential rental tenure building

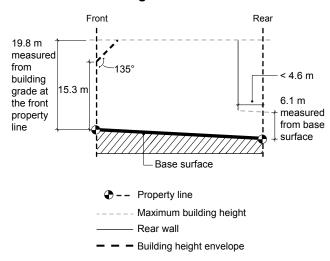
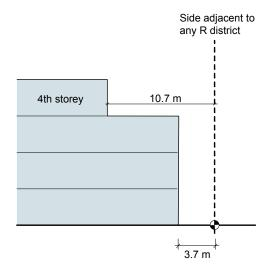


Diagram: Side yard and side setback for residential rental tenure buildings



Side property line adjacent to any R district

Front Yard

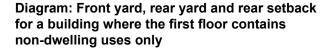
3.1.2.9 The Director of Planning may decrease the minimum front yard depth if the Director of Planning considers the intent of this schedule and all applicable Council policies and guidelines.


Side Yard and Side Setback

- 3.1.2.10 Despite the minimum side yard width in section 3.1.2.3(c) above, where a side yard is provided, although not required, the minimum side yard width is 0.9 m.
- 3.1.2.11 Despite the minimum yard width in sections 3.1.2.3 and 3.1.2.10 above, in the case of a corner site, the exterior side yard requirements are the same as the front yard requirements in section 3.1.2.2 above.
- 3.1.2.12 The Director of Planning may decrease the side yard width or side setback in sections 3.1.2.3(a) and 3.1.2.1(b) above if the Director of Planning considers the intent of this schedule and all applicable Council policies and guidelines.

Rear Yard and Rear Setback

- 3.1.2.13 Despite the minimum rear yard depth and rear setback in section 3.1.2.4(a) above, if the rear of the site adjoins the side yard of a site located in an R district, without the intervention of a lane, the minimum rear yard depth and rear setback is 3.1 m.
- 3.1.2.14 Despite the minimum rear yard depth and rear setback in sections 3.1.2.4(b) and 3.1.2.4(c) above, in the case of a corner site, the rear yard depth and rear setback may be decreased to a minimum of 1.5 m if the portion of the building for which the rear yard is decreased:
 - (a) is located at least 22.8 m from an adjoining site; and
 - (b) does not exceed 25.3 m in width, measured from the ultimate exterior side property line,
 - except that if the rear of the site adjoins the side yard of a site located in an R district, without the intervention of a lane, the minimum rear yard depth and rear setback may not be decreased.
- 3.1.2.15 Despite the minimum rear yard depth and rear setback in section **3.1.2.4(c)** above, roof decks and balconies may project into the setback.
- 3.1.2.16 The Director of Planning may decrease the minimum rear yard depth or rear setback if the Director of Planning considers the intent of this schedule and all applicable Council policies and guidelines.





3.2 Other Uses

Uses not regulated by section 3.1 of this schedule are subject to the following regulations.

3.2.1 Density and Floor Area

- 3.2.1.1 The maximum floor space ratio is 0.75, except that if the Director of Planning considers the intent of this schedule and all applicable Council policies and guidelines, the Director of Planning may increase the permitted floor space ratio to a maximum of:
 - (a) 2.15 for multiple dwelling; and
 - (b) 2.50 for all uses combined, provided that the floor space ratio for non-dwelling uses on the first storey facing the street is at least 0.35.
- 3.2.1.2 For the purposes of section **3.2.1.1** above, where there is a residential unit associated with and forming an integral part of an artist studio, the artist studio is also considered a dwelling use.

3.2.2 Building Form and Placement

| | Regulations | C-2 |
|---------|---|--------|
| 3.2.2.1 | Maximum unit frontage for any commercial use in buildings located in the area shown on Map 2: Nanaimo Street C-2 Areas with Maximum Commercial Frontages and Land Dedications at the end of this schedule | 15.3 m |
| 3.2.2.2 | Maximum building height: | |
| | (a) where the floor-to-floor height for non-dwelling uses located at the first storey facing the street is: | |
| | (i) 5.2 m or greater | 15.3 m |
| | (ii) less than 5.2 m | 13.8 m |
| | (b) for portions of a building located within 6.1 m of the ultimate rear property line | 6.1 m |
| 3.2.2.3 | Minimum front yard depth for: | |
| | (a) buildings located in sub-area B on Map 3: Sub-Area B at the end of this schedule | 4.6 m |
| | (b) all other buildings | 2.5 m |
| 3.2.2.4 | Minimum side yard width or setback for a side yard that: | |
| | (a) adjoins a site located in an R district, without the intervention of a lane, for portions of a building below the fourth storey | 3.7 m |

| | Re | gulations | C-2 |
|---------|-----|---|--------------|
| | (b) | adjoins a site located in an R district, without the intervention of a lane, for portions of a building at or above the fourth storey | 10.7 m |
| | (c) | does not adjoin a site located in an R district | not required |
| 3.2.2.5 | | imum rear yard depth and rear setback for portions of a ding: | |
| | (a) | containing non-dwelling uses only | 1.5 m |
| | (b) | containing dwelling uses | 6.1 m |

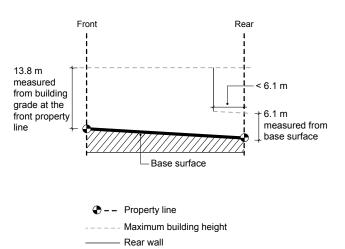
Building Height

- 3.2.2.6 Building height in section 3.2.2.2(a) above is measured from a plane formed by lines extending horizontally back from the officially established building grades at the front property line.
- 3.2.2.7 The Director of Planning or Development
 Permit Board may increase the maximum
 building height if the Director of Planning or
 Development Permit Board considers the
 intent of this schedule, all applicable Council
 policies and guidelines, and the submission
 of any advisory group, property owner or
 tenant.

Side Yard and Side Setback

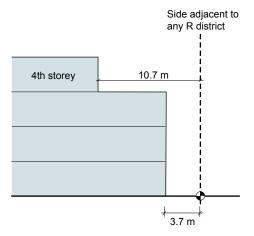
- 3.2.2.8 Despite the minimum side yard width in section 3.2.2.4(c) above, where a side yard is provided, although not required, the minimum side yard width is 0.9 m.
- 3.2.2.9 Despite the minimum yard width in sections 3.2.2.4 and 3.2.2.8 above, in the case of a corner site, the exterior side yard requirements are the same as the front yard requirements in section 3.2.2.3 above.
- 3.2.2.10 The Director of Planning may decrease the side yard width or side setback in 3.2.2.4(a) and 3.2.2.4(b) above if the Director of

Diagram: Building height



- Building height envelope

Diagram: Side yard and side setback



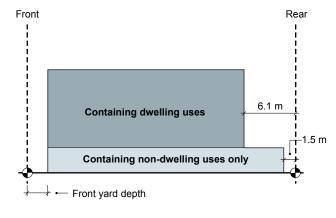
◆-- Side property line adjacent to any R district

Planning considers the intent of this schedule and all applicable Council policies and guidelines.

Rear Yard and Rear Setback

- 3.2.2.11 Despite the minimum rear yard depth and rear setback in section 3.2.2.5(a), without the intervention of a lane, the minimum depth of the rear yard or rear setback is 3.1 m.
- 3.2.2.12 Despite the minimum rear yard depth and rear setback in section 3.2.2.5(b) above, roof decks and balconies may project into the setback.
- 3.2.2.13 The Director of Planning may decrease the minimum rear yard depth or rear setback if the Director of Planning considers the intent of this schedule and all applicable Council policies and guidelines.

Diagram: Front yard, rear yard and rear setback for a building where the first floor contains non-dwelling uses only



Property line

Discretion to Vary Other Regulations

- 3.2.2.14 If the Director of Planning considers the intent of this schedule and all applicable Council policies and guidelines, the Director of Planning may vary:
 - (a) the maximum unit frontage; and
 - (b) the minimum front yard depth.

4 GENERAL REGULATIONS

All uses in this district are subject to the following regulations.

4.1 Computation of Floor Area

- 4.1.1 Computation of floor area must include all floors of all buildings, including accessory buildings, both above and below ground level, measured to the extreme outer limits of the building.
- 4.1.2 Computation of floor area must exclude:
 - (a) balconies and decks, and any other appurtenances that the Director of Planning considers similar to the foregoing, provided that the total area of these exclusions does not exceed 8% of the permitted floor area:
 - (b) patios and roof decks, if the Director of Planning considers the impact on privacy and overlook;
 - (c) where floors are used for off-street parking and loading, the taking on or discharging of passengers, bicycle storage, heating and mechanical equipment, or uses that the Director of Planning considers similar to the foregoing, those floors or portions thereof, which are located:
 - (i) at or below the base surface, provided that the maximum exclusion for a parking space does not exceed 7.3 m in length, or
 - (ii) above the base surface and where developed as off-street parking are located in an accessory building situated in the rear yard, provided that the maximum exclusion for parking space does not exceed 7.3 m in length;
 - (d) amenity areas, including child day care facilities, recreational facilities and meeting rooms accessory to a dwelling use, to a maximum floor area of 10% of the total permitted floor area if, in the case of child day care facilities, the Director of Planning is satisfied that there is a need for a child day care facility in the immediate neighbourhood; and
 - (e) all residential storage area above or below base surface, except that if the residential storage area above base surface exceeds 3.7 m² per dwelling unit, there will be no exclusion for any of the residential storage area above base surface for that unit.
- 4.1.3 For buildings other than residential rental tenure buildings, the Director of Planning may permit enclosed residential balconies to be excluded in the computation of floor area, if the Director of Planning considers all applicable Council policies and guidelines and approves the design of any balcony enclosure, except that:
 - (a) the total area of all open and enclosed balcony or deck exclusions may not exceed 8% of the permitted residential floor area; and
 - (b) no more than 50% of the excluded balcony floor area may be enclosed.

4.2 Horizontal Angle of Daylight

- 4.2.1 Each habitable room must have at least 1 window on an exterior wall of a building.
- 4.2.2 For the purposes of section 4.2.1 above, habitable room means any room except a bathroom or kitchen.
- 4.2.3 Each exterior window must be located so that a plane or planes extending from the window and formed by an angle of 50 degrees, or 2 angles with a sum of 70 degrees, will encounter no obstruction over a distance of 24.0 m.
- 4.2.4 The plane or planes referred to in section **4.2.3** above must be measured horizontally from the centre of the bottom of each window.
- 4.2.5 An obstruction referred to in section **4.2.3** above means:
 - (a) any part of the same building excluding permitted projections; or
 - (b) the largest building permitted on any adjoining site.
- 4.2.6 The Director of Planning may vary the horizontal angle of daylight requirement if:
 - (a) the Director of Planning considers all applicable Council policies and guidelines; and
 - (b) the minimum distance of unobstructed view is at least 3.7 m.

4.3 Dedication of Land

4.3.1 Dedication for Lane Purposes

- 4.3.1.1 For development sites located in sub-area A shown on Map 1: Sub-Area A at the end of this schedule, where a site does not abut a lane, or abuts a lane that is less than 6.1 m in width, a portion of the site, as determined by the City Engineer, to a maximum of 3.1 m, must be dedicated for lane purposes.
- 4.3.1.2 Where a dedication is made, it will be deemed not to reduce the site area for the purpose of calculating floor space ratio.

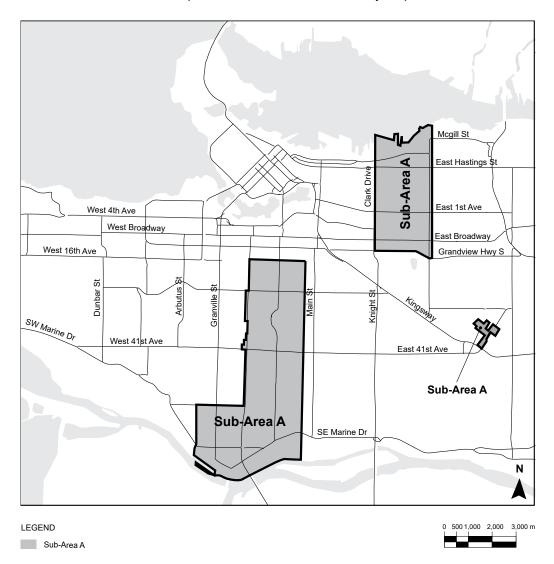
4.3.2 Dedication of Land and Statutory Right of Way for Sidewalk and Boulevard Purposes

- 4.3.2.1 For development sites located in sub-area A shown on Map 1: Sub-Area A that adjoin the streets identified below, a portion of the site must be dedicated for sidewalk and boulevard improvements to achieve a distance from the centre line of the street to the property line of the development site, measured at right angles of:
 - (a) 15.1 m on Nanaimo Street, from William Street to Graveley Street; or
 - (b) 16.1 m on Nanaimo Street, from East 6th Avenue to East 11th Avenue.

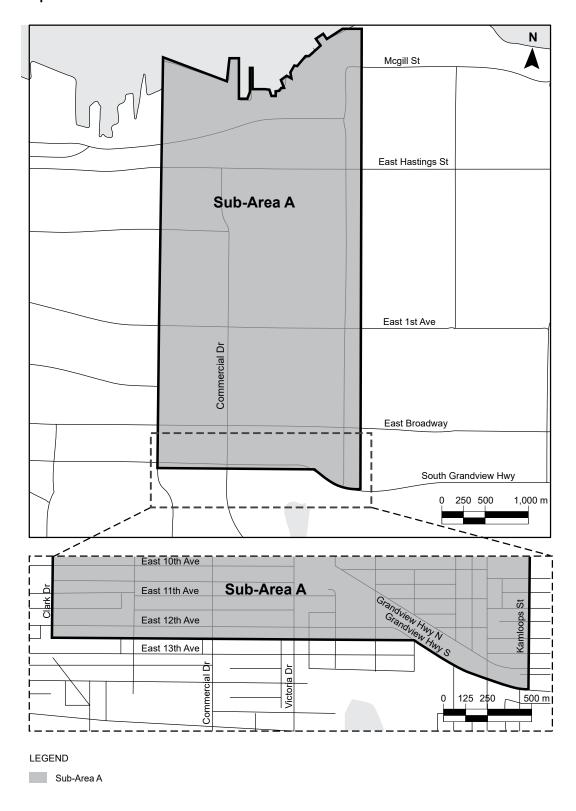
- 4.3.2.2 Where a dedication is made, it will be deemed not to reduce the site area for the purpose of calculating floor space ratio.
- 4.3.2.3 For all new buildings, a surface statutory right of way on a portion of the site must be provided to the City for sidewalk and boulevard improvements to achieve a distance of 2.5 m from the front property line.
- 4.3.2.4 Despite section **4.3.2.3** above, the Director of Planning or Development Permit Board may permit a reduced surface statutory right of way if the Director of Planning or Development Permit Board considers the intent of this schedule and all applicable Council policies and guidelines.

Map 1: Sub-Area A

Sub-area A, as shown in Map 1 below, is further illustrated by Maps 1A, 1B, 1C, 1D and 1E.

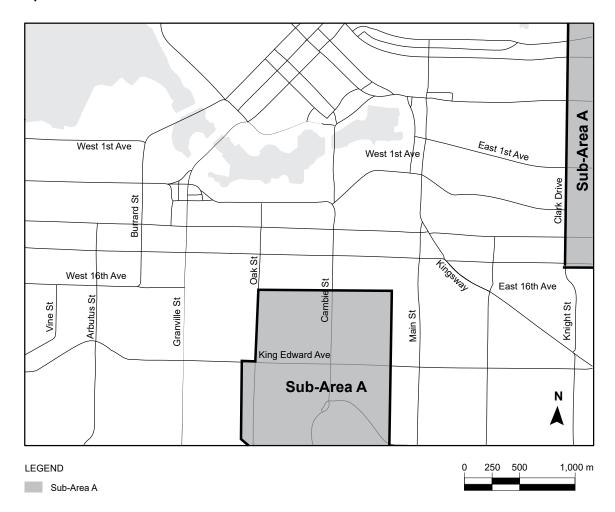


Map 1A: Sub-Area A

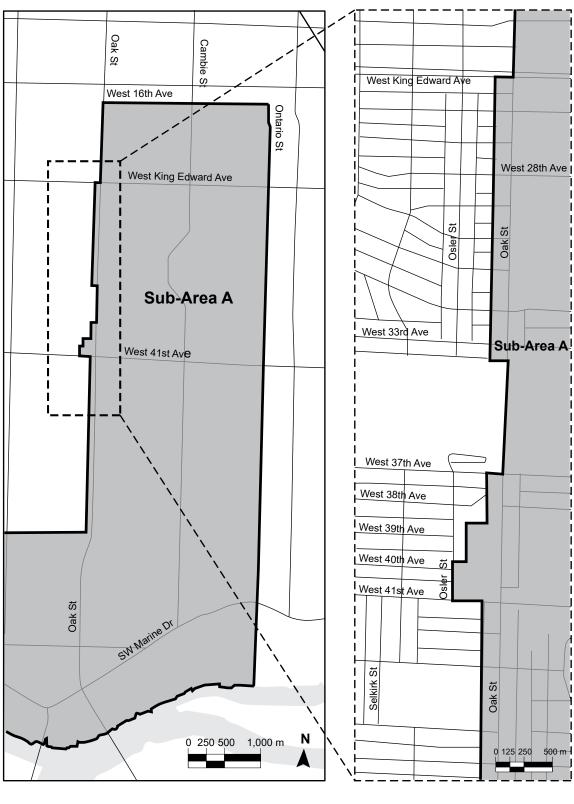


City of Vancouver Zoning and Development By-law

Map 1B: Sub-Area A



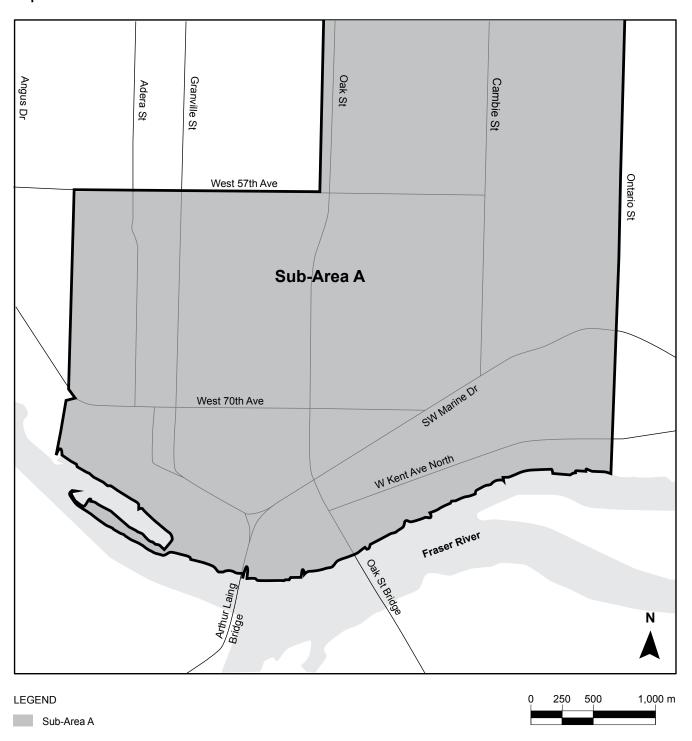
Map 1C: Sub-Area A



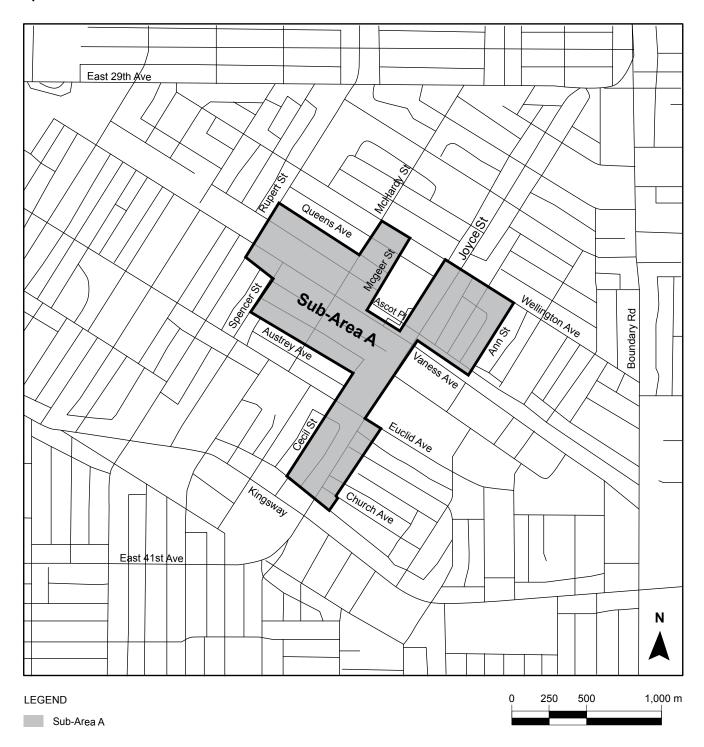
LEGEND

Sub-Area A

Map 1D: Sub-Area A

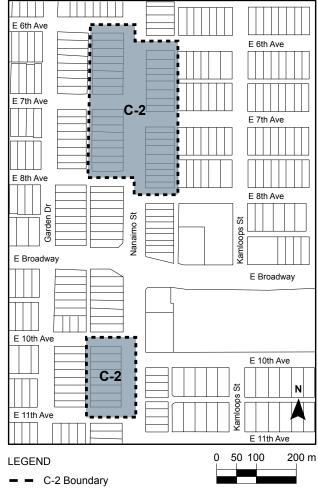


Map 1E: Sub-Area A



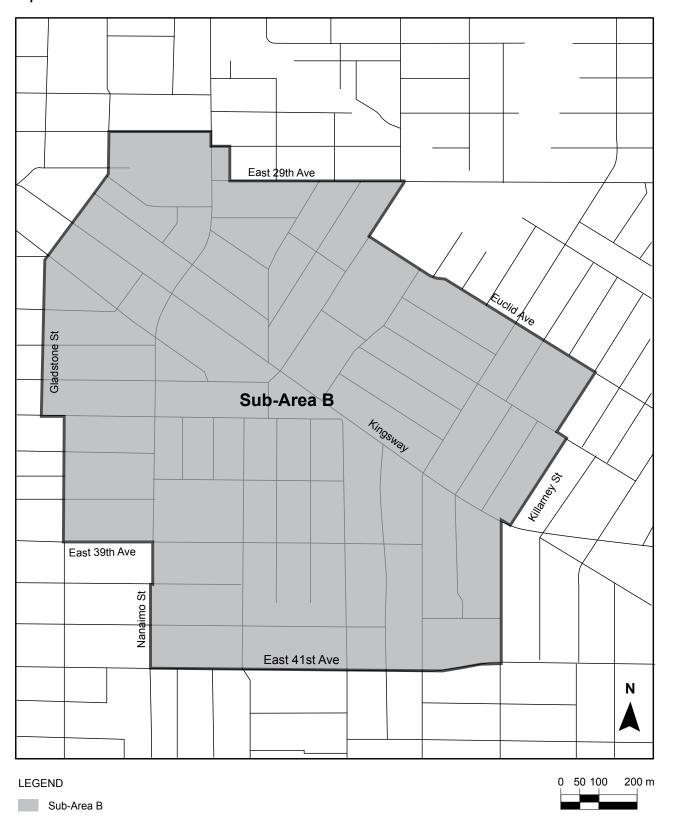
Map 2: Nanaimo Street C-2 Areas with Maximum Commercial Frontages and Land Dedications





Areas with maximum commercial frontages and land dedications

Map 3: Sub-Area B



C-2B

District Schedule

1 INTENT AND OVERVIEW

1.1 Intent

The intent of this schedule is to provide for a wide range of goods and services, to maintain commercial activities that require central locations to serve larger neighbourhoods, districts or communities, and through discretionary approvals, to encourage proper utilization of the land. In addition, this schedule encourages mixed-use residential buildings that contain secure rental housing by including provisions for residential rental tenure buildings.

Without limitation, applicable Council policies and guidelines for consideration include the C-2B, C-2C and C-2C1 Guidelines and C-2, C-2B, C-2C, and C-2C1 Guidelines for Residential Rental Tenure Buildings.

1.2 Overview

The table below provides an overview of outright and conditional approval uses in the C-2B district, categorized by the minimum site area required, where applicable. Applicable density, form and placement regulations in section 3 of this schedule are cross-referenced in the third column.

| Minimum Site Area | Use | Density, Form and Placement Regulations |
|----------------------|---|---|
| | Mixed-Use Residential Building that is a residential rental tenure building | 3.1 |
| | Other uses in section 2.1 of this schedule | 3.2 |

2 USE REGULATIONS

2.1 Outright and Conditional Approval Uses

All outright and conditional approval uses are subject to all other provisions of this by-law, including **Section 2**, **Section 10** and **Section 11**, and compliance with the regulations of this schedule including section **2.2**.

The uses identified in the table below as outright approval uses are permitted in this district and will be issued a permit.

The uses identified in the table below as conditional approval uses may be approved in this district by the Director of Planning or Development Permit Board, with or without conditions, if the Director of Planning or Development Permit Board considers:

- (a) the intent of this schedule and all applicable Council policies and guidelines; and
- (b) the submission of any advisory group, property owner or tenant; and
- (c) the amount of open space, including plazas, and landscaping being provided and the impact of the development on the character of the community.

Uses are listed under their general land use category. Applicable use-specific regulations in section 2.2 of this schedule are cross-referenced in the third column. Cross-references to applicable use-specific regulations are provided for information purposes only and do not form part of this by-law.

| Use | Approval | Use-Specific Regulations |
|---|-------------|-----------------------------|
| Agricultural Uses | | |
| Urban Farm - Class B | Conditional | |
| Cultural and Recreational Uses | | |
| Artist Studio | Conditional | 2.2.1 |
| Arts and Culture Event | Outright | 2.2.1 |
| Billiard Hall | Conditional | 2.2.1 |
| Bowling Alley | Conditional | 2.2.1 |
| Club | Conditional | 2.2.1 |
| Community Centre or Neighbourhood House | Conditional | 2.2.1 |
| Fitness Centre | Conditional | 2.2.1 |
| Hall | Conditional | 2.2.1 |
| Library | Conditional | 2.2.1 |
| Museum or Archives | Conditional | 2.2.1 |
| Park or Playground | Conditional | |
| Rink | Conditional | 2.2.1 |
| Swimming Pool | Conditional | 2.2.1 |
| Theatre | Conditional | 2.2.1 |
| Zoo or Botanical Garden | Conditional | 2.2.1 |
| Dwelling Uses | · | |
| Mixed-Use Residential Building | Conditional | 2.2.2, 2.2.3, 2.2.4 |

| Multiple Conversion Dwelling, resulting from the conversion of a building existing prior to June 18, 1956 Multiple Dwelling Powelling Conditional 2.2.4, 2.2.6 Principal Dwelling Unit with Lock-Off Unit Conditional Condit | | | Usa Specific |
|--|--|-------------|--------------------------|
| building existing prior to June 18, 1956 Multiple Dwelling Principal Dwelling Unit with Lock-Off Unit Residential Unit associated with and forming an integral part of an Artist Studio Seniors Supportive or Assisted Housing Institutional Uses Ambulance Station Child Day Care Facility Church Conditional Cond | Use | Approval | Use-Specific Regulations |
| Principal Dwelling Unit with Lock-Off Unit Residential Unit associated with and forming an integral part of an Artist Studio Seniors Supportive or Assisted Housing Conditional Institutional Uses Ambulance Station Child Day Care Facility Child Day Care Facility - Class B Detoxification Centre Group Residence Conditional Conditio | , | Conditional | 2.2.4, 2.2.5 |
| Residential Unit associated with and forming an integral part of an Artist Studio Seniors Supportive or Assisted Housing Institutional Uses Ambulance Station Conditional Child Day Care Facility Conditional Cond | Multiple Dwelling | Conditional | 2.2.4, 2.2.6 |
| Artist Studio Seniors Supportive or Assisted Housing Conditional Institutional Uses Ambulance Station Child Day Care Facility Conditional Church Conditional Community Care Facility - Class B Conditional Community Care Facility - Class B Conditional Community Care Facility - Class B Conditional Conditional Community Care Facility - Class B Conditional Conditional Community Care Facility - Class B Conditional Con | Principal Dwelling Unit with Lock-Off Unit | Conditional | 2.2.7 |
| Institutional Uses Ambulance Station Conditional 2.2.1 Child Day Care Facility Conditional 2.2.1 Church Conditional 2.2.1 Community Care Facility - Class B Conditional 2.2.1 Detoxification Centre Conditional 2.2.1 Group Residence Conditional 2.2.1 Hospital Conditional 2.2.1 Public Authority Use Conditional 2.2.1 School - Elementary or Secondary Conditional 2.2.1 School - University or College Conditional 2.2.1 Social Service Centre Conditional 2.2.1 Manufacturing Uses Clothing Manufacturing Conditional 2.2.1, 2.2.8 Miscellaneous Products Manufacturing - Class B Conditional 2.2.1, 2.2.8 Printing and Publishing Conditional 2.2.1, 2.2.8 Textile or Knit Goods Manufacturing Conditional 2.2.1, 2.2.8 Office Uses Coffice Uses Conditional 2.2.1, 2.2.8 Parking Uses Conditional 2.2.1, 2.2.8 Retail Uses Canabis Store Conditional 2.2.1 Farmers' Market Conditional 2.2.1 Farmers' Market Conditional 2.2.1 Farmers' Market Conditional 2.2.1 Gooditional 2.2.1 Gooditional 2.2.1 Conditional 2.2.1 | | Conditional | 2.2.1 |
| Ambulance Station Conditional 2.2.1 Child Day Care Facility Conditional 2.2.1 Church Community Care Facility - Class B Conditional 2.2.1 Detoxification Centre Conditional 2.2.1 Group Residence Conditional 2.2.1 Hospital Conditional 2.2.1 Public Authority Use Conditional 2.2.1 School - Elementary or Secondary Conditional 2.2.1 School - University or College Conditional 2.2.1 Social Service Centre Conditional 2.2.1 Manufacturing Uses Clothing Manufacturing Conditional 2.2.1 Miscellaneous Products Manufacturing - Class B Conditional 2.2.1, 2.2.8 Printing and Publishing Conditional 2.2.1, 2.2.8 Textile or Knit Goods Manufacturing Conditional 2.2.1, 2.2.8 Office Uses Cffice Uses Conditional 2.2.1, 2.2.8 Parking Uses Conditional 2.2.1 Farking Uses Cannabis Store Conditional 2.2.1 Farmers' Market Conditional 2.2.9 Furniture or Appliance Store Conditional 2.2.1 Gasoline Station - Full Serve Conditional | Seniors Supportive or Assisted Housing | Conditional | |
| Child Day Care Facility Church Conditional Church Community Care Facility - Class B Conditional Community Care Facility - Class B Conditional | Institutional Uses | | |
| Church Conditional 2.2.1 Community Care Facility - Class B Conditional 2.2.1 Detoxification Centre Conditional 2.2.1 Group Residence Conditional 2.2.1 Hospital Conditional 2.2.1 Public Authority Use Conditional 2.2.1 School - Elementary or Secondary Conditional 2.2.1 School - University or College Conditional 2.2.1 Social Service Centre Conditional 2.2.1 Manufacturing Uses Clothing Manufacturing Conditional 2.2.1, 2.2.8 Miscellaneous Products Manufacturing - Class B Conditional 2.2.1, 2.2.8 Printing and Publishing Conditional 2.2.1, 2.2.8 Textile or Knit Goods Manufacturing Conditional 2.2.1, 2.2.8 Office Uses Conditional 2.2.1, 2.2.8 Praking Uses Parking Uses Cannabis Store Conditional 2.2.1 Farmers' Market Conditional 2.2.1 Gasoline Station - Full Serve Conditional 2.2.1 Gasoline Station - Full Serve | Ambulance Station | Conditional | 2.2.1 |
| Community Care Facility - Class B Detoxification Centre Group Residence Conditional | Child Day Care Facility | Conditional | 2.2.1 |
| Detoxification Centre Group Residence Conditional | Church | Conditional | 2.2.1 |
| Group Residence Conditional | Community Care Facility - Class B | Conditional | 2.2.1 |
| Hospital Conditional 2.2.1 Public Authority Use Conditional 2.2.1 School - Elementary or Secondary Conditional 2.2.1 School - University or College Conditional 2.2.1 Social Service Centre Conditional 2.2.1 Manufacturing Uses Clothing Manufacturing Conditional 2.2.1, 2.2.8 Miscellaneous Products Manufacturing - Class B Conditional 2.2.1, 2.2.8 Printing and Publishing Conditional 2.2.1, 2.2.8 Textile or Knit Goods Manufacturing Conditional 2.2.1, 2.2.8 Office Uses Office Uses Conditional 2.2.1 Parking Uses Cannabis Store Conditional 2.2.1 Farmers' Market Conditional 2.2.1 Gasoline Station - Full Serve Conditional | Detoxification Centre | Conditional | 2.2.1 |
| Public Authority Use School - Elementary or Secondary Conditional | Group Residence | Conditional | 2.2.1 |
| School - Elementary or Secondary School - University or College Conditional | Hospital | Conditional | 2.2.1 |
| School - University or College Social Service Centre Conditional 2.2.1 Manufacturing Uses Clothing Manufacturing Conditional 2.2.1, 2.2.8 Miscellaneous Products Manufacturing - Class B Printing and Publishing Conditional 2.2.1, 2.2.8 Textile or Knit Goods Manufacturing Conditional Conditional 2.2.1, 2.2.8 Office Uses Office Uses Conditional | Public Authority Use | Conditional | 2.2.1 |
| Social Service Centre Manufacturing Uses Clothing Manufacturing Conditional | School - Elementary or Secondary | Conditional | 2.2.1 |
| Manufacturing Uses Clothing Manufacturing Conditional | School - University or College | Conditional | 2.2.1 |
| Clothing Manufacturing Miscellaneous Products Manufacturing - Class B Conditional | Social Service Centre | Conditional | 2.2.1 |
| Miscellaneous Products Manufacturing - Class B Printing and Publishing Conditional 2.2.1, 2.2.8 Textile or Knit Goods Manufacturing Conditional Conditional 2.2.1, 2.2.8 Conditional Conditional Conditional 2.2.1, 2.2.8 Conditional Conditional Conditional Conditional Conditional Retail Uses Cannabis Store Conditional | Manufacturing Uses | | |
| Printing and Publishing Conditional 2.2.1, 2.2.8 Textile or Knit Goods Manufacturing Conditional 2.2.1, 2.2.8 Conditional 2.2.1, 2.2.8 Office Uses Conditional 2.2.1 Parking Uses Parking Uses Conditional Retail Uses Cannabis Store Conditional Farmers' Market Conditional Furniture or Appliance Store Conditional | Clothing Manufacturing | Conditional | 2.2.1, 2.2.8 |
| Textile or Knit Goods Manufacturing Conditional 2.2.1, 2.2.8 Office Uses Office Uses Conditional 2.2.1 Parking Uses Parking Uses Conditional Retail Uses Cannabis Store Conditional Farmers' Market Conditional | Miscellaneous Products Manufacturing - Class B | Conditional | 2.2.1, 2.2.8 |
| Office Uses Office Uses Conditional 2.2.1 Parking Uses Parking Uses Conditional Retail Uses Cannabis Store Cannabis Store Conditional Farmers' Market Conditional Conditional 2.2.1 Farmers' Market Conditional Conditional Conditional Conditional Conditional Conditional Conditional Conditional Conditional | Printing and Publishing | Conditional | 2.2.1, 2.2.8 |
| Office Uses Conditional 2.2.1 Parking Uses Parking Uses Conditional Retail Uses Cannabis Store Cannabis Store Conditional Farmers' Market Conditional | Textile or Knit Goods Manufacturing | Conditional | 2.2.1, 2.2.8 |
| Parking Uses Parking Uses Conditional Retail Uses Cannabis Store Cannabis Store Conditional Farmers' Market Conditional Conditional Conditional Conditional Conditional Conditional Conditional Conditional Conditional | Office Uses | | |
| Parking Uses Retail Uses Cannabis Store Cannabis Store Conditional Earmers' Market Conditional | Office Uses | Conditional | 2.2.1 |
| Retail Uses Cannabis Store Conditional 2.2.1 Farmers' Market Conditional 2.2.9 Furniture or Appliance Store Conditional 2.2.1 Casoline Station - Full Serve Conditional | Parking Uses | | |
| Cannabis StoreConditional2.2.1Farmers' MarketConditional2.2.9Furniture or Appliance StoreConditional2.2.1Gasoline Station - Full ServeConditional | Parking Uses | Conditional | |
| Farmers' Market Conditional 2.2.9 Furniture or Appliance Store Conditional Conditional Conditional | Retail Uses | | |
| Furniture or Appliance Store Conditional 2.2.1 Gasoline Station - Full Serve Conditional | Cannabis Store | Conditional | 2.2.1 |
| Gasoline Station - Full Serve Conditional | Farmers' Market | Conditional | 2.2.9 |
| | Furniture or Appliance Store | Conditional | 2.2.1 |
| Gasoline Station - Split Island Conditional | Gasoline Station - Full Serve | Conditional | |
| | Gasoline Station - Split Island | Conditional | |

| | | Use-Specific |
|--|-------------|--------------|
| Use | Approval | Regulations |
| Grocery or Drug Store, except for Small-Scale Pharmacy | Outright | 2.2.1 |
| Grocery Store with Liquor Store | Conditional | 2.2.1 |
| Liquor Store | Conditional | 2.2.1 |
| Pawnshop | Conditional | 2.2.1 |
| Public Bike Share | Conditional | |
| Retail Store | Outright | 2.2.1 |
| Secondhand Store | Conditional | 2.2.1 |
| Small-Scale Pharmacy | Conditional | 2.2.1 |
| Vehicle Dealer | Conditional | |
| Service Uses | | |
| Animal Clinic | Conditional | 2.2.1 |
| Auction Hall | Conditional | 2.2.1 |
| Barber Shop or Beauty Salon | Outright | 2.2.1 |
| Beauty and Wellness Centre | Outright | 2.2.1 |
| Bed and Breakfast Accommodation | Conditional | 2.2.1 |
| Catering Establishment | Conditional | 2.2.1 |
| Funeral Home | Conditional | 2.2.1 |
| Laundromat or Dry Cleaning Establishment | Outright | 2.2.1 |
| Motor Vehicle Repair Shop | Conditional | 2.2.1 |
| Motor Vehicle Wash | Conditional | 2.2.1 |
| Neighbourhood Public House | Conditional | |
| Photofinishing or Photography Studio | Outright | 2.2.1 |
| Print Shop | Conditional | 2.2.1 |
| Repair Shop - Class B | Outright | 2.2.1 |
| Restaurant - Class 1 | Conditional | |
| School - Arts or Self-Improvement | Conditional | 2.2.1 |
| School - Business | Conditional | 2.2.1 |
| School - Vocational or Trade | Conditional | 2.2.1 |
| Short Term Rental Accommodation | Conditional | 2.2.1 |
| Sign Painting Shop | Conditional | 2.2.1 |
| Utility and Communication Uses | | |
| Public Utility | Conditional | 2.2.1 |
| Radiocommunication Station | Conditional | 2.2.1 |
| Recycling Depot | Conditional | 2.2.1 |

| Use | Approval | Use-Specific Regulations |
|---|-------------|-----------------------------|
| Wholesale Uses | | |
| Wholesaling - Class A | Conditional | 2.2.1 |
| Wholesaling - Class B | Conditional | 2.2.1 |
| uncategorized | | |
| Accessory Buildings, customarily ancillary to any use listed in this section 2.1 | Outright | 2.2.1, 2.2.10 |
| Accessory Uses, customarily ancillary to any outright approval use listed in this section 2.1 | Outright | 2.2.1, 2.2.11 |
| Accessory Uses, customarily ancillary to any conditional approval use listed in this section 2.1 | Conditional | 2.2.1, 2.2.12 |
| Any other use that is not specifically listed and defined as a use in Section 2 of this by-law | Conditional | 2.2.1, 2.2.13 |
| Deposition or extraction of material, which alters the configuration of the land | Conditional | |

2.2 Use-Specific Regulations

- 2.2.1 All commercial uses listed in section **2.1** of this schedule must be carried on wholly within a completely enclosed building, other than the following:
 - (a) arts and culture event;
 - (b) display of flowers, plants, fruits and vegetables;
 - (c) farmers' market;
 - (d) gasoline station full serve;
 - (e) gasoline station split island;
 - (f) neighbourhood public house;
 - (g) outdoor eating area in combination with a club, grocery or drug store, or retail store, subject to any conditions that the Director of Planning considers necessary, having regard to the area and location of the eating area with respect to adjoining sites, the hours of operation and the intent of this schedule;
 - (h) parking and loading facilities;
 - (i) public bike share;
 - (j) restaurant class 1;
 - (k) urban farm class B; and
 - (I) vehicle dealer,

except that the Director of Planning may vary this regulation to permit the outdoor display of retail goods, and the Director of Planning may impose any conditions that the Director of Planning considers necessary, having regard to the types of merchandise, the area and location of the display with respect to adjoining sites, the hours of operation and the intent of this schedule.

- 2.2.2 Any of the non-dwelling uses listed in section **2.1** of this schedule are permitted in a mixed-use residential building.
- 2.2.3 No portion of the first storey of a mixed-use residential building, to a depth of 10.7 m from the front wall of the building and extending across its full width, may be used for residential purposes except for entrances to the residential portion.
- 2.2.4 Development on any site consisting of 3 or more dwelling units that:
 - (a) requires the demolition, or change of use or occupancy of a rental housing unit on that site; or
 - (b) would have required such demolition, or change of use or occupancy had a person, during the 3 years preceding the date of application for a development permit, not demolished 1 or more rental housing units or changed their use or occupancy,

is subject to the Rental Housing Stock Official Development Plan.

- 2.2.5 Multiple conversion dwelling, resulting from the conversion of a building existing prior to June 18, 1956, may be permitted if:
 - (a) the Director of Planning considers:
 - (i) the quality and liveability of the resulting units,
 - (ii) the suitability of the building for conversion in terms of age and size, and
 - (iii) the impact of the conversion on adjacent properties and the character of the area; and
 - (b) there are no additions to the building.
- 2.2.6 Multiple dwelling may be permitted if the Director of Planning considers the site suitable for dwelling use.
- 2.2.7 Principal dwelling unit with lock-off unit may be permitted only in a multiple dwelling or mixed-use residential building.
- 2.2.8 Manufacturing uses may be permitted only if:
 - (a) the total floor area of manufacturing uses does not exceed 300 m²;
 - (b) the portion of the first storey of a building to a depth of 4.5 m from the front wall of the building and extending across its full width is used for ancillary retailing purposes, except for:
 - (i) entrances to the manufacturing portion of the building, and
 - (ii) display features that, in the opinion of the Director of Planning, benefit pedestrian character,

- unless the applicant can demonstrate, to the satisfaction of the Director of Planning, that the site is located in a block predominantly developed with auto-oriented retailing or general business commercial uses and that deletion of the required retailing would not adversely affect adjacent uses; and
- (c) the Director of Planning is satisfied that there will be no undue adverse impact on uses within the building or on an abutting site.
- 2.2.9 Farmers' market may be permitted if the Director of Planning considers the appropriateness of the use with respect to compatibility with nearby sites, parking, traffic, noise, hours of operation, size of facility and pedestrian amenity.
- 2.2.10 Accessory buildings customarily ancillary to any uses listed in section 2.1 of this schedule are permitted as an outright approval use if:
 - (a) no accessory building exceeds 3.7 m in height measured to:
 - (i) the highest point of a flat roof,
 - (ii) the deck line of a mansard roof, or
 - (iii) the mean height between the eaves and the ridge of a gable, hip or gambrel roof,
 - provided that no portion of an accessory building exceeds 4.6 m in building height;
 - (b) all accessory buildings are located:
 - (i) in the rear yard, and
 - (ii) at least 3.1 m from the ultimate centre line of any rear or flanking lane; and
 - (c) the total floor area of all accessory buildings, measured to the extreme outer limits of the building, does not exceed 15% of the total site area,
 - except that the Director of Planning may vary the maximum height, the location regulations, and the floor area regulations to a maximum total floor area not exceeding 33.3% of the gross floor area of the principal use.
- 2.2.11 Accessory uses customarily ancillary to any use listed in section 2.1 of this schedule are permitted provided that the total floor area of all accessory uses does not exceed 25% of the gross floor area of the principal use, unless permitted as an outright approval use pursuant to section 2.1 of this schedule, except that the Director of Planning may vary the floor area regulations to a maximum total floor area not exceeding 33.3% of the gross floor area of the principal use.
- 2.2.12 Accessory uses customarily ancillary to any conditional approval use listed in section **2.1** of this schedule must comply with the provisions in section **2.2.11** above.
- 2.2.13 Any other use that is not specifically listed and defined as a use in **Section 2** of this by-law may be permitted if the Director of Planning considers the use to be comparable in nature to the uses listed in this schedule, having regard to the intent of this schedule.

3 DENSITY, FORM AND PLACEMENT REGULATIONS

This section contains density, form and placement regulations organized by use.

3.1 Mixed-Use Residential Building that is a Residential Rental Tenure Building

Mixed-use residential building that is a residential rental tenure building is subject to the following regulations. For the purposes of this schedule, "residential rental tenure building" means a building:

- (a) that is located outside of sub-area A, which is illustrated in Map 1: Sub-Area A at the end of this schedule:
- (b) that is a mixed-use residential building and contains at least 3 dwelling units;
- (c) where all of the dwelling units are non-stratified and secured as residential rental tenure;
- (d) where at least 35% of the total dwelling units have 2 or more bedrooms; and
- (e) where the third storey and above, measured from the front property line, is limited to dwelling use only.

3.1.1 Density and Floor Area

- 3.1.1.1 The maximum floor space ratio is 3.50 for all uses combined, provided that the floor space ratio for non-dwelling uses on the first storey facing the street is at least 0.35.
- 3.1.1.2 Despite section **3.1.1.1** above, for a corner site, the maximum floor space ratio is 3.70 for all uses combined, provided that:
 - (a) the floor space ratio for non-dwelling uses on the first storey facing the street is at least 0.35;
 - (b) the length of the front property line facing the street is at least 45.7 m; and
 - (c) the site has a minimum site area of 1,672 m².
- 3.1.1.3 Despite sections **3.1.1.1** and **3.1.1.2** above, the Director of Planning may increase the permitted floor space ratio by up to 0.05 for exterior circulation located above the first storey.

3.1.2 Building Form and Placement

| | Regulations | C-2B |
|---------|--|----------------------|
| 3.1.2.1 | Maximum unit frontage for any commercial use | 15.3 m |
| 3.1.2.2 | Maximum building height: | |
| | (a) where the floor-to-floor height for non-dwelling uses located on the first storey, facing the street is: | |
| | (i) 5.2 m or greater | 22.0 m and 6 storeys |
| | (ii) less than 5.2 m | 19.8 m and 6 storeys |
| | (b) for portions of a building located within 4.6 m of the ultimate rear property line | 6.1 m |
| 3.1.2.3 | Minimum front yard depth | 2.5 m |
| 3.1.2.4 | Minimum side yard width for a side yard that: | |
| | (a) adjoins a site located in any RM district, without the intervention of a lane | 1.5 m |
| | (b) adjoins a site located in any RA, R1 or RT district, without the intervention of a lane | 0.9 m |
| | (c) does not adjoin a site located in an R district | not required |
| 3.1.2.5 | Minimum rear yard depth and rear setback for portions of a building: | |
| | (a) containing non-dwelling uses only, and less than 6.1 m in height | 1.5 m |
| | (b) containing non-dwelling uses only, and 6.1 m or more in height | 4.6 m |
| | (c) containing dwelling uses | 4.6 m |

Building Height

- 3.1.2.6 Building height in section 3.1.2.2(a) above is measured from a plane formed by lines extending horizontally back from the officially established building grades at the front property line.
- 3.1.2.7 The maximum building height in section 3.1.2.2(b) above does not apply to portions of buildings where the rear yard has been decreased under section 3.1.2.14 below.
- 3.1.2.8 Despite the maximum building height in sections 3.1.2.2 and 3.1.2.7 above, no portion of the building may extend above an envelope formed by a vertical line measuring 15.3 m in height at the front property line and a plane formed by an angle of 135 degrees measured from the vertical, except where:
 - (a) the site frontage faces a street:
 - (i) with a total width measuring 24.4 m or greater, measured from property line to property line or, where any building lines exist, measured from the building line or lines, and
 - (ii) generally running north-south; or
 - (b) the site frontage faces a street with a total width measuring more than 27.5 m, measured from property line to property line or, where any building lines exist, measured from the building line or lines.

Diagram: Maximum building height for residential rental tenure building

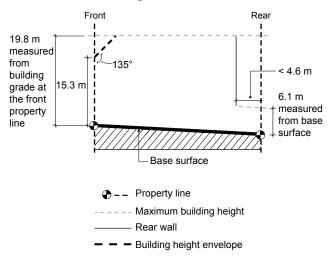
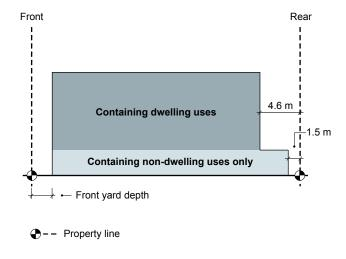


Diagram: Front yard, rear yard and rear setback for a building where the first floor contains non-dwelling uses only



Front Yard

3.1.2.9 The Director of Planning may decrease the minimum front yard depth if the Director of Planning considers the intent of this schedule and all applicable Council policies and guidelines.

Side Yard and Side Setback

3.1.2.10 Despite the minimum side yard width in section **3.1.2.4(c)** above, where a side yard is provided, although not required, the minimum side yard width is 0.9 m.

- 3.1.2.11 Despite the minimum side yard width in sections **3.1.2.4** and **3.1.2.10** above, in the case of a corner site, the exterior side yard requirements are the same as the front yard requirements in sections **3.1.2.3** and **3.1.2.9** above.
- 3.1.2.12 For any parking area on a corner site, a setback of 1.2 m from the side property line abutting the flanking street is required.

Rear Yard and Rear Setback

- 3.1.2.13 Despite the minimum rear yard depth and rear setback in section 3.1.2.5(a) above, if the rear of the site adjoins the side yard of a site located in an R district, without the intervention of a lane, the minimum rear yard depth and rear setback is 3.1 m.
- 3.1.2.14 Despite the minimum rear yard depth and rear setback in sections 3.1.2.5(b) and 3.1.2.5(c) above, in the case of a corner site, the rear yard depth and rear setback may be decreased to a minimum of 1.5 m if the portion of the building for which the rear yard is decreased:
 - (a) is located at least 22.8 m from an adjoining site; and
 - (b) does not exceed 25.3 m in width, measured from the ultimate exterior side property line,
 - except that if the rear of the site adjoins the side yard of a site located in an R district, without the intervention of a lane, the rear yard depth and rear setback may not be decreased.
- 3.1.2.15 Despite the minimum rear yard depth and rear setback in section **3.1.2.5(c)** above, roof decks and balconies may project into the setback.

Discretion to Vary Other Regulations

- 3.1.2.16 The Director of Planning may vary any regulation in this section **3.1** for mixed-use residential building, residential unit associated with and forming an integral part of an artist studio, and office uses if, in determining the amount of any variation that may be permitted, the Director of Planning where applicable, considers the amount and quality in the provision of:
 - (a) landscaping;
 - (b) usable resident open space provided by balconies, decks, roof decks and courtyards;
 - (c) individual dwelling units and residential units associated with and forming an integral part of an artist studio; and
 - (d) light and air available to individual dwelling units and residential units associated with and forming an integral part of an artist studio.

3.2 Other Uses

Uses not regulated by section 3.1 of this schedule are subject to the following regulations.

3.2.1 Density and Floor Area

- 3.2.1.1 The maximum floor space ratio is 1.50 for dwelling uses other than mixed-use residential building and residential unit associated with and forming an integral part of an artist studio.
- 3.2.1.2 The maximum floor space ratio is 2.50 for all other uses combined, subject to the following allocations:
 - (a) the maximum floor space ratio for non-dwelling uses is:
 - (i) 1.00 if they are located on the ground or first floor, and
 - (ii) 0.50 if they are located on the second floor; and
 - (b) the maximum floor space ratio for dwelling uses if they are located on the second floor or higher is:
 - (i) 1.00, if the second floor contains up to 0.50 floor space ratio of non-dwelling use in accordance with section 3.2.1.2(a)(ii) above, or
 - (ii) 1.50, if the second floor does not contain non-dwelling uses in accordance with section 3.2.1.2(a)(ii) above.
- 3.2.1.3 For the purposes of section **3.2.1.2** above, where there is a residential unit associated with and forming an integral part of an artist studio, the artist studio is also considered a dwelling use.

3.2.2 Building Form and Placement

| | Regulations | С-2В |
|---------|---|--------------|
| 3.2.2.1 | Maximum unit frontage for any commercial use | 15.3 m |
| 3.2.2.2 | Maximum building height | 12.2 m |
| 3.2.2.3 | Minimum front yard depth | 2.5 m |
| 3.2.2.4 | Minimum side yard width for a side yard that: | |
| | (a) adjoins a site located in any RM district, without the intervention of a lane | 1.5 m |
| | (b) adjoins a site located in any RA, R1 or RT district, without the intervention of a lane | 0.9 m |
| | (c) does not adjoin a site located in an R district | not required |

| | Regulations | С-2В |
|---------|--|-------|
| 3.2.2.5 | Minimum rear yard depth and rear setback for portions of a | |
| | building: | |
| | (a) containing non-dwelling uses only | 1.5 m |
| | (b) containing dwelling uses | 4.6 m |

Building Height

- 3.2.2.6 Despite the maximum building height in section 3.2.2.2 above, in the case of a site fronting on a street generally running eastwest, no portion of a building may extend above the envelope formed by a vertical line measuring 7.3 m in height at the north property line and a plane formed by an angle of 120 degrees measured from the vertical and having its vertex at the maximum building height permitted at the north property line.
- 3.2.2.7 The Director of Planning or Development
 Permit Board may increase the maximum
 building height to a height not exceeding
 15.3 m and may permit a building that
 exceeds the required envelope if the Director
 of Planning or Development Permit Board
 considers:
 - the height, bulk and location of the building and its impact on the site, surrounding buildings and streets, and existing views;
 - (b) the amount of open space, including plazas, and the impact of overall design on the general amenity of the area;
 - (c) the relationship of the development with nearby residential areas; and
 - (d) the intent of this schedule, all applicable Council policies and guidelines, and the submission of any advisory group, property owner or tenant.

Diagram: Maximum building height for a site fronting on a street generally running east-west

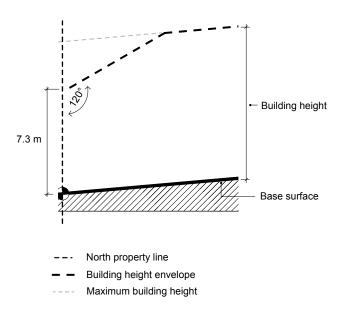
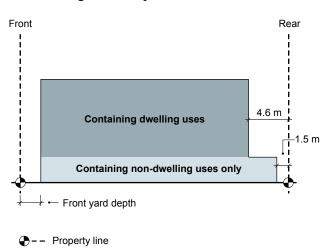


Diagram: Front yard, rear yard and rear setback for a building where the first floor contains non-dwelling uses only



Front Yard

3.2.2.8 The Director of Planning may decrease the minimum front yard depth if the Director of Planning considers the intent of this schedule and all applicable Council policies and guidelines.

Side Yard and Side Setback

- 3.2.2.9 Despite the minimum side yard width in section 3.2.2.4(c) above, where a side yard is provided, although not required, the minimum side yard width is 0.9 m.
- 3.2.2.10 Despite the minimum side yard width in sections 3.2.2.4 and 3.2.2.9 above, on a corner site, the exterior side yard requirements are the same as the front yard requirements in sections 3.2.2.3 and 3.2.2.8 above.
- 3.2.2.11 For any parking area on a corner site, a side setback of 1.2 m from the side property line abutting the flanking street is required.

Rear Yard and Rear Setback

3.2.2.12 Despite the minimum rear yard depth and rear setback in section 3.2.2.5(b) above, roof decks and balconies may project into the setback.

Discretion to Vary Other Regulations

- 3.2.2.13 The Director of Planning may vary any regulation in this section **3.2** for mixed-use residential building, residential units associated with and forming an integral part of an artist studio, and office uses if, in determining the amount of any variation that may be permitted, the Director of Planning where applicable, considers the amount and quality in the provision of:
 - (a) landscaping;
 - (b) usable resident open space provided by balconies, decks, roof decks and courtyards;
 - (c) individual dwelling units and residential units associated with and forming an integral part of an artist studio; and
 - (d) light and air available to individual dwelling units and residential units associated with and forming an integral part of an artist studio.

4 GENERAL REGULATIONS

All uses in this district are subject to the following regulations.

4.1 Computation of Floor Area

- 4.1.1 Computation of floor area must include all floors of all buildings, including accessory buildings, both above and below ground level, measured to the extreme outer limits of the building.
- 4.1.2 Computation of floor area must exclude:
 - (a) balconies and decks, and any other appurtenances that the Director of Planning considers similar to the foregoing, provided that the total area of these exclusions does not exceed 8% of the permitted floor area:
 - (b) patios and roof decks, if the Director of Planning considers the impact on privacy and overlook;
 - (c) where floors are used for off-street parking and loading, the taking on or discharging of passengers, bicycle storage, heating and mechanical equipment, or uses that the Director of Planning considers similar to the foregoing, those floors or portions thereof, which are located:
 - (i) at or below the base surface, provided that the maximum exclusion for a parking space does not exceed 7.3 m in length, or
 - (ii) above the base surface and where developed as off-street parking are located in an accessory building situated in the rear yard, provided that the maximum exclusion for a parking space does not exceed 7.3 m in length;
 - (d) amenity areas, including child day care facilities, recreation facilities and meeting rooms accessory to a dwelling use, to a maximum floor area of 10% of the total permitted floor area if, in the case of child day care facilities, the Director of Planning is satisfied that there is a need for a child day care facility in the immediate neighbourhood; and
 - (e) all residential storage area above or below base surface, except that if the residential storage area above base surface exceeds 3.7 m² per dwelling unit, there will be no exclusion for any of the residential storage area above base surface for that unit.
- 4.1.3 For a building other than a residential rental tenure buildings, the Director of Planning may permit enclosed residential balconies to be excluded in the computation of floor area if the Director of Planning considers the intent of this schedule and all applicable Council policies and guidelines and approves the design of any balcony enclosure, except that:
 - (a) the total area of all open and enclosed balcony or deck exclusions may not exceed 8% of the permitted residential floor area; and
 - (b) no more than 50% of the excluded balcony floor area may be enclosed.

4.2 Horizontal Angle of Daylight

- 4.2.1 Each habitable room must have at least 1 window on an exterior wall of a building.
- 4.2.2 For the purposes of section 4.2.1 above, habitable room means any room except a bathroom or kitchen.
- 4.2.3 Each exterior window must be located so that a plane or planes extending from the window and formed by an angle of 50 degrees, or 2 angles with a sum of 70 degrees, will encounter no obstruction over a distance of 24.0 m.
- 4.2.4 The plane or planes referred to in section **4.2.3** above must be measured horizontally from the centre of the bottom of each window.
- 4.2.5 An obstruction referred to in section 4.2.3 above means:
 - (a) any part of the same building excluding permitted projections; or
 - (b) the largest building permitted on any adjoining site.
- 4.2.6 The Director of Planning may vary the horizontal angle of daylight requirement if:
 - (a) the Director of Planning considers all applicable Council policies and guidelines; and
 - (b) the minimum distance of unobstructed view is at least 3.7 m.

4.3 Dedication of Land

4.3.1 Statutory Right of Way for Sidewalk and Boulevard Purposes

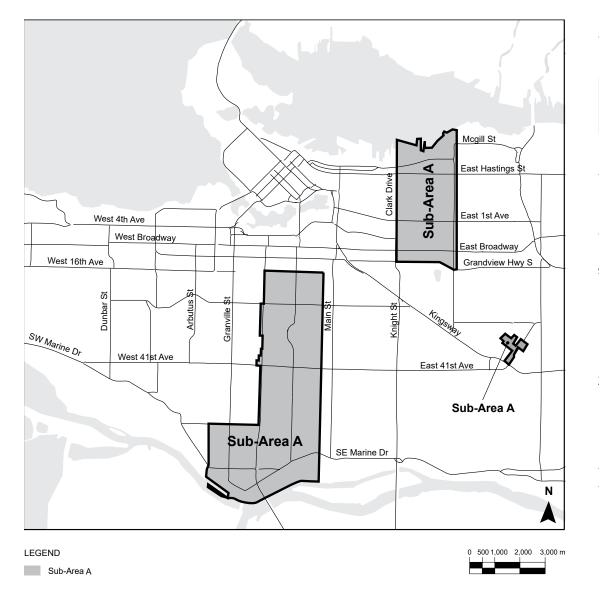
- 4.3.1.1 For all new buildings, a surface statutory right of way on a portion of the site must be provided to the City for sidewalk and boulevard improvements to achieve a distance of 2.5 m from the front property line.
- 4.3.1.2 Despite section **4.3.1.1** above, the Director of Planning or Development Permit Board may permit a reduced surface statutory right of way if the Director of Planning or Development Permit Board considers the intent of this schedule and all applicable Council policies and guidelines.

5 RELAXATIONS

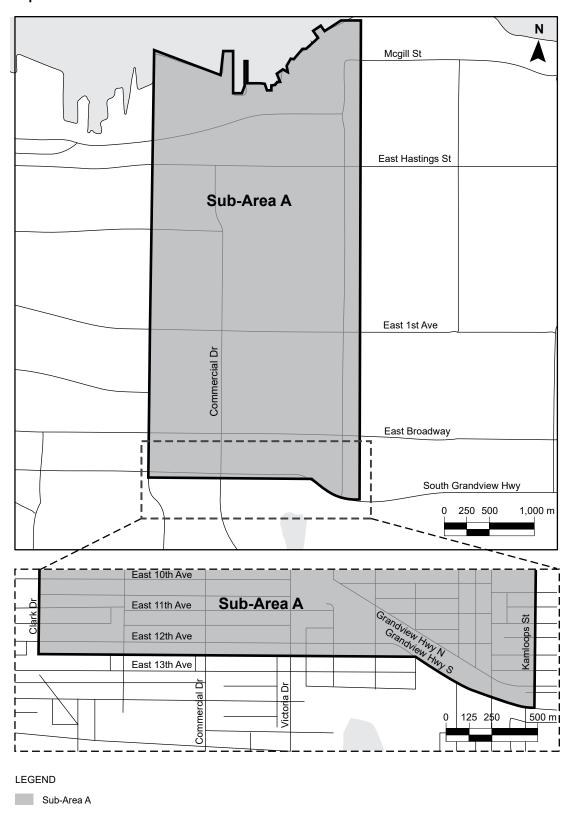
- 5.1 The Director of Planning may relax the maximum unit frontage regulation in sections **3.1.2.1** and **3.2.2.1** of this schedule if:
 - (a) a pedestrian amenity area such as a courtyard or resting area is provided, or pedestrian interest is otherwise maintained; and
 - (b) the Director of Planning considers the intent of this schedule and all applicable Council policies and guidelines.

Map 1: Sub-Area A

Sub-area A, as shown in Map 1 below, is further illustrated by Maps 1A, 1B, 1C, 1D and 1E.

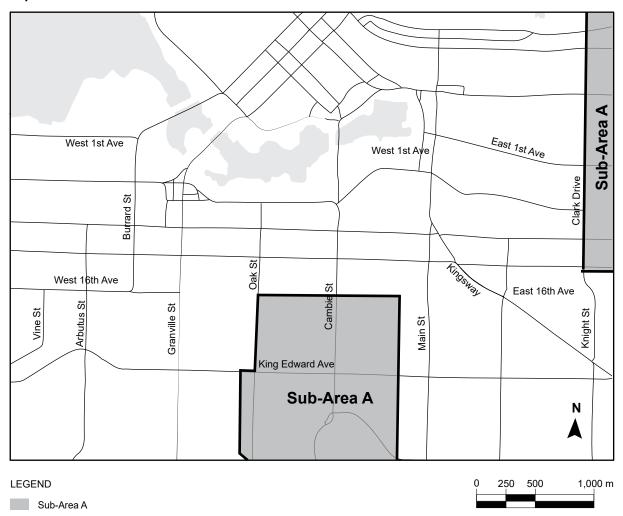


Map 1A: Sub-Area A

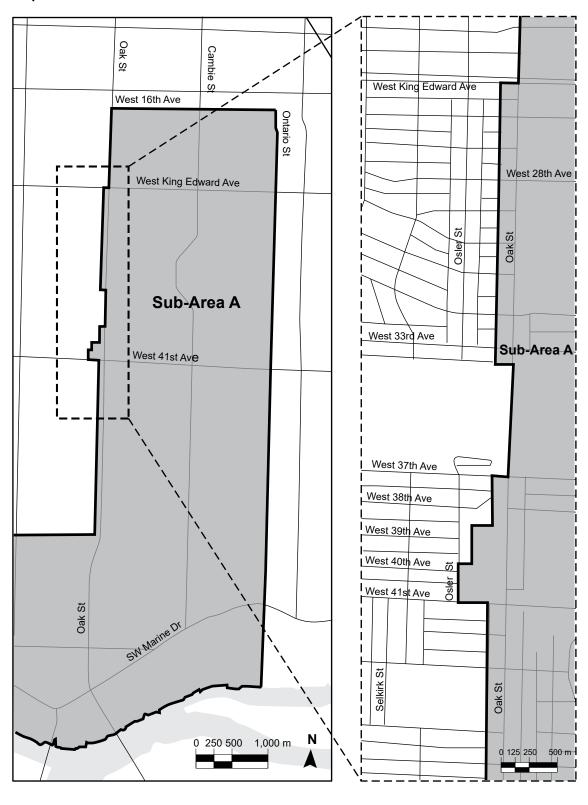


City of Vancouver Zoning and Development By-law

Map 1B: Sub-Area A



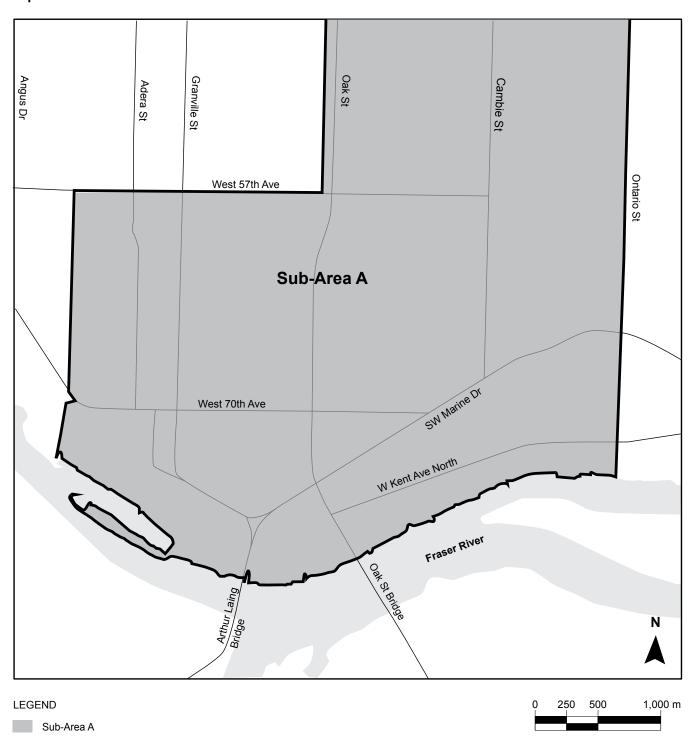
Map 1C: Sub-Area A



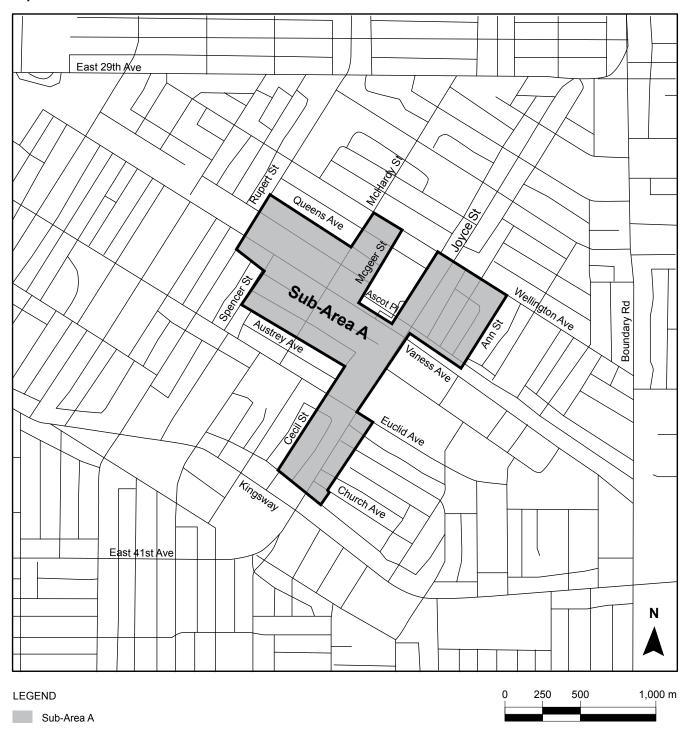
LEGEND

Sub-Area A

Map 1D: Sub-Area A



Map 1E: Sub-Area A



C-2C

District Schedule

1 INTENT AND OVERVIEW

1.1 Intent

The intent of this schedule is to provide for a wide range of goods and services, to maintain commercial uses that require central locations to serve larger neighbourhoods, districts or communities, and to encourage creation of a pedestrian-oriented district shopping area by allowing more residential floor area and limiting the floor area for office uses. In addition, this schedule encourages mixed-use residential buildings that contain secure rental housing by including provisions for residential rental tenure buildings.

Without limitation, applicable Council policies and guidelines for consideration include the C-2B, C-2C and C-2C1 Guidelines, C-2C Broadway and Commercial Drive, Brewery Creek IC-3, C-3A, C-2C and RM-4/4N Guidelines and C-2, C-2B, C-2C, and C-2C1 Guidelines for Residential Rental Tenure Buildings.

1.2 Overview

The table below provides an overview of outright and conditional approval uses in the C-2C district, categorized by the minimum site area required, where applicable. Applicable density, form and placement regulations in section 3 of this schedule are cross-referenced in the third column.

| Minimum Site Area | Use | Density, Form and Placement Regulations |
|----------------------|---|---|
| | Mixed-Use Residential Building that is a residential rental tenure building | 3.1 |
| | Other uses in section 2.1 of this schedule | 3.2 |

2 USE REGULATIONS

2.1 Outright and Conditional Approval Uses

All outright and conditional approval uses are subject to all other provisions of this by-law, including **Section 2**, **Section 10** and **Section 11**, and compliance with the regulations of this schedule including section **2.2**.

The uses identified in the table below as outright approval uses are permitted in this district and will be issued a permit.

The uses identified in the table below as conditional approval uses may be approved in this district by the Director of Planning or Development Permit Board, with or without conditions, if the Director of Planning or Development Permit Board considers:

- (a) the intent of this schedule and all applicable Council policies and guidelines; and
- (b) the submission of any advisory group, property owner or tenant; and
- (c) the amount of open space, including plazas, and landscaping being provided and the impact of the development on the character of the community.

Uses are listed under their general land use category. Applicable use-specific regulations in section 2.2 of this schedule are cross-referenced in the third column. Cross-references to applicable use-specific regulations are provided for information purposes only and do not form part of this by-law.

| Use | Approval | Use-Specific Regulations |
|---|-------------|-------------------------------|
| Agricultural Uses | | |
| Urban Farm - Class B | Conditional | |
| Cultural and Recreational Uses | | |
| Artist Studio | Conditional | 2.2.1 |
| Arts and Culture Event | Outright | 2.2.1 |
| Billiard Hall | Conditional | 2.2.1 |
| Bowling Alley | Conditional | 2.2.1 |
| Club | Conditional | 2.2.1 |
| Community Centre or Neighbourhood House | Conditional | 2.2.1 |
| Fitness Centre | Conditional | 2.2.1 |
| Hall | Conditional | 2.2.1 |
| Library | Conditional | 2.2.1 |
| Museum or Archives | Conditional | 2.2.1 |
| Park or Playground | Conditional | |
| Rink | Conditional | 2.2.1 |
| Swimming Pool | Conditional | 2.2.1 |
| Theatre | Conditional | 2.2.1 |
| Zoo or Botanical Garden | Conditional | 2.2.1 |
| Dwelling Uses | · | |
| Mixed-Use Residential Building | Conditional | 2.2.2, 2.2.3, 2.2.4, 2.2.5 |

| Use | Approval | Use-Specific Regulations |
|--|---|--|
| Multiple Conversion Dwelling, resulting from the conversion of a building existing prior to June 18, 1956 | Conditional | 2.2.5, 2.2.6 |
| Principal Dwelling Unit with Lock-Off Unit | Conditional | 2.2.3, 2.2.4, 2.2.7 |
| Residential Unit associated with and forming an integral part of an Artist Studio | Conditional | 2.2.1 |
| Seniors Supportive or Assisted Housing | Conditional | |
| Institutional Uses | | |
| Ambulance Station | Conditional | 2.2.1 |
| Child Day Care Facility | Conditional | 2.2.1 |
| Church | Conditional | 2.2.1 |
| Community Care Facility - Class B | Conditional | 2.2.1 |
| Group Residence | Conditional | 2.2.1 |
| Public Authority Use | Conditional | 2.2.1 |
| School - Elementary or Secondary | Conditional | 2.2.1 |
| School - University or College | Conditional | 2.2.1 |
| Social Service Centre | Conditional | 2.2.1 |
| Office Uses | | |
| Office Uses | Conditional | 2.2.1, 2.2.8 |
| Retail Uses | | |
| Cannabis Store | Conditional | 2.2.1 |
| Farmana, Mandant | Conditional | 2.2.9 |
| Farmers' Market | 00.10.10.10.1 | |
| Furniture or Appliance Store | Conditional | 2.2.1 |
| | | |
| Furniture or Appliance Store | Conditional | |
| Furniture or Appliance Store Gasoline Station - Full Serve | Conditional Conditional | |
| Furniture or Appliance Store Gasoline Station - Full Serve Gasoline Station - Split Island | Conditional Conditional Conditional | 2.2.1 |
| Furniture or Appliance Store Gasoline Station - Full Serve Gasoline Station - Split Island Grocery or Drug Store, except for Small-Scale Pharmacy | Conditional Conditional Conditional Outright | 2.2.1 |
| Furniture or Appliance Store Gasoline Station - Full Serve Gasoline Station - Split Island Grocery or Drug Store, except for Small-Scale Pharmacy Grocery Store with Liquor Store | Conditional Conditional Conditional Outright Conditional | 2.2.1 2.2.1 2.2.1 |
| Furniture or Appliance Store Gasoline Station - Full Serve Gasoline Station - Split Island Grocery or Drug Store, except for Small-Scale Pharmacy Grocery Store with Liquor Store Liquor Store | Conditional Conditional Conditional Outright Conditional Conditional | 2.2.1 2.2.1 2.2.1 2.2.1 |
| Furniture or Appliance Store Gasoline Station - Full Serve Gasoline Station - Split Island Grocery or Drug Store, except for Small-Scale Pharmacy Grocery Store with Liquor Store Liquor Store Pawnshop | Conditional Conditional Conditional Outright Conditional Conditional Conditional | 2.2.1 2.2.1 2.2.1 2.2.1 |
| Furniture or Appliance Store Gasoline Station - Full Serve Gasoline Station - Split Island Grocery or Drug Store, except for Small-Scale Pharmacy Grocery Store with Liquor Store Liquor Store Pawnshop Public Bike Share | Conditional Conditional Conditional Outright Conditional Conditional Conditional Conditional | 2.2.1 2.2.1 2.2.1 2.2.1 2.2.1 |
| Furniture or Appliance Store Gasoline Station - Full Serve Gasoline Station - Split Island Grocery or Drug Store, except for Small-Scale Pharmacy Grocery Store with Liquor Store Liquor Store Pawnshop Public Bike Share Retail Store | Conditional Conditional Conditional Outright Conditional Conditional Conditional Conditional Conditional Conditional Conditional | 2.2.1 2.2.1 2.2.1 2.2.1 2.2.1 |
| Furniture or Appliance Store Gasoline Station - Full Serve Gasoline Station - Split Island Grocery or Drug Store, except for Small-Scale Pharmacy Grocery Store with Liquor Store Liquor Store Pawnshop Public Bike Share Retail Store Secondhand Store | Conditional Conditional Conditional Outright Conditional Conditional Conditional Conditional Conditional Conditional Conditional Outright Conditional | 2.2.1 2.2.1 2.2.1 2.2.1 2.2.1 2.2.1 |

| Use | Approval | Use-Specific Regulations |
|---|-------------|-----------------------------|
| Auction Hall | Conditional | 2.2.1 |
| Barber Shop or Beauty Salon | Outright | 2.2.1 |
| Beauty and Wellness Centre | Outright | 2.2.1 |
| Bed and Breakfast Accommodation | Conditional | 2.2.1 |
| Catering Establishment | Conditional | 2.2.1 |
| Laundromat or Dry Cleaning Establishment | Outright | 2.2.1 |
| Neighbourhood Public House | Conditional | |
| Photofinishing or Photography Studio | Outright | 2.2.1 |
| Print Shop | Conditional | 2.2.1 |
| Repair Shop - Class B | Outright | 2.2.1 |
| Restaurant - Class 1 | Conditional | |
| School - Arts or Self-Improvement | Conditional | 2.2.1 |
| School - Business | Conditional | 2.2.1 |
| School - Vocational or Trade | Conditional | 2.2.1 |
| Short Term Rental Accommodation | Conditional | 2.2.1 |
| Utility and Communication Uses | | |
| Public Utility | Conditional | 2.2.1 |
| Radiocommunication Station | Conditional | 2.2.1 |
| Recycling Depot | Conditional | 2.2.1 |
| uncategorized | | |
| Accessory Buildings, customarily ancillary to any use listed in this section 2.1 | Outright | 2.2.1, 2.2.10 |
| Accessory Uses, customarily ancillary to any outright approval use listed in this section 2.1 | Outright | 2.2.1, 2.2.11 |
| Accessory Uses, customarily ancillary to any conditional approval use listed in this section 2.1 | Conditional | 2.2.1, 2.2.12 |
| Any other use that is not specifically listed and defined as a use in Section 2 of this by-law | Conditional | 2.2.1, 2.2.13 |
| Deposition or extraction of material, which alters the configuration of the land | Conditional | 2.2.1 |

2.2 Use-Specific Regulations

2.2.1 All commercial uses listed in section **2.1** of this schedule must be carried on wholly within a completely enclosed building, other than the following:

- (a) arts and culture event;
- (b) display of flowers, plants, fruits and vegetables;
- (c) farmers' market;
- (d) gasoline station full serve;
- (e) gasoline station split island;
- (f) neighbourhood public house;
- (g) outdoor eating area in combination with a club, grocery or drug store, or retail store, subject to any conditions that the Director of Planning considers necessary, having regard to the area and location of the eating area with respect to adjoining sites, the hours of operation and the intent of this schedule;
- (h) parking and loading facilities;
- (i) public bike share;
- (j) restaurant class 1; and
- (k) urban farm class B,

except that the Director of Planning may vary this regulation to permit the outdoor display of retail goods and the Director of Planning may impose any conditions that the Director of Planning considers necessary, having regard to the types of merchandise, the area and location of the display with respect to adjoining sites, the hours of operation and the intent of this schedule.

- 2.2.2 Any of the non-dwelling uses listed in section **2.1** of this schedule are permitted in a mixed-use residential building.
- 2.2.3 No portion of the first storey of a mixed-use residential building, to a depth of 10.7 m from the front wall of the building and extending across its full width, may be used for residential purposes except for entrances to the residential portion.
- 2.2.4 Only dwelling uses are permitted on the third floor of any building, except that the Director of Planning may vary this requirement if the Director of Planning is satisfied that dwelling use is inappropriate or impractical.
- 2.2.5 Development on any site consisting of 3 or more dwelling units that:
 - (a) requires the demolition, or change of use or occupancy of a rental housing unit on that site; or
 - (b) would have required such demolition, or change of use or occupancy had a person, during the 3 years preceding the date of application for a development permit, not demolished 1 or more rental housing units or changed their use or occupancy,

is subject to the Rental Housing Stock Official Development Plan.

2.2.6 Multiple conversion dwelling, resulting from the conversion of a building existing prior to June 18, 1956, may be permitted if:

- (a) the Director of Planning considers:
 - (i) the quality and liveability of the resulting units,
 - (ii) the suitability of the building for conversion in terms of age and size, and
 - (iii) the impact of the conversion on adjacent properties and the character of the area;
- (b) there are no additions to the building; and
- (c) no housekeeping or sleeping units are created.
- 2.2.7 Principal dwelling unit with lock-off unit may be permitted only in a mixed-use residential building.
- 2.2.8 No portion of a storey having an elevation within 2.0 m of street grade on the fronting street, to a depth of 10.7 m of the front wall of the building and extending across its full width, may be used for general office except for:
 - (a) an insurance or travel agency or real estate office; and
 - (b) entrances to the general office portion,

and in the case of a site abutting more than 1 street, the fronting street is to be determined by the Director of Planning.

- 2.2.9 Farmers' market may be permitted if the Director of Planning considers the appropriateness of the use with respect to compatibility with nearby sites, parking, traffic, noise, hours of operation, size of facility and pedestrian amenity.
- 2.2.10 Accessory buildings customarily ancillary to any uses listed in section 2.1 of this schedule are permitted as an outright approval use if:
 - (a) no accessory building exceeds 3.7 m in height measured to:
 - (i) the highest point of a flat roof,
 - (ii) the deck line of a mansard roof, or
 - (iii) the mean height between the eaves and the ridge of a gable, hip or gambrel roof,

provided that no portion of an accessory building exceeds 4.6 m in building height;

- (b) all accessory buildings are located in the rear yard; and
- (c) the total floor area of all accessory buildings, measured to the extreme outer limits of the building, does not exceed 15% of the total site area,

except that the Director of Planning may vary the maximum building height, the location regulations, and the floor area regulations to a maximum total floor area not exceeding 33.3% of the gross floor area of the principal use.

- 2.2.11 Accessory uses customarily ancillary to any use listed in section 2.1 of this schedule are permitted provided that the total floor area of all accessory uses does not exceed 25% of the gross floor area of the principal use, unless permitted as an outright approval use pursuant to section 2.1 of this schedule, except that the Director of Planning may vary the floor area regulations to a maximum total floor area not exceeding 33.3% of the gross floor area of the principal use.
- 2.2.12 Accessory uses customarily ancillary to any conditional approval use listed in section **2.1** of this schedule must comply with the provisions in section **2.2.11** above.
- 2.2.13 Any other use that is not specifically listed and defined as a use in **Section 2** of this by-law may be permitted if the Director of Planning considers the use to be comparable in nature to the uses listed in this schedule, having regard to the intent of this schedule.

3 DENSITY, FORM AND PLACEMENT REGULATIONS

This section contains density, form and placement regulations organized by use.

3.1 Mixed-Use Residential Building that is a Residential Rental Tenure Building

Mixed-use residential building that is a residential rental tenure building is subject to the following regulations. For the purposes of this schedule, "residential rental tenure building" means a building:

- (a) that is located outside of sub-area A, which is illustrated in Map 1: Sub-Area A at the end of this schedule:
- (b) that is a mixed-use residential building and contains at least 3 dwelling units;
- (c) where all of the dwelling units are non-stratified and secured as residential rental tenure;
- (d) where at least 35% of the total dwelling units have 2 or more bedrooms; and
- (e) where the third storey and above, measured from the front property line, is limited to dwelling use only.

3.1.1 Density and Floor Area

- 3.1.1.1 The maximum floor space ratio is 3.50 for all uses combined, provided that the floor space ratio for non-dwelling uses on the first storey facing the street is at least 0.35.
- 3.1.1.2 Despite section **3.1.1.1** above, for a corner site, the maximum floor space ratio is 3.70 for all uses combined, provided that:
 - (a) the floor space ratio for non-dwelling uses on the first storey facing the street is at least 0.35;
 - (b) the length of the front property line facing the street is at least 45.7 m; and
 - (c) the site has a minimum site area of 1,672 m².
- 3.1.1.3 Despite sections **3.1.1.1** and **3.1.1.2** above, the Director of Planning may increase the permitted floor space ratio by up to 0.05 for exterior circulation located above the first storey.

3.1.2 Building Form and Placement

| | Regulations | C-2C |
|---------|---|----------------------|
| 3.1.2.1 | Maximum unit frontage for any commercial use | 15.3 m |
| 3.1.2.2 | Maximum building height: | |
| | (a) where the floor-to-floor height for non-dwelling uses located on the first storey, facing the street is: | |
| | (i) 5.2 m or greater | 22.0 m and 6 storeys |
| | (ii) less than 5.2 m | 19.8 m and 6 storeys |
| | (b) for portions of a building located within 4.6 m of the ultimate rear property line | 6.1 m |
| 3.1.2.3 | Minimum front yard depth | 2.5 m |
| 3.1.2.4 | Minimum side yard width for a side yard that: | |
| | (a) adjoins a site located in any RM district, without the intervention of a lane | 1.5 m |
| | (b) adjoins a site located in any RA, R1 or RT district, without the intervention of a lane | 0.9 m |
| | (c) does not adjoin a site located in an R district | not required |
| 3.1.2.5 | Minimum rear yard depth and rear setback for portions of a building: | |
| | (a) containing non-dwelling uses only, and less than 6.1 m in height | 1.5 m |
| | (b) containing non-dwelling uses only, and 6.1 m or more in height | 4.6 m |
| | (c) containing dwelling uses | 4.6 m |

Building Height

- 3.1.2.6 Building height in section 3.1.2.2(a) above is measured from a plane formed by lines extending horizontally back from the officially established building grades at the front property line.
- 3.1.2.7 The maximum building height in section
 3.1.2.2(b) above does not apply to portions of a building where the rear yard has been decreased under section 3.1.2.16 below.
- 3.1.2.8 Despite the maximum building height in sections 3.1.2.2 and 3.1.2.7 above, no portion of the building may extend above an envelope formed by a vertical line measuring 15.3 m in height at the front property line and a plane formed by an angle of 135 degrees measured from the vertical, except where:
 - (a) the site frontage faces a street:
 - (i) with a total width measuring 24.4 m or greater, measured from property line to property line or, where any building lines exist, measured from the building line or lines, and
 - (ii) generally running north-south; or
 - (b) the site frontage faces a street with a total width measuring more than 27.5 m, measured from property line to property line or, where any building lines exist, measured from the building line or lines.

Diagram: Maximum building height for residential rental tenure buildings

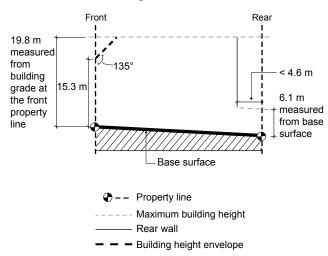
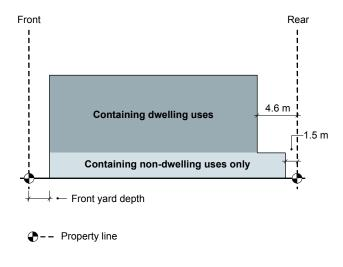


Diagram: Front yard, rear yard and rear setback for a building where the first floor contains non-dwelling uses only



3.1.2.9 The Director of Planning or Development Permit Board may increase the maximum building height if the Director of Planning or Development Permit Board considers the intent of this schedule and all applicable Council policies and guidelines.

Front Yard

3.1.2.10 The Director of Planning may decrease the minimum front yard depth if the Director of Planning considers the intent of this schedule and all applicable Council policies and guidelines.

Side Yard and Side Setback

- 3.1.2.11 Despite the minimum side yard width in section **3.1.2.4(c)** above, where a side yard is provided, although not required, the minimum side yard width is 0.9 m.
- 3.1.2.12 Despite the minimum side yard width in sections 3.1.2.4 and 3.1.2.11 above, in the case of a corner site, the exterior side yard requirements are the same as the front yard requirements in section 3.1.2.4 above.
- 3.1.2.13 For any parking area on a corner site, a setback of 1.2 m from the side property line abutting the flanking street is required.
- 3.1.2.14 The Director of Planning may decrease any minimum side yard width or side setback if the Director of Planning considers the intent of this schedule and all applicable Council policies and guidelines.

Rear Yard and Rear Setback

- 3.1.2.15 Despite the minimum rear yard depth and rear setback in section 3.1.2.5(a) above, if the rear of the site adjoins the side yard of a site located in an R district, without the intervention of a lane, the minimum rear yard depth and rear setback is 3.1 m.
- 3.1.2.16 Despite the minimum rear yard depth and rear setback in sections 3.1.2.5(b) and 3.1.2.5(c) above, in the case of a corner site, the rear yard depth and rear setback may be decreased to a minimum of 1.5 m if the portion of the building for which the rear yard is decreased:
 - (a) is located at least 22.8 m from an adjoining site; and
 - (b) does not exceed 25.3 m in width, measured from the ultimate exterior side property line,
 - except that if the rear of the site adjoins the side yard of a site located in an R district, without the intervention of a lane, the rear yard depth and rear setback may not be decreased.
- 3.1.2.17 Despite the minimum rear yard depth and rear setback in section 3.1.2.5(c) above, roof decks and balconies may project into the setback.
- 3.1.2.18 The Director of Planning may decrease the minimum rear yard depth or rear setback if the Director of Planning first considers the intent of this schedule and all applicable Council policies and guidelines.

3.2 Other Uses

Uses not regulated by section 3.1 of this schedule are subject to the following regulations.

3.2.1 Density and Floor Area

- 3.2.1.1 The maximum floor space ratio is:
 - (a) 1.20 for office uses;
 - (b) 1.50 for dwelling uses other than mixed-use residential building; and
 - (c) 3.00 for all other uses,

provided that the floor space ratio for non-dwelling uses on the first storey facing the street must be at least 0.35.

3.2.1.2 For the purposes of section **3.2.1.1** above, where there is a residential unit associated with and forming an integral part of an artist studio, the artist studio is also considered a dwelling use.

3.2.2 Building Form and Placement

| | Regulations | C-2C |
|---------|---|--------------|
| 3.2.2.1 | Maximum unit frontage for any commercial use | 15.3 m |
| 3.2.2.2 | Maximum building height | 10.7 m |
| 3.2.2.3 | Minimum front yard depth | 2.5 m |
| 3.2.2.4 | Minimum side yard width for a side yard that: | |
| | (a) adjoins a site located in any RM district, without the intervention of a lane | 1.5 m |
| | (b) adjoins a site located in any RA, R1 or RT district, without the intervention of a lane | 0.9 m |
| | (c) does not adjoin a site located in an R district | not required |
| 3.2.2.5 | Minimum rear yard depth and rear setback for portions of a building: | |
| | (a) containing non-dwelling uses only | 1.5 m |
| | (b) containing dwelling uses | 4.6 m |

Building Height

- 3.2.2.6 Despite the maximum building height in section 3.2.2.2 above, in the case of a site fronting a street generally running east-west, no portion of a building may extend above the envelope formed by a vertical line measuring 7.3 m in height at the north property line and a plane formed by an angle of 120 degrees measured from the vertical and having its vertex at the maximum building height permitted at the north property line.
- 3.2.2.7 The Director of Planning or Development
 Permit Board may increase the maximum
 building height to a height not exceeding
 15.3 m and may permit a building that
 exceeds the required envelope if the Director
 of Planning or Development Permit Board
 considers:
 - (a) the height, bulk and location of the building and its impact on the site, surrounding buildings and streets, and existing views;
 - (b) the amount of open space, including plazas, and the impact of overall design on the general amenity of the area;
 - (c) the relationship of the development with nearby residential areas; and
 - (d) the intent of this schedule, all applicable Council policies and guidelines, and the submission of any advisory group, property owner or tenant.

Diagram: Maximum building height for a site fronting on a street generally running east-west

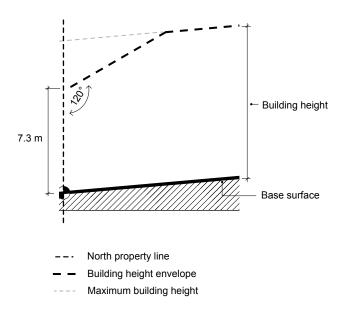
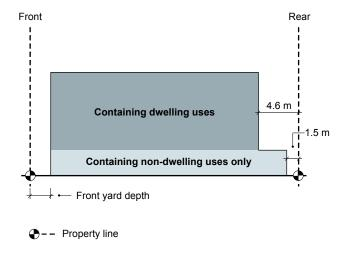


Diagram: Front yard, rear yard and rear setback for a building where the first floor contains non-dwelling uses only



Front Yard

3.2.2.8 The Director of Planning may decrease the minimum front yard depth if the Director of Planning considers the intent of this schedule and all applicable Council policies and guidelines.

Side Yard and Side Setback

3.2.2.9 Despite the minimum side yard width in section 3.2.2.4(c) above, where a side yard is provided, although not required, the minimum side yard width is 0.9 m.

- 3.2.2.10 Despite the minimum side yard width in sections 3.2.2.4 and 3.2.2.9 above, in the case of a corner site, the exterior side yard requirements are the same as the front yard requirements in sections 3.2.2.3 and 3.2.2.8 above.
- 3.2.2.11 For any parking area on a corner site, a side setback of 1.2 m from the side property line abutting the flanking street is required.
- 3.2.2.12 The Director of Planning may decrease any minimum side yard depth or side setback if the Director of Planning considers the intent of this schedule and all applicable Council policies and guidelines.

Rear Yard and Rear Setback

- 3.2.2.13 Despite the minimum rear yard depth and rear setback in section 3.2.2.5(b) above, roof decks and balconies may project into the setback.
- 3.2.2.14 The Director of Planning may decrease the minimum rear yard depth or rear setback if the Director of Planning first considers the intent of this schedule and all applicable Council policies and guidelines.

4 GENERAL REGULATIONS

All uses in this district are subject to the following regulations.

4.1 Computation of Floor Area

- 4.1.1 Computation of floor area must include all floors of all buildings, including accessory buildings, both above and below ground level, measured to the extreme outer limits of the building.
- 4.1.2 Computation of floor area must exclude:
 - (a) balconies and decks, and any other appurtenances that the Director of Planning considers similar to the foregoing, provided that the total area of these exclusions does not exceed 8% of the permitted floor area:
 - (b) patios and roof decks, if the Director of Planning considers the impact on privacy and overlook;
 - (c) where floors are used for off-street parking and loading, the taking on or discharging of passengers, bicycle storage, heating and mechanical equipment or uses that the Director of Planning considers similar to the foregoing, those floors or portions thereof, which are located:
 - (i) at or below the base surface, provided that the maximum exclusion for a parking space does not exceed 7.3 m in length, or
 - (ii) above the base surface and where developed as off-street parking are located in an accessory building situated in the rear yard, provided the maximum exclusion for parking space does not exceed 7.3 m in length;
 - (d) amenity areas, including child day care facilities, recreation facilities and meeting rooms accessory to a dwelling use, to a maximum floor area of 10% of the total permitted floor area; and
 - (e) all residential storage area above or below base surface, except that if the residential storage area above base surface exceeds 3.7 m² per dwelling unit, there will be no exclusion for any of the residential storage area above base surface for that unit.
- 4.1.3 For a building other than a residential rental tenure building, the Director of Planning may permit enclosed residential balconies to be excluded in the computation of floor area, if the Director of Planning considers all applicable Council policies and guidelines and approves the design of any balcony enclosure, except that:
 - (a) the total area of all open and enclosed balcony or deck exclusions may not exceed 8% of the permitted residential floor area; and
 - (b) no more than 50% of the excluded balcony floor area may be enclosed.

4.2 Horizontal Angle of Daylight

4.2.1 Each habitable room must have at least 1 window on an exterior wall of a building.

- 4.2.2 For the purposes of section 4.2.1 above, habitable room means any room except a bathroom or kitchen.
- 4.2.3 Each exterior window must be located so that a plane or planes extending from the window and formed by an angle of 50 degrees, or 2 angles with a sum of 70 degrees, will encounter no obstruction over a distance of 24.0 m.
- 4.2.4 The plane or planes referred to in section **4.2.3** above must be measured horizontally from the centre of the bottom of each window.
- 4.2.5 An obstruction referred to in section 4.2.3 above means:
 - (a) any part of the same building excluding permitted projections; or
 - (b) the largest building permitted on any adjoining site.
- 4.2.6 The Director of Planning may vary the horizontal angle of daylight requirement if:
 - (a) the Director of Planning considers all applicable Council policies and guidelines; and
 - (b) the minimum distance of unobstructed view is at least 3.7 m.

4.3 Dedication of Land

4.3.1 Dedication for Lane Purposes

- 4.3.1.1 Where a site does not abut a lane, or abuts a lane that is less than 6.1 m in width, a portion of the site, as determined by the City Engineer, to a maximum of 3.1 m, must be dedicated for lane purposes.
- 4.3.1.2 Where a dedication is made, it will be deemed not to reduce the site area for the purpose of calculating floor space ratio.

4.3.2 Statutory Right of Way for Sidewalk and Boulevard Purposes

- 4.3.2.1 For all new buildings, a surface statutory right of way on a portion of the site must be provided to the City for sidewalk and boulevard improvements to achieve a distance of 2.5 m from the front property line.
- 4.3.2.2 Despite section **4.3.2.1** above, the Director of Planning or Development Permit Board may permit a reduced surface statutory right of way if the Director of Planning or Development Permit Board considers the intent of this schedule and all applicable Council policies and guidelines.

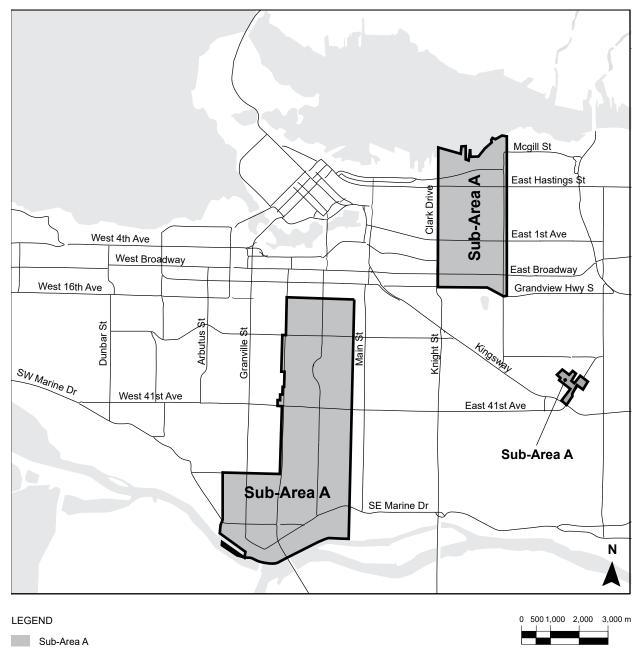
5 RELAXATIONS

5.1 The Director of Planning may relax the maximum unit frontage regulation in sections **3.1.2.1** and **3.2.2.1** of this schedule if:

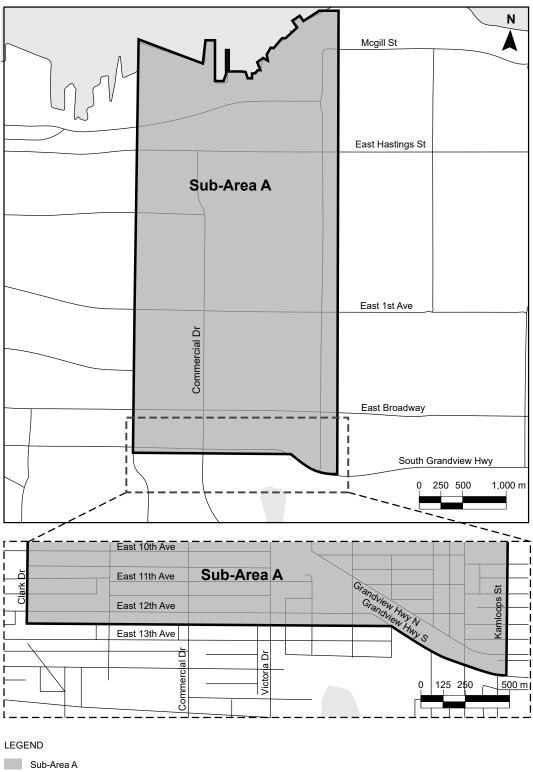
- (a) a pedestrian amenity area such as a courtyard or resting area is provided, or pedestrian interest is otherwise maintained; and
- (b) the Director of Planning considers the intent of this schedule and all applicable Council policies and guidelines.

Map 1: Sub-Area A

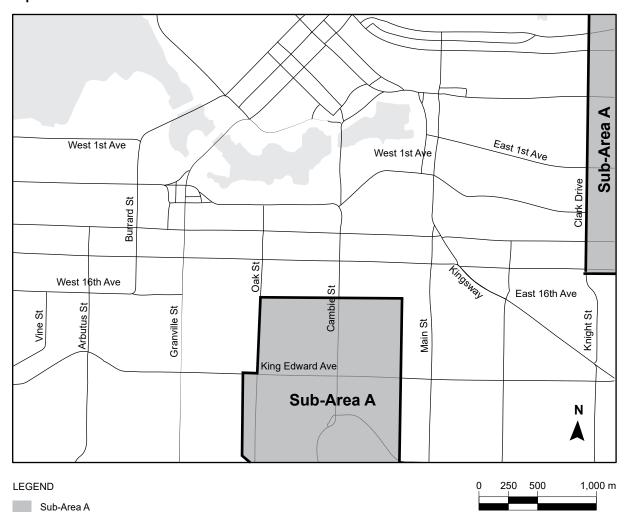
Sub-area A, as shown in Map 1 below, is further illustrated by Maps 1A, 1B, 1C, 1D and 1E.



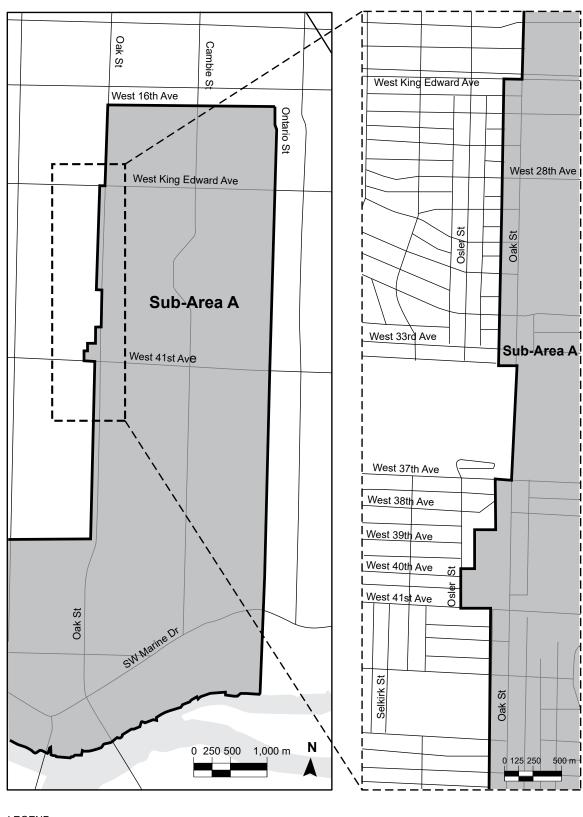
Map 1A: Sub-Area A



Map 1B: Sub-Area A



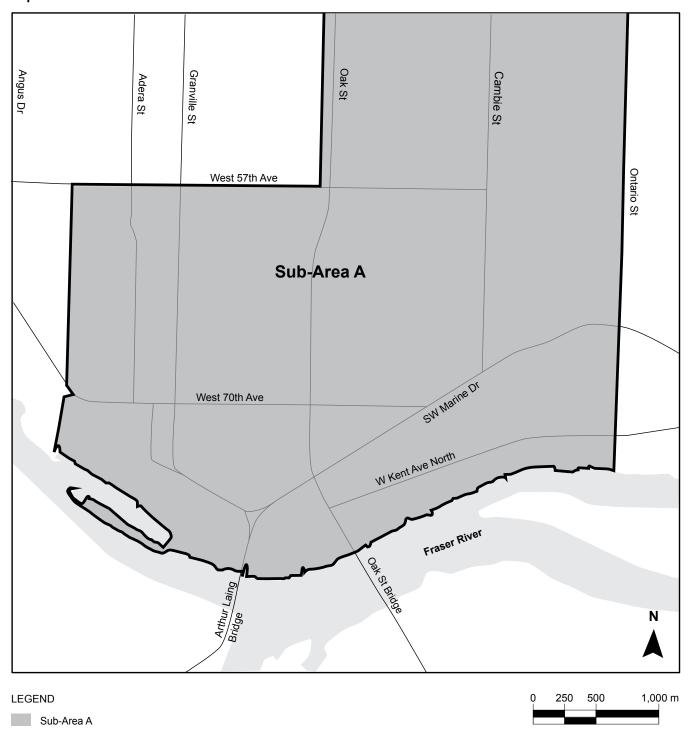
Map 1C: Sub-Area A



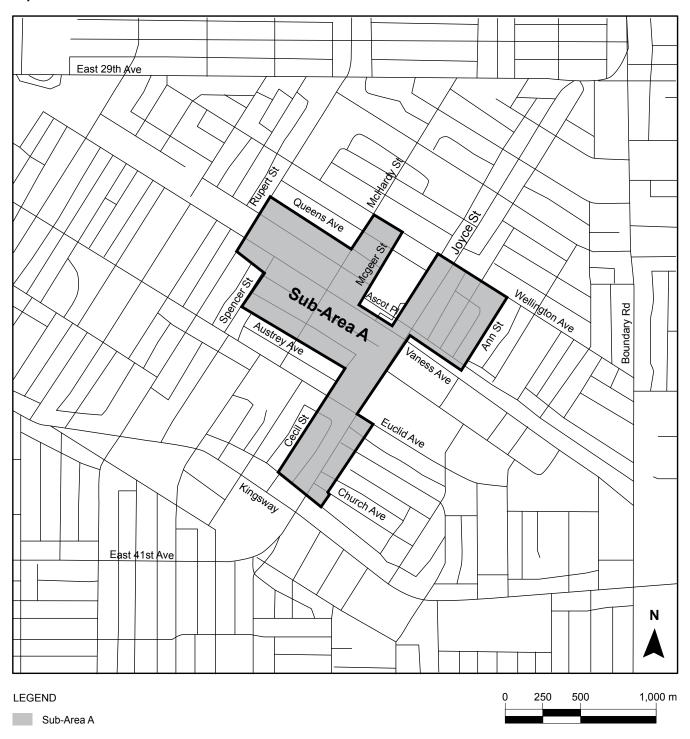
LEGEND

Sub-Area A

Map 1D: Sub-Area A



Map 1E: Sub-Area A



C-2C1

District Schedule

1 INTENT AND OVERVIEW

1.1 Intent

The intent of this schedule is to provide for a wide range of goods and services, to maintain commercial uses that require central locations to serve larger neighbourhoods, districts or communities, and to encourage creation of a district shopping area by allowing more residential floor area and limiting the amount of floor area for office uses. In addition, this schedule encourages mixed-use residential buildings that contain secure rental housing by including provisions for residential rental tenure buildings.

Without limitation, applicable Council policies and guidelines for consideration include the C-2B, C-2C and C-2C1 Guidelines and C-2, C-2B, C-2C, and C-2C1 Guidelines for Residential Rental Tenure Buildings.

1.2 Overview

The table below provides an overview of outright and conditional approval uses in the C-2C1 district, categorized by the minimum site area required, where applicable. Applicable density, form and placement regulations in section 3 of this schedule are cross-referenced in the third column.

| Minimum Site Area | Use | Density, Form and Placement Regulations |
|----------------------|---|---|
| | Mixed-Use Residential Building that is a residential rental tenure building | 3.1 |
| | Other uses in section 2.1 of this schedule | 3.2 |

2 USE REGULATIONS

2.1 Outright and Conditional Approval Uses

All outright and conditional approval uses are subject to all other provisions of this by-law, including **Section 2**, **Section 10** and **Section 11**, and compliance with the regulations of this schedule including section **2.2**.

The uses identified in the table below as outright approval uses are permitted in this district and will be issued a permit.

The uses identified in the table below as conditional approval uses may be approved in this district by the Director of Planning or Development Permit Board, with or without conditions, if the Director of Planning or Development Permit Board considers:

- (a) the intent of this schedule and all applicable Council policies and guidelines; and
- (b) the submission of any advisory group, property owner or tenant; and
- (c) the amount of open space, plazas, and landscaping being provided and the impact of the development on the character of the community.

Uses are listed under their general land use category. Applicable use-specific regulations in section 2.2 of this schedule are cross-referenced in the third column. Cross-references to applicable use-specific regulations are provided for information purposes only and do not form part of this by-law.

| Use | Approval | Use-Specific Regulations |
|---|-------------|-------------------------------|
| Agricultural Uses | | |
| Urban Farm - Class B | Conditional | |
| Cultural and Recreational Uses | | |
| Artist Studio | Conditional | 2.2.1 |
| Arts and Culture Event | Outright | 2.2.1 |
| Billiard Hall | Conditional | 2.2.1 |
| Bowling Alley | Conditional | 2.2.1 |
| Club | Conditional | 2.2.1 |
| Community Centre or Neighbourhood House | Conditional | 2.2.1 |
| Fitness Centre | Conditional | 2.2.1 |
| Hall | Conditional | 2.2.1 |
| Library | Conditional | 2.2.1 |
| Museum or Archives | Conditional | 2.2.1 |
| Park or Playground | Conditional | |
| Rink | Conditional | 2.2.1 |
| Swimming Pool | Conditional | 2.2.1 |
| Theatre | Conditional | 2.2.1 |
| Zoo or Botanical Garden | Conditional | 2.2.1 |
| Dwelling Uses | | |
| Duplex | Conditional | |
| Mixed-Use Residential Building | Conditional | 2.2.2, 2.2.3, 2.2.4, 2.2.5 |

| Use | Approval | Use-Specific Regulations |
|---|-------------|--------------------------|
| Multiple Conversion Dwelling, resulting from the conversion of a building existing prior to June 18, 1956 | Conditional | 2.2.4, 2.2.6 |
| Multiple Dwelling | Conditional | 2.2.4 |
| Principal Dwelling Unit with Lock-Off Unit | Conditional | 2.2.7 |
| Residential Unit associated with and forming an integral part of an Artist Studio | Conditional | |
| Seniors Supportive or Assisted Housing | Conditional | |
| Single Detached House | Conditional | |
| Institutional Uses | | |
| Ambulance Station | Conditional | 2.2.1 |
| Child Day Care Facility | Conditional | 2.2.1 |
| Church | Conditional | 2.2.1 |
| Community Care Facility - Class A | Conditional | 2.2.1, 2.2.8 |
| Community Care Facility - Class B | Conditional | 2.2.1 |
| Group Residence | Conditional | 2.2.1 |
| Public Authority Use | Conditional | 2.2.1 |
| School - Elementary or Secondary | Conditional | 2.2.1 |
| School - University or College | Conditional | 2.2.1 |
| Social Service Centre | Conditional | 2.2.1 |
| Manufacturing Uses | | |
| Clothing Manufacturing | Conditional | 2.2.1, 2.2.9 |
| Miscellaneous Products Manufacturing - Class B | Conditional | 2.2.1, 2.2.9 |
| Printing and Publishing | Conditional | 2.2.1, 2.2.9 |
| Textiles or Knit Goods Manufacturing | Conditional | 2.2.1, 2.2.9 |
| Office Uses | | |
| Office Uses | Conditional | 2.2.1, 2.2.10 |
| Parking Uses | | |
| Parking Uses | Conditional | |
| Retail Uses | | |
| Cannabis Store | Conditional | 2.2.1 |
| Farmers' Market | Conditional | 2.2.11 |
| Furniture or Appliance Store | Conditional | 2.2.1 |
| Gasoline Station - Full Serve | Conditional | |
| Gasoline Station - Split Island | Conditional | |

| Use | Approval | Use-Specific |
|--|-------------|--------------|
| | | Regulations |
| Grocery or Drug Store, except for Small-Scale Pharmacy | Outright | 2.2.1 |
| Grocery Store with Liquor Store | Conditional | 2.2.1 |
| Liquor Store | Conditional | 2.2.1 |
| Pawnshop | Conditional | 2.2.1 |
| Public Bike Share | Conditional | |
| Retail Store | Outright | 2.2.1 |
| Secondhand Store | Conditional | 2.2.1 |
| Small-Scale Pharmacy | Conditional | 2.2.1 |
| Vehicle Dealer | Conditional | 2.2.1 |
| Service Uses | | |
| Animal Clinic | Conditional | 2.2.1 |
| Auction Hall | Conditional | 2.2.1 |
| Barber Shop or Beauty Salon | Outright | 2.2.1 |
| Beauty and Wellness Centre | Outright | 2.2.1 |
| Bed and Breakfast Accommodation | Conditional | 2.2.1 |
| Catering Establishment | Conditional | 2.2.1 |
| Drive-Through Service | Conditional | |
| Funeral Home | Conditional | 2.2.1 |
| Laundromat or Dry Cleaning Establishment | Outright | 2.2.1 |
| Motor Vehicle Repair Shop | Conditional | 2.2.1 |
| Motor Vehicle Wash | Conditional | 2.2.1 |
| Neighbourhood Public House | Conditional | |
| Photofinishing or Photography Studio | Outright | 2.2.1 |
| Print Shop | Conditional | 2.2.1 |
| Repair Shop - Class B | Outright | 2.2.1 |
| Restaurant - Class 1 | Conditional | |
| Restaurant - Drive-In | Conditional | |
| School - Arts or Self-Improvement | Conditional | 2.2.1 |
| School - Business | Conditional | 2.2.1 |
| School - Vocational or Trade | Conditional | 2.2.1 |
| Short Term Rental Accommodation | Conditional | 2.2.1 |
| Sign Painting Shop | Conditional | 2.2.1 |
| Wedding Chapel | Conditional | 2.2.1 |

| Use | Approval | Use-Specific Regulations |
|---|-------------|-----------------------------|
| Utility and Communication Uses | | |
| Public Utility | Conditional | 2.2.1 |
| Radiocommunication Station | Conditional | 2.2.1 |
| Recycling Depot | Conditional | 2.2.1 |
| uncategorized | | |
| Accessory Buildings, customarily ancillary to any use listed in this section 2.1 | Outright | 2.2.1, 2.2.12 |
| Accessory Uses, customarily ancillary to any outright approval use listed in this section 2.1 | Outright | 2.2.1, 2.2.13 |
| Accessory Uses, customarily ancillary to any use listed in this section 2.1 | Conditional | 2.2.1, 2.2.14 |
| Any other use that is not specifically listed and defined as a use in Section 2 of this by-law | Conditional | 2.2.1, 2.2.15 |
| Deposition or extraction of material, which alters the configuration of the land | Conditional | |

2.2 Use-Specific Regulations

- 2.2.1 All commercial uses listed in section **2.1** of this schedule must be carried on wholly within a completely enclosed building, other than the following:
 - (a) arts and culture event'
 - (b) display of flowers, plants, fruits and vegetables;
 - (c) drive-through service;
 - (d) farmers' market;
 - (e) gasoline station full serve;
 - (f) gasoline station split island;
 - (g) neighbourhood public house;
 - (h) outdoor eating area in combination with a club, grocery or drug store, or retail store, subject to any conditions that the Director of Planning considers necessary, having regard to the area and location of the eating area with respect to adjoining sites, the hours of operation and the intent of this schedule;
 - (i) parking and loading facilities;
 - (j) public bike share;
 - (k) restaurant class 1;

- (I) restaurant drive-in; and
- (m) urban farm class B,

except that the Director of Planning may vary this regulation to permit the outdoor display of retail goods, and the Director of Planning may impose any conditions that the Director of Planning considers necessary, having regard to the types of merchandise, the area and location of the display with respect to adjoining sites, the hours of operation and the intent of this schedule.

- 2.2.2 Any of the non-dwelling uses listed in section 2.1 of this schedule are permitted in a mixed-use residential building.
- 2.2.3 No portion of the first storey of a mixed-use residential building, to a depth of 10.7 m from the front wall of the building and extending across its full width, may be used for residential purposes except for entrances to the residential portion.
- 2.2.4 Only dwelling uses are permitted on the third floor of any mixed-use residential building, except that the Director of Planning may vary this condition where the Director of Planning is satisfied that dwelling use is inappropriate or impractical.
- 2.2.5 Development on any site consisting of 3 or more dwelling units that:
 - (a) requires the demolition, or change of use or occupancy of a rental housing unit on that site; or
 - (b) would have required such demolition, or change of use or occupancy had a person, during the 3 years preceding the date of application for a development permit, not demolished 1 or more rental housing units or changed their use or occupancy,

is subject to the Rental Housing Stock Official Development Plan.

- 2.2.6 Multiple conversion dwelling, resulting from the conversion of a building existing prior to June 18, 1956, may be permitted if:
 - (a) the Director of Planning considers:
 - (i) the quality and liveability of the resulting units,
 - (ii) the suitability of the building for conversion in terms of age and size, and
 - (iii) the impact of the conversion on adjacent properties and the character of the area;
 - (b) there are no additions to the building; and
 - (c) no housekeeping or sleeping units are created.
- 2.2.7 Principal dwelling unit with lock-off unit is permitted only in a multiple dwelling or mixed-use residential building.

- 2.2.8 Community care facility class A is subject to the regulations, variations and relaxations that apply to single detached house.
- 2.2.9 Manufacturing uses may be permitted only if:
 - (a) the total floor area of manufacturing uses does not exceed 300 m²;
 - (b) the portion of the first storey of a building to a depth of 4.5 m from the front wall of the building and extending across its full width is used for ancillary retailing purposes, except for:
 - (i) entrances to the manufacturing portion, and
 - (ii) display features that, in the opinion of the Director of Planning, benefit pedestrian character,

unless the applicant can demonstrate, to the satisfaction of Director of Planning, that the site is located in a block predominantly developed with auto-oriented retailing or general business commercial uses and that deletion of the required retailing would not adversely impact adjacent uses; and

- (c) the Director of Planning is satisfied that there will be no undue adverse impact on uses within the building or on an abutting site.
- 2.2.10 No portion of a storey having an elevation within 2.0 m of street grade on the fronting street, to a depth of 10.7 m of the front wall of the building and extending across its full width, may be used for general office except for:
 - (a) an insurance or travel agency or real estate office; and
 - (b) entrances to the general office portion, and

in the case of a site abutting more than 1 street, the fronting street is to be determined by the Director of Planning.

- 2.2.11 Farmers' market may be permitted if the Director of Planning considers the appropriateness of the use with respect to compatibility with nearby sites, parking, traffic, noise, hours of operation, size of facility and pedestrian amenity.
- 2.2.12 Accessory buildings customarily ancillary to any use listed in section **2.1** of this schedule are permitted as an outright approval use if:
 - (a) no accessory building exceeds 3.7 m in height measured to:
 - (i) the highest point of a flat roof,
 - (ii) the deck line of a mansard roof, or
 - (iii) the mean height between the eaves and the ridge of a gable, hip or gambrel roof,
 - provided that no portion of an accessory building exceeds 4.6 m in building height;
 - (b) all accessory buildings are located in the rear yard; and

- (c) the total floor area of all accessory buildings, measured to the extreme outer limits of the building, does not exceed 15% of the total site area.
- except that the Director of Planning may vary the maximum height, the location regulations, and the floor area regulations to a maximum total floor area not exceeding 33.3% of the gross floor area of the principal use.
- 2.2.13 Accessory uses customarily ancillary to any outright approval use listed in section 2.1 of this schedule are permitted provided that the total floor area of all accessory uses does not exceed 25% of the gross floor area of the principal use, unless permitted as an outright approval use pursuant to section 2.1 of this schedule, except that the Director of Planning may vary the floor area regulations to a total floor area not exceeding 33.3% of the gross floor area of the principal use.
- 2.2.14 Accessory uses customarily ancillary to any conditional approval use listed in section **2.1** of this schedule must comply with the provisions in section **2.2.13** above.
- 2.2.15 Any other use that is not specifically listed and defined as a use in **Section 2** of this by-law may be permitted if the Director of Planning considers the use to be comparable in nature to the uses listed in this schedule, having regard to the intent of this schedule.

3 DENSITY, FORM AND PLACEMENT REGULATIONS

This section contains density, form and placement regulations organized by use.

3.1 Mixed-Use Residential Building that is a Residential Rental Tenure Building

Mixed-use residential building that is a residential rental tenure building is subject to the following regulations. For the purposes of this schedule, "residential rental tenure building" means a building:

- (a) that is located outside of sub-area A, which is illustrated in Map 1: Sub-Area A at the end of this schedule;
- (b) that is a mixed-use residential building and contains at least 3 dwelling units;
- (c) where all of the dwelling units are non-stratified and secured as residential rental tenure;
- (d) where at least 35% of the total dwelling units have 2 or more bedrooms; and
- (e) where the third storey and above, measured from the front property line, is limited to dwelling use only.

3.1.1 Density and Floor Area

- 3.1.1.1 The maximum floor space ratio is 3.50 for all uses combined, provided that the floor space ratio for non-dwelling uses on the first storey facing the street is at least 0.35.
- 3.1.1.2 Despite section **3.1.1.1** above, for a corner site, the maximum floor space ratio is 3.70 for all uses combined, provided that:
 - (a) the floor space ratio for non-dwelling uses on the first storey facing the street is at least 0.35;
 - (b) the length of the front property line facing the street is at least 45.7 m; and
 - (c) the site has a minimum site area of 1,672 m².
- 3.1.1.3 Despite sections **3.1.1.1** and **3.1.1.2** above, the Director of Planning may increase the permitted floor space ratio by up to 0.05 for exterior circulation located above the first storey.

3.1.2 Building Form and Placement

| | Regulations | C-2C1 |
|---------|--|----------------------|
| 3.1.2.1 | Maximum unit frontage for any commercial use | 15.3 m |
| 3.1.2.2 | Maximum building height: | |
| | (a) where the floor-to-floor height for non-dwelling uses located on the first storey, facing the street is: | |
| | (i) 5.2 m or greater | 22.0 m and 6 storeys |
| | (ii) less than 5.2 m | 19.8 m and 6 storeys |
| | (b) for portions of a building located within 4.6 m of the ultimate rear property line | 6.1 m |
| 3.1.2.3 | Minimum front yard depth | 2.5 m |
| 3.1.2.4 | Minimum side yard width for a side yard that: | |
| | (a) adjoins a site located in any RM district, without the intervention of a lane | 1.5 m |
| | (b) adjoins a site located in any RA, R1 or RT district, without the intervention of a lane | 0.9 m |
| | (c) does not adjoin a site located in an R district | not required |
| 3.1.2.5 | Minimum rear yard depth and rear setback for portions of a building: | |
| | (a) containing non-dwelling uses only, and less than 6.1 m in height | 1.5 m |
| | (b) containing non-dwelling uses only, and 6.1 m or more in height | 4.6 m |
| | (c) containing dwelling uses | 4.6 m |

Building Height

- 3.1.2.6 Building height in section 3.1.2.2(a) above is measured from a plane formed by lines extending horizontally back from the officially established building grades at the front property line.
- 3.1.2.7 The maximum building height in section
 3.1.2.2(b) above does not apply to portions of buildings where the rear yard has been decreased under section 3.1.2.14 below.
- 3.1.2.8 Despite the maximum building height in sections 3.1.2.2 and 3.1.2.7 above, no portion of the building may extend above an envelope formed by a vertical line measuring 15.3 m in height at the front property line and a plane formed by an angle of 135 degrees measured from the vertical, except where:
 - (a) the site frontage faces a street:
 - (i) with a total width measuring 24.4 m or greater, measured from property line to property line or, where any building lines exist, measured from the building line or lines, and
 - (ii) generally running north-south; or
 - (b) the site frontage faces a street with a total width measuring more than 27.5 m, measured from property line to property line or, where any building lines exist, measured from the building line or lines.

Diagram: Maximum building height for a site fronting on a street generally running east-west

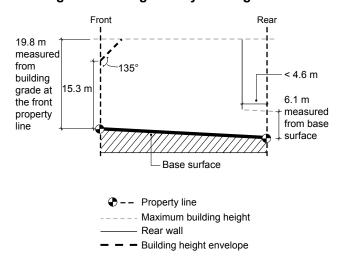
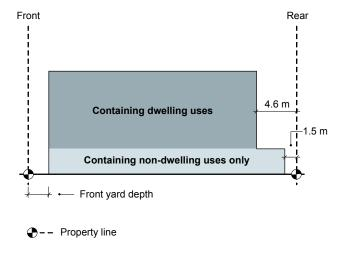


Diagram: Front yard, rear yard and rear setback for a building where the first floor contains non-dwelling uses only



3.1.2.9 The Director of Planning or Development Permit Board may increase the maximum building height if the Director of Planning or Development Permit Board considers the intent of this schedule and all applicable Council policies and guidelines.

Front Yard

3.1.2.10 The Director of Planning may decrease the minimum front yard depth if the Director of Planning considers the intent of this schedule and all applicable Council policies and guidelines.

Side Yard and Side Setback

- 3.1.2.11 Despite the minimum side yard width in section 3.1.2.4(c), where a side yard is provided, although not required, the minimum side yard width is 0.9 m.
- 3.1.2.12 Despite the minimum side yard width in sections 3.1.2.4 and 3.1.2.11 above, in the case of a corner site, the exterior side yard requirements are the same as the front yard requirements in section 3.1.2.3 above.
- 3.1.2.13 For any parking area on a corner site, a setback of 1.2 m from the side property line abutting the flanking street is required.
- 3.1.2.14 The Director of Planning may decrease any minimum side yard width if the Director of Planning considers the intent of this schedule and all applicable Council policies and guidelines.

Rear Yard and Rear Setback

- 3.1.2.15 Despite the minimum rear yard depth and rear setback in section 3.1.2.5(a) above, if the rear of the site adjoins the side yard of a site located in an R district, without the intervention of a lane, the minimum rear yard depth and rear setback is 3.1 m.
- 3.1.2.16 Despite the minimum rear yard depth and rear setback in sections 3.1.2.5(b) and 3.1.2.5(c) above, in the case of a corner site, the rear yard depth and rear setback may be decreased to a minimum of 1.5 m if the portion of the building for which the rear yard is decreased:
 - (a) is located at least 22.8 m from an adjoining site; and
 - (b) does not exceed 25.3 m in width, measured from the ultimate exterior side property line,
 - except that if the rear of the site adjoins the side yard of a site located in an R district, without the intervention of a lane, the minimum rear yard depth and rear setback may not be decreased.
- 3.1.2.17 Despite the minimum rear yard depth and rear setback in section 3.1.2.5(c) above, roof decks and balconies may project into the setback.
- 3.1.2.18 The Director of Planning may decrease the minimum rear yard depth or rear setback if the Director of Planning considers the intent of this schedule and all applicable Council policies and guidelines.

3.2 Other Uses

Uses not regulated by section 3.1 of this schedule are subject to the following regulations.

3.2.1 Density and Floor Area

- 3.2.1.1 The maximum floor space ratio is:
 - (a) 1.20 for office uses;
 - (b) 1.50 for dwelling uses other than mixed-use residential; and
 - (c) 3.00 for all other uses,

provided that the floor space ratio for non-dwelling uses on the first storey facing the street is at least 0.35.

3.2.1.2 For the purposes of section **3.2.1.1** above, where there is a residential unit associated with and forming an integral part of an artist studio, the artist studio is also considered a dwelling use.

3.2.2 Building Form and Placement

| | Regulations | C-2C1 |
|---------|---|--------------|
| 3.2.2.1 | Maximum unit frontage for any commercial use | 15.3 m |
| 3.2.2.2 | Maximum building height | 10.7 m |
| 3.2.2.3 | Minimum front yard depth | 2.5 m |
| 3.2.2.4 | Minimum side yard width for a side yard that: | |
| | (a) adjoins a site located in any RM district, without the intervention of a lane | 1.5 m |
| | (b) adjoins a site located in any RA, R1 or RT district, without the intervention of a lane | 0.9 m |
| | (c) does not adjoin a site located in an R district | not required |
| 3.2.2.5 | Minimum rear yard depth and rear setback for portions of a building: | |
| | (a) containing non-dwelling uses only | 1.5 m |
| | (b) containing dwelling uses | 4.6 m |

Building Height

3.2.2.6 Despite the maximum building height in section **3.2.2.2** above, in the case of a site fronting a street generally running east-west, no portion of a building may extend above the envelope formed by a vertical

line measuring 7.3 m in height at the north property line and a plane formed by an angle of 120 degrees measured from the vertical and having its vertex at the maximum building height permitted at the north property line.

- 3.2.2.7 The Director of Planning or Development
 Permit Board may increase the maximum
 building height to a height not exceeding
 15.3 m and may permit a building that
 exceeds the required envelope, if the Director
 of Planning or Development Permit Board
 considers:
 - the height, bulk, scale and location of the building and its impact on the site, surrounding buildings and streets, and existing views;
 - (b) the amount of open space, including plazas, and the impact of the overall design on the general amenity of the area:
 - (c) the relationship of the development with nearby residential areas; and
 - (d) the intent of this schedule and all applicable Council policies, guidelines, and the submission of any advisory group, property owner or tenant.

Front Yard

3.2.2.8 The Director of Planning may decrease the minimum front yard depth if the Director of Planning considers the intent of this schedule and all applicable Council policies and guidelines.

Diagram: Maximum building height for a site fronting on a street generally running east-west

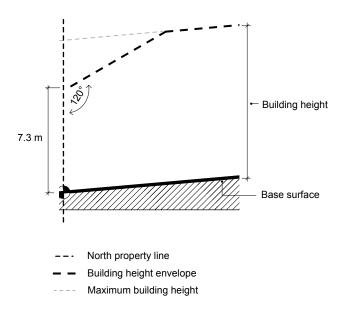
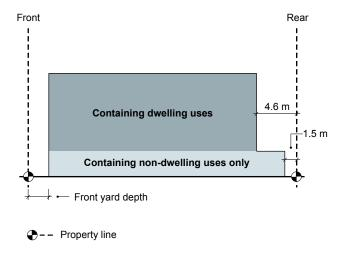


Diagram: Front yard, rear yard and rear setback for a building where the first floor contains non-dwelling uses only



Side Yard and Setback

- 3.2.2.9 Despite the minimum side yard width in section 3.2.2.4(c) above, where a side yard is provided, although not required, the minimum side yard width is 0.9 m.
- 3.2.2.10 Despite the minimum side yard width in section 3.2.2.4 and 3.2.2.9 above, in the case of a corner site, the exterior side yard requirements are the same as the front yard requirements in section 3.2.2.3 above.

- 3.2.2.11 For any parking area on a corner site, a setback of 1.2 m from the side property line abutting the flanking street is required.
- 3.2.2.12 The Director of Planning may decrease the minimum side yard width or side setback if the Director of Planning considers the intent of this schedule and all applicable Council policies and guidelines.

Rear Yard and Setback

- 3.2.2.13 Despite the minimum rear yard depth and rear setback in section 3.2.2.5(b) above, roof decks and balconies may project into the setback.
- 3.2.2.14 The Director of Planning may decrease the minimum rear yard depth or rear setback if the Director of Planning considers the intent of this schedule and all applicable Council policies and guidelines.

4 GENERAL REGULATIONS

All uses in this district are subject to the following regulations.

4.1 Computation of Floor Area

- 4.1.1 Computation of floor area must include all floors of all buildings, including accessory buildings, both above and below ground level, measured to the extreme outer limits of the building.
- 4.1.2 Computation of floor area must exclude:
 - (a) balconies and decks, and any other appurtenances that the Director of Planning considers similar to the foregoing, provided that the total area of these exclusions does not exceed 8% of the permitted floor area:
 - (b) patios and roof decks, if the Director of Planning considers the impact on privacy and overlook;
 - (c) where floors are used for off-street parking and loading, the taking on or discharging of passengers, bicycle storage, heating and mechanical equipment, or uses that the Director of Planning considers similar to the foregoing, those floors or portions thereof, which are located:
 - (i) at or below the base surface, provided that the maximum exclusion for a parking space does not exceed 7.3 m in length, or
 - (ii) above the base surface and where developed as off-street parking are located in an accessory building situated in the rear yard, provided the maximum exclusion for parking space does not exceed 7.3 m in length;
 - (d) amenity areas, including child day care facilities, recreational facilities and meeting rooms accessory to a dwelling use, to a maximum floor area of 10% of the total permitted floor area; and
 - (e) all residential storage area above or below base surface, except that if the residential storage area above base surface exceeds 3.7 m² per dwelling unit, there will be no exclusion for any of the residential storage area above base surface for that unit.
- 4.1.3 For buildings other than residential rental tenure buildings, the Director of Planning may permit enclosed residential balconies to be excluded in the computation of floor area if the Director of Planning considers all applicable Council policies and guidelines and approves the design of any balcony enclosure, except that:
 - (a) the total area of all open and enclosed balcony or deck exclusions may not exceed 8% of the permitted residential floor area; and
 - (b) no more than 50% of the excluded balcony floor area may be enclosed.

4.2 Horizontal Angle of Daylight

- 4.2.1 Each habitable room must have at least 1 window on an exterior wall of a building.
- 4.2.2 For the purposes of section 4.2.1 above, habitable room means any room except a bathroom or kitchen.

- 4.2.3 Each exterior window must be located so that a plane or planes extending from the window and formed by an angle of 50 degrees, or 2 angles with a sum of 70 degrees, will encounter no obstruction over a distance of 24.0 m.
- 4.2.4 The plane or planes referred to in section **4.2.3** above must be measured horizontally from the centre of the bottom of each window.
- 4.2.5 An obstruction referred to in section 4.2.3 above means:
 - (a) any part of the same building excluding permitted projections; or
 - (b) the largest building permitted on any adjoining site.
- 4.2.6 The Director of Planning may vary the horizontal angle of daylight requirement if:
 - (a) the Director of Planning considers all applicable Council policies and guidelines; and
 - (b) the minimum distance of unobstructed view is at least 3.7 m.

4.3 Dedication of Land

4.3.1 Dedication for Lane Purposes

- 4.3.1.1 Where a site does not abut a lane, or abuts a lane that is less than 6.1 m in width, a portion of the site, as determined by the City Engineer, to a maximum of 3.1 m, must be dedicated for lane purposes.
- 4.3.1.2 Where a dedication is made, it will be deemed not to reduce the site area for the purpose of calculating floor space ratio.

4.3.2 Statutory Right of Way for Sidewalk and Boulevard Purposes

- 4.3.2.1 For all new buildings, a surface statutory right of way on a portion of the site must be provided to the City for sidewalk and boulevard improvements to achieve a distance of 2.5 m from the front property line.
- 4.3.2.2 Despite section **4.3.2.1** above, the Director of Planning or Development Permit Board may permit a reduced surface statutory right of way if the Director of Planning or Development Permit Board considers the intent of this schedule and all applicable Council policies and guidelines.

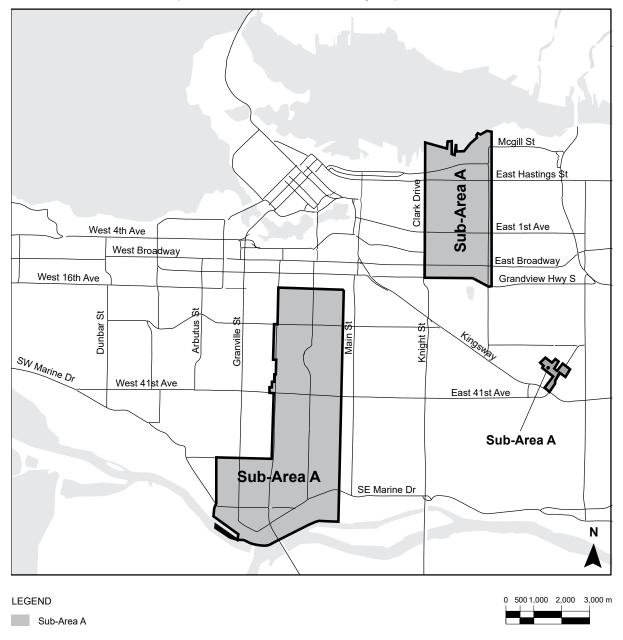
5 RELAXATIONS

- 5.1 The Director of Planning may relax the maximum unit frontage regulations in sections **3.1.2.1** and **3.2.2.1** of this schedule if:
 - (a) a pedestrian amenity area such as a courtyard or resting area is provided, or where pedestrian interest is otherwise maintained; and

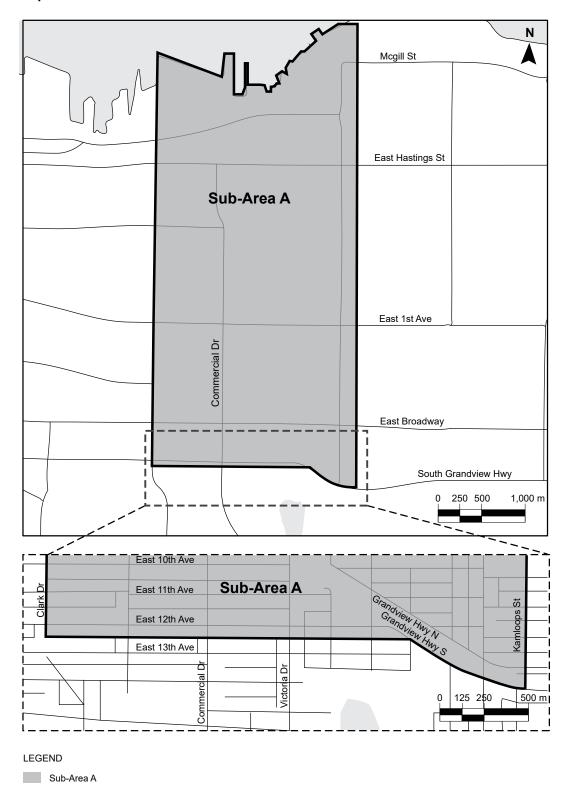
(b) the Director of Planning considers the intent of this schedule and all applicable Council policies and guidelines.

Map 1: Sub-Area A

Sub-area A, as shown in Map 1 below, is further illustrated by Maps 1A, 1B, 1C, 1D and 1E.

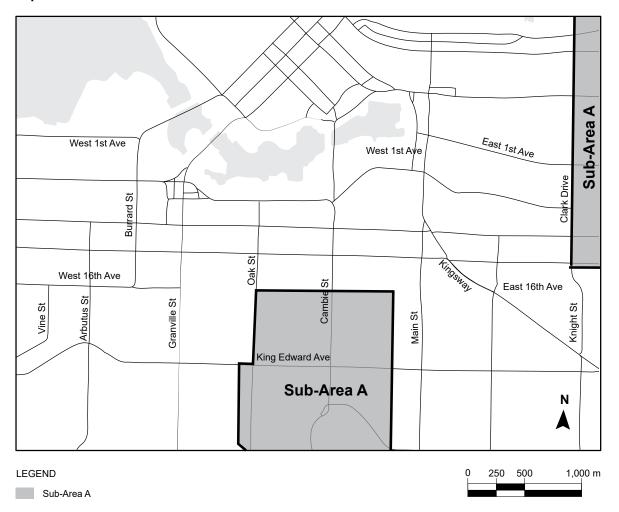


Map 1A: Sub-Area A

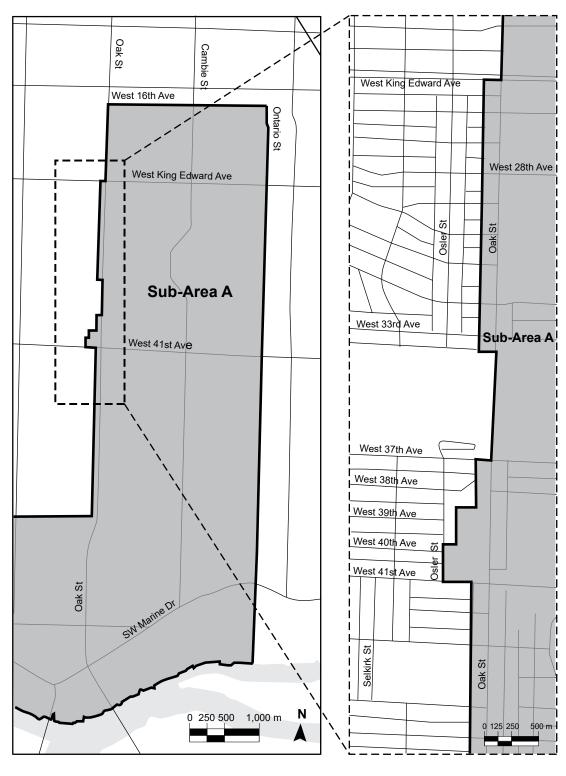


City of Vancouver Zoning and Development By-law

Map1B: Sub-Area A



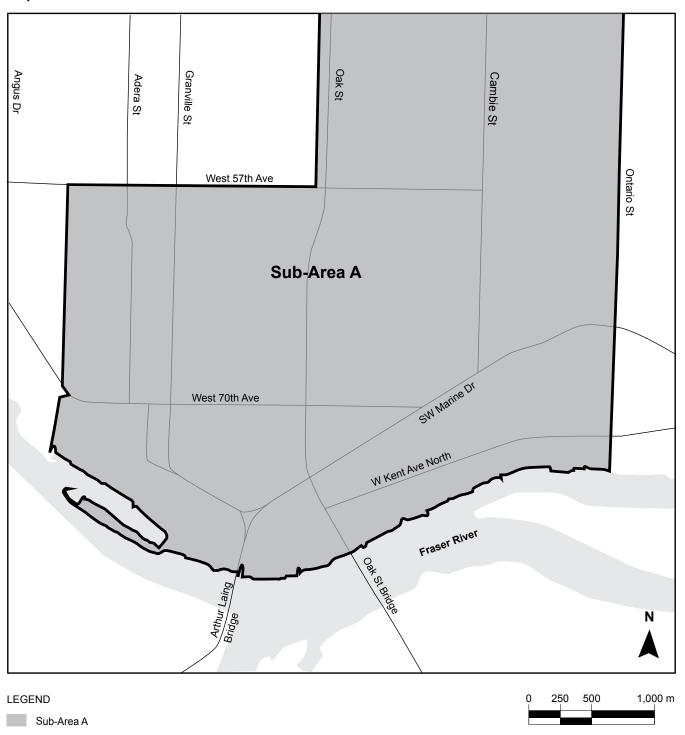
Map 1C: Sub-Area A



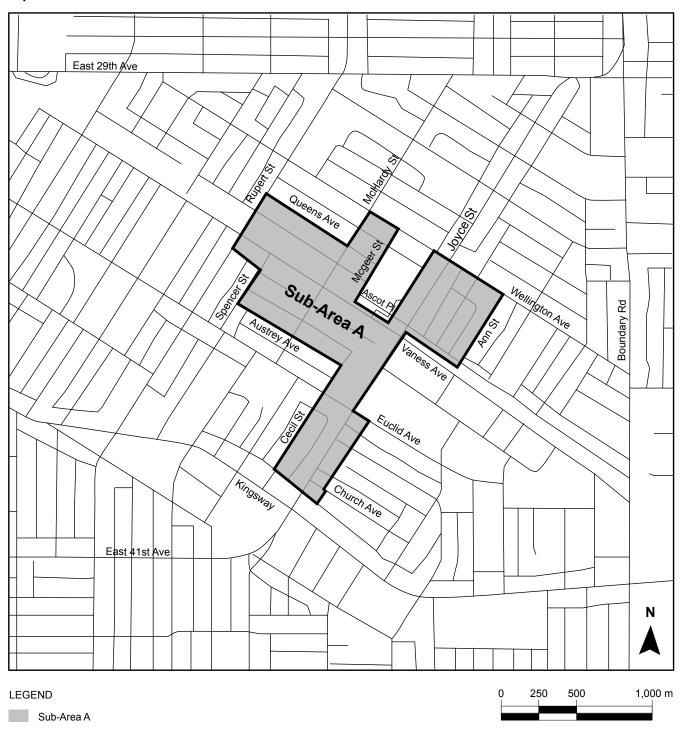
LEGEND

Sub-Area A

Map 1D: Sub-Area A



Map 1E: Sub-Area A



C-3A

District Schedule

1 INTENT AND OVERVIEW

1.1 Intent

The intent of this schedule is to provide for a wide range of goods and services, to maintain commercial activities, specialized services and some light manufacturing uses while preserving the character and general amenity of the area and its immediate surroundings, and to provide for dwelling uses compatible with commercial uses. Acoustic regulations in **Section 10** of this by-law apply to dwelling units.

Without limitation, applicable Council policies and guidelines for consideration include 605 - 645 West Eighth Avenue C-3A Guidelines, Broadway-Arbutus C-3A and 2000 Block West 10th Avenue (North Side) Guidelines, Broadway/Commercial C-3A Guidelines, Burrard Slopes C-3A Guidelines, Cambie Street (East Side) C-3A Guidelines, Central Broadway C-3A Urban Design Guidelines, Main Street C-3A Guidelines and North Burrard C-3A Guidelines.

1.2 Overview

The table below provides an overview of outright and conditional approval uses in the C-3A district, categorized by the minimum site area required, where applicable. Applicable density, form and placement regulations in section 3 of this schedule are cross-referenced in the third column.

| Minimum Site Area | | Density, Form and Placement Regulations |
|----------------------|--|---|
| | All uses in section 2.1 of this schedule | 3.1 |

2 USE REGULATIONS

2.1 Outright and Conditional Approval Uses

All outright and conditional approval uses are subject to all other provisions of this by-law, including **Section 2**, **Section 10** and **Section 11**, and compliance with the regulations of this schedule including section **2.2**.

The uses identified in the table below as outright approval uses are permitted in this district and will be issued a permit.

The uses identified in the table below as conditional approval uses may be approved in this district by the Director of Planning or Development Permit Board, with or without conditions, if the Director of Planning or Development Permit Board considers:

- (a) the intent of this schedule and all applicable Council policies and guidelines; and
- (b) the submission of any advisory group, property owner or tenant.

Uses are listed under their general land use category. Applicable use-specific regulations in section 2.2 of this schedule are cross-referenced in the third column. Cross-references to applicable use-specific regulations are provided for information purposes only and do not form part of this by-law.

| Use | Approval | Use-Specific Regulations |
|---|-------------|-----------------------------|
| Agricultural Uses | | |
| Urban Farm - Class B | Conditional | |
| Cultural and Recreational Uses | | |
| Arcade | Conditional | 2.2.1 |
| Artist Studio | Conditional | 2.2.1 |
| Arts and Culture Event | Outright | 2.2.1 |
| Billiard Hall | Conditional | 2.2.1 |
| Bingo Hall | Conditional | 2.2.1 |
| Bowling Alley | Outright | 2.2.1 |
| Casino - Class 1 | Conditional | 2.2.1 |
| Club | Outright | 2.2.1 |
| Community Centre or Neighbourhood House | Outright | 2.2.1 |
| Fitness Centre | Outright | 2.2.1 |
| Hall | Outright | 2.2.1 |
| Library | Outright | 2.2.1 |
| Museum or Archives | Outright | 2.2.1 |
| Park or Playground | Conditional | |
| Rink | Outright | 2.2.1 |
| Swimming Pool | Outright | 2.2.1 |
| Theatre | Outright | 2.2.1 |
| Zoo or Botanical Garden | Conditional | 2.2.1 |
| Dwelling Uses | | |
| Mixed-Use Residential Building | Conditional | 2.2.2, 2.2.3, 2.2.4 |

| | | Han Smanifia |
|---|-------------|--------------------------|
| Use | Approval | Use-Specific Regulations |
| Multiple Conversion Dwelling, resulting from the conversion of a building existing prior to June 18, 1956 | Conditional | 2.2.5 |
| Multiple Dwelling | Conditional | 2.2.6 |
| Principal Dwelling Unit with Lock-Off Unit | Conditional | 2.2.7 |
| Residential Unit associated with and forming an integral part of an Artist Studio | Conditional | |
| Seniors Supportive or Assisted Housing | Conditional | |
| Institutional Uses | | |
| Ambulance Station | Conditional | 2.2.1 |
| Child Day Care Facility | Conditional | 2.2.1 |
| Church | Conditional | 2.2.1 |
| Community Care Facility – Class B | Conditional | 2.2.1 |
| Detoxification Centre | Conditional | 2.2.1 |
| Group Residence | Conditional | 2.2.1 |
| Hospital | Conditional | 2.2.1 |
| Public Authority Use | Conditional | 2.2.1 |
| School - Elementary or Secondary | Conditional | 2.2.1 |
| School - University or College | Outright | 2.2.1 |
| Social Service Centre | Conditional | 2.2.1 |
| Manufacturing Uses | | |
| Clothing Manufacturing | Conditional | 2.2.1 |
| Dairy Products Manufacturing | Conditional | 2.2.1 |
| Food or Beverage Products Manufacturing - Class B | Conditional | 2.2.1 |
| Ice Manufacturing | Conditional | 2.2.1 |
| Jewellery Manufacturing | Conditional | 2.2.1 |
| Miscellaneous Products Manufacturing - Class B | Conditional | 2.2.1 |
| Printing or Publishing | Conditional | 2.2.1 |
| Textiles or Knit Goods Manufacturing | Conditional | 2.2.1 |
| Office Uses | | |
| Financial Institution | Outright | 2.2.1 |
| General Office | Outright | 2.2.1 |
| Health Care Office | Outright | 2.2.1 |
| Health Enhancement Centre | Conditional | 2.2.1 |

| Use | Approval | Use-Specific Regulations |
|--|-------------|--------------------------|
| Parking Uses | | |
| Parking Uses | Conditional | |
| Retail Uses | | |
| Adult Retail Store | Conditional | 2.2.1 |
| Cannabis Store | Conditional | 2.2.1 |
| Farmers' Market | Conditional | 2.2.8 |
| Furniture or Appliance Store | Outright | 2.2.1 |
| Gasoline Station - Full Serve | Conditional | |
| Gasoline Station - Split Island | Conditional | |
| Grocery or Drug Store, except for Small-Scale Pharmacy | Outright | 2.2.1 |
| Grocery Store with Liquor Store | Conditional | 2.2.1 |
| Liquor Store | Conditional | 2.2.1 |
| Pawnshop | Conditional | 2.2.1 |
| Public Bike Share | Conditional | |
| Retail Store | Outright | 2.2.1 |
| Secondhand Store | Conditional | 2.2.1 |
| Small-Scale Pharmacy | Conditional | 2.2.1 |
| Vehicle Dealer | Conditional | |
| Service Uses | | |
| Animal Clinic | Conditional | 2.2.1 |
| Auction Hall | Outright | 2.2.1 |
| Barber Shop or Beauty Salon | Outright | 2.2.1 |
| Beauty and Wellness Centre | Outright | 2.2.1 |
| Bed and Breakfast Accommodation | Conditional | 2.2.1 |
| Cabaret | Conditional | 2.2.1 |
| Catering Establishment | Outright | 2.2.1 |
| Drive-Through Service | Conditional | |
| Funeral Home | Conditional | 2.2.1 |
| Hotel | Conditional | 2.2.1 |
| Laboratory | Outright | 2.2.1 |
| Laundromat or Dry Cleaning Establishment | Outright | 2.2.1 |
| Motor Vehicle Repair Shop | Conditional | 2.2.1 |
| Motor Vehicle Wash | Conditional | 2.2.1 |
| Neighbourhood Public House | Conditional | |

| | | Use-Specific |
|---|-------------|---------------|
| Use | Approval | Regulations |
| Photofinishing or Photography Laboratory | Conditional | 2.2.1 |
| Photofinishing or Photography Studio | Outright | 2.2.1 |
| Production or Rehearsal Studio | Conditional | 2.2.1 |
| Print Shop | Outright | 2.2.1 |
| Repair Shop - Class A | Conditional | 2.2.1 |
| Repair Shop - Class B | Outright | 2.2.1 |
| Restaurant - Class 1 | Outright | |
| Restaurant - Class 2 | Conditional | 2.2.1 |
| Restaurant - Drive-In | Conditional | |
| School - Arts or Self-Improvement | Conditional | 2.2.1 |
| School - Business | Outright | 2.2.1 |
| School - Vocational or Trade | Outright | 2.2.1 |
| Short Term Rental Accommodation | Conditional | 2.2.1 |
| Sign Painting Shop | Outright | 2.2.1 |
| Wedding Chapel | Conditional | 2.2.1 |
| Transportation and Storage Uses | | |
| Mini-Storage Warehouse | Conditional | 2.2.1 |
| Storage Warehouse | Conditional | 2.2.1 |
| Taxicab or Limousine Station | Conditional | |
| Utility and Communication Uses | | |
| Public Utility | Conditional | 2.2.1 |
| Radiocommunication Station | Conditional | 2.2.1 |
| Recycling Depot | Conditional | 2.2.1 |
| Wholesale Uses | | |
| Lumber and Building Materials Establishment | Conditional | |
| Wholesaling - Class A | Conditional | 2.2.1 |
| Wholesaling - Class B | Conditional | 2.2.1 |
| uncategorized | | |
| Accessory Buildings, customarily ancillary to any use listed in this section 2.1 | Outright | 2.2.1, 2.2.9 |
| Accessory Uses, customarily ancillary to any outright approval use listed in this section 2.1 | Outright | 2.2.1, 2.2.10 |
| Accessory Uses, customarily ancillary to any use listed in this section 2.1 | Conditional | 2.2.1, 2.2.11 |

| Use | Approval | Use-Specific Regulations |
|---|-------------|-----------------------------|
| Any other use that is not specifically listed and defined as a use in Section 2 of this by-law | Conditional | 2.2.1, 2.2.12 |
| Deposition or extraction of material, which alters the configuration of the land | Conditional | |

2.2 Use-Specific Regulations

- 2.2.1 All commercial uses listed in section 2.1 of this schedule and all outright approval accessory uses listed in section 2.1 of this schedule, must be carried on wholly within a completely enclosed building, other than the following:
 - (a) arts and culture event;
 - (b) display of flowers, plants, fruits and vegetables;
 - (c) drive-through service;
 - (d) farmers' market;
 - (e) gasoline station full serve;
 - (f) gasoline station split island;
 - (g) lumber and buildings material establishment;
 - (h) neighbourhood public house;
 - (i) outdoor eating area in combination with a cabaret, club, grocery or drug store, restaurant class 2, or retail store, subject to any conditions that the Director of Planning considers necessary, having regard to the area and location of the eating area with respect to adjoining sites, the hours of operation and the intent of this schedule;
 - (j) parking and loading facilities;
 - (k) public bike share;
 - (I) restaurant class 1;
 - (m) restaurant drive-in;
 - (n) taxicab or limousine station;
 - (o) urban farm class B; and
 - (p) vehicle dealer,

except that the Director of Planning may vary this regulation to permit the outdoor display of retail goods, and the Director of Planning may impose any conditions that the Director of Planning considers necessary,

having regard to the types of merchandise, the area and location of the display with respect to adjoining sites, the hours of operation and the intent of this schedule.

- 2.2.2 Any non-dwelling uses listed in section 2.1 of this schedule are permitted in a mixed-use residential building.
- 2.2.3 Mixed-use residential building may be permitted if the Director of Planning considers the design and liveability of the dwelling units.
- 2.2.4 No portion of the first storey of a mixed-use residential building, to a depth of 10.7 m from the front wall of the building and extending across its full width, may be used for dwelling uses except for entrances to the residential portion.
- 2.2.5 Multiple conversion dwelling, resulting from the conversion of a building existing prior to June 18, 1956, may be permitted if:
 - (a) the Director of Planning considers:
 - (i) the quality and liveability of the resulting units,
 - (ii) the suitability of the building for conversion in terms of age and size, and
 - (iii) the impact of the conversion on adjacent properties and the character of the area; and
 - (b) there are no additions to the building.
- 2.2.6 Multiple dwelling may be permitted if the Director of Planning considers the site suitable for dwelling uses.
- 2.2.7 Principal dwelling unit with lock-off unit is permitted only in a mixed-use residential building or multiple dwelling.
- 2.2.8 Farmers' market may be permitted if the Director of Planning considers the appropriateness of the use with respect to compatibility with nearby sites, parking, traffic, noise, hours of operation, size of facility and pedestrian amenity.
- 2.2.9 Accessory buildings customarily ancillary to any use listed in section **2.1** of this schedule are permitted as an outright approval use if:
 - (a) no accessory building exceeds 3.7 m in height measured to:
 - (i) the highest point of a flat roof,
 - (ii) the deck line of a mansard roof, or
 - (iii) the mean height between the eaves and the ridge of a gable, hip or gambrel roof,
 - provided that no portion of an accessory building exceeds 4.6 m in building height;
 - (b) all accessory buildings are located:

- (i) in the rear yard, and
- (ii) at least 3.1 m from the ultimate centre line of any rear or flanking lane; and
- (c) the total floor area of all accessory buildings, measured to the extreme outer limits of the building, does not exceed 15% of the total site area,

except that the Director of Planning may vary the maximum height, the location regulations, and the floor area regulations to a maximum total floor area not exceeding 33.3% of the gross floor area of the principal use.

- 2.2.10 Accessory uses customarily ancillary to any outright approval use listed in section 2.1 of this schedule are permitted provided that the total floor area of all accessory uses does not exceed 25% of the gross floor area of the principal use, unless permitted as an outright approval use pursuant to section 2.1 of this schedule, except that the Director of Planning may vary the floor area regulations to a total floor area not exceeding 33.3% of the gross floor area of the principal use.
- 2.2.11 Accessory uses customarily ancillary to any conditional approval use listed in section **2.1** of this schedule must comply with the provisions in section **2.2.10** above.
- 2.2.12 Any other use that is not specifically listed and defined as a use in **Section 2** of this by-law may be permitted if the Director of Planning considers the use to be comparable in nature to the uses listed in this schedule, having regard to the intent of this schedule.

3 DENSITY, FORM AND PLACEMENT REGULATIONS

This section contains density, form and placement regulations organized by use.

3.1 All Uses

All uses in this district are subject to the following regulations.

3.1.1 Density and Floor Area

- 3.1.1.1 The maximum floor space ratio is 1.00, except that:
 - (a) the Director of Planning or Development Permit Board may increase the permitted floor space ratio to a maximum of 3.00, if the Director of Planning or Development Permit Board considers:
 - (i) the relationship of the development with nearby residential areas,
 - (ii) the height, bulk, location and overall design of the building and its impact on the site, surrounding buildings and streets, and existing views,
 - (iii) the amount of open space, including plazas, and the impact of the overall design on the general amenity of the area,
 - (iv) the impact of the development on traffic in the area,
 - (v) the provision for pedestrian needs,
 - (vi) the design and liveability of any dwelling uses, and
 - (vii) the intent of this schedule and all applicable Council policies and guidelines;
 - (b) despite section 3.1.1.1(a) above, if there is no heritage density available for transfer, the Director of Planning or Development Permit Board may permit an additional increase in the permitted floor area of 1 m² per amenity share provided to the City at no cost to the City, to a maximum of 10% of the permitted floor space ratio, if the Director of Planning or Development Permit Board considers the intent of this schedule, all applicable Council policies and guidelines, and the submission of any advisory group, property owner or tenant; and
 - (c) the Development Permit Board may increase the permitted floor space ratio by a maximum of 10% where the increase results from a transfer of heritage density, except that this section 3.1.1.1(c) does not apply to a development where there has been an increase in floor space ratio pursuant to section 3.1.1.1(b) above.
- 3.1.1.2 Despite section **3.1.1.1(b)** above, the maximum floor space ratio achievable as a result of the provision of amenity shares must otherwise comply in all respects with this schedule and this by-law.
- 3.1.1.3 For the purposes of this section **3.1.1**, "heritage density" means density provided as compensation for a heritage designation, which is transferred from the site of the designated heritage property to another site in accordance with **Heritage Incentive Program Policies and Procedures**.

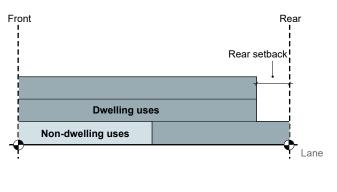
3.1.2 Building Form and Placement

| | Regulations | C-3A | |
|---------|---|--------------|--|
| 3.1.2.1 | Maximum building height | 9.2 m | |
| 3.1.2.2 | Front yard | not required | |
| 3.1.2.3 | Minimum side yard width for a side yard that: | | |
| | (a) adjoins a site located in any RM district, without the intervention of a lane | 1.5 m | |
| | (b) adjoins a site located in any RA, R1 or RT district, without the intervention of a lane | 0.9 m | |
| | (c) does not adjoin a site located in an R district | not required | |
| 3.1.2.4 | Minimum rear yard depth | 3.1 m | |
| 3.1.2.5 | Minimum rear setback for portions of a building containing dwelling uses | 7.6 m | |

Building Height

- 3.1.2.6 The Director of Planning or Development
 Permit Board may increase the maximum
 building height if the Director of Planning or
 Development Permit Board considers:
 - (a) the relationship of the development with nearby residential areas;
 - (b) the height, bulk, location and overall design of the building and its impact on the site, surrounding buildings and streets, and existing views;

Diagram: Rear yard and rear setback



- Property line
- (c) the amount of open space, including plazas, and the impact of the overall design on the general amenity of the area;
- (d) the provision for pedestrian needs;
- (e) the preservation of the character and general amenity desired for the area; and
- (f) the intent of this schedule, all applicable Council policies and guidelines, and the submission of any advisory group, property owner or tenant.

Front Yard

3.1.2.7 For any parking area, a setback of 1.2 m from the front property line is required.

Side Yard and Side Setback

- 3.1.2.8 Despite the minimum side yard width in section **3.1.2.3(c)** above, where a side yard is provided, although not required, the minimum side yard width is 0.9 m.
- 3.1.2.9 For any parking area on a corner site, a side setback of 1.2 m from the side property line abutting the flanking street is required.

Rear Yard and Rear Setback

3.1.2.10 Despite the minimum rear yard depth and rear setback in sections 3.1.2.4 and 3.1.2.5 above, where the rear of a site abuts a lane, the required minimum rear yard depth and rear setback will be decreased by the distance between the rear property line and the ultimate centre line of the lane.

4 GENERAL REGULATIONS

All uses in this district are subject to the following regulations.

4.1 Amenity Shares

- 4.1.1 For the purposes of this schedule, amenity means conservation of protected heritage property.
- 4.1.2 For the purposes of this schedule, the cost of an amenity share is the amount specified per m² in **Schedule G: Heritage Amenity Share Cost Schedule** of this by-law for the C-3A zoning district.

4.2 Computation of Floor Area

- 4.2.1 Computation of floor area must include:
 - (a) all floors of all buildings, including accessory buildings, both above and below ground level, measured to the extreme outer limits of the building; and
 - (b) in dwelling units and artist studios, where the distance from a floor to the floor above, or where there is no floor above, to the top of the roof rafters or deck, exceeds 3.7 m, an additional amount equal to the area of the floor below the excess height, except that the Director of Planning may exclude additional height in combination with:
 - (i) an undeveloped floor area beneath roof elements which are, in the opinion of the Director of Planning, solely for decorative purposes and to which the only means of access is a hatch, residential lobby or mechanical penthouse, or
 - (ii) venting skylights, opening clerestory windows or other similar features which, in the opinion of the Director of Planning, reduce energy consumption or improve natural light and ventilation.

4.2.2 Computation of floor area must exclude:

- (a) balconies and decks, and any other appurtenances that the Director of Planning considers similar to the foregoing, provided that the total area of these exclusions does not exceed 8% of the permitted floor area;
- (b) patios and roof decks, if the Director of Planning considers the impact on privacy and overlook;
- (c) where floors are used for off-street parking and loading, the taking on or discharging of passengers, bicycle storage, heating and mechanical equipment, or uses that the Director of Planning considers similar to the foregoing, those floors or portions thereof, which are located:
 - (i) at or below the base surface, provided that the maximum exclusion for a parking space does not exceed 7.3 m in length, or
 - (ii) above the base surface, and where developed as off-street parking, are located in an accessory building situated in the rear yard, provided that the maximum exclusion for a parking space does not exceed 7.3 m in length;

- (d) amenity areas for the social and recreational enjoyment of residents and employees, or providing a service to the public, including facilities for general fitness, general recreation and child day care, if:
 - (i) the total excluded floor area does not exceed the lesser of 20% of the permitted floor area or 1,000 m², and
 - (ii) in the case of child day care facilities the Director of Planning is satisfied that there is a need for a child day care facility in the immediate neighbourhood; and
- (e) all residential storage area above or below base surface, except that if the residential storage area above base surface exceeds 3.7 m² per dwelling unit, there will be no exclusion for any of the residential storage area above base surface for that unit.
- 4.2.3 The Director of Planning may permit the following to be excluded from the computation of floor area:
 - (a) enclosed residential balconies, if the Director of Planning considers the intent of this schedule and all applicable Council policies and guidelines and approves the design of any balcony enclosure, except that:
 - (i) the total area of all open and enclosed balcony or deck exclusions may not exceed 8% of the permitted residential floor area, and
 - (ii) no more than 50% of the excluded balcony floor area may be enclosed; and
 - (b) interior public space, including atria and other similar spaces, if:
 - (i) the excluded area does not exceed the lesser of 10% of the permitted floor area or 600 m²,
 - (ii) the excluded area is secured by covenant and right-of-way in favour of the City of Vancouver which set out public access and use, and
 - (iii) the Director of Planning considers the intent of this schedule and all applicable Council policies and guidelines.

4.3 Horizontal Angle of Daylight

- 4.3.1 Each habitable room must have at least 1 window on an exterior wall of a building.
- 4.3.2 For the purposes of section 4.3.1 above, habitable room means any room except a bathroom or kitchen.
- 4.3.3 Each exterior window must be located so that a plane or planes extending from the window and formed by an angle of 50 degrees, or 2 angles with a sum of 70 degrees, will encounter no obstruction over a distance of 24.0 m.
- 4.3.4 The plane or planes referred to in section **4.3.3** above must be measured horizontally from the centre of the bottom of each window.
- 4.3.5 An obstruction referred to in section 4.3.3 above means:

- (a) any part of the same building excluding permitted projections; or
- (b) the largest building permitted on any adjoining site.
- 4.3.6 The Director of Planning may vary the horizontal angle of daylight requirement if:
 - (a) the Director of Planning considers the intent of this schedule and all applicable Council policies and guidelines; and
 - (b) the minimum distance of unobstructed view is at least 3.7 m.

5 RELAXATIONS

- Where a need for any public, social, cultural or recreational facility has been demonstrated to the satisfaction of the Development Permit Board, the Board may relax the maximum floor space ratio for any 1 building that includes 1 or more of such facilities, and may require that any such facility be preserved in the public domain by way of a registered agreement and operated by the City or its delegates.
- In determining the increase in floor area that may be permitted under section **5.1** above, the Development Permit Board must consider:
 - (a) the construction cost of the facility;
 - (b) any costs to the developer of continuing maintenance required for the facility;
 - (c) the rental value of the increased floor area;
 - (d) the value of any authorized relaxation of other restrictions; and
 - (e) the opinion of City Council.

C-5, C-5A and C-6

Districts Schedule

1 INTENT AND OVERVIEW

1.1 Intent

The intent of this schedule is to provide for retail and services uses and forms of development compatible with the primarily residential character of the West End, and to provide for dwelling units in C-5A and C-6 designed to be compatible with commercial uses. This schedule encourages the scale and function of the external design of buildings oriented towards pedestrians. Acoustic regulations in **Section 10** of this by-law apply to dwelling units.

The C-5 district provides opportunities for commercial uses throughout the district and opportunities for nightlife in the Davie Village. The C-5A district differs from the C-5 district by providing density bonuses for social housing and secured market rental housing. The C-6 district provides a transition between the Downtown and the West End and differs from the C-5 and C-5A districts by permitting a greater density and scale.

1.2 Overview

The table below provides an overview of outright and conditional approval uses in the C-5, C-5A and C-6 districts, categorized by the minimum site area required, where applicable. Applicable density, form and placement regulations in section 3 of this schedule are cross-referenced in the third column.

| Minimum Site Area | Use | Density, Form and Placement Regulations |
|----------------------|--|---|
| | All uses in section 2.1 of this schedule | 3.1 |

2 USE REGULATIONS

2.1 Outright and Conditional Approval Uses

All outright and conditional approval uses are subject to all other provisions of this by-law, including Section 2, Section 10 and Section 11, and compliance with the regulations of this schedule including section 2.2.

The uses identified in the table below as outright approval uses are permitted in these districts and will be issued a permit.

The uses identified in the table below as conditional approval uses may be approved in these districts by the Director of Planning or Development Permit Board, with or without conditions, if the Director of Planning or Development Permit Board considers:

- (a) the intent of this schedule and all applicable Council policies and guidelines; and
- (b) the submission of any advisory group, property owner or tenant.

Uses are listed under their general land use category. Applicable use-specific regulations in section 2.2 of this schedule are cross-referenced in the third column. Cross-references to applicable use-specific regulations are provided for information purposes only and do not form part of this by-law.

| Use | Approval | Use-Specific Regulations |
|---|-------------|--------------------------|
| Agricultural Uses | | |
| Urban Farm - Class B | Conditional | |
| Cultural and Recreational Uses | | |
| Artist Studio | Conditional | 2.2.1 |
| Arts and Culture Event | Outright | 2.2.1 |
| Billiard Hall | Outright | 2.2.1 |
| Bowling Alley | Outright | 2.2.1 |
| Club | Outright | 2.2.1, 2.2.2 |
| Community Centre or Neighbourhood House | Outright | 2.2.1 |
| Fitness Centre | Outright | 2.2.1 |
| Library | Outright | 2.2.1 |
| Museum or Archives | Outright | 2.2.1 |
| Rink | Outright | 2.2.1 |
| Swimming Pool | Outright | 2.2.1 |
| Theatre | Outright | 2.2.1 |
| Dwelling Uses | | |
| Dwelling uses, existing on or before February 4, 2014 and only in the C-5 district | Conditional | 2.2.3 |
| Mixed-Use Residential Building, only in the C-5A and C-6 districts | Conditional | 2.2.2, 2.2.4, 2.2.5 |
| Residential Unit associated with and forming an integral part of an Artist Studio, only in the C-5A and C-6 districts | Conditional | |
| Seniors Supportive or Assisted Housing, only in the C-5A and C-6 districts | Conditional | |

| | | llee Cresifie |
|---|-------------|--------------------------|
| Use | Approval | Use-Specific Regulations |
| Seniors Supportive or Assisted Housing, existing on or before February 4, 2014 and only in the C-5 district | Conditional | 2.2.3 |
| Institutional Uses | | |
| Ambulance Station | Conditional | 2.2.1, 2.2.6 |
| Child Day Care Facility | Outright | 2.2.2 |
| Community Care Facility – Class B, only in the C-5A and C-6 districts | Conditional | 2.2.1 |
| Community Care Facility – Class B, existing on or before February 4, 2014 and only in the C-5 district | Conditional | 2.2.1, 2.2.3 |
| Detoxification Centre | Conditional | 2.2.1, 2.2.7 |
| Group Residence, only in the C-5A and C-6 districts | Conditional | 2.2.1 |
| Group Residence, existing on or before February 4, 2014 and only in the C-5 district | Conditional | 2.2.1, 2.2.3 |
| Public Authority Use | Conditional | 2.2.1, 2.2.6 |
| School - Elementary or Secondary | Outright | 2.2.1 |
| School - University or College | Outright | 2.2.1 |
| Social Service Centre | Outright | 2.2.1, 2.2.2 |
| Office Uses | | |
| Financial Institution | Outright | 2.2.1 |
| General Office | Outright | 2.2.1 |
| Health Care Office | Outright | 2.2.1 |
| Health Enhancement Centre | Conditional | 2.2.1 |
| Parking Uses | | |
| Parking Area | Conditional | 2.2.8 |
| Retail Uses | | |
| Adult Retail Store | Conditional | 2.2.1 |
| Cannabis Store | Conditional | 2.2.1 |
| Farmers' Market | Conditional | 2.2.9 |
| Furniture or Appliance Store | Outright | 2.2.1 |
| Gasoline Station - Full Serve | Conditional | 2.2.10 |
| Gasoline Station - Split Island | Conditional | 2.2.10 |
| Grocery or Drug Store, except for Small-Scale Pharmacy | Outright | 2.2.1 |
| Grocery Store with Liquor Store | Conditional | 2.2.1, 2.2.11 |
| Liquor Store | Conditional | 2.2.1, 2.2.11 |
| Pawnshop | Conditional | 2.2.1, 2.2.12 |

| Use | Approval | Use-Specific Regulations |
|---|-------------|--------------------------|
| Public Bike Share | Conditional | |
| Retail Store | Outright | 2.2.1 |
| Secondhand Store | Conditional | 2.2.1, 2.2.12 |
| Small-Scale Pharmacy | Conditional | 2.2.1 |
| Service Uses | | |
| Animal Clinic | Outright | 2.2.1 |
| Barber Shop or Beauty Salon | Outright | 2.2.1 |
| Beauty and Wellness Centre | Outright | 2.2.1 |
| Bed and Breakfast Accommodation | Conditional | 2.2.1 |
| Cabaret | Conditional | 2.2.1, 2.2.13 |
| Catering Establishment | Outright | 2.2.1 |
| Hotel | Conditional | 2.2.1, 2.2.14 |
| Laundromat or Dry Cleaning Establishment | Outright | 2.2.1 |
| Neighbourhood Public House | Conditional | 2.2.15 |
| Photofinishing or Photography Studio | Outright | 2.2.1 |
| Print Shop | Conditional | 2.2.1 |
| Repair Shop - Class B | Outright | 2.2.1 |
| Restaurant - Class 1 | Outright | |
| Restaurant - Class 2 | Conditional | 2.2.13 |
| School - Arts or Self-Improvement | Outright | 2.2.1 |
| School - Business | Outright | 2.2.1 |
| School - Vocational or Trade | Outright | 2.2.1 |
| Short Term Rental Accommodation | Conditional | 2.2.1 |
| Utility and Communication Uses | | |
| Public Utility | Conditional | 2.2.1, 2.2.16 |
| Recycling Depot | Conditional | 2.2.1 |
| uncategorized | | |
| Accessory Uses, customarily ancillary to any outright approval use listed in this section 2.1 | Outright | 2.2.1, 2.2.17 |
| Accessory Uses, customarily ancillary to any conditional approval use listed in this section 2.1 | Conditional | 2.2.1, 2.2.18 |
| Any other use that is not specifically listed and defined as a use in Section 2 of this by-law | Conditional | 2.2.1, 2.2.19 |
| Deposition or extraction of material, which alters the configuration of the land | Conditional | |

2.2 Use-Specific Regulations

- 2.2.1 All commercial uses listed in section 2.1 of this schedule, and all outright approval accessory uses accessory to the outright commercial uses listed in section 2.1 of this schedule, must be carried on wholly within a completely enclosed building, other than the following:
 - (a) arts and culture event;
 - (b) child day care facility;
 - (c) display of flowers, plants, fruits and vegetables;
 - (d) farmers' market;
 - (e) gasoline station full serve;
 - (f) gasoline station split island;
 - (g) neighbourhood public house;
 - (h) outdoor eating area in combination with a cabaret, club, grocery or drug store or retail store, subject to any conditions that the Director of Planning considers necessary, having regard to the area and location of the eating area with respect to adjoining sites, the hours of operation and the intent of this schedule;
 - (i) parking and loading facilities;
 - (i) public bike share;
 - (k) restaurant; and
 - (I) urban farm class B.
- 2.2.2 In the C-5A and C-6 districts, no portion of any floor of a club, social service centre or child day care facility is permitted within 2.0 m of street grade along a fronting street or flanking street if the adjoining site on the flanking street is in a C district, except for entrances.
- 2.2.3 In the C-5 district, no portion of any floor of a dwelling unit, community care facility class B or group residence is permitted within 2.0 m of street grade along the fronting street or a flanking street if the adjoining site on the flanking street is in a C district, except for entrances.
- 2.2.4 Any of the non-dwelling uses listed in section **2.1** of this schedule are permitted in a mixed-use residential building.
- 2.2.5 Mixed-use residential building may be permitted if the Director of Planning or Development Permit Board considers the appropriateness of the use with respect to compatibility with use.
- 2.2.6 Ambulance station and public authority may be permitted if the Director of Planning or Development Permit Board considers the appropriateness of the use with respect to compatibility with surrounding uses, pedestrian amenity, and vehicular ingress and egress.

- 2.2.7 Detoxification centre may be permitted if the Director of Planning or Development Permit Board considers the appropriateness of the use with respect to compatibility with surrounding uses and size.
- 2.2.8 Parking area may be permitted if the Director of Planning or Development Permit Board considers the appropriateness of the use with respect to compatibility with surrounding uses and pedestrian amenity.
- 2.2.9 Farmers' market may be permitted if the Director of Planning or Development Permit Board considers the appropriateness of the use with respect to compatibility with nearby sites, parking, traffic, noise, hours of operation, size of facility and pedestrian amenity.
- 2.2.10 Gasoline station full serve and gasoline station split island may be permitted if the Director of Planning or Development Permit Board considers the appropriateness of the use with respect to compatibility with surrounding uses, pedestrian amenity, number existing, and vehicular ingress and egress.
- 2.2.11 Grocery store with liquor store and liquor store may be permitted if the Director of Planning or Development Permit Board considers the appropriateness of the use with respect to compatibility with surrounding uses, number existing, hours of operation, social and policing impacts, and vehicular ingress and egress.
- 2.2.12 Pawnshop and secondhand store may be permitted if the Director of Planning or Development Permit Board considers the appropriateness of the use with respect to compatibility with surrounding uses, pedestrian amenity, number existing, social and policing impacts, hours of operation, and vehicular ingress and egress.
- 2.2.13 Cabaret or restaurant class 2 may be permitted if the Director of Planning or Development Permit Board considers the appropriateness of the use with respect to parking, vehicular circulation, compatibility with surrounding uses and noise control.
- 2.2.14 Hotel may be permitted if the Director of Planning or Development Permit Board considers the appropriateness of the use with respect to design compatibility with any proximate residential area, size of liquor facilities, noise control, parking, loading, and taxi and bus ingress and egress.
- 2.2.15 Neighbourhood public house may be permitted if the Director of Planning or Development Permit Board considers the appropriateness of the use with respect to vehicular circulation and compatibility with surrounding uses.
- 2.2.16 Public utility may be permitted if the Director of Planning or Development Permit Board considers the appropriateness of the use with respect to compatibility with surrounding uses, pedestrian amenity, and category of facility.
- 2.2.17 Accessory uses customarily ancillary to any outright approval use listed in section 2.1 of this schedule are permitted provided that the total floor area of all accessory uses does not exceed 25% of the gross floor area of the principal use, unless permitted as an outright approval use pursuant to section 2.1 of this schedule.
- 2.2.18 Accessory uses customarily ancillary to any conditional approval use listed in section **2.1** of this schedule must comply with the provisions in section **2.2.17** above.

2.2.19 Any other use that is not specifically listed and defined as a use in **Section 2** of this by-law may be permitted if the Director of Planning considers the use to be comparable in nature to the uses listed in this schedule, having regard to the intent of this schedule.

3 DENSITY, FORM AND PLACEMENT REGULATIONS

This section contains density, form and placement regulations organized by use.

3.1 All Uses

All uses in these districts are subject to the following regulations.

3.1.1 Density and Floor Area

- 3.1.1.1 The maximum floor space ratio is 2.20 in the C-5 and C-5A districts and 2.60 in the C-6 district, except that:
 - (a) for a hotel existing on or before February 4, 2014, the floor space ratio must not exceed the greater of the floor space ratio existing on September 30, 1986 or the maximum floor space ratio permitted in this section 3.1.1.1; and
 - (b) if there is no heritage density available for transfer, the Director of Planning or Development Permit Board may increase the permitted floor area by 1 m² for each amenity share provided to the City at no cost to the City, to a maximum of 10% above the maximum permitted floor space ratio, if the Director of Planning or Development Permit Board considers the intent of this schedule, all applicable Council policies and guidelines, and the submission of any advisory group, property owner or tenant.
- 3.1.1.2 The Director of Planning may increase the permitted floor area for hotel existing on September 30, 1986, by a maximum of 5% if, in the opinion of the Director of Planning, the increase in floor area will result in enhanced pedestrian amenities.
- 3.1.1.3 The Development Permit Board may increase the permitted floor space ratio by a maximum of 10% where the increase results from a transfer of heritage density, except that this increase must not apply to a hotel where the floor area has already been increased pursuant to section 3.1.1.2 above or a development where there has been an increase in floor space ratio pursuant to section 3.1.1.1(b) above.
- 3.1.1.4 The Director of Planning or Development Permit Board may increase the maximum floor space ratio in the C-5A and C-6 districts for mixed-use residential building, if:
 - (a) the floor space ratio does not exceed:
 - (i) 7.00 in the C-5A district, and
 - (ii) 8.75 in the C-6 district, except that the floor space ratio must be at least 1.20 for non-dwelling uses;
 - (b) either a minimum of 20% of the floor area included in the calculation of floor space ratio is developed as social housing, or all dwelling units are secured market rental housing, except that this requirement does not apply to any portion of floor area that is increased pursuant to sections 3.1.1.1(b) or 3.1.1.3 above; and
 - (c) the Director of Planning or the Development Permit Board considers the intent of this schedule and all applicable Council policies and guidelines.

- 3.1.1.5 For the purposes of section 3.1.1.3 above, "heritage density" means density provided as compensation for a heritage designation, which is transferred from the site of the designated heritage property to another site in accordance with Heritage Incentive Program Policies and Procedures.
- 3.1.1.6 Despite section **3.1.1.1(b)** above, the maximum floor space ratio achievable as a result of the provision of amenity shares must otherwise comply in all respects with this schedule and this by-law.

3.1.2 Building Form and Placement

| | Regulations | C-5 and C-5A | C -6 |
|---------|--|---------------|-------------|
| 3.1.2.1 | Maximum unit frontage located on a floor having an elevation within 2.0 m of street grade, except for community centre, gasoline station - full serve, gasoline station - split island, parking area, and school - elementary or secondary | 7.7 m | no maximum |
| 3.1.2.2 | Maximum building height | 18.3 m | |
| 3.1.2.3 | Front yard | not permitted | |
| 3.1.2.4 | Side yard | not permitted | |
| 3.1.2.5 | Minimum rear yard and rear setback for portions of a building: | | |
| | (a) not containing dwelling uses | 7.6 | 5 m |
| | (b) containing non-dwelling uses | not re | quired |

Frontage

- 3.1.2.6 The Director of Planning or Development Permit Board may increase the maximum unit frontage in the case of a grocery or drug store existing as of May 18, 1993, and for other retail or service uses on the same site if:
 - (a) the Director of Planning or Development Permit Board considers the intent of this schedule and is satisfied that the scale of development at the street property line will relate to pedestrians;
 - (b) the site has a frontage exceeding 45.8 m as of May 18, 1993;
 - (c) no more than a total of 50% of the frontage of the site is occupied by grocery or drug store, or grocery store with liquor store and their departments, except that this total amount must be interspersed with other retail or service uses; and
 - (d) windows at the street property line are clear-glazed and unobstructed so that the interior of the premises are at all times visible from the sidewalk.

3.1.2.7 For the purposes of section 3.1.2.6 above, any department of a grocery or drug store, or grocery store with liquor store that has its own check-out facility and entrance/exit door to the street is deemed to be an individual occupancy.

Building Height

- 3.1.2.8 Despite the maximum building height in section 3.1.2.2 above, no portion of the building may extend above the envelope formed by a vertical line measuring 7.4 m in height at the north, northeast or northwest property line at a street or lane and a vertical line measuring 11.0 m at the south, southeast or southwest property line at a street or lane and a plane formed by an angle of 120 degrees measured from each of the vertical lines.
- 3.1.2.9 The Director of Planning or Development
 Permit Board may increase the maximum
 building height to a height not exceeding
 64.0 m in the C-5A and C-6 districts if the
 Director of Planning or Development Permit
 Board considers:
 - (a) the impact on neighbourhood liveability and environmental quality;
 - (b) the impact on views, shadowing, privacy, lower level treatment of buildings, and open space; and
 - (c) the intent of this schedule, all applicable Council policies and guidelines, and the submission of any advisory group, property owner or tenant.



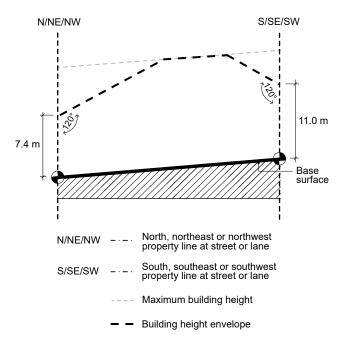
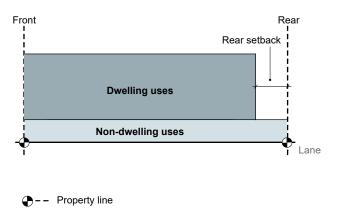


Diagram: Rear yard and rear setback



- 3.1.2.10 The Director of Planning or Development Permit Board may permit a portion of a building to extend above the building envelope prescribed in section 3.1.2.8 above, except that the building height must not exceed 18.3 m in the C-5 district, if the Director of Planning or Development Permit Board considers:
 - (a) the impact on neighbourhood liveability and environmental quality;
 - (b) the impact on views, shadowing, privacy, lower level treatment of buildings, and open space; and

- (c) the intent of this schedule, all applicable Council policies, and guidelines and the submission of any advisory group, property owner or tenant.
- 3.1.2.11 The Director of Planning or Development Permit Board may vary the maximum building height regulations for a mixed-use residential building in the C-6 district if the Director of Planning or Development Permit Board considers the intent of the schedule and all applicable Council policies and guidelines, and:
 - (a) the maximum building height does not exceed 91.4 m; and
 - (b) either a minimum of 20% of the floor area included in the calculation of floor space ratio is developed as social housing, or all dwelling units are secured market rental housing.

Front Yard

3.1.2.12 Despite section 3.1.2.3 above, the Director of Planning may permit a front yard if the Director of Planning is satisfied that shopping continuity and pedestrian amenity along any abutting sidewalk will be achieved.

Side Yard and Side Setback

- 3.1.2.13 Despite section 3.1.2.4 above, the Director of Planning may permit a side yard if:
 - (a) a portion of a building contains dwelling uses, in which case that portion may be set back from the side property lines to comply with the horizontal angle of daylight regulations in section 4.4 of this schedule; or
 - (b) the Director of Planning is satisfied that shopping continuity and pedestrian amenity along any abutting sidewalk will be achieved.

Rear Yard and Rear Setback

- 3.1.2.14 Despite the minimum rear yard depth and rear setback in section 3.1.2.5(b) above, where the rear of the site abuts a lane, the required minimum rear yard depth will be decreased by the distance between the rear property line and the ultimate centre line of the lane.
- 3.1.2.15 The Director of Planning may decrease the rear yard depth and rear setback for dwelling uses, if the Director of Planning is satisfied that residential liveability is achieved for the development site and neighbouring existing or potential dwelling uses.

4 GENERAL REGULATIONS

All uses in these districts are subject to the following regulations.

4.1 Amenity Shares

- 4.1.1 For the purposes of this schedule, amenity means conservation of protected heritage property.
- 4.1.2 For the purposes of this schedule, the cost of an amenity share is the amount specified per m² in **Schedule G: Heritage Amenity Share Cost Schedule** of this by-law for the C-5, C-5A and C-6 zoning districts.

4.2 Computation of Floor Area

- 4.2.1 Computation of floor area must include all floors of all buildings including accessory buildings, both above and below ground level, measured to the extreme outer limits of the building.
- 4.2.2 Computation of floor area must exclude:
 - (a) balconies and decks, and any other appurtenances that the Director of Planning considers similar to the foregoing, provided that the total area of these exclusions does not exceed 12% of the permitted floor area;
 - (b) patios and roof decks, if the Director of Planning considers the impact on privacy and overlook;
 - (c) where floors are used for off-street parking and loading, the taking on or discharging of passengers, bicycle storage, heating and mechanical equipment, or uses that the Director of Planning considers similar to the foregoing, those floors or portions thereof, which are located at or below the base surface, provided that the maximum exclusion for a parking space does not exceed 7.3 m in length; and
 - (d) all residential storage area above or below base surface, except that if the residential storage area above base surface exceeds 3.7 m² per dwelling unit, there will be no exclusion for any of the residential storage area above base surface for that unit.
- 4.2.3 The Director of Planning may exclude:
 - (a) interior public space, including atria and other similar spaces, if:
 - (i) the excluded area does not exceed the lesser of 10% of the permitted floor area or 600 m²,
 - (ii) the excluded area is secured by covenant and right-of-way in favour of the City that sets out public access and use, and
 - (iii) the Director of Planning considers the intent of this schedule and all applicable Council policies and guidelines; and
 - (b) amenity areas, including child day care facilities and non-profit recreation facilities, to a maximum area not exceeding the lesser of 10% of the total permitted floor area or 1,000 m² if, in the case of

child day care facilities, the Director of Planning is satisfied that there is a need for a child day care facility in the immediate neighbourhood.

4.3 Horizontal Angle of Daylight

- 4.3.1 Each habitable room must have at least 1 window on an exterior wall of a building.
- 4.3.2 For the purposes of section **4.3.1** above, habitable room means any room except a bathroom or kitchen.
- 4.3.3 Each exterior window must be located so that a plane or planes extending from the window and formed by an angle of 50 degrees, or 2 angles with a sum of 70 degrees, will encounter no obstruction over a distance of 24.0 m.
- 4.3.4 The plane or planes referred to in section **4.3.3** above must be measured horizontally from the centre of the bottom of each window.
- 4.3.5 An obstruction referred to in section **4.3.3** above means:
 - (a) any part of the same building excluding permitted projections; or
 - (b) the largest building permitted on any adjoining site.
- 4.3.6 The Director of Planning may vary the horizontal angle of daylight requirement if:
 - (a) the Director of Planning considers all applicable Council policies and guidelines; and
 - (b) the minimum distance of unobstructed view is at least 3.7 m.

4.4 External Design

- 4.4.1 All developments must provide along all abutting streets any 1 or a combination of:
 - (a) display windows;
 - (b) individualized tenancy unit design;
 - (c) building articulation;
 - (d) pedestrian entrance definition via a recess or projecting canopy; or
 - (e) any other architectural features that facilitate pedestrian interest to the satisfaction of the Director of Planning.
- The first storey must be built to the front and side property lines except as otherwise permitted in section 3.1.2 of this schedule, while the remaining storeys may terrace back from the property lines.
- 4.4.3 Direct pedestrian access to each individual commercial occupancy which abuts the fronting street of the site must be provided at the fronting street at or near grade level.

- 4.4.4 Continuous weather protection must be provided along the fronting street and flanking street where the adjoining site on the flanking street is in a C district and must:
 - (a) have a minimum depth of 1.5 m; and
 - (b) be in the form of:
 - (i) a retractable fabric awning,
 - (ii) a canopy attached to the building face by bolts to facilitate easy removal, or
 - (iii) such other form as may be satisfactory to the Director of Planning and City Engineer.
- 4.4.5 That portion of a building located at the intersection of a fronting and flanking street where the adjoining site on the flanking street is in a C district must be:
 - (a) rounded with a minimum radius of 1.8 m;
 - (b) indented or truncated with minimum dimensions of 1.8 m by 1.8 m; or
 - (c) architecturally treated by other means to facilitate pedestrian amenity to the satisfaction of the Director of Planning.
- 4.4.6 Building corners at the intersection of a fronting and flanking street where the adjoining site on the flanking street is in a C district must be accentuated by:
 - (a) variances of height;
 - (b) cupolas;
 - (c) domes;
 - (d) other architectural appurtenances; or
 - (e) any proposals varying from the above, to the satisfaction of the Director of Planning.
- 4.4.7 A minimum of 1 pedestrian entrance to commercial uses must be provided from the flanking street where the adjoining site on the flanking street is in a C district.
- 4.4.8 All garbage and recycling container storage areas must be screened from view from nearby sidewalks and dwelling units.
- 4.4.9 Mechanical equipment must be enclosed and set back so as not to be visible from street level or architecturally treated by other means satisfactory to the Director of Planning, and exposed duct work is not permitted.
- 4.4.10 Dwelling uses must provide:
 - (a) pedestrian access separate from access to other uses; and
 - (b) a minimum of 1 bicycle rack per 4 dwelling units in an enclosed storage room.

5 RELAXATIONS

- Where a need for any public, social, cultural or recreational facility has been demonstrated to the satisfaction of the Development Permit Board, the Board may relax the maximum floor space ratio for any 1 building that includes 1 or more of such facilities, and may require that any such facility be preserved in the public domain by way of a registered agreement and operated by the City or its delegates.
- In determining the increase in floor area that may be permitted under section **5.1** above, the Development Permit Board must consider:
 - (a) the construction cost of the facility;
 - (b) any costs to the developer of continuing maintenance required for the facility;
 - (c) the rental value of the increased floor area;
 - (d) the value of any authorized relaxation of other restrictions; and
 - (e) the opinion of City Council.

C-7 and C-8

Districts Schedule

1 INTENT AND OVERVIEW

1.1 Intent

The intent of this schedule is to encourage the transition of a predominantly industrial and commercial area into a mixed-use community with a strong residential component, primarily in the form of multiple dwelling and mixed-use residential building, while respecting the needs of existing development. The C-8 district differs from the C-7 district in that it encourages pedestrian-oriented retail uses at grade. Acoustic regulations in Section 10 of this by-law apply to dwelling units.

Without limitation, applicable Council policies and guidelines for consideration include the **Arbutus C-7** and **C-8 Guidelines**.

1.2 Overview

The table below provides an overview of outright and conditional approval uses in the C-7 and C-8 districts, categorized by the minimum site area required, where applicable. Applicable density, form and placement regulations in section 3 of this schedule are cross-referenced in the third column.

| Minimum Site Area | Use | Density, Form and Placement Regulations |
|----------------------|--|---|
| | All uses in section 2.1 of this schedule | 3.1 |

2 USE REGULATIONS

2.1 Outright and Conditional Approval Uses

All outright and conditional approval uses are subject to all other provisions of this by-law, including **Section 2**, **Section 10** and **Section 11**, and compliance with the regulations of this schedule including section **2.2**.

The uses identified in the table below as outright approval uses are permitted in this these districts and will be issued a permit.

The uses identified in the table below as conditional approval uses may be approved in these districts by the Director of Planning or Development Permit Board, with or without conditions, if the Director of Planning or Development Permit Board considers:

- (a) the intent of this schedule and all applicable Council policies and guidelines; and
- (b) the submission of any advisory group, property owner or tenant.

Uses are listed under their general land use category. Applicable use-specific regulations in section 2.2 of this schedule are cross-referenced in the third column. Cross-references to applicable use-specific regulations are provided for information purposes only and do not form part of this by-law.

| Use | Approval | Use-Specific Regulations |
|---|-------------|--------------------------|
| Agricultural Uses | | |
| Urban Farm - Class B | Conditional | |
| Cultural and Recreational Uses | | |
| Artist Studio | Conditional | 2.2.1 |
| Arts and Culture Event | Outright | 2.2.1 |
| Billiard Hall | Conditional | 2.2.1 |
| Bowling Alley | Conditional | 2.2.1 |
| Club | Conditional | 2.2.1 |
| Community Centre or Neighbourhood House | Conditional | 2.2.1 |
| Fitness Centre | Conditional | 2.2.1 |
| Hall | Conditional | 2.2.1 |
| Library | Outright | 2.2.1 |
| Museum or Archives | Outright | 2.2.1 |
| Park or Playground | Conditional | |
| Rink | Conditional | 2.2.1 |
| Swimming Pool | Conditional | 2.2.1 |
| Theatre | Conditional | 2.2.1 |
| Zoo or Botanical Garden | Conditional | 2.2.1 |
| Dwelling Uses | | |
| Infill | Conditional | |
| Mixed-Use Residential Building | Conditional | 2.2.2 |
| Multiple Conversion Dwelling, resulting from the conversion of a building existing prior to June 18, 1956 | Conditional | 2.2.3 |
| Multiple Dwelling, only in the C-7 District | Conditional | |
| Residential Unit associated with and forming an integral part of an Artist Studio | Conditional | |

| | | Use-Specific |
|--|-------------|--------------|
| Use | Approval | Regulations |
| Seniors Supportive or Assisted Housing | Conditional | |
| Institutional Uses | | |
| Ambulance Station | Conditional | 2.2.1 |
| Child Day Care Facility | Conditional | 2.2.1 |
| Church | Conditional | 2.2.1 |
| Community Care Facility - Class A | Conditional | 2.2.1 |
| Community Care Facility - Class B | Conditional | 2.2.1 |
| Group Residence | Conditional | 2.2.1 |
| Public Authority Use | Conditional | 2.2.1 |
| School - Elementary or Secondary | Outright | 2.2.1 |
| School - University or College | Outright | 2.2.1 |
| Social Service Centre | Conditional | 2.2.1 |
| Manufacturing Uses | | |
| Bakery Products Manufacturing | Conditional | 2.2.1 |
| Clothing Manufacturing | Conditional | 2.2.1 |
| Dairy Products Manufacturing | Conditional | 2.2.1 |
| Electrical Products or Appliances Manufacturing | Conditional | 2.2.1 |
| Food or Beverages Products Manufacturing - Class B | Conditional | 2.2.1 |
| Furniture and Fixtures Manufacturing | Conditional | 2.2.1 |
| Ice Manufacturing | Conditional | 2.2.1 |
| Jewellery Manufacturing | Conditional | 2.2.1 |
| Miscellaneous Products Manufacturing - Class B | Conditional | 2.2.1 |
| Printing or Publishing | Conditional | 2.2.1 |
| Textiles or Knit Goods Manufacturing | Conditional | 2.2.1 |
| Office Uses | | |
| Financial Institution | Outright | 2.2.1 |
| General Office | Outright | 2.2.1 |
| Health Care Office | Outright | 2.2.1 |
| Health Enhancement Centre | Conditional | 2.2.1 |
| Parking Uses | | |
| Parking Area | Conditional | |
| Retail Uses | | |
| Cannabis Store | Conditional | 2.2.1 |
| Farmers' Market | Conditional | 2.2.4 |

| Use | Approval | Use-Specific |
|---|-------------|--------------|
| V36 | Approvai | Regulations |
| Gasoline Station - Full Serve, only in the C-8 district | Conditional | |
| Gasoline Station - Split Island, only in the C-8 district | Conditional | |
| Grocery or Drug Store, only in the C-8 district | Outright | 2.2.1 |
| Grocery Store with Liquor Store, only in the C-8 district | Conditional | 2.2.1 |
| Liquor Store, only in the C-8 district | Conditional | 2.2.1 |
| Pawnshop, only in the C-8 district | Conditional | 2.2.1 |
| Public Bike Share | Conditional | |
| Retail Store, only in the C-8 district | Outright | 2.2.1 |
| Secondhand Store, only in the C-8 district | Conditional | 2.2.1 |
| Small-Scale Pharmacy, only in the C-8 district | Conditional | 2.2.1 |
| Vehicle Dealer, only in the C-8 district | Conditional | |
| Service Uses | | |
| Animal Clinic | Conditional | 2.2.1 |
| Auction Hall | Conditional | 2.2.1 |
| Barber Shop or Beauty Salon | Outright | 2.2.1 |
| Beauty and Wellness Centre | Outright | 2.2.1 |
| Bed and Breakfast Accommodation | Conditional | 2.2.1 |
| Catering Establishment | Conditional | 2.2.1 |
| Laboratory | Conditional | 2.2.1 |
| Laundromat or Dry Cleaning Establishment | Conditional | 2.2.1 |
| Motor Vehicle Repair Shop, only in the C-8 district | Conditional | 2.2.1 |
| Motor Vehicle Wash, only in the C-8 district | Conditional | 2.2.1 |
| Neighbourhood Public House | Conditional | |
| Photofinishing or Photography Laboratory | Outright | 2.2.1 |
| Photofinishing or Photography Studio | Outright | 2.2.1 |
| Print Shop | Outright | 2.2.1 |
| Production or Rehearsal Studio | Conditional | 2.2.1 |
| Repair Shop - Class B | Conditional | 2.2.1 |
| Restaurant - Class 1 | Conditional | |
| School - Arts or Self-Improvement | Conditional | 2.2.1 |
| School - Business | Outright | 2.2.1 |
| School - Vocational or Trade | Conditional | 2.2.1 |
| Short Term Rental Accommodation | Conditional | 2.2.1 |
| Wedding Chapel, only in the C-8 district | Conditional | 2.2.1 |

| Use | Approval | Use-Specific Regulations |
|---|-------------|-----------------------------|
| Work Shop | Conditional | 2.2.1 |
| Transportation and Storage Uses | | |
| Mini-Storage Warehouse | Conditional | 2.2.1 |
| Storage Warehouse | Conditional | 2.2.1 |
| Taxicab or Limousine Station | Conditional | |
| Works Yard | Conditional | 2.2.1 |
| Utility and Communication Uses | | |
| Public Utility | Conditional | 2.2.1 |
| Radiocommunication Station | Conditional | 2.2.1 |
| Recycling Depot | Conditional | 2.2.1 |
| Wholesale Uses | | |
| Lumber and Building Materials Establishment | Conditional | 2.2.1 |
| Wholesaling - Class A | Conditional | 2.2.1 |
| Wholesaling - Class B | Conditional | 2.2.1 |
| uncategorized | | |
| Accessory Buildings, customarily ancillary to any use listed in this section 2.1 | Outright | 2.2.1, 2.2.5 |
| Accessory Uses, customarily ancillary to any outright approval use listed in this section 2.1 | Outright | 2.2.1, 2.2.6 |
| Accessory Uses, customarily ancillary to any conditional approval use listed in this section 2.1 | Conditional | 2.2.1, 2.2.7 |
| Any other use that is not specifically listed as an outright approval use in this section 2.1 but that was existing as of December 12, 1995 | Outright | 2.2.1 |
| Any other use that is not specifically listed and defined as a use in Section 2 of this by-law | Conditional | 2.2.1, 2.2.8 |
| Deposition or extraction of material, which alters the configuration of the land | Conditional | |

2.2 Use-Specific Regulations

- 2.2.1 All outright approval uses listed in section 2.1 of this schedule, and all conditional approval uses listed in section 2.1 of this schedule that are commercial uses, must be carried on wholly within a completely enclosed building, other than the following:
 - (a) arts and culture event;
 - (b) display of flowers, plants, fruits and vegetables;

- (c) farmers' market;
- (d) gasoline station full serve;
- (e) gasoline station split island;
- (f) neighbourhood public house;
- (g) outdoor eating area in combination with a club, grocery or drug store, or retail store, subject to any conditions that the Director of Planning considers necessary, having regard to the area and location of the eating area with respect to adjoining sites, the hours of operation and the intent of this schedule;
- (h) outside storage for any outright approval use that is not specifically listed as an outright approval use in section 2.1 of this schedule but that was existing as of December 12, 1995;
- (i) parking and loading facilities;
- (j) public bike share;
- (k) restaurant;
- (I) taxicab or limousine station;
- (m) urban farm class B; and
- (n) vehicle dealer,

except that the Director of Planning may vary this regulation to permit the outdoor display of retail goods, and the Director of Planning may impose any conditions that the Director of Planning considers necessary, having regard to the types of merchandise, the area and location of the display with respect to adjoining sites, the hours of operation and the intent of this schedule.

- 2.2.2 Any of the non-dwelling uses listed in section **2.1** of this schedule are permitted in a mixed-use residential building.
- 2.2.3 Multiple conversion dwelling, resulting from the conversion of a building existing prior to June 18, 1956, may be permitted if:
 - (a) the Director of Planning considers:
 - (i) the quality and liveability of the resulting units,
 - (ii) the suitability of the building for conversion in terms of age and size, and
 - (iii) the impact of the conversion on adjacent properties and the character of the area; and
 - (b) no housekeeping or sleeping units are created.
- 2.2.4 Farmers' market may be permitted if the Director of Planning considers the appropriateness of the use with respect to compatibility with nearby sites, parking, traffic, noise, hours of operation, size of facility and pedestrian amenity.

- 2.2.5 Accessory buildings customarily ancillary to any use listed in section **2.1** of this schedule are permitted as an outright approval use if:
 - (a) no accessory building exceeds 3.7 m in height measured to:
 - (i) the highest point of a flat roof,
 - (ii) the deck line of a mansard roof, or
 - (iii) the mean height between the eaves and the ridge of a gable, hip or gambrel roof,

provided that no portion of an accessory building exceeds 4.6 m in building height;

- (b) all accessory buildings are located:
 - (i) in the rear yard, and
 - (ii) at least 3.1 m from the ultimate centre line of any rear or flanking lane; and
- (c) the total floor area of all accessory buildings, measured to the extreme outer limits of the building, does not exceed 15% of the total site area,

except that the Director of Planning may vary the maximum height, the location regulations, and the floor area regulations to a maximum total floor area not exceeding 33.3% of the gross floor area of the principal use.

- 2.2.6 Accessory uses customarily ancillary to any outright approval use in section 2.1 of this schedule are permitted provided that the total floor area of all accessory uses does not exceed 25% of the gross floor area of the principal use, unless permitted as an outright approval use pursuant to section 2.1 of this schedule, except that the Director of Planning may vary the floor area regulations to a total floor area not exceeding 33.3% of the gross floor area of the principal use.
- 2.2.7 Accessory uses customarily ancillary to any conditional approval use listed in section **2.1** of this schedule must comply with the provisions in section **2.2.6** above.
- 2.2.8 Any other use that is not specifically listed and defined as a use in **Section 2** of this by-law may be permitted if the Director of Planning considers the use to be comparable in nature to the uses listed in this schedule, having regard to the intent of this schedule.

3 DENSITY, FORM AND PLACEMENT REGULATIONS

This section contains density, form and placement regulations organized by use.

3.1 All Uses

All uses in these districts are subject to the following regulations.

3.1.1 Density and Floor Area

3.1.1.1 The maximum floor space ratio:

- (a) for uses not specifically listed as outright approval uses in section 2.1 of this schedule and that were existing as of December 12, 1995, must not exceed the floor space ratio of the building on site as of December 12, 1995, except that the Director of Planning may increase the permitted floor space ratio to a maximum of 2.25, if the Director of Planning considers the intent of this schedule, all applicable Council policies and guidelines, and the submission of any advisory group, property owner or tenant; and
- (b) is 0.75 for all other uses, except that the Director of Planning may increase the permitted floor space ratio to a maximum of 2.25, if the Director of Planning considers the intent of this schedule, all applicable Council policies and guidelines, and the submission of any advisory group, property owner or tenant.

3.1.2 Building Form and Placement

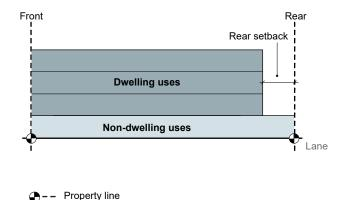
| | Regulations | C-7 | C-8 |
|---------|---|--------------|---------------|
| 3.1.2.1 | Maximum building height | 12.2 m | |
| 3.1.2.2 | Minimum average front yard depth | 3.1 m | not permitted |
| 3.1.2.3 | Side yard width | not required | |
| 3.1.2.4 | Minimum rear yard depth | 3.1 m | |
| 3.1.2.5 | Minimum rear setback for any portion of a building: | | |
| | (a) containing dwelling uses | 7.6 m | |
| | (b) not containing dwelling uses but located above the first storey, except roof decks at the second storey level | 7.6 | 5 m |

Building Height

- 3.1.2.6 Despite the maximum building height in section 3.1.2.1 above, on sites with front yards or exterior side yards adjacent to an R district, with or without the intervention of a street, the maximum building height is 9.5 m for a distance of 4.6 m from the front or side property line adjacent to the R district.
- 3.1.2.7 The Director of Planning or Development Permit Board may increase the maximum building height to a height not exceeding:
 - (a) 13.8 m with respect to any development;
 - (b) 18.3 m to improve residential liveability; and
 - (c) 24.4 m to facilitate the retention of heritage structures,

if the Director of Planning or Development Permit Board considers the intent of this schedule, all applicable Council policies and guidelines, and the submission of any advisory group, property owner or tenant.

Diagram: Mixed-use residential building with non-dwelling uses on the first storey



Front Yard and Front Setback

- 3.1.2.8 For any parking area, a setback of 1.2 m from the front property line is required.
- 3.1.2.9 The Director of Planning may decrease the minimum average front yard depth in the C-7 district where the development does not contain dwelling uses, community care facilities or group residences within 2.0 m of street grade, if the Director of Planning considers the intent of this schedule, all applicable Council policies and guidelines, and the submission of any advisory group, property owner or tenant.
- 3.1.2.10 In the C-8 district, the Director of Planning may permit:
 - (a) a front yard or front setback where a pedestrian or shopping courtyard or other features benefitting pedestrian character are provided; or
 - (b) a front setback to improve the liveability of dwelling uses, community care facilities or group residences above grade,

if the Director of Planning considers the intent of this schedule, all applicable Council policies and guidelines, and the submission of any advisory group, property owner or tenant.

Side Yard and Side Setback

3.1.2.11 Despite the side yard requirement in section **3.1.2.3** above, where a side yard is provided, although not required, the minimum side yard width is 0.9 m.

- 3.1.2.12 Despite the minimum side yard width in section **3.1.2.3**, in the case of a corner site, the exterior side yard requirements are the same as the front yard requirements in section **3.1.2.2** above.
- 3.1.2.13 For any parking area on a corner site, a setback of 1.2 m from the side property line abutting the flanking street is required.

Rear Yard and Rear Setback

- 3.1.2.14 Despite the minimum rear yard depth or rear setback in sections **3.1.2.4** and **3.1.2.5** above, where the rear of a site abuts a lane, the required minimum rear yard depth or rear setback will be decreased by the distance between the rear property line and the ultimate centre line of the lane.
- 3.1.2.15 The Director of Planning may decrease the minimum rear yard depth or rear setback to improve the liveability of dwelling uses, community care facilities or group residences, if the Director of Planning considers the intent of this schedule and all applicable Council policies and guidelines and the submission of any advisory group, property owner or tenant.

4 GENERAL REGULATIONS

All uses in this district are subject to the following regulations.

4.1 Computation of Floor Area

- 4.1.1 Computation of floor area must include all floors of all buildings, including accessory buildings, both above and below ground level, measured to the extreme outer limits of the building.
- 4.1.2 Computation of floor area must exclude:
 - (a) balconies and decks, and any other appurtenances that the Director of Planning considers similar to the foregoing, provided that the total area of these exclusions does not exceed 8% of the permitted floor area:
 - (b) patios and roof decks, if the Director of Planning considers the impact on privacy and overlook;
 - (c) where floors are used for off-street parking and loading, the taking on or discharging of passengers, bicycle storage, heating and mechanical equipment, or uses that the Director of Planning considers similar to the foregoing, those floors or portions thereof, which are located:
 - (i) at or below the base surface, provided that the maximum exclusion for a parking space does not exceed 7.3 m in length, or
 - (ii) above the base surface and where developed as off-street parking are located in an accessory building situated in the rear yard, provided that the maximum exclusion for parking space does not exceed 7.3 m in length;
 - (d) amenity areas, including child day care facilities, recreational facilities and meeting rooms accessory to a dwelling use, to a maximum floor area of 10% of the total permitted floor area if, in the case of child day care facilities, the Director of Planning is satisfied that there is a need for a child day care facility in the immediate neighbourhood; and
 - (e) all residential storage area above or below base surface, except that if the residential storage area above base surface exceeds 3.7 m² per dwelling unit, there will be no exclusion for any of the residential storage area above base surface for that unit.
- 4.1.3 The Director of Planning may permit enclosed residential balconies to be excluded in the computation of floor area, if the Director of Planning considers the intent of this schedule and all applicable Council policies and guidelines, and approves the design of any balcony enclosure, except that:
 - (a) the total area of all open and enclosed balcony or deck exclusions may not exceed 8% of the permitted residential floor area; and
 - (b) no more than 50% of the excluded balcony floor area may be enclosed.

4.2 Horizontal Angle of Daylight

- 4.2.1 Each habitable room must have at least 1 window on an exterior wall of a building.
- 4.2.2 For the purposes of section 4.2.1 above, habitable room means any room except a bathroom or kitchen.
- 4.2.3 Each exterior window must be located so that a plane or planes extending from the window and formed by an angle of 50 degrees, or 2 angles with a sum of 70 degrees, will encounter no obstruction over a distance of 24.0 m.
- 4.2.4 The plane or planes referred to in section **4.2.3** above must be measured horizontally from the centre of the bottom of each window.
- 4.2.5 An obstruction referred to in section 4.2.3 above means:
 - (a) any part of the same building excluding permitted projections; or
 - (b) the largest building permitted on any adjoining site.
- 4.2.6 The Director of Planning may vary the horizontal angle of daylight requirement if:
 - (a) the Director of Planning considers all applicable Council policies and guidelines; and
 - (b) the minimum distance of unobstructed view is at least 3.7 m.

4.3 Acoustics

4.3.1 In the C-7 district, an acoustical report in accordance with **Section 10** of this by-law is not required for developments having only dwelling uses and not abutting West 12th Avenue or the CPR rail right-of-way.

FC-1

District Schedule

1 INTENT AND OVERVIEW

1.1 Intent

The intent of this schedule is to permit and encourage the development of a high-density mixed commercial use neighbourhood, including some dwelling and compatible industrial uses. For commercial development, a variety of small-scale retail and service uses are encouraged. Larger, more regional-oriented office and retail commercial uses are limited in size for individual sites.

The retention and upgrading of existing multi-unit residential buildings and the development of new residential units on upper floors of commercial buildings are encouraged. Similarly, the development of new hotels is encouraged, provided that these do not result in the conversion of existing residential units. New residential and hotel development will occur mostly to the west of Main Street, oriented to False Creek and the waterfront park system. Special design measures, however, will be necessary to mitigate the air and noise pollution problems, particularly adjacent to some existing industries and major traffic streets.

Higher building forms will be concentrated adjacent to the Main Street and Terminal Avenue area, with a transition to medium-scaled buildings around Thornton Park and adjacent to existing development on the northerly part of Main Street.

Without limitation, applicable Council policies and guidelines for consideration include the **East False Creek FC-1 Guidelines**.

1.2 Overview

The table below provides an overview of outright and conditional approval uses in the FC-1 district, categorized by the minimum site area required, where applicable. Applicable density, form and placement regulations in section 3 of this schedule are cross-referenced in the third column.

| Minimum Site Area | Use | Density, Form and Placement Regulations |
|----------------------|--|---|
| | All uses in section 2.1 of this schedule | 3.1 |

2 USE REGULATIONS

2.1 Outright and Conditional Approval Uses

All outright and conditional approval uses are subject to all other provisions of this by-law, including **Section 2**, **Section 10** and **Section 11**, and compliance with the regulations of this schedule including section **2.2**.

The uses identified in the table below as outright approval uses are permitted in this district and will be issued a permit.

The uses identified in the table below as conditional approval uses may be approved in this district by the Director of Planning or Development Permit Board, with or without conditions, if the Director of Planning or Development Permit Board considers:

- (a) the intent of this schedule and all applicable Council policies and guidelines; and
- (b) the submission of any advisory group, property owner or tenant.

Uses are listed under their general land use category. Applicable use-specific regulations in section 2.2 of this schedule are cross-referenced in the third column. Cross-references to applicable use-specific regulations are provided for information purposes only and do not form part of this by-law.

| Use | Approval | Use-Specific Regulations |
|---|-------------|-----------------------------|
| Cultural and Recreational Uses | | |
| Arcade | Conditional | 2.2.1 |
| Artist Studio | Conditional | 2.2.1 |
| Arts and Culture Event | Outright | 2.2.1 |
| Billiard Hall | Conditional | 2.2.1 |
| Bingo Hall | Conditional | 2.2.1 |
| Bowling Alley | Outright | 2.2.1 |
| Casino - Class 1 | Conditional | 2.2.1 |
| Club | Conditional | 2.2.1 |
| Community Centre or Neighbourhood House | Outright | 2.2.1 |
| Fitness Centre | Outright | 2.2.1 |
| Hall | Outright | 2.2.1 |
| Library | Outright | 2.2.1 |
| Museum or Archives | Conditional | 2.2.1 |
| Park or Playground | Conditional | |
| Rink | Outright | 2.2.1 |
| Swimming Pool | Outright | 2.2.1 |

| Use | Approval | Use-Specific Regulations |
|---|-------------|-----------------------------|
| Theatre | Outright | 2.2.1 |
| Zoo or Botanical Garden | Conditional | 2.2.1 |
| Dwelling Uses | | |
| Mixed-Use Residential Building | Conditional | 2.2.2, 2.2.3, 2.2.4 |
| Micro Dwelling | Conditional | 2.2.2 |
| Multiple Dwelling | Conditional | 2.2.2, 2.2.5 |
| Residential Unit associated with and forming an integral part of an Artist Studio | Conditional | 2.2.2 |
| Rooming House | Conditional | 2.2.2, 2.2.5 |
| Seniors Supportive or Assisted Housing | Conditional | 2.2.2 |
| Institutional Uses | | |
| Ambulance Station | Conditional | 2.2.1 |
| Child Day Care Facility | Conditional | 2.2.1 |
| Church | Conditional | 2.2.1 |
| Community Care Facility - Class B | Conditional | 2.2.1 |
| Detoxification Centre | Conditional | 2.2.1 |
| Group Residence | Conditional | 2.2.1 |
| Public Authority Use | Conditional | 2.2.1 |
| School - Elementary or Secondary | Conditional | 2.2.1 |
| School - University or College | Outright | 2.2.1 |
| Manufacturing Uses | | |
| Clothing Manufacturing | Conditional | 2.2.1 |
| Jewellery Manufacturing | Conditional | 2.2.1 |
| Miscellaneous Products Manufacturing - Class B | Conditional | 2.2.1 |
| Printing and Publishing | Conditional | 2.2.1 |
| Office Uses | | |
| Financial Institution | Outright | 2.2.1 |
| General Office | Outright | 2.2.1 |
| Health Care Office | Conditional | 2.2.1 |
| Health Enhancement Centre | Conditional | 2.2.1 |
| Parking Uses | | |
| Parking Uses | Conditional | |

| Use | Approval | Use-Specific Regulations |
|--|-------------|-----------------------------|
| Retail Uses | | |
| Cannabis Store | Conditional | 2.2.1 |
| Farmers' Market | Conditional | 2.2.5 |
| Furniture or Appliance Store | Outright | 2.2.1 |
| Gasoline Station - Full Serve | Conditional | |
| Gasoline Station - Split Island | Conditional | |
| Grocery or Drug Store | Outright | 2.2.1 |
| Grocery Store with Liquor Store | Conditional | 2.2.1 |
| Liquor Store | Conditional | 2.2.1 |
| Pawnshop | Conditional | 2.2.1 |
| Public Bike Share | Conditional | |
| Retail Store | Outright | 2.2.1 |
| Secondhand Store | Conditional | 2.2.1 |
| Small-Scale Pharmacy | Conditional | 2.2.1 |
| Vehicle Dealer | Conditional | |
| Service Uses | | |
| Animal Clinic | Conditional | 2.2.1 |
| Auction Hall | Outright | 2.2.1 |
| Barber Shop or Beauty Salon | Outright | 2.2.1 |
| Beauty and Wellness Centre | Outright | 2.2.1 |
| Bed and Breakfast Accommodation | Conditional | 2.2.1 |
| Cabaret | Conditional | 2.2.1 |
| Catering Establishment | Outright | 2.2.1 |
| Drive-Through Service | Conditional | |
| Funeral Home | Conditional | 2.2.1 |
| Hotel | Conditional | 2.2.1, 2.2.2 |
| Laboratory | Conditional | 2.2.1 |
| Laundromat or Dry Cleaning Establishment | Outright | 2.2.1 |
| Motor Vehicle Repair Shop | Conditional | 2.2.1 |
| Motor Vehicle Wash | Conditional | 2.2.1 |
| Neighbourhood Public House | Conditional | |
| Photofinishing or Photography Laboratory | Conditional | 2.2.1 |
| Photofinishing or Photography Studio | Outright | 2.2.1 |
| Print Shop | Outright | 2.2.1 |

| Use | Approval | Use-Specific Regulations |
|--|-------------|--------------------------|
| Production or Rehearsal Studio | Conditional | 2.2.1 |
| Repair Shop - Class A | Conditional | 2.2.1 |
| Repair Shop - Class B | Outright | 2.2.1 |
| Restaurant - Class 1 | Outright | |
| Restaurant - Class 2 | Conditional | 2.2.1 |
| Restaurant - Drive-In | Conditional | |
| School - Arts or Self-Improvement | Outright | 2.2.1 |
| School - Business | Outright | 2.2.1 |
| School - Vocational or Trade | Outright | 2.2.1 |
| Short Term Rental Accommodation | Conditional | 2.2.1 |
| Sign Painting Shop | Outright | 2.2.1 |
| Wedding Chapel | Conditional | 2.2.1 |
| Transportation and Storage Uses | | |
| Mini-Storage Warehouse | Conditional | 2.2.1 |
| Railway Station or Rail Yard | Conditional | 2.2.1 |
| Storage Warehouse | Conditional | 2.2.1 |
| Taxicab or Limousine Station | Conditional | 2.2.1 |
| Utility and Communication Uses | | |
| Public Utility | Conditional | 2.2.1 |
| Radiocommunication Station | Conditional | 2.2.1 |
| Recycling Depot | Conditional | 2.2.1 |
| Wholesale Uses | | |
| Lumber and Building Materials Establishment | Conditional | |
| Wholesaling - Class A | Conditional | 2.2.1 |
| Wholesaling - Class B | Conditional | 2.2.1 |
| uncategorized | | |
| Accessory Buildings, customarily ancillary to any use listed in this section 2.1 | Outright | 2.2.1, 2.2.6 |
| Accessory Uses, customarily ancillary to any outright approval use listed in this section 2.1 | Outright | 2.2.1 |
| Accessory Uses, customarily ancillary to any use listed in this section 2.1 and not permitted as an outright use | Conditional | 2.2.1 |
| Any other use that is not specifically listed and defined as a use in Section 2 of this by-law | Conditional | 2.2.1, 2.2.7 |
| Deposition or extraction of material, which alters the configuration of the land | Conditional | |

2.2 Use-Specific Regulations

- 2.2.1 All outright approval uses listed in section 2.1 of this schedule, and all conditional approval uses listed in section 2.1 of this schedule that are commercial uses, must be carried on wholly within a completely enclosed building, other than the following:
 - (a) arts and culture event;
 - (b) display of flowers and vegetables;
 - (c) drive-through service;
 - (d) farmers' market;
 - (e) gasoline station full serve;
 - (f) gasoline station split island;
 - (g) lumber and building material establishment;
 - (h) neighbourhood public house;
 - (i) outdoor eating area in combination with a cabaret, club, grocery or drug store, restaurant class 2, or retail store, subject to any conditions that the Director of Planning considers necessary, having regard to the area and location of the eating area with respect to adjoining sites, the hours of operation and the intent of this schedule;
 - (i) parking and loading facilities;
 - (k) public bike share;
 - (I) restaurant class 1;
 - (m) restaurant drive-in;
 - (n) taxicab or limousine station; and
 - (o) vehicle dealer,

except that the Director of Planning may vary this regulation to permit the outdoor display of retail goods and the Director of Planning may impose any conditions that the Director of Planning considers necessary, having regard to the types of merchandise, the area and location of the display with respect to adjoining sites, the hours of operation and the intent of this schedule.

- 2.2.2 The conversion or upgrading of existing dwelling uses to hotels or other uses is subject to all applicable Council policies and guidelines regarding the protection of existing tenants.
- 2.2.3 Mixed-use residential building, multiple dwelling and rooming house may be permitted if the Director of Planning considers the site suitable for dwelling use.

- 2.2.4 Any of the non-dwelling uses listed in section **2.1** of this schedule are permitted in a mixed-use residential building.
- 2.2.5 Farmers' market may be permitted if the Director of Planning considers the appropriateness of the use with respect to compatibility with nearby sites, parking, traffic, noise, hours of operation, size of facility and pedestrian amenity.
- 2.2.6 Accessory buildings customarily ancillary to any use listed in section **2.1** of this schedule are permitted as an outright approval use if:
 - (a) no accessory building exceeds 3.7 m in height measured to:
 - (i) the highest point of a flat roof,
 - (ii) the deck line of a mansard roof, or
 - (iii) the mean height between the eaves and the ridge of a gable, hip or gambrel roof, provided that no portion of an accessory building exceeds 4.6 m in building height; and
 - (b) the total floor area of all accessory buildings, measured to the extreme outer limits of the building, does not exceed 10% of the total site area.
- 2.2.7 Any other use that is not specifically listed and defined as a use in **Section 2** of this by-law may be permitted if the Director of Planning considers the use to be comparable in nature to the uses listed in this schedule, having regard to the intent of this schedule.

3 DENSITY, FORM AND PLACEMENT REGULATIONS

This section contains density, form and placement regulations organized by use.

3.1 All Uses

All uses in this district are subject to the following regulations.

3.1.1 Density and Floor Area

- 3.1.1.1 The maximum floor space ratio is 5.00, except that if a development includes a dwelling use where all dwelling units are social housing, the floor space ratio is 6.00, subject to the following allocations:
 - (a) the maximum floor space ratio is 3.00 for dwelling uses, or 4.50 for dwelling uses where all dwelling units are social housing;
 - (b) the maximum floor space ratio is 4.00 for hotel;
 - (c) the maximum floor space ratio is 1.50 for office uses or detoxification centre;
 - (d) the maximum floor space ratio is 1.00 for retail or service uses, other than hotel; and
 - (e) the maximum floor space ratio is 3.00 for all other non-dwelling uses combined, or 4.00 where a development includes hotel with a floor space ratio of at least 1.00.
- 3.1.1.2 Despite the provisions of section **3.1.1.1** above, the Director of Planning or Development Permit Board may increase the permitted floor space ratio by a maximum of 10% for the conservation of heritage property if:
 - (a) Council first approves a heritage designation by-law;
 - (b) the development includes substantial retention of the existing structure and historically appropriate conservation treatments; and
 - (c) the Director of Planning or Development Permit Board considers the intent of this schedule and all applicable Council policies and guidelines.

3.1.2 Building Form and Placement

| | Regulations | FC-1 |
|---------|--|--------|
| 3.1.2.1 | Maximum unit frontage for uses on the ground level | 15.3 m |
| 3.1.2.2 | Maximum building height | 22.9 m |

| | Regulations | FC-1 |
|---------|---|-------|
| 3.1.2.3 | Minimum front setback for sites: | |
| | (a) on the west side of Main Street, south of Terminal Avenue | 3.0 m |
| | (b) on the south side of Terminal Avenue, from Main Street to Quebec Street | 6.0 m |

Building Height

- 3.1.2.4 The Director of Planning or Development Permit Board may increase in the maximum building height to a height not exceeding 83.9 m if the Director of Planning or Development Permit Board considers:
 - (a) overshadowing;
 - (b) view obstruction; and
 - (c) other environmental criteria set out in all applicable Council policies and guidelines.

4 GENERAL REGULATIONS

All uses in this district are subject to the following regulations.

4.1 Computation of Floor Area

- 4.1.1 Computation of floor area must include all floors of all buildings, both above and below ground level, measured to the extreme outer limits of the building, including accessory buildings.
- 4.1.2 Computation of floor area must exclude:
 - (a) balconies and decks, and any other appurtenances that the Director of Planning considers similar to the foregoing, provided that the total area of these exclusions does not exceed 8% of the permitted floor area:
 - (b) patios and roof decks, if the Director of Planning considers the impact on privacy and overlook;
 - (c) where floors are used for off-street parking and loading, the taking on or discharging of passengers, bicycle storage, heating and mechanical equipment, or uses that the Director of Planning considers similar to the foregoing, those floors or portions thereof, which are located:
 - (i) at or below the base surface, provided that the maximum exclusion for a parking space does not exceed 7.3 m in length, or
 - (ii) above the base surface and where developed as off-street parking are located in an accessory building in the rear yard, provided that the maximum exclusion for a parking space does not exceed 7.3 m in length;
 - (d) elevator shafts, laundry rooms and entrance lobbies provided that the areas are ancillary to dwelling use:
 - (e) social and recreational amenities and facilities as listed below, provided that the total area of such excluded facilities does not exceed the lesser of 20% of the permitted floor area or 1,000 m², and that such facilities are open to and primarily for the use of residents, tenants and employees:
 - (i) saunas,
 - (ii) tennis courts,
 - (iii) swimming pools,
 - (iv) squash courts,
 - (v) gymnasiums and work out rooms,
 - (vi) games room and hobby rooms, and
 - (vii) other similar related indoor uses of a recreational nature which in the opinion of the Director of Planning contribute to social amenity; and

- (f) all residential storage area above or below base surface, except that if the residential storage area above base surface exceeds 3.7 m² per dwelling unit, there will be no exclusion for any of the residential storage area above base surface for that unit.
- 4.1.3 The Director of Planning may permit the following to be excluded from the computation of floor area:
 - (a) enclosed residential balconies, if the Director of Planning considers the intent of this schedule and all applicable Council policies and guidelines and approves the design of any balcony enclosure, except that:
 - (i) the total area of all open and enclosed balcony or deck exclusions does not exceed 8% of the permitted residential floor area, and
 - (ii) no more than 50% of the excluded balcony floor area may be enclosed; and
 - (b) interior public space, including atria and other similar spaces, if:
 - the total excluded area does not exceed the lesser of 10% of the permitted floor area or 600 m²,
 - (ii) the excluded area is secured by covenant and right of way in favour of the City that set out public access and use, and
 - (iii) the Director of Planning considers the intent of this schedule all applicable Council policies and guidelines.

5 RELAXATIONS

- 5.1 The Director of Planning may relax the maximum unit frontage regulation in section **3.1.2.1** of this schedule if:
 - (a) a pedestrian amenity area such as a courtyard or resting area is provided, or where pedestrian interest is otherwise maintained; and
 - (b) the Director of Planning considers the intent of this schedule and all applicable Council policies and guidelines.
- Where a need for any public, social, cultural or recreational facility has been demonstrated to the satisfaction of the Development Permit Board, the Board may relax the maximum floor space ratio or density for any 1 building that includes 1 or more of such facilities, and may require that any such facility be preserved in the public domain by way of a registered agreement and operated by the City or its delegates and in determining the amount of the increase in floor area or density that may be permitted, the Development Permit Board must consider:
 - (a) the construction cost of the facility;
 - (b) any costs to the developer of continuing maintenance required for the facility;
 - (c) the rental value of the increased floor area;

- (d) the value of any authorized relaxation of other restrictions; and
- (e) the opinion of City Council.

FC-2

District Schedule

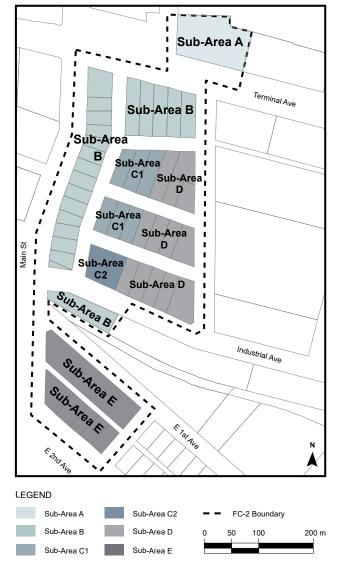
1 INTENT AND OVERVIEW

1.1 Intent

The intent of this schedule is to permit and encourage the development of a high-density mixed-use neighbourhood, including some dwelling and compatible industrial uses, and job space to support a wide spectrum of economic uses representing the broader False Creek Flats economy. This includes the creative, cultural and food economy, industrial production, research and development, and employment intensification. Acoustic regulations in **Section 10** of this by-law apply to dwelling units close to arterial streets.

The FC-2 district consists of 6 sub-areas identified as "sub-area A", "sub-area B", "sub-area C1", sub-area C2", "sub-area D" and "sub-area E" in **Map 1: Sub-Areas A, B, C1, C2, D and E in the FC-2 District** for the purpose of establishing permitted uses, floor area and building height.

Without limitation, applicable Council policies and guidelines for consideration include the False Creek Flats Urban Design and Development Policies and Guidelines for FC-2 – The Innovation Hub.



Map 1: Sub-Areas A, B, C1, C2, D and E in the FC-2 District

1.2 Overview

The table below provides an overview of outright and conditional approval uses in the FC-2 district, categorized by the minimum site area required, where applicable. Applicable density, form and placement regulations in section 3 of this schedule are cross-referenced in the third column.

| Minimum Site Area | Use | Density, Form and Placement Regulations |
|----------------------|--------------------------------|---|
| | All uses in sub-areas A and B | 3.1 |
| | All uses in sub-area C1 | 3.2 |
| | All uses in sub-areas C2 and D | 3.3 |
| | All uses in sub-area E | 3.4 |

2 USE REGULATIONS

2.1 Outright and Conditional Approval Uses

All outright and conditional approval uses are subject to all other provisions of this by-law, including **Section 2**, **Section 10** and **Section 11**, and compliance with the regulations of this schedule including section **2.2**.

The uses identified in the table below as outright approval uses are permitted in this district and will be issued a permit.

The uses identified in the table below as conditional approval uses may be approved in this district by the Director of Planning or Development Permit Board, with or without conditions, if the Director of Planning or Development Permit Board considers:

- (a) the intent of this schedule and all applicable Council policies and guidelines; and
- (b) the submission of any advisory group, property owner or tenant.

Uses are listed under their general land use category. Applicable use-specific regulations in section 2.2 of this schedule are cross-referenced in the third column. Cross-references to applicable use-specific regulations are provided for information purposes only and do not form part of this by-law.

| Use | Approval | Use-Specific Regulations |
|--|-------------|-----------------------------|
| Agricultural Uses | | |
| Urban Farm - Class B | Conditional | 2.2.1 |
| Cultural and Recreational Uses | | |
| Artist Studio | Outright | 2.2.2 |
| Arts and Culture Event | Outright | 2.2.2 |
| Club | Conditional | 2.2.1 |
| Community Centre or Neighbourhood House | Conditional | 2.2.1 |
| Fitness Centre | Conditional | 2.2.1 |
| Hall | Conditional | 2.2.1 |
| Park or Playground | Conditional | 2.2.1 |
| Theatre | Outright | 2.2.2 |
| Dwelling Uses | | |
| Micro Dwelling, only in sub-areas B, C1, C2 and E | Conditional | 2.2.1, 2.2.4 |
| Mixed-Use Residential Building, only in sub-areas B, C1, C2 and E | Conditional | 2.2.1, 2.2.3, 2.2.4 |
| Residential Unit associated with and forming an integral part of an Artist Studio, only in sub-areas B, C1, C2 and E | Conditional | 2.2.1, 2.2.4 |
| Temporary Modular Housing, only in sub-areas B, C1, C2 and E | Conditional | 2.2.1, 2.2.4 |

| Use | Approval | Use-Specific Regulations |
|---|-------------|--------------------------|
| Institutional Uses | | |
| Ambulance Station | Conditional | 2.2.1 |
| Child Day Care Facility | Conditional | 2.2.1 |
| Public Authority Use | Conditional | 2.2.1 |
| Social Service Centre | Conditional | 2.2.1 |
| Manufacturing Uses | | |
| Bakery Products Manufacturing | Outright | 2.2.2 |
| Batteries Manufacturing | Conditional | 2.2.1 |
| Brewing or Distilling | Conditional | 2.2.1 |
| Clothing Manufacturing | Outright | 2.2.2 |
| Creative Products Manufacturing | Outright | 2.2.2 |
| Dairy Products Manufacturing | Conditional | 2.2.1 |
| Electrical Products or Appliances Manufacturing | Conditional | 2.2.1 |
| Food or Beverage Products Manufacturing - Class A | Conditional | 2.2.1 |
| Food or Beverage Products Manufacturing - Class B | Outright | 2.2.2 |
| Furniture or Fixtures Manufacturing | Outright | 2.2.2 |
| Information Communication Technology Manufacturing | Outright | 2.2.2 |
| Jewellery Manufacturing | Outright | 2.2.2 |
| Leather Products Manufacturing | Outright | 2.2.2 |
| Machinery or Equipment Manufacturing | Conditional | 2.2.1 |
| Metal Products Manufacturing - Class B | Conditional | 2.2.1 |
| Miscellaneous Products Manufacturing - Class A | Conditional | 2.2.1 |
| Miscellaneous Products Manufacturing - Class B | Outright | 2.2.2 |
| Motor Vehicle Parts Manufacturing | Conditional | 2.2.1 |
| Non-Metallic Mineral Products Manufacturing - Class B | Conditional | 2.2.1 |
| Paper Products Manufacturing | Conditional | 2.2.1 |
| Plastic Products Manufacturing | Conditional | 2.2.1 |
| Printing or Publishing | Outright | 2.2.2 |
| Rubber Products Manufacturing | Conditional | 2.2.1 |
| Shoes or Boots Manufacturing | Outright | 2.2.2 |
| Textiles or Knit Goods Manufacturing | Outright | 2.2.2 |
| Transportation Equipment Manufacturing | Conditional | 2.2.1 |
| Wood Products Manufacturing - Class B | Outright | 2.2.2 |
| Office Uses | | |

| Use | Approval | Use-Specific Regulations |
|---|-------------|--------------------------|
| Financial Institution | Conditional | 2.2.1, 2.2.4 |
| General Office | Conditional | 2.2.1, 2.2.4, 2.2.5 |
| Health Care Office, only in sub-areas A and E | Conditional | 2.2.1, 2.2.4 |
| Parking Uses | | |
| Parking Uses | Conditional | 2.2.1 |
| Retail Uses | | |
| Farmers' Market | Conditional | 2.2.1, 2.2.6 |
| Neighbourhood Grocery Store | Conditional | 2.2.1 |
| Public Bike Share | Conditional | 2.2.1 |
| Retail Store | Conditional | 2.2.1, 2.2.7 |
| Service Uses | | |
| Animal Clinic | Conditional | 2.2.1 |
| Auction Hall | Conditional | 2.2.1 |
| Catering Establishment | Outright | 2.2.2 |
| Hotel | Conditional | 2.2.1 |
| Laboratory | Outright | 2.2.2 |
| Laundry or Cleaning Plant | Conditional | 2.2.1 |
| Motor Vehicle Repair Shop | Conditional | 2.2.1 |
| Neighbourhood Public House | Conditional | 2.2.1 |
| Photofinishing or Photography Laboratory | Outright | 2.2.2 |
| Photofinishing or Photography Studio | Outright | 2.2.2 |
| Print Shop | Outright | 2.2.2 |
| Production or Rehearsal Studio | Outright | 2.2.2 |
| Repair Shop - Class A | Outright | 2.2.2 |
| Repair Shop - Class B | Conditional | 2.2.1 |
| Restaurant - Class 1 | Outright | 2.2.2 |
| Restaurant - Class 2 | Conditional | 2.2.1 |
| School - Vocational or Trade | Outright | 2.2.2 |
| Short Term Rental Accommodation | Conditional | 2.2.1 |
| Sign Painting Shop | Outright | 2.2.2 |
| Work Shop | Outright | 2.2.2 |
| Transportation and Storage Uses | | |
| Bulk Data Storage | Conditional | 2.2.1, 2.2.4 |

| | | Han Cunnifie |
|--|-------------|--------------------------|
| Use | Approval | Use-Specific Regulations |
| Cold Storage Plant | Conditional | 2.2.1 |
| Packaging Plant | Conditional | 2.2.1 |
| Railway Station or Rail Yard | Conditional | 2.2.1 |
| Storage Warehouse | Conditional | 2.2.1 |
| Taxicab or Limousine Station | Conditional | 2.2.1 |
| Truck Terminal or Courier Depot | Conditional | 2.2.1 |
| Utility and Communication Uses | | |
| Public Utility | Conditional | 2.2.1 |
| Radiocommunication Station | Outright | 2.2.2 |
| Recycling Depot | Conditional | 2.2.1 |
| Wholesale Uses | | |
| Wholesaling - Class A | Conditional | 2.2.1 |
| Wholesaling - Class B | Conditional | 2.2.1 |
| uncategorized | | |
| Accessory Buildings, customarily ancillary to any use listed in this section 2.1 | Outright | 2.2.2, 2.2.8 |
| Accessory Uses, customarily ancillary to any outright approval use listed in this section 2.1 | Outright | 2.2.2, 2.2.9 |
| Accessory Uses, customarily ancillary to any use listed in this section 2.1 and not permitted as an outright approval use | Conditional | 2.2.1 |
| Any other use that is not specifically listed and defined as a use in Section 2 of this by-law | Conditional | 2.2.1, 2.2.10 |
| Any outright approval use listed in this section 2.1 that does not comply with the applicable use-specific regulations in section 2.2.2 of this schedule | Conditional | 2.2.1 |

2.2 Use-Specific Regulations

- 2.2.1 Conditional approval uses listed in section **2.1** of this schedule:
 - (a) that are commercial uses, must be carried on wholly within a completely enclosed building, other than the following:
 - (i) display of flowers, plants, fruits and vegetables,
 - (ii) farmers' market,
 - (iii) neighbourhood grocery store,

- (iv) neighbourhood public house,
- (v) outdoor eating area in combination with a club or neighbourhood grocery store subject to any conditions that the Director of Planning considers necessary, having regard to the area and location of the eating area with respect to adjoining sites, the hours of operation and the intent of this schedule,
- (vi) park or playground,
- (vii) parking and loading facilities,
- (viii) parking uses,
- (ix) public bike share,
- (x) restaurant class 2.
- (xi) retail store,
- (xii) transportation and storage uses, and
- (xiii) urban farm class B,

except that the Director of Planning may vary this regulation if appropriate measures are taken, to the satisfaction of the Director of Planning, to minimize any dangerous, injurious, noxious or otherwise objectionable impacts that could adversely affect the surrounding area and adjoining non-industrial districts;

- (b) must not involve the bulk storage, pending ultimate distribution off-site, of: ammunition, explosives, fireworks, flares or matches; compressed gas, petroleum, coal tar products or derivatives; or radioactive materials;
- (c) must not involve the keeping of live animals, except for animal clinic;
- (d) may involve the storage of the following only if they are wholly within a completely enclosed building: animal oil or fat, fish, fish oil or meal, or vegetable oil; fertilizer; flammable liquids or solids; fungicides, herbicides or pesticides; grain, hops or sugar; lime; paints, oil shellac, turpentine or varnishes; rags or cotton waste; or toxic or corrosive chemicals or acids; and
- (e) may involve the storage of goods or materials only if they are wholly within a completely enclosed building, unless the yard or portion of the yard containing the goods or materials is enclosed by a suitable fence or wall restricting public access.
- 2.2.2 Outright approval uses listed in section 2.1 of this schedule:
 - (a) other than cultural and recreational uses, production or rehearsal studio, and restaurant class 1, must be carried on wholly within a completely enclosed building, except for off-street parking and loading, heating and mechanical equipment, or other facilities or equipment that the Director of Planning considers similar to the foregoing;

- (b) must not involve the bulk storage, pending ultimate distribution off-site, of: compressed gas, petroleum, coal tar products or derivatives; explosives, fireworks, ammunition, matches or flares; or radioactive material;
- (c) must not involve the keeping of live animals, except for laboratory; and
- (d) may involve the storage of the following only if they are wholly within a completely enclosed building: animal oil or fat, fish, fish oil or meal, or vegetable oil; fertilizer; flammable liquids or solids; fungicides, herbicides or pesticides; grain, hops or sugar; lime; paint, varnish, oil shellac or turpentine; rags or cotton waste; scrap or junk; or toxic or corrosive chemicals or acids.
- 2.2.3 Any of the non-dwelling uses listed in section **2.1** of this schedule are permitted in a mixed-use residential building.
- 2.2.4 Dwelling uses, office uses and bulk data storage are not permitted at grade, except for entrances.
- 2.2.5 In sub-areas B, C1, C2 and D, general office may not include the offices of accountants, lawyers, notary publics, or real estate, advertising, insurance, travel and ticket agencies.
- 2.2.6 Farmers' market may be permitted if the Director of Planning considers the appropriateness of the use with respect to compatibility with nearby sites, parking, traffic, noise, hours of operation, size of facility and pedestrian amenity.
- 2.2.7 Retail store is limited to:
 - (a) the sale of art and hand-crafted products; and
 - (b) limited service food establishment, which means the use of premises for the primary purpose of selling, or selling and serving, prepared food to the public during all hours of operation, where:
 - (i) the premises include not more than 16 indoor or outdoor seats for customers consuming food purchased on the premises,
 - (ii) customers may also purchase food for take-out, and
 - (iii) live entertainment is not available.
- 2.2.8 Accessory buildings customarily ancillary to any use listed in section **2.1** of this schedule are permitted as an outright approval use if:
 - (a) no accessory building exceeds 3.7 m in height measured to:
 - (i) the highest point of a flat roof,
 - (ii) the deck line of a mansard roof, or
 - (iii) the mean height between the eaves and the ridge of a gable, hip or gambrel roof,
 - provided that no portion of an accessory building exceeds 4.6 m in building height;

- (b) all accessory buildings are located:
 - (i) in the rear yard, and
 - (ii) at least 3.1 m from the ultimate centre line of any rear or flanking lane; and
- (c) the total floor area of an accessory building, measured to the extreme outer limits of the building, does not exceed 10% of the total site area.
- 2.2.9 Accessory uses customarily ancillary to any outright approval use listed in section **2.1** of this schedule are permitted if:
 - (a) accessory retail use:
 - (i) is not combined with any wholesale use,
 - (ii) has a floor area limited to the lesser of 33.3% of the gross floor area of the principal and accessory uses combined or 500 m², and
 - (iii) is separated from the floor area of other uses by a wall, unless the accessory retail use is associated with an artist studio; and
 - (b) all uses, other than accessory retail use, are not accessible to the public.
- 2.2.10 Any use that is not specifically listed and defined as a use in **Section 2** of this by-law may be permitted as a conditional approval use if the Director of Planning considers the use to be comparable in nature to the uses listed in this schedule, having regard to the intent of this schedule.

3 DENSITY, FORM AND PLACEMENT REGULATIONS

This section contains density, form and placement regulations organized by use.

3.1 All Uses in Sub-Areas A and B

All uses in sub-areas A and B of this district are subject to the following regulations.

3.1.1 Density and Floor Area

- 3.1.1.1 In sub-area A, the maximum floor space ratio is 7.00, subject to the following allocations:
 - (a) the maximum floor space ratio is 6.75 for office uses;
 - (b) the maximum floor space ratio is 4.00 for hotel;
 - (c) the maximum floor space ratio is 1.00 for retail uses or service uses, other than hotel, except that the floor area for:
 - (i) restaurant class 1 must not exceed 300 m², and
 - (ii) restaurant class 2 must not exceed 300 m²; and
 - (d) the maximum floor space ratio is 3.00 for all other uses combined,

provided that the Director of Planning or Development Permit Board considers: the relationship of the development with nearby residential areas; the height, bulk, location and overall design of the building and its impact on the site, surrounding buildings and streets, and existing views; the amount of open space, including plazas, and the impact of overall design on the general amenity of the area; the impact of the development on traffic in the area; the provision for pedestrian needs; and the intent of this schedule and all applicable Council policies and guidelines.

- 3.1.1.2 In sub-area B, the maximum floor space ratio is:
 - (a) 5.00 for non-dwelling uses, except that the floor area for:
 - (i) restaurant class 1 must not exceed 300 m², and
 - (ii) restaurant class 2 must not exceed 300 m²; and
 - (b) 3.00 for dwelling uses.
- 3.1.1.3 Despite section **3.1.1.2** above, the Director of Planning or Development Permit Board may increase the permitted floor space ratio in sub-area B to a maximum of 6.50, provided that:
 - (a) the floor space ratio for dwelling uses does not exceed 5.00; and
 - (b) the Director of Planning or Development Permit Board considers: the relationship of the development with nearby residential areas; the height, bulk, location and overall design of the building and its

impact on the site, surrounding buildings and streets, and existing views; the amount of open space, including plazas, and the impact of overall design on the general amenity of the area; the impact of the development on traffic in the area; the provision for pedestrian needs; the design and liveability of any dwelling uses; and the intent of this schedule and all applicable Council policies and guidelines.

3.1.2 Building Form and Placement

| | Regulations | Sub-Areas A and B |
|---------|--------------------------|-------------------|
| 3.1.2.1 | Maximum building height | 22.9 m |
| 3.1.2.2 | Minimum front yard depth | 0.6 m |
| 3.1.2.3 | Side yard | not permitted |
| 3.1.2.4 | Minimum rear yard depth | 0.6 m |

Building Height and Floor-to-Floor Height

- 3.1.2.5 The minimum floor-to-floor height of the first floor of a building is 6.0 m, except for buildings existing as of October 31, 2017.
- 3.1.2.6 The Director of Planning may decrease the minimum floor-to-floor height in section **3.1.2.5** above if the Director of Planning considers the intent of this schedule and all applicable Council policies and guidelines.
- 3.1.2.7 The Director of Planning or Development Permit Board may increase the maximum building height to a height not exceeding 51.8 m if the Director of Planning or Development Permit Board considers:
 - (a) the relationship of the development with nearby residential areas;
 - (b) the height, bulk, location and overall design of the building and its impact on the site, surrounding buildings and streets and existing views;
 - (c) the amount of open space, including plazas, and the impact of overall design on the general amenity of the area;
 - (d) the provision for pedestrian needs;
 - (e) the preservation of the character and general amenity desired for the area; and
 - (f) the intent of this schedule, all applicable Council policies and guidelines, and the submission of any advisory group, neighbouring property owner or tenant.

Front yard and front setback

3.1.2.8 A minimum front setback of 1.2 m is required for any parking area.

3.1.2.9 The Director of Planning may decrease the minimum front yard depth or front setback for portions of the building if the Director of Planning considers the intent of this schedule and all applicable Council policies and guidelines.

Side yard and side setback

- 3.1.2.10 Despite section **3.1.2.3** above, in the case of a corner site, the exterior side yard width and side setback requirements are the same as the front yard depth and front setback requirements in sections **3.1.2.2** and **3.1.2.8** above.
- 3.1.2.11 The Director of Planning may decrease the minimum side yard width or side setback for portions of the building if the Director of Planning considers the intent of this schedule and all applicable Council policies and guidelines.

Rear yard

3.1.2.12 The Director of Planning may decrease the minimum rear yard depth if the Director of Planning considers the intent of this schedule and all applicable Council policies and guidelines.

3.2 All Uses in Sub-Area C1

All uses in sub-area C1 of this district are subject to the following regulations.

3.2.1 Density and Floor Area in Sub-Area C1

- 3.2.1.1 The maximum floor space ratio is 1.00 for non-dwelling uses, except that the floor area for:
 - (a) restaurant class 1 must not exceed 300 m²; and
 - (b) restaurant class 2 must not exceed 300 m².
- 3.2.1.2 Despite section **3.2.1.1** above, the Director of Planning or Development Permit Board may increase the permitted floor space ratio to a maximum of 2.50, provided that:
 - (a) the floor space ratio for non-dwelling uses does not exceed 1.50; and
 - (b) the floor space ratio for dwelling uses does not exceed 1.00 and all dwelling uses are developed as social housing,

if the Director of Planning or Development Permit Board considers: the relationship of the development with nearby residential areas; the height, bulk, location and overall design of the building and its impact on the site, surrounding buildings and streets, and existing views; the amount of open space, including plazas, and the impact of overall design on the general amenity of the area; the impact of the development on traffic in the area; the provision for pedestrian needs; the design and liveability of any dwelling uses; and the intent of this schedule and all applicable Council policies and guidelines.

3.2.2 Building Form and Placement

| | Regulations | Sub-Area C1 |
|---------|--------------------------|---------------|
| 3.2.2.1 | Maximum building height | 10.7 m |
| 3.2.2.2 | Minimum front yard depth | 0.6 m |
| 3.2.2.3 | Side yard | not permitted |
| 3.2.2.4 | Minimum rear yard depth | 0.6 m |

Building Height and Floor-to-Floor Height

- 3.2.2.5 The minimum floor-to-floor height of the first floor of a building is 6.0 m, except for buildings existing as of October 31, 2017.
- 3.2.2.6 The Director of Planning may decrease the minimum floor-to-floor height in section **3.2.2.5** above if the Director of Planning considers the intent of this schedule and all applicable Council policies and guidelines.

- 3.2.2.7 The Director of Planning or Development Permit Board may increase the maximum building height to a height not exceeding 18.3 m if the Director of Planning or Development Permit Board considers:
 - (a) the relationship of the development with nearby residential areas;
 - (b) the height, bulk, location and overall design of the building and its impact on the site, surrounding buildings and streets and existing views:
 - (c) the amount of open space, including plazas, and the impact of overall design on the general amenity of the area:
 - (d) the provision for pedestrian needs;
 - (e) the preservation of the character and general amenity desired for the area; and
 - (f) the intent of this schedule, all applicable Council policies and guidelines, and the submission of any advisory group, neighbouring property owner or tenant.

Front yard and front setback

- 3.2.2.8 A minimum front setback of 1.2 m is required for any parking area.
- 3.2.2.9 The Director of Planning may decrease the minimum front yard depth or front setback for portions of the building if the Director of Planning considers the intent of this schedule and all applicable Council policies and guidelines.

Side yard and side setback

- 3.2.2.10 Despite section 3.2.2.3 above, in the case of a corner site, the exterior side yard width and side setback requirements are the same as the front yard depth and front setback requirements in sections 3.2.2.2 and 3.2.2.8 above.
- 3.2.2.11 The Director of Planning may decrease the minimum side yard width or side setback for portions of the building if the Director of Planning considers the intent of this schedule and all applicable Council policies and guidelines.

Rear yard

3.2.2.12 The Director of Planning may decrease the minimum rear yard depth if the Director of Planning considers the intent of this schedule and all applicable Council policies and guidelines.

3.3 All Uses in Sub-Areas C2 and D

All uses in sub-areas C2 and D of this district are subject to the following regulations.

3.3.1 Density and Floor Area

- 3.3.1.1 In sub-area C2, the maximum floor space ratio is 4.00, subject to the following allocations:
 - (a) the maximum floor space ratio is 3.00 for dwelling uses and all dwelling uses must be developed as social housing; and
 - (b) the maximum floor space ratio is 1.00 for non-dwelling uses, except that the floor area for:
 - (i) restaurant class 1 must not exceed 300 m²; and
 - (ii) restaurant class 2 must not exceed 300 m².
- 3.3.1.2 Despite section **3.3.1.1** above, the Director of Planning or Development Permit Board may increase the permitted floor space ratio in sub-area C2 to a maximum of 6.50, provided that:
 - (a) the floor space ratio for dwelling uses does not exceed 5.00 and all dwelling uses are developed as social housing; and
 - (b) the floor space ratio for non-dwelling uses does not exceed 1.50,

if the Director of Planning or Development Permit Board considers: the relationship of the development with nearby residential areas; the height, bulk, location and overall design of the building and its impact on the site, surrounding buildings and streets, and existing views; the amount of open space, including plazas, and the impact of overall design on the general amenity of the area; the impact of the development on traffic in the area; the provision for pedestrian needs; the design and liveability of any dwelling uses; and the intent of this schedule and all applicable Council policies and guidelines.

- 3.3.1.3 In sub-area D, the maximum floor space ratio is 3.00, except that the maximum permitted floor area for:
 - (a) restaurant class 1 must not exceed 300 m²; and
 - (b) restaurant class 2 must not exceed 300 m².
- 3.3.1.4 Despite section **3.3.1.3** above, the Director of Planning or Development Permit Board may increase the permitted floor space ratio in sub-area D to a maximum of 7.50, provided that:
 - (a) a minimum floor space ratio of 1.00 is included for any of the following uses combined:
 - (i) cultural and recreational uses, limited to artist studio class B,
 - (ii) manufacturing uses, limited to:
 - (A) bakery products manufacturing,
 - (B) brewing or distilling,

- (C) clothing manufacturing,
- (D) dairy products manufacturing,
- (E) food or beverage products manufacturing class B,
- (F) furniture or fixtures manufacturing,
- (G) jewellery manufacturing,
- (H) leather products manufacturing,
- (I) metal products manufacturing class B,
- (J) miscellaneous products manufacturing class A,
- (K) miscellaneous products manufacturing class B,
- (L) non-metallic mineral products manufacturing class B,
- (M) paper products manufacturing,
- (N) plastic products manufacturing,
- (O) printing or publishing,
- (P) rubber products manufacturing,
- (Q) shoes or boots manufacturing,
- (R) textiles or knit goods manufacturing, and
- (S) wood products manufacturing class B,
- (iii) service uses, limited to catering establishment, motor vehicle repair shop, print shop, repair shop class A, repair shop class B, and sign painting shop, or
- (iv) accessory uses customarily ancillary to any use listed in this section 3.3.1.4(a); and
- (b) the Director of Planning or Development Permit Board considers the relationship of the development with nearby residential areas; the height, bulk, location and overall design of the building and its impact on the site, surrounding buildings and streets, and existing views; the amount of open space, including plazas, and the impact of overall design on the general amenity of the area; the impact of the development on traffic in the area; the provision for pedestrian needs; the design and liveability of any dwelling uses; and the intent of this schedule and all applicable Council policies and guidelines.

3.3.2 Building Form and Placement

| | Regulations | Sub-Areas C2 and D |
|---------|-------------------------|--------------------|
| 3.3.2.1 | Maximum building height | 10.7 m |

| | Regulations | Sub-Areas C2 and D |
|---------|--------------------------|--------------------|
| 3.3.2.2 | Minimum front yard depth | 0.6 m |
| 3.3.2.3 | Side yard | not permitted |
| 3.3.2.4 | Minimum rear yard depth | 0.6 m |

Building Height and Floor-to-Floor Height

- 3.3.2.5 The minimum floor-to-floor height of the first floor of a building is 6.0 m, except for buildings existing as of October 31, 2017.
- 3.3.2.6 The Director of Planning may decrease the minimum floor-to-floor height in section 3.3.2.5 above if the Director of Planning considers the intent of this schedule and all applicable Council policies and guidelines.
- 3.3.2.7 The Director of Planning or Development Permit Board may increase the maximum building height to a height not exceeding 51.8 m if the Director of Planning or Development Permit Board considers:
 - (a) the relationship of the development with nearby residential areas;
 - (b) the height, bulk, location and overall design of the building and its impact on the site, surrounding buildings and streets and existing views;
 - (c) the amount of open space, including plazas, and the impact of overall design on the general amenity of the area;
 - (d) the provision for pedestrian needs;
 - (e) the preservation of the character and general amenity desired for the area; and
 - (f) the intent of this schedule, all applicable Council policies and guidelines, and the submission of any advisory group, neighbouring property owner or tenant.

Front yard and front setback

- 3.3.2.8 A minimum front setback of 1.2 m is required for any parking area.
- 3.3.2.9 The Director of Planning may decrease the minimum front yard depth or front setback for portions of the building if the Director of Planning considers the intent of this schedule and all applicable Council policies and guidelines.

Side yard and side setback

3.3.2.10 Despite section 3.3.2.3 above, in the case of a corner site, the exterior side yard width and side setback requirements are the same as the front yard depth and front setback requirements in sections 3.3.2.2 and 3.3.2.8 above.

3.3.2.11 The Director of Planning may decrease the minimum side yard width or side setback for portions of the building if the Director of Planning considers the intent of this schedule and all applicable Council policies and guidelines.

Rear yard

3.3.2.12 The Director of Planning may decrease the minimum rear yard depth if the Director of Planning considers the intent of this schedule and all applicable Council policies and guidelines.

3.4 All Uses in Sub-Area E

All uses in sub-area E of this district are subject to the following regulations.

3.4.1 Density and Floor Area in Sub-Area E

- 3.4.1.1 The maximum floor space ratio is 3.00, subject to the following allocations:
 - (a) the maximum floor space ratio is 3.00 for artist studio, manufacturing uses, outright approval service uses, parking uses, transportation and storage uses, utility and communication uses, and wholesale uses;
 - (b) the maximum floor space ratio is 1.00 for creative products manufacturing; and
 - (c) the maximum floor space ratio is 1.00 for all other uses combined, except that the floor area for:
 - (i) general office or health care office combined must not exceed 33% of the total gross floor area of all principal and accessory uses combined, except that the Director of Planning may increase the permitted floor space ratio to a maximum of 2.00 for general office or health care office if a minimum floor space ratio of 0.50 is provided for any of the following uses combined:
 - (A) cultural and recreational uses, limited to artist studio class B,
 - (B) manufacturing uses, limited to bakery products manufacturing, brewing or distilling, clothing manufacturing, dairy products manufacturing, food or beverage products manufacturing class B, jewellery manufacturing, leather products manufacturing, metal products manufacturing class B, miscellaneous products manufacturing class A, miscellaneous products manufacturing class B, non-metallic mineral products manufacturing class B, paper products manufacturing, printing or publishing, shoes or boots manufacturing, textiles or knit goods manufacturing, and wood products manufacturing class B,
 - (C) service uses, limited to catering establishment, motor vehicle repair shop, print shop, and repair shop class B, or
 - (D) accessory uses customarily ancillary to any use listed in this section 3.4.1.1(c)(i),
 - (ii) retail uses must not exceed 1,000 m²,
 - (iii) restaurant class 1 must not exceed 300 m²,
 - (iv) restaurant class 2 must not exceed 300 m², and
 - (v) a lounge use accessory to brewing or distilling must not exceed:
 - (A) 80 m² for any portion of the lounge use located within the principal building, and
 - (B) 80 m² for any portion of the lounge use located outside the principal building.

- 3.4.1.2 Despite section **3.4.1.1** above, if the Director of Planning considers the intent of this schedule, all applicable Council policies and guidelines, and the submission of any advisory group, property owner or tenant, the Director of Planning may increase:
 - (a) the permitted floor area for dwelling uses, provided that at least 50% of the residential floor area is developed as social housing;
 - (b) the permitted floor area for dwelling uses developed as secured market rental housing by 1 m² per amenity share or per affordable housing share provided to the City at no cost to the City; and
 - (c) the permitted floor area for dwelling uses developed as secured market rental housing, provided that a minimum of 35% of the dwelling units covering 35% of the floor space provided as secured market rental housing meet the rent requirements for each unit type set out in Schedule H: Stipulated Rents at Initial Occupancy for Secured Market Rental Housing of this by-law at the time of initial occupancy, and subject to the rental increases agreed upon in any Housing Agreement. Agreed upon rental increases will generally be in accordance with the increases permitted under section 22 of the Residential Tenancy Regulation, B.C. Reg. 477/2003,

to a maximum additional floor space ratio of 3.50, in addition to the maximum permitted floor space ratio of 3.00 for non-dwelling uses, including the provision of a minimum floor space ratio of 0.50 combined for any uses listed in sections 3.4.1.1(c)(i)(A), 3.4.1.1(c)(i)(B), 3.4.1.1(c)(i)(C) and 3.4.1.1(c)(i)(D) above.

3.4.1.3 Despite section **3.4.1.2** above, the maximum floor space ratio achievable as a result of the provision of amenity shares or affordable housing shares must otherwise comply in all respects with this schedule and this by-law.

3.4.2 Building Form and Placement

| | Regulations | Sub-Area E |
|---------|--------------------------|---------------|
| 3.4.2.1 | Maximum building height | 18.3 m |
| 3.4.2.2 | Minimum front yard depth | 0.6 m |
| 3.4.2.3 | Side yard | not permitted |
| 3.4.2.4 | Minimum rear yard depth | 0.6 m |

Building Height and Floor-to-Floor Height

- 3.4.2.5 The minimum floor-to-floor height of the first floor of a building is 6.0 m, except for buildings existing as of October 31, 2017.
- 3.4.2.6 The Director of Planning may decrease the minimum floor-to-floor height in section **3.4.2.5** above if the Director of Planning considers the intent of this schedule and all applicable Council policies and guidelines.

- 3.4.2.7 The Director of Planning or Development Permit Board may increase the maximum building height to a height not exceeding 42.7 m if the Director of Planning or Development Permit Board considers:
 - (a) the relationship of the development with nearby residential areas;
 - (b) the height, bulk, location and overall design of the building and its impact on the site, surrounding buildings and streets and existing views;
 - (c) the amount of open space, including plazas, and the impact of overall design on the general amenity of the area;
 - (d) the provision for pedestrian needs;
 - (e) the preservation of the character and general amenity desired for the area; and
 - (f) the intent of this schedule, all applicable Council policies and guidelines, and the submission of any advisory group, neighbouring property owner or tenant.

Front yard and front setback

- 3.4.2.8 A minimum front setback of 1.2 m is required for any parking area.
- 3.4.2.9 The Director of Planning may decrease the minimum front yard depth or front setback for portions of the building if the Director of Planning considers the intent of this schedule and all applicable Council policies and guidelines.

Side yard and side setback

- 3.4.2.10 Despite section 3.4.2.3 above, in the case of a corner site the exterior side yard width and side setback requirements are the same as the front yard depth and front setback requirements in sections 3.4.2.2 and 3.4.2.8 above.
- 3.4.2.11 The Director of Planning may decrease the minimum side yard width or side setback for portions of the building if the Director of Planning considers the intent of this schedule and all applicable Council policies and guidelines.

Rear yard

3.4.2.12 The Director of Planning may decrease the minimum rear yard depth if the Director of Planning considers the intent of this schedule and all applicable Council policies and guidelines.

4 GENERAL REGULATIONS

All uses in this district are subject to the following regulations.

4.1 Amenity Shares and Affordable Housing Shares

- 4.1.1 For the purposes of this schedule, amenity has the meaning set out in **Schedule F: Affordable Housing Share and Amenity Share Cost Schedule** of this by-law.
- 4.1.2 For the purposes of this schedule, the cost of an amenity share or affordable housing share is the amount specified per m² in **Schedule F: Affordable Housing and Amenity Share Cost Schedule** of this by-law for the FC-2 zoning district.

4.2 Computation of Floor Area

- 4.2.1 Computation of floor area must include all floors of all buildings, both above and below ground level, measured to the extreme outer limits of the building, including accessory buildings.
- 4.2.2 Computation of floor area must exclude:
 - (a) balconies and decks, and any other appurtenances that the Director of Planning considers similar to the foregoing, provided that the total area of these exclusions does not exceed 12% of the permitted floor area:
 - (b) patios and roof decks, if the Director of Planning considers the impact on privacy and overlook;
 - (c) where floors are used for off-street parking and loading, the taking on or discharging of passengers, bicycle storage, heating and mechanical equipment, or uses that the Director of Planning considers similar to the foregoing, those floors or portions thereof, which are located at or below the base surface, provided that the maximum exclusion for a parking space does not exceed 7.3 m in length;
 - (d) all residential storage area above or below base surface, except that if the residential storage area above base surface exceeds 3.7 m² per dwelling unit, there will be no exclusion for any of the residential storage area above base surface for that unit; and
 - (e) storage area associated with an artist studio class B where the storage area is provided below base surface, to a maximum exclusion of 20 m² for each artist studio class B.
- 4.2.3 The Director of Planning may permit the following to be excluded from the computation of floor area:
 - (a) interior public space, including atria and other similar spaces, provided that:
 - (i) the excluded area must not exceed the lesser of 10% of the permitted floor area or 600 m²,
 - (ii) the excluded area must be secured by covenant and right-of-way in favour of the City that sets out public access and use, and
 - (iii) the Director of Planning considers all applicable Council policies and guidelines; and

- (b) amenity areas, including child day care facilities and non-profit recreation facilities, provided that:
 - (i) the excluded area must not exceed the lesser of 20% of the permitted floor area or 1,000 m², and
 - (ii) in the case of a child day care facility, the Director of Planning is satisfied that there is a need for a child day care facility in the immediate neighbourhood.

4.3 Horizontal Angle of Daylight

- 4.3.1 Each habitable room must have at least 1 window on an exterior wall of a building.
- 4.3.2 For the purposes of section **4.3.1** above, habitable room means any room except a bathroom or kitchen.
- 4.3.3 Each exterior window must be located so that a plane or planes extending from the window and formed by an angle of 50 degrees, or 2 angles with a sum of 70 degrees, will encounter no obstruction over a distance of 24.0 m.
- 4.3.4 The plane or planes referred to in section **4.3.3** above must be measured horizontally from the centre of the bottom of each window.
- 4.3.5 An obstruction referred to in section 4.3.3 above means:
 - (a) any part of the same building excluding permitted projections; or
 - (b) the largest building permitted on any adjoining site.
- 4.3.6 The Director of Planning may vary the horizontal angle of daylight requirement if:
 - (a) the Director of Planning considers the intent of this schedule and all applicable Council policies and guidelines; and
 - (b) the minimum distance of unobstructed view is at least 3.7 m.

I-1

District Schedule

1 INTENT AND OVERVIEW

1.1 Intent

The primary intent of this schedule is to permit light industrial uses, including advanced technology industry and industry with a significant amount of research and development activity, that are generally compatible with one another and with adjoining residential or commercial districts. Commercial uses, including office and retail uses, which are compatible with or complementary to light industrial uses, are also permitted, subject to the limitations in this schedule.

Without limitation, applicable Council policies and guidelines for consideration include the **Mount Pleasant I-1 Guidelines**.

1.2 Overview

The table below provides an overview of the outright and conditional approval uses in the I-1 district, categorized by the minimum site area required, where applicable. Applicable density, form and placement regulations in section 3 of this schedule are cross-referenced in the third column.

| Minimum Site Area | Use | Density, Form and Placement Regulations |
|----------------------|--|---|
| | All uses in section 2.1 of this schedule | 3.1 |

2 USE REGULATIONS

2.1 Outright and Conditional Approval Uses

All outright and conditional approval uses are subject to all other provisions of this by-law, including **Section 2**, **Section 10** and **Section 11**, and compliance with the regulations of this schedule including section **2.2**.

The uses identified in the table below as outright approval uses are permitted in this district and will be issued a permit.

The uses identified in the table below as conditional approval uses may be approved in this district by the Director of Planning or Development Permit Board, with or without conditions, if the Director of Planning or Development Permit Board considers:

- (a) the intent of this schedule and all applicable Council policies and guidelines; and
- (b) the submission of any advisory group, property owner or tenant.

Uses are listed under their general land use category. Applicable use-specific regulations in section 2.2 of this schedule are cross-referenced in the third column. Cross-references to applicable use-specific regulations are provided for information purposes only and do not form part of this by-law.

| Use | Approval | Use-Specific Regulations |
|---|-------------|--------------------------|
| Agricultural Uses | | |
| Urban Farm - Class B | Conditional | 2.2.1 |
| Cultural and Recreational Uses | | |
| Artist Studio - Class A | Outright | 2.2.2 |
| Artist Studio - Class B | Conditional | 2.2.1 |
| Arts and Culture Event | Outright | 2.2.2 |
| Club | Outright | 2.2.2 |
| Theatre | Conditional | 2.2.1 |
| Dwelling Uses | | |
| Dwelling Unit | Conditional | 2.2.1, 2.2.3 |
| Residential Unit associated with and forming an integral part of an Artist Studio, limited to Artist Studio - Class B | Conditional | 2.2.1, 2.2.4 |
| Institutional Uses | | |
| Ambulance Station | Conditional | 2.2.1 |
| Child Day Care Facility | Conditional | 2.2.1 |
| Church | Outright | 2.2.2 |
| Public Authority Use | Conditional | 2.2.1 |
| Social Service Centre | Conditional | 2.2.1 |
| Manufacturing Uses | | |
| Bakery Products Manufacturing | Outright | 2.2.2 |
| Batteries Manufacturing | Outright | 2.2.2 |
| Brewing or Distilling | Conditional | 2.2.1 |
| Chemicals or Chemical Products Manufacturing - Class A | Conditional | 2.2.1 |
| Chemicals or Chemical Products Manufacturing - Class B | Outright | 2.2.2 |
| Clothing Manufacturing | Outright | 2.2.2 |
| Creative Products Manufacturing | Conditional | 2.2.1, 2.2.5 |

| Dairy Products Manufacturing Dairy Products Manufacturing Dairy Products Manufacturing Dairy Products Manufacturing Dutright Dutr | | | Use-Specific |
|--|---|-------------|--------------|
| Electrical Products or Appliances Manufacturing Outright 2.2.2 Food or Beverage Products Manufacturing - Class A Conditional 2.2.1 Food or Beverage Products Manufacturing - Class B Outright 2.2.2 Furniture or Fixtures Manufacturing Outright 2.2.2 Information Communication Technology Manufacturing Outright 2.2.2 Information Communication Technology Manufacturing Outright 2.2.2 Jewellery Manufacturing Outright 2.2.2 Leather Products Manufacturing Outright 2.2.2 Leather Products Manufacturing Outright 2.2.2 Leather Products Manufacturing Conditional 2.2.1 Machinery or Equipment Manufacturing Metal Products Manufacturing - Class B Conditional 2.2.1 Miscellaneous Products Manufacturing - Class A Conditional 2.2.1 Miscellaneous Products Manufacturing - Class B Outright 2.2.2 Motor Vehicle Parts Manufacturing - Class A Conditional 2.2.1 Non-Metallic Mineral Products Manufacturing - Class A Conditional 2.2.1 Non-Metallic Mineral Products Manufacturing - Class B Outright 2.2.2 Paper Products Manufacturing Outright 2.2.2 Paper Products Manufacturing Outright 2.2.2 Printing or Publishing Outright 2.2.2 Printing or Publishing Outright 2.2.2 Rubber Manufacturing Conditional 2.2.1 Rubber Products Manufacturing Outright 2.2.2 Printing or Publishing Outright 2.2.2 Printing or Publishing Outright 2.2.2 Conditional 2.2.1 Printing or Publishing Outright 2.2.2 Printing Outright 2.2.1 Printing Outright 2.2.2 Printing Outright | Use | Approval | |
| Food or Beverage Products Manufacturing - Class A Food or Beverage Products Manufacturing - Class B Furniture or Fixtures Manufacturing Ice Manufacturing Ice Manufacturing Information Communication Technology Manufacturing Jewellery Manufacturing Leather Products Manufacturing Linoleum or Coated Fabrics Manufacturing Metal Products Manufacturing Metal Products Manufacturing - Class B Conditional Linoleum or Products Manufacturing Metal Products Manufacturing - Class B Conditional Linoleum or Coated Fabrics Manufacturing Conditional Linoleum or Coated Fabrics Manufacturing - Class B Conditional Linoleum or Coated Fabrics Manufacturing - Class B Conditional Linoleum or Coated Fabrics Manufacturing - Class B Conditional Linoleum or Coated Fabrics Manufacturing - Class B Conditional Linoleum or Coated Manufacturing Condi | Dairy Products Manufacturing | Outright | 2.2.2 |
| Food or Beverage Products Manufacturing - Class B Outright 2.2.2 Furniture or Fixtures Manufacturing loe Manufacturing Outright 2.2.2 Information Communication Technology Manufacturing Outright 2.2.2 Jewellery Manufacturing Outright 2.2.2 Jewellery Manufacturing Outright 2.2.2 Leather Products Manufacturing Outright 2.2.2 Linoleum or Coated Fabrics Manufacturing Conditional 2.2.1 Machinery or Equipment Manufacturing Miscellaneous Products Manufacturing - Class B Conditional 2.2.1 Miscellaneous Products Manufacturing - Class A Miscellaneous Products Manufacturing - Class B Outright 2.2.2 Motor Vehicle Parts Manufacturing - Class B Non-Metallic Mineral Products Manufacturing - Class A Non-Metallic Mineral Products Manufacturing - Class A Non-Metallic Mineral Products Manufacturing - Class B Outright 2.2.2 Paper Products Manufacturing Outright 2.2.2 Printing or Publishing Outright 2.2.2 Printing or Publishing Conditional 2.2.1 Rubber Manufacturing Outright 2.2.2 Rubber Manufacturing Outright 2.2.2 Textiles or Knit Goods Manufacturing Outright 2.2.2 Textiles or Knit Goods Manufacturing Conditional 2.2.1 Vegetable Oil Manufacturing Conditional 2.2.1 Wood Products Manufacturing Conditional 2.2.1 Paper Bright Conditional 2.2.1 Conditional | Electrical Products or Appliances Manufacturing | Outright | 2.2.2 |
| Furniture or Fixtures Manufacturing loe Manufacturing loe Manufacturing loutright louditional loutright louditional loutright loutright | Food or Beverage Products Manufacturing - Class A | Conditional | 2.2.1 |
| Ice Manufacturing Information Communication Technology Manufacturing Information Communication Technology Manufacturing Outright 2.2.2 Jewellery Manufacturing Outright 2.2.2 Leather Products Manufacturing Outright Conditional 2.2.1 Linoleum or Coated Fabrics Manufacturing Conditional Machinery or Equipment Manufacturing Conditional 2.2.1 Metal Products Manufacturing - Class B Conditional Miscellaneous Products Manufacturing - Class A Conditional | Food or Beverage Products Manufacturing - Class B | Outright | 2.2.2 |
| Information Communication Technology Manufacturing Jewellery Manufacturing Leather Products Manufacturing Conditional Linoleum or Coated Fabrics Manufacturing Conditional Linoleum or Coated Fabrics Manufacturing Conditional Linoleum or Equipment Manufacturing Conditional Linoleum or Equipment Manufacturing Conditional Linoleum or Equipment Manufacturing Conditional Linoleum or Coated Fabrics Manufacturing Conditional Linoleum or Coated Manufacturing Conditional Linoleum or Coated Fabrics Manufacturing Conditional Linoleum or Coated Fabrics Manufacturing Conditional Linoleum or Coated Manufacturing Conditional Linoleu | Furniture or Fixtures Manufacturing | Outright | 2.2.2 |
| Jewellery Manufacturing Leather Products Manufacturing Conditional Linoleum or Coated Fabrics Manufacturing Conditional Conditiona | Ice Manufacturing | Outright | 2.2.2 |
| Leather Products Manufacturing Linoleum or Coated Fabrics Manufacturing Conditional | Information Communication Technology Manufacturing | Outright | 2.2.2 |
| Linoleum or Coated Fabrics Manufacturing Conditional C | Jewellery Manufacturing | Outright | 2.2.2 |
| Machinery or Equipment Manufacturing Metal Products Manufacturing - Class B Conditional | Leather Products Manufacturing | Outright | 2.2.2 |
| Metal Products Manufacturing - Class B Miscellaneous Products Manufacturing - Class A Miscellaneous Products Manufacturing - Class B Outright 2.2.1 Motor Vehicle Parts Manufacturing Non-Metallic Mineral Products Manufacturing - Class A Non-Metallic Mineral Products Manufacturing - Class B Outright 2.2.2 Paper Products Manufacturing Outright 2.2.2 Plastic Products Manufacturing Outright 2.2.2 Printing or Publishing Outright Conditional 2.2.1 Rubber Manufacturing Outright 2.2.2 Rubber Manufacturing Outright 2.2.2 Rubber Monufacturing Outright 2.2.2 Rubber Products Manufacturing Outright 2.2.2 Textiles or Knit Goods Manufacturing Conditional 2.2.1 Tobacco Products Manufacturing Outright 2.2.2 Transportation Equipment Manufacturing Conditional 2.2.1 Vegetable Oil Manufacturing Conditional 2.2.1 Vegetable Oil Manufacturing Conditional 2.2.1 Vegetable Oil Manufacturing Conditional 2.2.1 Wood Products Manufacturing - Class B Outright 2.2.2 Office Uses General Office Conditional 2.2.1 Health Care Office Conditional 2.2.1 Parking Uses | Linoleum or Coated Fabrics Manufacturing | Conditional | 2.2.1 |
| Miscellaneous Products Manufacturing - Class A Miscellaneous Products Manufacturing - Class B Outright 2.2.2 Motor Vehicle Parts Manufacturing Non-Metallic Mineral Products Manufacturing - Class A Conditional 2.2.1 Non-Metallic Mineral Products Manufacturing - Class A Conditional 2.2.1 Non-Metallic Mineral Products Manufacturing - Class B Outright 2.2.2 Paper Products Manufacturing Outright 2.2.2 Printing or Publishing Outright Conditional 2.2.1 Rubber Manufacturing Conditional Conditional 2.2.1 Rubber Products Manufacturing Outright 2.2.2 Shoes or Boots Manufacturing Outright 2.2.2 Textiles or Knit Goods Manufacturing Conditional Conditional Conditional 2.2.1 Tobacco Products Manufacturing Conditional | Machinery or Equipment Manufacturing | Conditional | 2.2.1 |
| Miscellaneous Products Manufacturing - Class B Motor Vehicle Parts Manufacturing - Class B Motor Vehicle Parts Manufacturing Non-Metallic Mineral Products Manufacturing - Class A Non-Metallic Mineral Products Manufacturing - Class B Paper Products Manufacturing Outright 2.2.2 Plastic Products Manufacturing Outright 2.2.2 Printing or Publishing Outright Conditional 2.2.1 Rubber Manufacturing Outright 2.2.2 Rubber Products Manufacturing Outright 2.2.2 Shoes or Boots Manufacturing Outright 2.2.2 Textiles or Knit Goods Manufacturing Conditional 2.2.1 Tobacco Products Manufacturing Outright 2.2.2 Transportation Equipment Manufacturing Conditional 2.2.1 Vegetable Oil Manufacturing Conditional 2.2.1 Wood Products Manufacturing - Class B Outright 2.2.2 Office Uses General Office Conditional 2.2.1 Health Care Office Conditional 2.2.1 Parking Uses | Metal Products Manufacturing - Class B | Conditional | 2.2.1 |
| Motor Vehicle Parts Manufacturing Non-Metallic Mineral Products Manufacturing - Class A Conditional 2.2.1 Non-Metallic Mineral Products Manufacturing - Class B Outright 2.2.2 Paper Products Manufacturing Outright 2.2.2 Plastic Products Manufacturing Outright 2.2.2 Printing or Publishing Conditional 2.2.1 Rubber Manufacturing Outright 2.2.2 Rubber Products Manufacturing Outright 2.2.2 Shoes or Boots Manufacturing Outright 2.2.2 Textiles or Knit Goods Manufacturing Outright 2.2.2 Transportation Equipment Manufacturing Conditional 2.2.1 Vegetable Oil Manufacturing Conditional 2.2.1 Wood Products Manufacturing - Class B Outright 2.2.2 Office Uses General Office Conditional 2.2.1 Health Care Office Conditional 2.2.1 Parking Uses | Miscellaneous Products Manufacturing - Class A | Conditional | 2.2.1 |
| Non-Metallic Mineral Products Manufacturing - Class A Non-Metallic Mineral Products Manufacturing - Class B Outright 2.2.2 Paper Products Manufacturing Outright 2.2.2 Plastic Products Manufacturing Outright 2.2.2 Printing or Publishing Outright Conditional 2.2.1 Rubber Manufacturing Outright 2.2.2 Rubber Products Manufacturing Outright 2.2.2 Rubber Products Manufacturing Outright 2.2.2 Shoes or Boots Manufacturing Outright 2.2.2 Textiles or Knit Goods Manufacturing Conditional 2.2.1 Tobacco Products Manufacturing Outright 2.2.2 Transportation Equipment Manufacturing Conditional 2.2.1 Vegetable Oil Manufacturing Conditional 2.2.1 Wood Products Manufacturing - Class B Outright 2.2.2 Office Uses General Office Conditional 2.2.1 Health Care Office Conditional 2.2.1 Parking Uses | Miscellaneous Products Manufacturing - Class B | Outright | 2.2.2 |
| Non-Metallic Mineral Products Manufacturing - Class B Outright 2.2.2 Paper Products Manufacturing Outright 2.2.2 Plastic Products Manufacturing Outright 2.2.2 Printing or Publishing Outright Conditional 2.2.1 Rubber Manufacturing Outright Outright 2.2.2 Rubber Products Manufacturing Outright 2.2.2 Shoes or Boots Manufacturing Outright Conditional 2.2.1 Textiles or Knit Goods Manufacturing Conditional Conditional Outright Conditional 2.2.1 Tobacco Products Manufacturing Outright Conditional Conditional Conditional Outright Conditional | Motor Vehicle Parts Manufacturing | Conditional | 2.2.1 |
| Paper Products Manufacturing Plastic Products Manufacturing Outright 2.2.2 Printing or Publishing Outright Conditional Rubber Manufacturing Conditional Rubber Products Manufacturing Outright Conditional Conditi | Non-Metallic Mineral Products Manufacturing - Class A | Conditional | 2.2.1 |
| Plastic Products Manufacturing Outright 2.2.2 Printing or Publishing Outright Conditional 2.2.1 Rubber Manufacturing Conditional Rubber Products Manufacturing Outright Conditional Condit | Non-Metallic Mineral Products Manufacturing - Class B | Outright | 2.2.2 |
| Printing or Publishing Outright 2.2.2 Rubber Manufacturing Conditional Rubber Products Manufacturing Outright Conditional Cond | Paper Products Manufacturing | Outright | 2.2.2 |
| Rubber Manufacturing Rubber Products Manufacturing Outright 2.2.2 Shoes or Boots Manufacturing Outright 2.2.2 Textiles or Knit Goods Manufacturing Conditional | Plastic Products Manufacturing | Outright | 2.2.2 |
| Rubber Products Manufacturing Shoes or Boots Manufacturing Outright 2.2.2 Textiles or Knit Goods Manufacturing Conditional | Printing or Publishing | Outright | 2.2.2 |
| Shoes or Boots Manufacturing Conditional | Rubber Manufacturing | Conditional | 2.2.1 |
| Textiles or Knit Goods Manufacturing Conditional Condi | Rubber Products Manufacturing | Outright | 2.2.2 |
| Tobacco Products Manufacturing Outright 2.2.2 Transportation Equipment Manufacturing Vegetable Oil Manufacturing Conditional 2.2.1 Wood Products Manufacturing - Class B Outright 2.2.2 Office Uses General Office Conditional Conditional Conditional 2.2.1 Health Care Office Conditional | Shoes or Boots Manufacturing | Outright | 2.2.2 |
| Transportation Equipment Manufacturing Vegetable Oil Manufacturing Conditional 2.2.1 Wood Products Manufacturing - Class B Outright 2.2.2 Office Uses General Office Conditional Conditional Conditional 2.2.1 Health Care Office Conditional | Textiles or Knit Goods Manufacturing | Conditional | 2.2.1 |
| Vegetable Oil Manufacturing Vegetable Oil Manufacturing Wood Products Manufacturing - Class B Outright 2.2.2 Office Uses General Office Conditional Lealth Care Office Conditional | Tobacco Products Manufacturing | Outright | 2.2.2 |
| Wood Products Manufacturing - Class B Office Uses General Office Conditional Health Care Office Conditional Conditional Conditional Conditional Parking Uses | Transportation Equipment Manufacturing | Conditional | 2.2.1 |
| Office Uses General Office Conditional 2.2.1 Health Care Office Conditional 2.2.1 Health Enhancement Centre Conditional 2.2.1 Parking Uses | Vegetable Oil Manufacturing | Conditional | 2.2.1 |
| General Office Conditional 2.2.1 Health Care Office Conditional 2.2.1 Health Enhancement Centre Conditional 2.2.1 Parking Uses | Wood Products Manufacturing - Class B | Outright | 2.2.2 |
| Health Care Office Conditional 2.2.1 Health Enhancement Centre Conditional 2.2.1 Parking Uses | Office Uses | | |
| Health Enhancement Centre Conditional 2.2.1 Parking Uses | General Office | Conditional | 2.2.1 |
| Parking Uses | Health Care Office | Conditional | 2.2.1 |
| S | Health Enhancement Centre | Conditional | 2.2.1 |
| Parking Uses Conditional 2.2.1 | Parking Uses | | |
| | Parking Uses | Conditional | 2.2.1 |

| Use | Approval | Use-Specific Regulations |
|--|-------------|--------------------------|
| Retail Uses | | |
| Farmers' Market | Conditional | 2.2.1, 2.2.6 |
| Gasoline Station - Full Serve | Outright | 2.2.2 |
| Public Bike Share | Conditional | 2.2.1 |
| Vehicle Dealer | Conditional | 2.2.1 |
| Service Uses | | |
| Animal Clinic | Outright | 2.2.2 |
| Auction Hall | Conditional | 2.2.1 |
| Barber Shop or Beauty Salon | Conditional | 2.2.1 |
| Catering Establishment | Outright | 2.2.2 |
| Laboratory | Outright | 2.2.2 |
| Laundromat or Dry Cleaning Establishment | Conditional | 2.2.1 |
| Laundry or Cleaning Plant | Outright | 2.2.2 |
| Motor Vehicle Repair Shop | Outright | 2.2.2 |
| Motor Vehicle Wash | Outright | 2.2.2 |
| Neighbourhood Public House | Conditional | 2.2.1 |
| Photofinishing or Photography Laboratory | Outright | 2.2.2 |
| Photofinishing or Photography Studio | Conditional | 2.2.1 |
| Print Shop | Conditional | 2.2.1 |
| Production or Rehearsal Studio | Outright | 2.2.2 |
| Repair Shop - Class A | Outright | 2.2.2 |
| Repair Shop - Class B | Conditional | 2.2.1 |
| Restaurant - Class 1 | Conditional | 2.2.1 |
| Restaurant - Class 2 | Conditional | 2.2.1 |
| School - Arts or Self-Improvement | Conditional | 2.2.1 |
| School - Business | Conditional | 2.2.1 |
| School - Vocational or Trade | Outright | 2.2.2 |
| Sign Painting Shop | Outright | 2.2.2 |
| Work Shop | Outright | 2.2.2 |
| Transportation and Storage Uses | | |
| Aircraft Landing Place | Conditional | 2.2.1 |
| Cold Storage Plant | Outright | 2.2.2 |
| Mini-Storage Warehouse | Conditional | 2.2.1 |
| Packaging Plant | Outright | 2.2.2 |

| Use | Approval | Use-Specific Regulations |
|--|-------------|--------------------------|
| Storage Warehouse | Outright | 2.2.2 |
| Storage Yard | Conditional | 2.2.1 |
| Taxicab or Limousine Station | Conditional | 2.2.1 |
| Truck Terminal or Courier Depot | Conditional | 2.2.1 |
| Weighing or Inspection Station | Conditional | 2.2.1 |
| Works Yard | Conditional | 2.2.1 |
| Utility and Communication Uses | | |
| Public Utility | Conditional | 2.2.1 |
| Radiocommunication Station | Outright | 2.2.2 |
| Recycling Depot | Conditional | 2.2.1 |
| Wholesale Uses | | |
| Cardlock Fuel Station | Conditional | 2.2.1 |
| Lumber and Building Materials Establishment | Outright | 2.2.2 |
| Wholesaling - Class A | Outright | 2.2.2 |
| Wholesaling - Class B | Outright | 2.2.2, 2.2.7 |
| Wholesaling - Class B, not permitted as an outright approval use | Conditional | 2.2.1 |
| uncategorized | | |
| Accessory Buildings, customarily ancillary to any use listed in this section 2.1 | Outright | 2.2.2, 2.2.8 |
| Accessory Buildings, customarily ancillary to any use listed in this section 2.1 and not permitted as an outright approval use | Conditional | 2.2.1 |
| Accessory Uses, customarily ancillary to any outright approval use listed in this section 2.1, other than accessory retail use in combination with outright approval wholesale uses listed in this section 2.1 | Outright | 2.2.2, 2.2.9 |
| Accessory Uses, customarily ancillary to any conditional approval use listed in this section 2.1 | Conditional | 2.2.1, 2.2.10 |
| Accessory Uses, customarily ancillary to any use listed in this section 2.1 and not permitted as an outright approval use or otherwise permitted as a conditional approval use | Conditional | 2.2.1, 2.2.11 |
| Any other use that is not specifically listed and defined as a use in Section 2 of this by-law | Conditional | 2.2.1, 2.2.12 |
| Any other use that is not specifically listed in this section 2.1 but that was a legally conforming use existing as of October 25, 1988 | Conditional | 2.2.1 |
| Any outright approval use listed in this section 2.1 that does not comply with section 2.2.2 of this schedule | Conditional | 2.2.1 |

2.2 Use-Specific Regulations

- 2.2.1 Conditional approval uses listed in section **2.1** of this schedule:
 - (a) except for cardlock fuel station, vehicle dealer, transportation and storage uses, and outdoor eating area in combination with a neighbourhood public house or restaurant, must be carried on wholly within a completely enclosed building unless appropriate measures are taken, to the satisfaction of the Director of Planning, to eliminate any dangerous, injurious, noxious or otherwise objectionable impact that could adversely affect the surrounding area and adjoining non-industrial districts and, in the case of outdoor eating area, subject to any conditions that the Director of Planning considers necessary, having regard to the area and location of the eating area with respect to adjoining sites, the hours of operation and the intent of this schedule;
 - (b) must not involve the bulk storage, pending ultimate distribution off-site, of: compressed gas, petroleum, coal tar products or derivatives, except for cardlock fuel station; explosives, fireworks, ammunition, matches, or flares; radioactive material; or rags or cotton waste;
 - (c) may involve the storage of the following only if they are wholly within a completely enclosed building: fish, fish oil or meal, animal oil or fat, or vegetable oil; fungicides, herbicides or pesticides; grain, hops or sugar; paint, varnish, oil shellac or turpentine; scrap; or toxic or corrosive chemicals or acids; and
 - (d) may involve the storage of goods or materials only if they are wholly within a completely enclosed building, unless the yard or portion of the yard containing the goods or materials is enclosed by a suitable fence or wall restricting public access.
- 2.2.2 Outright approval uses listed in section **2.1** of this schedule:
 - (a) except for arts and culture event, gasoline station full serve, lumber and building materials establishment, and outdoor eating area in combination with a club, must be carried on wholly within a completely enclosed building, except for heating and mechanical equipment, off-street parking and loading, or other facilities or equipment that the Director of Planning considers similar to the foregoing and, in the case of outdoor eating area, subject to any conditions that the Director of Planning considers necessary, having regard to the area and location of the eating area with respect to adjoining sites, the hours of operation and the intent of this schedule; and
 - (b) must not involve the bulk storage, pending ultimate distribution off-site, of: compressed gas, petroleum, coal tar products or derivatives, except for gasoline station full serve; explosives, fireworks, ammunition, matches, or flares; radioactive material; or rags or cotton waste.
- 2.2.3 Dwelling unit may be permitted if:
 - (a) it is in combination with any use listed in section 2.1 of this schedule and:
 - (i) it is for a caretaker or other person similarly employed, and

- (ii) such dwelling unit is considered to be essential to the operation of the business or establishment; or
- (b) if it existed as of and was used continuously since October 25, 1988 provided that any additions are limited to the lesser of 10% of the existing floor area or 37 m².
- 2.2.4 Residential unit associated with and forming an integral part of an artist studio, limited to artist studio class B, may be permitted if:
 - (a) the change of use applies to floor area existing as of February 26, 2013; and
 - (b) additions are limited to a maximum of 10% of the existing floor area.
- 2.2.5 Creative products manufacturing is not permitted on the first storey, or on any storey with its floor level within 2 m above finished grade.
- 2.2.6 Farmers' market may be permitted if the Director of Planning considers the appropriateness of the use with respect to compatibility with nearby sites, parking, traffic, noise, hours of operation, size of facility and pedestrian amenity.
- 2.2.7 Wholesaling Class B is permitted as an outright approval use if the floor area does not exceed 1,000 m².
- 2.2.8 Accessory buildings customarily ancillary to any use listed in section **2.1** of this schedule are permitted as an outright approval use if:
 - (a) no accessory building exceeds 3.7 m in height, measured to:
 - (i) the highest point of a flat roof,
 - (ii) the deck line of a mansard roof, or
 - (iii) the mean height between the eaves and the ridge of a gable, hip or gambrel roof,
 - provided that no portion of an accessory building exceeds 4.6 m in building height;
 - (b) all accessory buildings are located:
 - (i) in the rear yard, and
 - (ii) at least 3.1 m from the ultimate centre line of any rear or flanking lane; and
 - (c) the total floor area of an accessory building, measured to the extreme outer limits of the building, does not exceed 10% of the total site area.
- 2.2.9 Accessory uses customarily ancillary to any outright approval use listed in section 2.1 of this schedule, other than accessory retail use in combination with outright approval wholesale uses listed in section 2.1 of this schedule, are permitted if:
 - (a) the total floor area of all accessory uses, except any portion of a lounge use accessory to brewing and distilling located outside the principal building, does not exceed 33.3% of the gross floor area

- of the principal and accessory uses combined, unless the accessory use is permitted as an outright approval use pursuant to section **2.1** of this schedule; and
- (b) the floor area in accessory retail use, other than accessory retail use associated with an artist studio, is separated from the floor area of all other uses, and the other uses are not accessible to the public.
- 2.2.10 Accessory uses customarily ancillary to any conditional approval use listed in section **2.1** of this schedule must comply with the provisions in section **2.2.9** above.
- 2.2.11 Accessory uses customarily ancillary to any use listed in section **2.1** of this schedule that do not comply with section **2.2.9** above, may be permitted as a conditional approval use, except that accessory retail use may only be permitted in combination with manufacturing uses.
- 2.2.12 Any other use that is not specifically listed and defined as a use in **Section 2** of this by-law may be permitted as a conditional approval use if the Director of Planning considers the use to be comparable in nature to the uses listed in section **2.1** of this schedule, having regard to the intent of this schedule.

3 DENSITY, FORM AND PLACEMENT REGULATIONS

This section contains density, form and placement regulations organized by use.

3.1 All Uses

All uses in this district are subject to the following regulations.

3.1.1 Density and Floor Area

- 3.1.1.1 The maximum floor space ratio is 3.00, subject to the following allocations:
 - (a) the maximum floor space ratio is 3.00 for:
 - (i) manufacturing uses,
 - (ii) transportation and storage uses,
 - (iii) utility and communication uses,
 - (iv) wholesale uses
 - (v) service uses limited to: catering establishment, laboratory, laundry or cleaning plant, motor vehicle repair shop, photofinishing or photography laboratory, production or rehearsal studio, repair shop class A, sign painting shop, and work shop, and
 - (vi) cultural and recreational uses, limited to artist studio class B; and
 - (b) the maximum floor space ratio is 1.00 for all other uses combined, except that
 - (i) the Director of Planning may permit additional floor area to a maximum additional floor space ratio of 1.00 if an equal amount of floor area on the ground floor is used for a use listed in section 3.1.1.1(a) above, and
 - (ii) the floor area for a lounge use accessory to brewing or distilling must not exceed:
 - (A) 80 m² for any portion of the lounge use located within the principal building, and
 - (B) 80 m² for any portion of the lounge use located outside the principal building.
- 3.1.1.2 Despite section 3.1.1.1 above, the Director of Planning may increase the permitted floor area by 1 m² per amenity share or per affordable housing share provided to the City at no cost to the City, to a maximum additional floor space ratio of 1.50, if:
 - (a) a minimum of 33.3% of the additional floor area is for uses listed in section 3.1.1.1(a) above; and
 - (b) the Director of Planning considers the intent of this schedule and all applicable Council policies and guidelines.

- 3.1.1.3 Despite section **3.1.1.2** above, the maximum floor space ratio achievable as a result of the provision of amenity shares or affordable housing shares must otherwise comply in all respects with this schedule and this by-law.
- 3.1.1.4 Despite sections **3.1.1.1** and **3.1.1.2** above, the Director of Planning may increase the permitted floor space ratio by an additional floor space ratio of 0.50, if:
 - (a) the greater of a floor space ratio of 0.20 or 185 m² of contiguous floor area is provided for artist studio class B;
 - (b) the artist studio class B is preserved in the public domain by way of a registered agreement and operated by the City or its delegates; and
 - (c) the Director of Planning considers the intent of this schedule, all applicable Council policies and guidelines, and the submission of any advisory group, property owner or tenant.

3.1.2 Building Form and Placement

| | Regulations | I-1 |
|---------|---|--------------|
| 3.1.2.1 | Maximum building height | 30.5 m |
| 3.1.2.2 | Minimum front yard depth for: | |
| | (a) buildings with a front yard on Quebec Street or Yukon Street | 1.5 m |
| | (b) all other buildings | 0.65 m |
| 3.1.2.3 | Minimum side yard width for: | |
| | (a) buildings with a side yard on Quebec Street or Yukon Street | 1.5 m |
| | (b) buildings with a side yard that adjoins a site located in an R district, without the intervention of a lane | 1.5 m |
| | (c) all other buildings | not required |
| 3.1.2.4 | Minimum rear yard depth | 3.1 m |

Front Yard

3.1.2.5 The Director of Planning may decrease the minimum front yard depth if the Director of Planning considers the intent of this schedule and all applicable Council policies and guidelines.

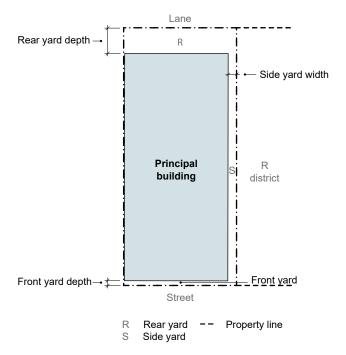
Side Yard

- 3.1.2.6 Despite the minimum side yard width in section 3.1.2.3(c) above, where a side yard is provided, although not required, the minimum side yard width is 0.9 m.
- 3.1.2.7 The Director of Planning may decrease the minimum side yard width if the Director of Planning considers the intent of this schedule and all applicable Council policies and guidelines.

Rear Yard

- 3.1.2.8 Despite the minimum rear yard depth in section 3.1.2.4 above, where the rear of the site abuts a lane, the required minimum rear yard depth will be decreased by the distance between the rear property line and the ultimate centre line of the lane.
- 3.1.2.9 The Director of Planning may waive the requirement to provide a rear yard if the Director of Planning is satisfied that the site is located within an area where rear access to the site and adjacent sites is not likely to be required.

Diagram: Building placement for principal building



4 GENERAL REGULATIONS

All uses in this district are subject to the following regulations.

4.1 Amenity Shares and Affordable Housing Shares

- 4.1.1 For the purposes of this schedule, amenity has the meaning set out in **Schedule F: Affordable Housing** and **Amenity Share Cost Schedule** of this by-law.
- 4.1.2 For the purposes of this schedule, the cost of an amenity share or affordable housing share is the amount specified per m² in **Schedule F: Affordable Housing and Amenity Share Cost Schedule** of this by-law for the I-1 zoning district.

4.2 Computation of Floor Area

- 4.2.1 Computation of floor area must include all floors of all buildings including accessory buildings, both above and below ground level, measured to the extreme outer limits of the building.
- 4.2.2 Computation of floor area must exclude:
 - (a) balconies and decks, and any other appurtenances that the Director of Planning considers similar to the foregoing, provided that the total area of these exclusions does not exceed 12% of the permitted floor area;
 - (b) patios and roof decks, if the Director of Planning considers the impact on privacy and overlook;
 - (c) where floors are used for off-street parking and loading, the taking on or discharging of passengers, bicycle storage, heating and mechanical equipment, or uses that the Director of Planning considers similar to the foregoing, those floors or portions thereof, which are located:
 - (i) at or below base surface, provided that the maximum exclusion for a parking space does not exceed 7.3 m in length, or
 - (ii) above base surface and where developed as off-street parking are contained in an accessory building located in the rear yard, provided that the maximum exclusion for a parking space does not exceed 7.3 m in length;
 - (d) amenity areas, including child day care facilities, recreation facilities and meeting rooms accessory to a dwelling use to a maximum floor area of 10% of the total permitted floor area; and
 - (e) storage area associated with an artist studio class B where the area is provided below the base surface, to a maximum exclusion of 20 m² for each artist studio class B.

4.3 Yards: Projections

4.3.1 No portion of underground parking is permitted to project into any required yard except for an access ramp, except that the Director of Planning may vary this requirement if the Director of Planning considers the intent of this schedule and all applicable Council policies and guidelines.

I-1A

District Schedule

1 INTENT AND OVERVIEW

1.1 Intent

The primary intent of this schedule is to permit light industrial uses, including those with a significant amount of research and development activity, that are generally compatible with one another and with adjoining residential or commercial districts. Complementary commercial uses, including office and retail, with a particular focus on digital entertainment and information communication technology use, are also permitted, subject to the limitations in this schedule.

1.2 Overview

The table below provides an overview of outright and conditional approval uses in the I-1A district, categorized by the minimum site area required, where applicable. Applicable density, form and placement regulations in section 3 of this schedule are cross-referenced in the third column.

| Minimum Site Area | Use | Density, Form and Placement Regulations |
|----------------------|--|---|
| | All uses in section 2.1 of this schedule | 3.1 |

2 USE REGULATIONS

2.1 Outright and Conditional Approval Uses

All outright and conditional approval uses are subject to all other provisions of this by-law, including **Section 2**, **Section 10** and **Section 11**, and compliance with the regulations of this schedule including section **2.2**.

The uses identified in the table below as outright approval uses are permitted in this district and will be issued a permit.

The uses identified in the table below as conditional approval uses may be approved in this district by the Director of Planning or Development Permit Board, with or without conditions, if the Director of Planning or Development Permit Board considers:

- (a) the intent of this schedule and all applicable Council policies and guidelines; and
- (b) the submission of any advisory group, property owner or tenant.

Uses are listed under their general land use category. Applicable use-specific regulations in section 2.2 of this schedule are cross-referenced in the third column. Cross-references to applicable use-specific regulations are provided for information purposes only and do not form part of this by-law.

| Use | Approval | Use-Specific Regulations |
|---|-------------|-----------------------------|
| Agricultural Uses | | |
| Urban Farm - Class B | Conditional | 2.2.1 |
| Cultural and Recreational Uses | | |
| Artist Studio - Class A | Outright | 2.2.2 |
| Artist Studio - Class B | Conditional | 2.2.1 |
| Arts and Culture Event | Outright | 2.2.2 |
| Club | Outright | 2.2.2 |
| Theatre | Conditional | 2.2.1 |
| Dwelling Uses | | |
| Dwelling Unit | Conditional | 2.2.1, 2.2.3 |
| Residential Unit associated with and forming an integral part of an Artist Studio, limited to Artist Studio - Class B | Conditional | 2.2.1, 2.2.4 |
| Institutional Uses | | |
| Ambulance Station | Conditional | 2.2.1 |
| Child Day Care Facility | Conditional | 2.2.1 |
| Church | Outright | 2.2.2 |
| Public Authority Use | Conditional | 2.2.1 |
| Social Service Centre | Conditional | 2.2.1 |
| Manufacturing Uses | | |
| Bakery Products Manufacturing | Outright | 2.2.2 |
| Batteries Manufacturing | Outright | 2.2.2 |
| Brewing or Distilling | Conditional | 2.2.1 |
| Chemicals or Chemical Products Manufacturing - Class A | Conditional | 2.2.1 |
| Chemicals or Chemical Products Manufacturing - Class B | Outright | 2.2.2 |
| Clothing Manufacturing | Outright | 2.2.2 |
| Dairy Products Manufacturing | Outright | 2.2.2 |
| Electrical Products or Appliances Manufacturing | Outright | 2.2.2 |
| Food or Beverage Products Manufacturing - Class A | Conditional | 2.2.1 |
| Food or Beverage Products Manufacturing - Class B | Outright | 2.2.2 |

| Use | Approval | Use-Specific Regulations |
|---|-------------|--------------------------|
| Furniture or Fixtures Manufacturing | Outright | 2.2.2 |
| Ice Manufacturing | Outright | 2.2.2 |
| Information Communication Technology Manufacturing | Outright | 2.2.2 |
| Jewellery Manufacturing | Outright | 2.2.2 |
| Leather Products Manufacturing | Outright | 2.2.2 |
| Linoleum or Coated Fabrics Manufacturing | Conditional | 2.2.1 |
| Machinery or Equipment Manufacturing | Conditional | 2.2.1 |
| Metal Products Manufacturing - Class B | Conditional | 2.2.1 |
| Miscellaneous Products Manufacturing - Class A | Conditional | 2.2.1 |
| Miscellaneous Products Manufacturing - Class B | Outright | 2.2.2 |
| Motor Vehicle Parts Manufacturing | Conditional | 2.2.1 |
| Non-Metallic Mineral Products Manufacturing - Class A | Conditional | 2.2.1 |
| Non-Metallic Mineral Products Manufacturing - Class B | Outright | 2.2.2 |
| Paper Products Manufacturing | Outright | 2.2.2 |
| Plastic Products Manufacturing | Outright | 2.2.2 |
| Printing or Publishing | Outright | 2.2.2 |
| Rubber Manufacturing | Conditional | 2.2.1 |
| Rubber Products Manufacturing | Outright | 2.2.2 |
| Shoes or Boots Manufacturing | Outright | 2.2.2 |
| Textiles or Knit Goods Manufacturing | Conditional | 2.2.1 |
| Tobacco Products Manufacturing | Outright | 2.2.2 |
| Transportation Equipment Manufacturing | Conditional | 2.2.1 |
| Vegetable Oil Manufacturing | Conditional | 2.2.1 |
| Wood Products Manufacturing - Class B | Outright | 2.2.2 |
| Office Uses | | |
| General Office | Conditional | 2.2.1 |
| Health Enhancement Centre | Conditional | 2.2.1 |
| Parking Uses | | |
| Parking Uses | Conditional | 2.2.1 |
| Retail Uses | | |
| Farmers' Market | Conditional | 2.2.1, 2.2.5 |
| Gasoline Station - Full Serve | Outright | 2.2.2 |
| Public Bike Share | Conditional | 2.2.1 |

| Use | Approval | Use-Specific Regulations |
|--|-------------|-----------------------------|
| Vehicle Dealer | Conditional | 2.2.1 |
| Service Uses | | |
| Animal Clinic | Outright | 2.2.2 |
| Auction Hall | Conditional | 2.2.1 |
| Barber Shop or Beauty Salon | Conditional | 2.2.1 |
| Catering Establishment | Outright | 2.2.2 |
| Laboratory | Outright | 2.2.2 |
| Laundromat or Dry Cleaning Establishment | Conditional | 2.2.1 |
| Laundry or Cleaning Plant | Outright | 2.2.2 |
| Motor Vehicle Repair Shop | Outright | 2.2.2 |
| Motor Vehicle Wash | Outright | 2.2.2 |
| Neighbourhood Public House | Conditional | 2.2.1 |
| Photofinishing or Photography Laboratory | Outright | 2.2.2 |
| Photofinishing or Photography Studio | Conditional | 2.2.1 |
| Print Shop | Conditional | 2.2.1 |
| Production or Rehearsal Studio | Outright | 2.2.2 |
| Repair Shop - Class A | Outright | 2.2.2 |
| Repair Shop - Class B | Conditional | 2.2.1 |
| Restaurant - Class 1 | Conditional | 2.2.1 |
| Restaurant - Class 2 | Conditional | 2.2.1 |
| School - Arts or Self-Improvement | Conditional | 2.2.1 |
| School - Business | Conditional | 2.2.1 |
| School - Vocational or Trade | Outright | 2.2.2 |
| Sign Painting Shop | Outright | 2.2.2 |
| Work Shop | Outright | 2.2.2 |
| Transportation and Storage Uses | | |
| Aircraft Landing Place | Conditional | 2.2.1 |
| Cold Storage Plant | Outright | 2.2.2 |
| Packaging Plant | Outright | 2.2.2 |
| Storage Warehouse | Outright | 2.2.2 |
| Storage Yard | Conditional | 2.2.1 |
| Taxicab or Limousine Station | Conditional | 2.2.1 |
| Truck Terminal or Courier Depot | Conditional | 2.2.1 |
| Weighing or Inspection Station | Conditional | 2.2.1 |

| Use | Approval | Use-Specific Regulations |
|--|-------------|-----------------------------|
| Works Yard | Conditional | 2.2.1 |
| Utility and Communication Uses | | |
| Public Utility | Conditional | 2.2.1 |
| Radiocommunication Station | Outright | 2.2.2 |
| Recycling Depot | Conditional | 2.2.1 |
| Wholesale Uses | | |
| Cardlock Fuel Station | Conditional | 2.2.1 |
| Lumber and Building Materials Establishment | Outright | 2.2.2 |
| Wholesaling - Class A | Outright | 2.2.2 |
| Wholesaling - Class B | Outright | 2.2.2, 2.2.6 |
| Wholesaling - Class B, not permitted as an outright approval use | Conditional | 2.2.1 |
| uncategorized | | |
| Accessory Buildings, customarily ancillary to any use listed in this section 2.1 | Outright | 2.2.2, 2.2.7 |
| Accessory Buildings, customarily ancillary to any use listed in this section 2.1 and not permitted as an outright approval use | Conditional | 2.2.1 |
| Accessory Uses, customarily ancillary to any outright approval use listed in this section 2.1, other than accessory retail use in combination with outright approval wholesale uses listed in this section 2.1 | Outright | 2.2.2, 2.2.8 |
| Accessory Uses, customarily ancillary to any conditional approval use listed in this section 2.1 | Conditional | 2.2.1, 2.2.9 |
| Accessory Uses, customarily ancillary to any use listed in this section 2.1 and not permitted as an outright approval use or otherwise permitted as a conditional approval use | Conditional | 2.2.1, 2.2.10 |
| Any other use that is not specifically listed and defined as a use in Section 2 of this by-law | Conditional | 2.2.1, 2.2.11 |
| Any other use that is not specifically listed in this section 2.1 but that was a legally conforming use existing as of October 25, 1988 | Conditional | 2.2.1 |
| Any outright approval use listed in this section 2.1 that does not comply with section 2.2.2 of this schedule | Conditional | 2.2.1 |

2.2 Use-Specific Regulations

- 2.2.1 Conditional approval uses listed in section **2.1** of this schedule:
 - (a) except for cardlock fuel station, vehicle dealer, transportation and storage uses, and outdoor eating area in combination with a neighbourhood public house or restaurant, must be carried on wholly

within a completely enclosed building unless appropriate measures are taken, to the satisfaction of the Director of Planning, to eliminate any dangerous, injurious, noxious or otherwise objectionable impact that could adversely affect the surrounding area and adjoining non-industrial districts and, in the case of outdoor eating area, subject to any conditions that the Director of Planning considers necessary, having regard to the area and location of the eating area with respect to adjoining sites, the hours of operation and the intent of this schedule;

- (b) must not involve the bulk storage, pending ultimate distribution off-site, of: compressed gas, petroleum, coal tar products or derivatives, except for a cardlock fuel station; explosives, fireworks, ammunition, matches, or flares; radioactive material; or rags or cotton waste;
- (c) may involve the storage of the following only if they are wholly within a completely enclosed building: fish, fish oil or meal, animal oil or fat, or vegetable oil; fungicides, herbicides or pesticides; grain, hops or sugar; paint, varnish, oil shellac or turpentine; scrap; or toxic or corrosive chemicals or acids; and
- (d) may involve the storage of goods or materials only if they are wholly within a completely enclosed building unless the yard or portion of the yard containing the goods or materials is enclosed by a suitable fence or wall restricting public access.
- 2.2.2 Outright approval uses listed in section 2.1:
 - (a) except for arts and culture event, gasoline station full serve, lumber and building materials establishment, and outdoor eating area in combination with a club, must be carried on wholly within a completely enclosed building, except for heating and mechanical equipment, off-street parking and loading, or other facilities or equipment that the Director of Planning considers similar to the foregoing and, in the case of outdoor eating area, subject to any conditions that the Director of Planning considers necessary, having regard to the area and location of the eating area with respect to adjoining sites, the hours of operation and the intent of this schedule; and
 - (b) must not involve the bulk storage, pending ultimate distribution off-site, of: compressed gas, petroleum, coal tar products or derivatives, except for a gasoline station full serve; explosives, fireworks, ammunition, matches, or flares; radioactive material; or rags or cotton waste.
- 2.2.3 Dwelling unit may be permitted in combination with any use listed in section 2.1 of this schedule if:
 - (a) it is for a caretaker or other person similarly employed; and
 - (b) such dwelling unit is considered to be essential to the operation of the business or establishment.
- 2.2.4 Residential unit associated with and forming an integral part of an artist studio, limited to artist studio class B, may be permitted if:
 - (a) the change of use applies to floor area existing as of May 2, 2017; and
 - (b) additions are limited to a maximum of 10% of the existing floor area.

- 2.2.5 Farmers' market may be permitted if the Director of Planning considers the appropriateness of the use with respect to compatibility with nearby sites, parking, traffic, noise, hours of operation, size of facility and pedestrian amenity.
- 2.2.6 Wholesaling class B is permitted as an outright approval use if the floor area does not exceed 1,000 m².
- 2.2.7 Accessory buildings customarily ancillary to any use listed in section **2.1** of this schedule are permitted as an outright approval use if:
 - (a) no accessory building exceeds 3.7 m in height, measured to:
 - (i) the highest point of a flat roof,
 - (ii) the deck line of a mansard roof, or
 - (iii) the mean height between the eaves and the ridge of a gable, hip or gambrel roof,
 - provided that no portion of an accessory building exceeds 4.6 m in building height;
 - (b) all accessory buildings are located:
 - (i) in the rear yard, and
 - (ii) at least 3.1 m from the ultimate centre line of any rear or flanking lane; and
 - (c) the total floor area of an accessory building, measured to the extreme outer limits of the building, does not exceed 10% of the total site area.
- 2.2.8 Accessory uses customarily ancillary to any outright approval use listed in section 2.1 of this schedule, other than accessory retail use in combination with outright approval wholesale uses listed in section 2.1 of this schedule, are permitted if:
 - (a) the total floor area of all accessory uses, except any portion of a lounge use accessory to brewing and distilling located outside the principal building, does not exceed 33.3% of the gross floor area of the principal and accessory uses combined, unless the accessory use is permitted as an outright approval use pursuant to section 2.1 of this schedule; and
 - (b) the floor area in accessory retail use, other than accessory retail use associated with an artist studio, is separated from the floor area of all other uses, and the other uses are not accessible to the public.
- 2.2.9 Accessory uses customarily ancillary to any conditional approval use listed in section **2.1** of this schedule must comply with the provisions of section **2.2.8** above.
- 2.2.10 Accessory uses customarily ancillary to any use listed in section **2.1** of this schedule that do not comply with section **2.2.8** above, may be permitted as a conditional approval use, except that accessory retail use may only be permitted in combination with manufacturing uses.
- 2.2.11 Any other use that is not specifically listed and defined as a use in **Section 2** of this by-law may be permitted as a conditional approval use if the Director of Planning considers the use to be comparable in nature to the uses listed in section **2.1** of this schedule, having regard to the intent of this schedule.

3 DENSITY, FORM AND PLACEMENT REGULATIONS

This section contains density, form and placement regulations organized by use.

3.1 All Uses

All uses in this district are subject to the following regulations.

3.1.1 Density and Floor Area

- 3.1.1.1 The maximum floor space ratio is 3.00, subject to the following allocations:
 - (a) the maximum floor space ratio is 3.00 for:
 - (i) manufacturing uses,
 - (ii) transportation and storage uses,
 - (iii) utility and communication uses,
 - (iv) wholesale uses.
 - (v) service uses limited to: catering establishment, laboratory, laundry or cleaning plant, motor vehicle repair shop, photofinishing or photography laboratory, production or rehearsal studio, repair shop class A, sign painting shop, and work shop, and
 - (vi) cultural and recreational uses, limited to artist studio class B; and
 - (b) the maximum floor space ratio is 1.00 for all other uses combined, except that:
 - (i) the Director of Planning may permit additional floor area to a maximum additional floor space ratio of 1.00 if an equal amount of floor area on the ground floor is used for a use listed in section 3.1.1.1(a) above, and
 - (ii) the floor area for a lounge use accessory to brewing or distilling must not exceed:
 - (A) 80 m² for any portion of the lounge use located within the principal building, and
 - (B) 80 m² for any portion of the lounge use located outside the principal building.
- 3.1.1.2 Despite section 3.1.1.1 above, the Director of Planning may increase the permitted floor area by 1 m² per amenity share or per affordable housing share provided to the City at no cost to the City, to a maximum additional floor space ratio of 2.00, for:
 - (a) uses listed in section 3.1.1.1(a) or above; and
 - (b) digital entertainment and information communication technology,

if the Director of Planning considers the intent of this schedule and all applicable Council policies and guidelines.

3.1.1.3 Despite section **3.1.1.2** above, the maximum floor space ratio achievable as a result of the provision of amenity shares or affordable housing shares must otherwise comply in all respects with this schedule and this by-law.

3.1.2 Building Form and Placement

| | Regulations | I-1A |
|---------|--|--|
| 3.1.2.1 | Maximum building height | 33.5 m |
| 3.1.2.2 | Minimum building setbacks: | |
| | (a) from the property line adjacent to Quebec Street | 1.50 m |
| | (b) from the property line adjacent to 3rd Avenue | 0.65 m |
| | (c) from the property line adjacent to 4th Avenue | 0.65 m |
| | (d) from the property line adjacent to 5th Avenue | 0.65 m |
| | (e) from the property line adjacent to the north-south lane, running between 2nd Avenue and 5th Avenue | 3.00 m |
| | (f) from any property line adjacent to an east-west lane | 0.60 m |
| | (g) for properties on the south side of 2nd Avenue | 31.70 m measured from the property line adjacent to the north side of the dedicated street |

Building Height and Floor-to-Floor Height

- 3.1.2.3 The floor-to-floor height of the first floor of a building must measure at least 5.35 m, except for buildings existing as of May 2, 2017.
- 3.1.2.4 Despite the maximum building height in section **3.1.2.1** above, the height of a building must not exceed 18.3 m for:
 - (a) a depth of 6.1 m, measured from a property line adjacent to Quebec Street;
 - (b) a depth of 4.5 m, measured from a property line adjacent to 2nd Avenue, 3rd Avenue, 4th Avenue or 5th Avenue; and
 - (c) a depth of 9.1 m measured from the property line adjacent to the north-south

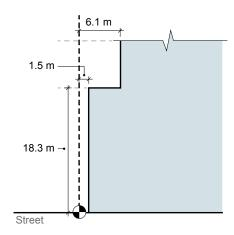
lane running between 2nd Avenue and 5th Avenue.

- 3.1.2.5 Despite the maximum building height in section 3.1.2.1 above, the floor area of any storey located above 18.3 m in height must not exceed 65% of the floor area of the largest storey at or below 18.3 m.
- 3.1.2.6 The Director of Planning may vary the height requirements as follows:
 - (a) a building existing as of May 2, 2017, may have a maximum building height of 35.0 m; and
 - (b) any floor above 18.3 m may be permitted to extend into the required upper floor setback as follows:
 - (i) on Quebec Street, the width of the building may extend up to 3.0 m into the required 6.1 m upper floor setback for up to 33.3% of the width of a building fronting the street, and
 - (ii) on 2nd Avenue, 3rd Avenue, 4th Avenue and 5th Avenue, the 4.5 m upper floor setback may be reduced for up to 33.3% of the width of a building fronting the street,

except that:

- (iii) the floor area of any storey located above 18.3 m in height must not exceed 80% of the floor area of the largest permitted storey located at or below 18.3 m, and
- (iv) the building must not encroach into the ground floor setbacks required in section 3.1.2.2 above.

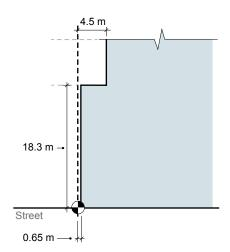
Diagram: Building height limit along Quebec street



Property line

---- Maximum building height

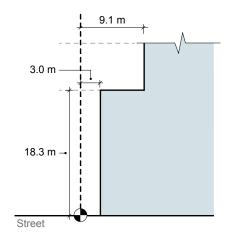
Diagram: Building height limit along 3rd Avenue, 4th Avenue and 5th Avenues



Property line
Maximum building height

3.1.2.7 Despite the minimum building setbacks in section **3.1.2.2** above, no setbacks are required for buildings existing as of May 2, 2017.

Diagram: Building height limit at north-south lane between 2nd Avenue and 5th Avenue



Property line
Maximum building height

4 GENERAL REGULATIONS

All uses in this district are subject to the following regulations.

4.1 Amenity Shares and Affordable Housing Shares

- 4.1.1 For the purposes of this schedule, amenity has the meaning set out in **Schedule F: Affordable Housing Share and Amenity Share Cost Schedule** of this by-law.
- 4.1.2 For the purposes of this schedule, the cost of an amenity share or affordable housing share is the amount specified per m² in **Schedule F: Affordable Housing and Amenity Share Cost Schedule** of this by-law for the I-1A zoning district.

4.2 Computation of Floor Area

- 4.2.1 Computation of floor area must include all floors of all buildings including accessory buildings, both above and below ground level, measured to the extreme outer limits of the building.
- 4.2.2 Computation of floor area must exclude:
 - (a) balconies and decks, and any other appurtenances that the Director of Planning considers similar to the foregoing, provided that the total area of these exclusions does not exceed 12% of the permitted floor area:
 - (b) patios and roof decks, if the Director of Planning considers the impact on privacy and overlook;
 - (c) where floors are used for off-street parking and loading, the taking on or discharging of passengers, bicycle storage, heating and mechanical equipment, or uses that the Director of Planning considers similar to the foregoing, those floors or portions thereof, which are located:
 - (i) at or below base surface, provided that the maximum exclusion for a parking space does not exceed 7.3 m in length, or
 - (ii) above base surface and where developed as off-street parking are contained in an accessory building located in the rear yard, provided that the maximum exclusion for a parking space does not exceed 7.3 m in length; and
 - (d) storage area associated with an artist studio class B where the area is provided below the base surface, to a maximum exclusion of 20 m² for each artist studio class B.
- 4.2.3 The Director of Planning may vary the computation of floor area exclusions in section **4.2.2** above for accessory amenity areas, including child day care facilities and recreation facilities, to a maximum of 10% of the total permitted floor area.

I-1B

District Schedule

1 INTENT AND OVERVIEW

1.1 Intent

The primary intent of this schedule is to permit light industrial uses, including those with a significant amount of research and development activity, that are generally compatible with one another and with adjoining residential or commercial districts. Complementary commercial uses, including office and retail, with a particular focus on digital entertainment and information communication technology use, are also permitted, subject to the limitations in this schedule.

1.2 Overview

The table below provides an overview of outright and conditional approval uses in the I-1B district, categorized by the minimum site area required, where applicable. Applicable density, form and placement regulations in section 3 of this schedule are cross-referenced in the third column.

| Minimum Site Area | Use | Density, Form and Placement Regulations |
|----------------------|--|---|
| | All uses in section 2.1 of this schedule | 3.1 |

2 USE REGULATIONS

2.1 Outright and Conditional Approval Uses

All outright and conditional approval uses are subject to all other provisions of this by-law, including **Section 2**, **Section 10** and **Section 11**, and compliance with the regulations of this schedule including section **2.2**.

The uses identified in the table below as outright approval uses are permitted in this district and will be issued a permit.

The uses identified in the table below as conditional approval uses may be approved in this district by the Director of Planning or Development Permit Board, with or without conditions, if the Director of Planning or Development Permit Board considers:

- (a) the intent of this schedule and all applicable Council policies and guidelines; and
- (b) the submission of any advisory group, property owner or tenant.

Uses are listed under their general land use category. Applicable use-specific regulations in section 2.2 of this schedule are cross-referenced in the third column. Cross-references to applicable use-specific regulations are provided for information purposes only and do not form part of this by-law.

| Use | Approval | Use-Specific Regulations |
|---|-------------|--------------------------|
| Agricultural Uses | | |
| Urban Farm - Class B | Conditional | 2.2.1 |
| Cultural and Recreational Uses | | |
| Artist Studio - Class A | Outright | 2.2.2 |
| Artist Studio - Class B | Conditional | 2.2.1 |
| Arts and Culture Event | Outright | 2.2.2 |
| Club | Outright | 2.2.2 |
| Theatre | Conditional | 2.2.1 |
| Dwelling Uses | | |
| Dwelling Unit | Conditional | 2.2.1, 2.2.3 |
| Residential Unit associated with and forming an integral part of an Artist Studio, limited to Artist Studio - Class B | Conditional | 2.2.1, 2.2.4 |
| Institutional Uses | | |
| Ambulance Station | Conditional | 2.2.1 |
| Child Day Care Facility | Conditional | 2.2.1 |
| Church | Outright | 2.2.2 |
| Public Authority Use | Conditional | 2.2.1 |
| Social Service Centre | Conditional | 2.2.1 |
| Manufacturing Uses | | |
| Bakery Products Manufacturing | Outright | 2.2.2 |
| Batteries Manufacturing | Outright | 2.2.2 |
| Brewing or Distilling | Conditional | 2.2.1 |
| Chemicals or Chemical Products Manufacturing - Class A | Conditional | 2.2.1 |
| Chemicals or Chemical Products Manufacturing - Class B | Outright | 2.2.2 |
| Clothing Manufacturing | Outright | 2.2.2 |
| Dairy Products Manufacturing | Outright | 2.2.2 |
| Electrical Products or Appliances Manufacturing | Outright | 2.2.2 |
| Food or Beverage Products Manufacturing - Class A | Conditional | 2.2.1 |
| Food or Beverage Products Manufacturing - Class B | Outright | 2.2.2 |

| Use | Approval | Use-Specific Regulations |
|---|-------------|--------------------------|
| Furniture or Fixtures Manufacturing | Outright | 2.2.2 |
| Ice Manufacturing | Outright | 2.2.2 |
| Information Communication Technology Manufacturing | Outright | 2.2.2 |
| Jewellery Manufacturing | Outright | 2.2.2 |
| Leather Products Manufacturing | Outright | 2.2.2 |
| Linoleum or Coated Fabrics Manufacturing | Conditional | 2.2.1 |
| Machinery or Equipment Manufacturing | Conditional | 2.2.1 |
| Metal Products Manufacturing - Class B | Conditional | 2.2.1 |
| Miscellaneous Products Manufacturing - Class A | Conditional | 2.2.1 |
| Miscellaneous Products Manufacturing - Class B | Outright | 2.2.2 |
| Motor Vehicle Parts Manufacturing | Conditional | 2.2.1 |
| Non-Metallic Mineral Products Manufacturing - Class A | Conditional | 2.2.1 |
| Non-Metallic Mineral Products Manufacturing - Class B | Outright | 2.2.2 |
| Paper Products Manufacturing | Outright | 2.2.2 |
| Plastic Products Manufacturing | Outright | 2.2.2 |
| Printing or Publishing | Outright | 2.2.2 |
| Rubber Manufacturing | Conditional | 2.2.1 |
| Rubber Products Manufacturing | Outright | 2.2.2 |
| Shoes or Boots Manufacturing | Outright | 2.2.2 |
| Textiles or Knit Goods Manufacturing | Conditional | 2.2.1 |
| Tobacco Products Manufacturing | Outright | 2.2.2 |
| Transportation Equipment Manufacturing | Conditional | 2.2.1 |
| Vegetable Oil Manufacturing | Conditional | 2.2.1 |
| Wood Products Manufacturing - Class B | Outright | 2.2.2 |
| Office Uses | | |
| General Office | Conditional | 2.2.1 |
| Health Enhancement Centre | Conditional | 2.2.1 |
| Parking Uses | | |
| Parking Uses | Conditional | 2.2.1 |
| Retail Uses | | |
| Farmers' Market | Conditional | 2.2.1, 2.2.5 |
| Gasoline Station - Full Serve | Outright | 2.2.2 |
| Public Bike Share | Conditional | 2.2.1 |

| Use | Approval | Use-Specific Regulations |
|--|-------------|--------------------------|
| Vehicle Dealer | Conditional | 2.2.1 |
| Service Uses | | |
| Animal Clinic | Outright | 2.2.2 |
| Auction Hall | Conditional | 2.2.1 |
| Barber Shop or Beauty Salon | Conditional | 2.2.1 |
| Catering Establishment | Outright | 2.2.2 |
| Laboratory | Outright | 2.2.2 |
| Laundromat or Dry Cleaning Establishment | Conditional | 2.2.1 |
| Laundry or Cleaning Plant | Outright | 2.2.2 |
| Motor Vehicle Repair Shop | Outright | 2.2.2 |
| Motor Vehicle Wash | Outright | 2.2.2 |
| Neighbourhood Public House | Conditional | 2.2.1 |
| Photofinishing or Photography Laboratory | Outright | 2.2.2 |
| Photofinishing or Photography Studio | Conditional | 2.2.1 |
| Print Shop | Conditional | 2.2.1 |
| Production or Rehearsal Studio | Outright | 2.2.2 |
| Repair Shop - Class A | Outright | 2.2.2 |
| Repair Shop - Class B | Conditional | 2.2.1 |
| Restaurant - Class 1 | Conditional | 2.2.1 |
| Restaurant - Class 2 | Conditional | 2.2.1 |
| School - Arts or Self-Improvement | Conditional | 2.2.1 |
| School - Business | Conditional | 2.2.1 |
| School - Vocational or Trade | Outright | 2.2.2 |
| Sign Painting Shop | Outright | 2.2.2 |
| Work Shop | Outright | 2.2.2 |
| Transportation and Storage Uses | | |
| Aircraft Landing Place | Conditional | 2.2.1 |
| Cold Storage Plant | Outright | 2.2.2 |
| Packaging Plant | Outright | 2.2.2 |
| Storage Warehouse | Outright | 2.2.2 |
| Storage Yard | Conditional | 2.2.1 |
| Taxicab or Limousine Station | Conditional | 2.2.1 |
| Truck Terminal or Courier Depot | Conditional | 2.2.1 |
| Weighing or Inspection Station | Conditional | 2.2.1 |

| Use | Approval | Use-Specific Regulations |
|--|-------------|-----------------------------|
| Works Yard | Conditional | 2.2.1 |
| Utility and Communication Uses | | |
| Public Utility | Conditional | 2.2.1 |
| Radiocommunication Station | Outright | 2.2.2 |
| Recycling Depot | Conditional | 2.2.1 |
| Wholesale Uses | | |
| Cardlock Fuel Station | Conditional | 2.2.1 |
| Lumber and Building Materials Establishment | Outright | 2.2.2 |
| Wholesaling - Class A | Outright | 2.2.2 |
| Wholesaling - Class B | Outright | 2.2.2 |
| Wholesaling - Class B, not permitted as an outright approval use | Conditional | 2.2.1 |
| uncategorized | | |
| Accessory Buildings, customarily ancillary to any use listed in this section 2.1 | Outright | 2.2.2, 2.2.7 |
| Accessory Buildings, customarily ancillary to any use listed in this section 2.1 and not permitted as an outright approval use | Conditional | 2.2.1 |
| Accessory Uses, customarily ancillary to any outright approval use listed in this section 2.1, other than accessory retail use in combination with outright approval wholesale uses listed in this section 2.1 | Outright | 2.2.2, 2.2.8 |
| Accessory Uses, customarily ancillary to any conditional approval use listed in this section 2.1 | Conditional | 2.2.1, 2.2.9 |
| Accessory Uses, customarily ancillary to any use listed in this section 2.1 and not permitted as an outright approval use or otherwise permitted as a conditional approval use | Conditional | 2.2.1, 2.2.10 |
| Any other use that is not specifically listed and defined as a use in Section 2 of this by-law | Conditional | 2.2.1, 2.2.11 |
| Any other use that is not specifically listed in this section 2.1 but that was a legally conforming use existing as of October 25, 1988 | Conditional | 2.2.1 |
| Any outright approval use listed in this section 2.1 that does not comply with section 2.2.2 of this schedule | Conditional | 2.2.1 |

2.2 Use-Specific Regulations

- 2.2.1 Conditional approval uses listed in section **2.1** of this schedule:
 - (a) except for cardlock fuel station, vehicle dealer, transportation and storage uses, and outdoor eating area in combination with a neighbourhood public house or restaurant, must be carried on wholly

within a completely enclosed building unless appropriate measures are taken, to the satisfaction of the Director of Planning, to eliminate any dangerous, injurious, noxious or otherwise objectionable impact that could adversely affect the surrounding area and adjoining non-industrial districts and, in the case of outdoor eating area, subject to any conditions that the Director of Planning considers necessary, having regard to the area and location of the eating area with respect to adjoining sites, the hours of operation and the intent of this schedule;

- (b) must not involve the bulk storage, pending ultimate distribution off-site, of: compressed gas, petroleum, coal tar products or derivatives, except for a cardlock fuel station; explosives, fireworks, ammunition, matches, or flares; radioactive material; or rags or cotton waste;
- (c) may involve the storage of the following only if they are wholly within a completely enclosed building: fish, fish oil or meal, animal oil or fat, or vegetable oil; fungicides, herbicides or pesticides; grain, hops or sugar; paint, varnish, oil shellac or turpentine; scrap; or toxic or corrosive chemicals or acids; and
- (d) may involve the storage of goods or materials only if they are wholly within a completely enclosed building unless the yard or portion of the yard containing the goods or materials is enclosed by a suitable fence or wall restricting public access.
- 2.2.2 Outright approval uses listed in section **2.1** of this schedule:
 - (a) except for arts and culture event, gasoline station full serve, lumber and building materials establishment, and outdoor eating area in combination with a club, must be carried on wholly within a completely enclosed building, except for heating and mechanical equipment, off-street parking and loading, or other facilities or equipment that the Director of Planning considers similar to the foregoing and, in the case of outdoor eating area, subject to any conditions that the Director of Planning considers necessary, having regard to the area and location of the eating area with respect to adjoining sites, the hours of operation and the intent of this schedule; and
 - (b) must not involve the bulk storage, pending ultimate distribution off-site, of: compressed gas, petroleum, coal tar products or derivatives, except for gasoline station full serve; explosives, fireworks, ammunition, matches, or flares; radioactive material; or rags or cotton waste.
- 2.2.3 Dwelling unit may be permitted in combination with any use listed in section 2.1 of this schedule if:
 - (a) it is for a caretaker or other person similarly employed; and
 - (b) such dwelling unit is considered to be essential to the operation of the business or establishment.
- 2.2.4 Residential unit associated with and forming an integral part of an artist studio, limited to artist studio class B, may be permitted if:
 - (a) the change of use applies to floor area existing as of May 2, 2017; and
 - (b) additions are limited to a maximum of 10% of the existing floor area.

- 2.2.5 Farmers' market may be permitted if the Director of Planning considers the appropriateness of the use with respect to compatibility with nearby sites, parking, traffic, noise, hours of operation, size of facility and pedestrian amenity.
- 2.2.6 Wholesaling class B is permitted as an outright approval use if the floor area does not exceed 1,000 m².
- 2.2.7 Accessory buildings customarily ancillary to any use listed in section **2.1** of this schedule are permitted as an outright approval use if:
 - (a) no accessory building exceeds 3.7 m in height, measured to:
 - (i) the highest point of a flat roof,
 - (ii) the deck line of a mansard roof, or
 - (iii) the mean height between the eaves and the ridge of a gable, hip or gambrel roof,
 - provided that no portion of an accessory building exceeds 4.6 m in building height;
 - (b) all accessory buildings are located:
 - (i) in the rear yard, and
 - (ii) at least 3.1 m from the ultimate centre line of any rear or flanking lane; and
 - (c) the total floor area of an accessory building, measured to the extreme outer limits of the building, does not exceed 10% of the total site area.
- 2.2.8 Accessory uses customarily ancillary to any outright approval use listed in section 2.1 of this schedule, other than accessory retail use in combination with outright approval wholesale uses listed in section 2.1 of this schedule, are permitted if:
 - (a) the total floor area of all accessory uses, except any portion of a lounge use accessory to brewing and distilling located outside the principal building, does not exceed 33.3% of the gross floor area of the principal and accessory uses combined, unless the accessory use is permitted as an outright approval use pursuant to section 2.1 of this schedule; and
 - (b) the floor area in accessory retail use, other than accessory retail use associated with an artist studio, is separated from the floor area of all other uses, and the other uses are not accessible to the public.
- 2.2.9 Accessory uses customarily ancillary to any conditional approval use listed in section **2.1** of this schedule must comply with the provisions in section **2.2.8** above.
- 2.2.10 Accessory uses customarily ancillary to any use listed in section **2.1** of this schedule that do not comply with section **2.2.8** above, may be permitted as a conditional approval use, except that accessory retail use may only be permitted in combination with manufacturing uses.
- 2.2.11 Any other use that is not specifically listed in and defined as a use in **Section 2** of this by-law may be permitted as a conditional approval use if the Director of Planning considers the use to be comparable in nature to the uses listed in section **2.1** of this schedule, having regard to the intent of this schedule.

3 DENSITY, FORM AND PLACEMENT REGULATIONS

This section contains density, form and placement regulations organized by use.

3.1 All Uses

All uses in this district are subject to the following regulations.

3.1.1 Density and Floor Area

- 3.1.1.1 The maximum floor space ratio is 3.00, subject to the following allocations:
 - (a) the maximum floor space ratio is 3.00 for:
 - (i) manufacturing uses,
 - (ii) transportation and storage uses,
 - (iii) utility and communication uses,
 - (iv) wholesale uses,
 - (v) service uses limited to: catering establishment, laboratory, laundry or cleaning plant, motor vehicle repair shop, photofinishing or photography laboratory, production or rehearsal studio, repair shop class A, sign painting shop, and work shop, and
 - (vi) cultural and recreational uses, limited to artist studio class B; and
 - (b) the maximum floor space ratio is 1.00 for all other uses combined, except that:
 - (i) the Director of Planning may permit additional floor area to a maximum additional floor space ratio of 1.00 if an equal amount of floor area on the ground floor is used for a use listed in section 3.1.1.1(a) above, and
 - (ii) the floor area for a lounge use accessory to brewing or distilling must not exceed:
 - (A) 80 m² for any portion of the lounge use located within the principal building, and
 - (B) 80 m² for any portion of the lounge use located outside the principal building.
- 3.1.1.2 Despite section 3.1.1.1 above, the Director of Planning may increase the permitted floor area by 1 m² per amenity share or per affordable housing share (level 1) provided to the City at no cost to the City, to a maximum additional floor space ratio of 2.00, for:
 - (a) uses listed in section 3.1.1.1(a) above; and
 - (b) digital entertainment and information communication technology,

if the Director of Planning considers the intent of this schedule and all applicable Council policies and guidelines.

- 3.1.1.3 Despite sections **3.1.1.1** and **3.1.1.2** above, the Director of Planning may increase the permitted floor area by 1 m² per amenity share or per affordable housing share (level 2) provided to the City at no cost to the City, to a maximum additional floor space ratio of 1.00, for:
 - (a) uses listed in section 3.1.1.1(a) above; and
 - (b) digital entertainment and information communication technology,

if the Director of Planning considers the intent of this schedule and all applicable Council policies and guidelines.

3.1.1.4 Despite sections **3.1.1.2** and **3.1.1.3** above, the maximum floor space ratio achievable as a result of the provision of amenity shares or affordable housing shares must otherwise comply in all respects with this schedule and this by-law.

3.1.2 Building Form and Placement

| | Regulations | I-1B |
|---------|--|--------|
| 3.1.2.1 | Minimum building height | 38.0 m |
| 3.1.2.2 | Minimum building setbacks: | |
| | (a) from the property line adjacent to Quebec Street | 1.50 m |
| | (b) from the property line adjacent to 5th Avenue | 0.65 m |
| | (c) from the property line adjacent to 6th Avenue | 0.65 m |
| | (d) from the property line adjacent to the north-south lane, running between 5th Avenue and 6th Avenue | 3.00 m |
| | (e) from any property line adjacent to an east-west lane | 0.60 m |

Building Height and Floor-to-Floor Height

- 3.1.2.3 The floor-to-floor height of the first floor of a building must measure at least 5.35 m, except for buildings existing as of May 2, 2017.
- 3.1.2.4 Despite the maximum building height in section **3.1.2.1** above, the height of a building must not exceed 18.3 m for:
 - (a) a depth of 6.1 m, measured from a property line adjacent to Quebec Street;

- (b) a depth of 4.5 m, measured from a property line adjacent to 5th Avenue or 6th Avenue; and
- (c) a depth of 9.1 m, measured from the property line adjacent to the north-south lane running between 5th Avenue and 6th Avenue.
- 3.1.2.5 Despite the maximum building height in section **3.1.2.1** above, the floor area of any storey located above 18.3 m in height must not exceed 65% of the floor area of the largest storey at or below 18.3 m.
- 3.1.2.6 The Director of Planning may vary the height requirements to permit any floor above 18.3 m to extend into the required upper floor setback as follows:
 - (a) on Quebec Street, the width of the building may extend up to 3.0 m into the required 6.1 m upper floor setback for up to 33.3% of the width of a building fronting the street; and
 - (b) on 5th Avenue and 6th Avenue, the4.5 m upper floor setback may be reduced for up to 33.3% of the width of a building fronting the street,

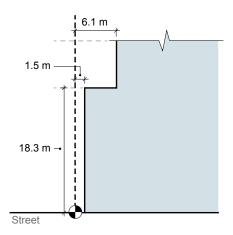
except that:

- (c) the floor area of any storey located above 18.3 m in height must not exceed 80% of the floor area of the largest permitted storey located at or below 18.3 m; and
- (d) the building must not encroach into the ground floor setbacks required in section 3.1.2.2 above.

Building Setbacks

3.1.2.7 Despite the minimum building setbacks in section **3.1.2.2** above, no setbacks are

Diagram: Building height limit along Quebec Street



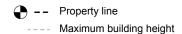
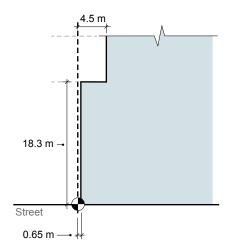
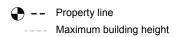


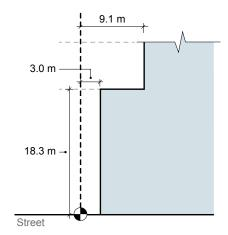
Diagram: Building height limit along 5th Avenue and 6th Avenue





required for buildings existing as of May 2, 2017.

Diagram: Building height limit at north-south Lane between 5th Avenue and 6th Avenue



Property line

--- Maximum building height

4 GENERAL REGULATIONS

All uses in this district are subject to the following regulations.

4.1 Amenity Shares and Affordable Housing Shares

- 4.1.1 For the purposes of this schedule, amenity has the same meaning set out in **Schedule F: Affordable Housing Share and Amenity Share Cost Schedule** of this by-law.
- 4.1.2 For the purposes of this schedule, the cost of an amenity share or affordable housing share (level 1) is the amount specified per m² for an amenity share or affordable housing share (level 1) in **Schedule F**:

 Affordable Housing and Amenity Share Cost Schedule of this by-law for the I-1B zoning district.
- 4.1.3 For the purposes of this schedule, the cost of an amenity share or affordable housing share (level 2) is the amount specified per m² for an amenity share or affordable housing share (level 2) in **Schedule F**:

 Affordable Housing and Amenity Share Cost Schedule of this by-law for the I-1B zoning district.

4.2 Computation of Floor Area

- 4.2.1 Computation of floor area must include all floors of all buildings including accessory buildings, both above and below ground level, measured to the extreme outer limits of the building.
- 4.2.2 Computation of floor area must exclude:
 - (a) balconies and decks, and any other appurtenances that the Director of Planning considers similar to the foregoing, provided that the total area of these exclusions does not exceed 12% of the permitted floor area:
 - (b) patios and roof decks, if the Director of Planning considers the impact on privacy and overlook;
 - (c) where floors are used for off-street parking and loading, the taking on or discharging of passengers, bicycle storage, heating and mechanical equipment, or uses that the Director of Planning considers similar to the foregoing, those floors or portions thereof, which are located:
 - (i) at or below base surface, provided that the maximum exclusion for a parking space does not exceed 7.3 m in length, or
 - (ii) above base surface and where developed as off-street parking are contained in an accessory building located in the rear yard, provided that the maximum exclusion for a parking space does not exceed 7.3 m in length; and
 - (d) storage area associated with an artist studio class B where the area is provided below the base surface, to a maximum exclusion of 20 m² for each artist studio class B.

4.2.3 The Director of Planning may vary the computation of floor area exclusions in section **4.2.2** above for accessory amenity areas, including child day care facilities and recreation facilities, to a maximum of 10% of the total permitted floor area.

I-1C

District Schedule

1 INTENT AND OVERVIEW

1.1 Intent

The primary intent of this schedule is to encourage employment-intensive light industrial uses on lower levels with compatible office and service uses above. Limited retail uses at grade are permitted to activate the street frontage, subject to the limitations in this schedule. The uses, building height, density, and form in this schedule provide a transition between adjoining residential, commercial and light industrial districts. Applications must demonstrate that industrial uses comprise a minimum of 33.3% of the net floor area, including all other uses combined.

Without limitation, applicable Council policies and guidelines for consideration include the **Mount Pleasant Employment-Intensive Light Industrial Rezoning Policy and Guidelines (I-1C)**.

1.2 Overview

The table below provides an overview of outright and conditional approval uses in the I-1C district, categorized by the minimum site area required, where applicable. Applicable density, form and placement regulations in section 3 of this schedule are cross-referenced in the third column.

| Minimum Site Area | Use | Density, Form and Placement Regulations |
|----------------------|--|---|
| | All uses in section 2.1 of this schedule | 3.1 |

2 USE REGULATIONS

2.1 Outright and Conditional Approval Uses

All outright and conditional approval uses are subject to all other provisions of this by-law, including **Section 2**, **Section 10** and **Section 11**, and compliance with the regulations of this schedule including section **2.2**.

The uses identified in the table below as outright approval uses are permitted in this district and will be issued a permit.

The uses identified in the table below as conditional approval uses may be approved in this district, by the Director of Planning or Development Permit Board, with or without conditions, if the Director of Planning or Development Permit Board considers:

- (a) the intent of this schedule and all applicable Council policies and guidelines; and
- (b) the submission of any advisory group, property owner or tenant.

Uses are listed under their general land use category. Applicable use-specific regulations in section 2.2 of this schedule are cross-referenced in the third column. Cross-references to applicable use-specific regulations are provided for information purposes only and do not form part of this by-law.

| Use | Approval | Use-Specific Regulations |
|--|-------------|--------------------------|
| Agricultural Uses | | |
| Urban Farm - Class B | Conditional | 2.2.1 |
| Cultural and Recreational Uses | | |
| Artist Studio - Class A | Outright | 2.2.2 |
| Artist Studio - Class B | Conditional | 2.2.1 |
| Arts and Culture Indoor Event | Outright | 2.2.2 |
| Club | Outright | 2.2.2 |
| Fitness Centre | Conditional | 2.2.1 |
| Park or Playground | Conditional | 2.2.1 |
| Theatre | Conditional | 2.2.1 |
| Dwelling Uses | | |
| Dwelling Unit | Conditional | 2.2.1, 2.2.3 |
| Institutional Uses | | |
| Ambulance Station | Conditional | 2.2.1 |
| Child Day Care Facility | Conditional | 2.2.1 |
| Church | Outright | 2.2.2 |
| Public Authority Use | Conditional | 2.2.1 |
| Social Service Centre | Conditional | 2.2.1 |
| Manufacturing Uses | | |
| Bakery Products Manufacturing | Outright | 2.2.2 |
| Batteries Manufacturing | Outright | 2.2.2 |
| Brewing or Distilling | Conditional | 2.2.1 |
| Chemicals or Chemical Products Manufacturing - Class A | Conditional | 2.2.1 |
| Chemicals or Chemical Products Manufacturing - Class B | Outright | 2.2.2 |
| Clothing Manufacturing | Outright | 2.2.2 |
| Creative Products Manufacturing | Conditional | 2.2.1, 2.2.4 |

| | | Use-Specific |
|---|-------------|--------------|
| Use | Approval | Regulations |
| Dairy Products Manufacturing | Outright | 2.2.2 |
| Electrical Products or Appliances Manufacturing | Outright | 2.2.2 |
| Food or Beverage Products Manufacturing - Class A | Conditional | 2.2.1 |
| Food or Beverage Products Manufacturing - Class B | Outright | 2.2.2 |
| Furniture or Fixtures Manufacturing | Outright | 2.2.2 |
| Ice Manufacturing | Outright | 2.2.2 |
| Information Communication Technology Manufacturing | Outright | 2.2.2 |
| Jewellery Manufacturing | Outright | 2.2.2 |
| Leather Products Manufacturing | Outright | 2.2.2 |
| Linoleum or Coated Fabrics Manufacturing | Conditional | 2.2.1 |
| Machinery or Equipment Manufacturing | Conditional | 2.2.1 |
| Metal Products Manufacturing - Class B | Conditional | 2.2.1 |
| Miscellaneous Products Manufacturing - Class A | Conditional | 2.2.1 |
| Miscellaneous Products Manufacturing - Class B | Outright | 2.2.2 |
| Motor Vehicle Parts Manufacturing | Conditional | 2.2.1 |
| Non-Metallic Mineral Products Manufacturing - Class A | Conditional | 2.2.1 |
| Non-Metallic Mineral Products Manufacturing - Class B | Outright | 2.2.2 |
| Paper Products Manufacturing | Outright | 2.2.2 |
| Plastic Products Manufacturing | Outright | 2.2.2 |
| Printing or Publishing | Outright | 2.2.2 |
| Rubber Manufacturing | Conditional | 2.2.1 |
| Rubber Products Manufacturing | Outright | 2.2.2 |
| Shoes or Boots Manufacturing | Outright | 2.2.2 |
| Textiles or Knit Goods Manufacturing | Conditional | 2.2.1 |
| Tobacco Products Manufacturing | Outright | 2.2.2 |
| Transportation Equipment Manufacturing | Conditional | 2.2.1 |
| Vegetable Oil Manufacturing | Conditional | 2.2.1 |
| Wood Products Manufacturing - Class B | Outright | 2.2.2 |
| Office Uses | | |
| Financial Institution | Conditional | 2.2.1 |
| General Office | Conditional | 2.2.1 |
| Health Care Office | Conditional | 2.2.1 |
| Health Enhancement Centre | Conditional | 2.2.1 |
| Parking Uses | | |

| Use | Approval | Use-Specific Regulations |
|--|-------------|-----------------------------|
| Parking Uses | Conditional | 2.2.1 |
| Retail Uses | | |
| Farmers' Market | Conditional | 2.2.1, 2.2.5 |
| Furniture or Appliance Store | Conditional | 2.2.1 |
| Grocery or Drug Store | Conditional | 2.2.1 |
| Public Bike Share | Conditional | 2.2.1 |
| Retail Store | Conditional | 2.2.1 |
| Secondhand Store | Conditional | 2.2.1 |
| Vehicle Dealer | Conditional | 2.2.1 |
| Service Uses | | |
| Animal Clinic | Outright | 2.2.2 |
| Auction Hall | Conditional | 2.2.1 |
| Barber Shop or Beauty Salon | Conditional | 2.2.1 |
| Beauty and Wellness Centre | Conditional | 2.2.1 |
| Catering Establishment | Outright | 2.2.2 |
| Laboratory | Outright | 2.2.2 |
| Laundromat or Dry Cleaning Establishment | Conditional | 2.2.1 |
| Laundry or Cleaning Plant | Outright | 2.2.2 |
| Motor Vehicle Repair Shop | Outright | 2.2.2 |
| Motor Vehicle Wash | Outright | 2.2.2 |
| Neighbourhood Public House | Conditional | 2.2.1 |
| Photofinishing or Photography Laboratory | Outright | 2.2.2 |
| Photofinishing or Photography Studio | Conditional | 2.2.1 |
| Print Shop | Conditional | 2.2.1 |
| Production or Rehearsal Studio | Outright | 2.2.2 |
| Repair Shop - Class A | Outright | 2.2.2 |
| Repair Shop - Class B | Outright | 2.2.2 |
| Restaurant - Class 1 | Conditional | 2.2.1 |
| Restaurant - Class 2 | Conditional | 2.2.1 |
| School - Arts or Self-Improvement | Conditional | 2.2.1 |
| School - Business | Conditional | 2.2.1 |
| School - Vocational or Trade | Outright | 2.2.2 |
| Sign Painting Shop | Outright | 2.2.2 |

| Use | Approval | Use-Specific Regulations |
|--|-------------|--------------------------|
| Work Shop | Outright | 2.2.2 |
| Transportation and Storage Uses | | |
| Aircraft Landing Place | Conditional | 2.2.1 |
| Bulk Data Storage | Conditional | 2.2.1 |
| Cold Storage Plant | Outright | 2.2.2 |
| Packaging Plant | Outright | 2.2.2 |
| Storage Warehouse | Outright | 2.2.2 |
| Taxicab or Limousine Station | Conditional | 2.2.1 |
| Truck Terminal or Courier Depot | Conditional | 2.2.1 |
| Utility and Communication Uses | | |
| Public Utility | Conditional | 2.2.1 |
| Radiocommunication Station | Outright | 2.2.2 |
| Recycling Depot | Conditional | 2.2.1 |
| Wholesale Uses | | |
| Lumber and Building Materials Establishment | Outright | 2.2.2 |
| Wholesaling - Class A | Outright | 2.2.2 |
| Wholesaling - Class B | Outright | 2.2.2, 2.2.6 |
| Wholesaling - Class B, not permitted as an outright approval use | Conditional | 2.2.1 |
| uncategorized | | |
| Accessory Buildings, customarily ancillary to any use listed in this section 2.1 | Outright | 2.2.2, 2.2.7 |
| Accessory Buildings, customarily ancillary to any use listed in this section 2.1 and not permitted as an outright approval use | Conditional | 2.2.1 |
| Accessory Uses, customarily ancillary to any outright approval use listed in this section 2.1, other than accessory retail use in combination with outright approval wholesale uses listed in this section 2.1 | Outright | 2.2.2, 2.2.8 |
| Accessory Uses, customarily ancillary to any conditional approval use listed in this section 2.1 | Conditional | 2.2.1, 2.2.9 |
| Accessory Uses, customarily ancillary to any use listed in this section 2.1 and not permitted as an outright approval use or otherwise permitted as a conditional approval use | Conditional | 2.2.1, 2.2.10 |
| Any other use that is not specifically listed and defined as a use in Section 2 of this by-law | Conditional | 2.2.1, 2.2.11 |
| Any outright approval use listed in this section 2.1 that does not comply with section 2.2.2 of this schedule | Conditional | 2.2.1 |

2.2 Use-Specific Regulations

- 2.2.1 Conditional approval uses listed in section **2.1** of this schedule:
 - (a) except for park or playground, aircraft landing place, and outdoor eating area in combination with a grocery or drug store, neighbourhood public house, or restaurant, or retail store, must be carried on wholly within a completely enclosed building unless appropriate measures are taken, to the satisfaction of the Director of Planning, to eliminate any dangerous, injurious, noxious or otherwise objectionable impact that could adversely affect the surrounding area and adjoining non-industrial districts and, in the case of outdoor eating area, subject to any conditions that the Director of Planning considers necessary, having regard to the area and location of the eating area with respect to adjoining sites, the hours of operation and the intent of this schedule;
 - (b) must not involve the bulk storage, pending ultimate distribution off-site, of: compressed gas, petroleum, coal tar products or derivatives; explosives, fireworks, ammunition, matches or flares; radioactive material; or rags or cotton waste;
 - (c) may involve the storage of the following only if they are wholly within a completely enclosed building: fish, fish oil or meal, animal oil or fat, or vegetable oil; fungicides, herbicides or pesticides; grain, hops or sugar; paint, varnish, oil shellac or turpentine; scrap; or toxic or corrosive chemicals or acids; and
 - (d) may involve the storage of goods or materials only if they are wholly within a completely enclosed building, unless the yard or portion of the yard containing the goods or materials is enclosed by a suitable fence or wall restricting public access.
- 2.2.2 Outright approval uses listed in section **2.1** of this schedule:
 - (a) except for arts and culture event, outdoor eating area in combination with a club, must be carried on wholly within a completely enclosed building, except for heating and mechanical equipment, off-street parking and loading, or other facilities or equipment that the Director of Planning considers similar to the foregoing and, in the case of outdoor eating area, subject to any conditions that the Director of Planning considers necessary, having regard to the area and location of the eating area with respect to adjoining sites, the hours of operation and the intent of this schedule; and
 - (b) must not involve the bulk storage, pending ultimate distribution off-site, of: compressed gas, petroleum, coal tar products or derivatives; explosives, fireworks, ammunition, matches or flares; radioactive material; or rags or cotton waste.
- 2.2.3 Dwelling unit may be permitted in combination with any use listed in section 2.1 of this schedule if:
 - (a) it is for a caretaker or other person similarly employed; and
 - (b) such dwelling unit is considered to be essential to the operation of the business or establishment.
- 2.2.4 Creative products manufacturing is not permitted on the first storey, or on any storey with its floor level within 2 m above finished grade.

- 2.2.5 Farmers' market may be permitted if the Director of Planning considers the appropriateness of the use with respect to compatibility with nearby sites, parking, traffic, noise, hours of operation, size of facility and pedestrian amenity.
- 2.2.6 Wholesaling class B is permitted as an outright approval use if the floor area does not exceed 1,000 m².
- 2.2.7 Accessory buildings customarily ancillary to any use listed in section **2.1** of this schedule are permitted as an outright approval use if:
 - (a) no accessory building exceeds 3.7 m in height, measured to:
 - (i) the highest point of a flat roof,
 - (ii) the deck line of a mansard roof, or
 - (iii) the mean height between the eaves and the ridge of a gable, hip or gambrel roof,
 - provided that no portion of an accessory building exceeds 4.6 m in building height;
 - (b) all accessory buildings are located:
 - (i) in the rear yard, and
 - (ii) at least 3.1 m from the ultimate centre line of any rear or flanking lane; and
 - (c) the total floor area of an accessory building, measured to the extreme outer limits of the building, does not exceed 10% of the total site area.
- 2.2.8 Accessory uses customarily ancillary to any outright approval use listed in section 2.1 of this schedule, other than accessory retail use in combination with outright approval wholesale uses listed in section 2.1 of this schedule, are permitted if:
 - (a) the total floor area of all accessory uses, except any portion of a lounge use accessory to brewing and distilling located outside the principal building, does not exceed 33.3% of the gross floor area of the principal and accessory uses combined, unless the accessory use is permitted as an outright approval use pursuant to section 2.1 of this schedule; and
 - (b) the floor area in accessory retail use, other than accessory retail use associated with an artist studio, is separated from the floor area of all other uses, and the other uses are not accessible to the public.
- 2.2.9 Accessory uses customarily ancillary to any conditional approval use listed in section **2.1** of this schedule must comply with the provisions in section **2.2.8** above.
- 2.2.10 Accessory uses customarily ancillary to any use listed in section **2.1** of this schedule that do not comply with section **2.2.8** above, may be permitted as a conditional approval use, except that accessory retail use may only be permitted in combination with manufacturing uses.
- 2.2.11 Any other use that is not specifically listed and defined as a use in **Section 2** of this by-law may be permitted as a conditional approval use if the Director of Planning considers the use to be comparable in nature to the uses listed in section **2.1** of this schedule, having regard to the intent of this schedule.

3 DENSITY, FORM AND PLACEMENT REGULATIONS

This section contains density, form and placement regulations organized by use.

3.1 All Uses

All uses in this district are subject to the following regulations.

3.1.1 Density and Floor Area

- 3.1.1.1 The maximum floor space ratio is 6.00, subject to the following allocations:
 - (a) the maximum floor space ratio is 6.00 for:
 - (i) manufacturing uses,
 - (ii) transportation and storage uses,
 - (iii) utility and communication uses,
 - (iv) wholesale uses,
 - (v) service uses limited to: catering establishment, laboratory, laundry or cleaning plant, motor vehicle repair shop, photofinishing or photography laboratory, production or rehearsal studio, repair shop class A, repair shop class B, sign painting shop, and work shop, and
 - (vi) cultural and recreational uses limited to artist studio class B;
 - (b) the total floor area of all uses listed in section **3.1.1.1(a)** above must not be less than 33.3% of the net floor area; and
 - (c) the maximum floor space ratio is 4.00 for all other uses combined, except that the floor area for a lounge use accessory to brewing or distilling must not exceed:
 - (i) 80 m² for any portion of the lounge use located within the principal building, and
 - (ii) 80 m² for any portion of the lounge use located outside the principal building.

3.1.2 Building Form and Placement

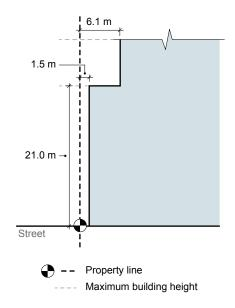
| | Regulations | I-1C |
|---------|---|--------|
| 3.1.2.1 | Maximum building height | 46.5 m |
| 3.1.2.2 | Minimum building setbacks: | |
| | (a) from the property line adjacent to a north-south street | 1.50 m |

| Regulations | I-1C |
|---|--------|
| (b) from the property line adjacent to 3rd Avenue | 0.65 m |
| (c) from the property line adjacent to 4th Avenue | 0.65 m |
| (d) from any property line adjacent to a lane | 0.60 m |

Building Height and Floor-to-Floor Height

- 3.1.2.3 The floor-to-floor height of:
 - (a) the first floor of a building must measure at least 6.1 m; and
 - (b) the second floor of a building must measure at least 5.35 m.
- 3.1.2.4 Despite the maximum building height in section 3.1.2.1 above, the height of a building must not exceed 21.0 m for:
 - (a) a depth of 6.1 m, measured from a property line adjacent to a north-south street; and
 - (b) a depth of 4.5 m, measured from a property line adjacent to 2nd Avenue, 3rd Avenue or 4th Avenue.

Diagram: Building height for building portions along north-south streets



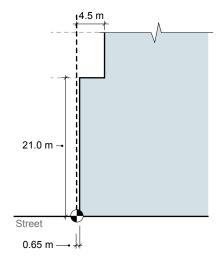
- 3.1.2.5 The Director of Planning may vary the height requirements to permit any floor above 21.0 m to extend into the required upper floor setback as follows:
 - (a) on north-south streets, the width of the building may extend up to 3.0 m into the required 6.1 m upper floor setback for up to 33.3% of the width of a building fronting on 2nd Avenue; and
 - (b) on 2nd Avenue, 3rd Avenue or 4th Avenue, the 4.5 m upper floor setback may be reduced for up to 33.3% of the width of a building fronting the street,

except that the building must not encroach into the ground floor setbacks as specified in section **3.1.2.2** above.

3.1.2.6 For the provision of rooftop access and amenity spaces, the Director of Planning may increase the maximum building height up

to 1 additional storey, to a maximum overall building height not exceeding 50.3 m.

Diagram: Building height for building portions along 3rd and 4th avenues



Property line
Aximum building height

4 GENERAL REGULATIONS

All uses in this district are subject to the following regulations.

4.1 Computation of Floor Area

- 4.1.1 Computation of floor area must include all floors of all buildings including accessory buildings, both above and below ground level, measured to the extreme outer limits of the building.
- 4.1.2 Computation of floor area must exclude:
 - (a) balconies and decks, and any other appurtenances that the Director of Planning considers similar to the foregoing, provided that the total area of these exclusions does not exceed 12% of the permitted floor area:
 - (b) patios and roof decks, if the Director of Planning considers the impact on privacy and overlook;
 - (c) where floors are used for off-street parking and loading, the taking on or discharging of passengers, bicycle storage, heating and mechanical equipment, or uses that the Director of Planning considers similar to the foregoing, those floors or portions thereof, which are located:
 - (i) at or below base surface, provided that the maximum exclusion for a parking space does not exceed 7.3 m in length, or
 - (ii) above base surface and where developed as off-street parking are contained in an accessory building located in the rear yard, provided that the maximum exclusion for a parking space does not exceed 7.3 m in length; and
 - (d) storage area associated with an artist studio class B where the area is provided below the base surface, to a maximum exclusion of 20 m² for each artist studio class B.
- 4.1.3 The Director of Planning may vary the computation of floor area exclusions in section **4.1.2** above for accessory amenity areas, including child day care facilities and recreation facilities, to a maximum of 10% of the total permitted floor area.

I-2

District Schedule

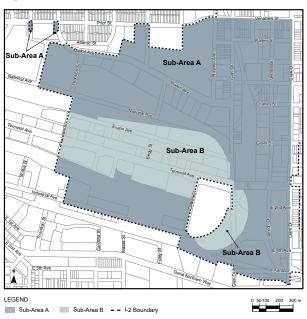
1 INTENT AND OVERVIEW

1.1 Intent

The intent of this schedule is to permit industrial and similar uses that are generally incompatible with residential land use but are beneficial in that they provide industrial and service employment opportunities or serve a useful or necessary function in the city. It is not the intent to permit uses that are potentially dangerous or environmentally incompatible when situated near residential districts.

Within the False Creek Flats, the area bounded by Prior Street, Clark Drive, Great Northern Way and Main Street includes 2 sub-areas identified as "sub-area A" and "sub-area B" in **Map 1: Sub-Area A and Sub-Area B in the I-2 District**, for the purpose of establishing permitted uses, setbacks, building height, floor area, and building width and depth.

Without limitation, applicable Council policies and guidelines for consideration include the False Creek Flats Urban Design Policies and Guidelines for I-2 and I-3 and Non-Industrial Uses (I-2 and M-2) Policies and Guidelines.



Map 1: Sub-Area A and Sub-Area B in the I-2 District

1.2 Overview

The table below provides an overview of outright and conditional approval uses in the I-2 district, categorized by the minimum site area required, where applicable. Applicable density, form and placement regulations in section 3 of this schedule are cross-referenced in the third column.

| Minimum Site Area | Use | Density, Form and Placement Regulations |
|----------------------|---|---|
| | All uses in areas other than sub-area B | 3.1 |
| | All uses in sub-area B | 3.2 |

2 USE REGULATIONS

2.1 Outright and Conditional Approval Uses

All outright and conditional approval uses are subject to all other provisions of this by-law, including Section 2, Section 10 and Section 11, and compliance with the regulations of this schedule including section 2.2.

The uses identified in the table below as outright approval uses are permitted in this district and will be issued a permit.

The uses identified in the table below as conditional approval uses may be approved in this district by the Director of Planning or Development Permit Board, with or without conditions, if the Director of Planning or Development Permit Board considers:

- (a) the intent of this schedule and all applicable Council policies and guidelines; and
- (b) the submission of any advisory group, property owner or tenant.

Uses are listed under their general land use category. Applicable use-specific regulations in section 2.2 of this schedule are cross-referenced in the third column. Cross-references to applicable use-specific regulations are provided for information purposes only and do not form part of this by-law.

| Use | Approval | Use-Specific Regulations |
|---|-------------|-----------------------------|
| Agricultural Uses | | |
| Urban Farm - Class B | Conditional | 2.2.1 |
| Cultural and Recreational Uses | | |
| Artist Studio - Class A | Outright | 2.2.2 |
| Artist Studio - Class B, provided that the use must not be combined with a Residential Unit | Outright | 2.2.2 |
| Artist Studio - Class B, not permitted as an outright approval use | Conditional | 2.2.1 |
| Arts and Culture Event | Outright | 2.2.2 |

| Use | Approval | Use-Specific Regulations |
|--|-------------|-----------------------------|
| Community Centre or Neighbourhood House | Conditional | 2.2.1 |
| Marina | Conditional | 2.2.1 |
| Park or Playground | Conditional | 2.2.1 |
| Dwelling Uses | | |
| Dwelling Unit, but not in sub-area A or B | Conditional | 2.2.1, 2.2.3 |
| Residential Unit associated with and forming an integral part of an Artist Studio, limited to Artist Studio - Class B and not in sub-area A or B | Conditional | 2.2.1, 2.2.4 |
| Institutional Uses | | |
| Ambulance Station | Conditional | 2.2.1 |
| Child Day Care Facility | Conditional | 2.2.1 |
| Public Authority Use | Conditional | 2.2.1 |
| Social Service Centre | Conditional | 2.2.1 |
| Manufacturing Uses | | |
| Bakery Products Manufacturing | Outright | 2.2.2 |
| Batteries Manufacturing | Outright | 2.2.2 |
| Brewing or Distilling | Conditional | 2.2.1 |
| Chemicals or Chemical Products Manufacturing - Class A | Conditional | 2.2.1 |
| Chemicals or Chemical Products Manufacturing - Class B | Outright | 2.2.2 |
| Clothing Manufacturing | Outright | 2.2.2 |
| Creative Products Manufacturing, only in sub-area B | Conditional | 2.2.1 |
| Dairy Products Manufacturing | Outright | 2.2.2 |
| Electrical Products or Appliances Manufacturing | Outright | 2.2.2 |
| Food or Beverage Products Manufacturing - Class A | Conditional | 2.2.1 |
| Food or Beverage Products Manufacturing - Class B | Outright | 2.2.2 |
| Furniture or Fixtures Manufacturing | Outright | 2.2.2 |
| Ice Manufacturing | Outright | 2.2.2 |
| Information Communication Technology Manufacturing | Outright | 2.2.2 |
| Jewellery Manufacturing | Outright | 2.2.2 |
| Leather Products Manufacturing | Outright | 2.2.2 |
| Linoleum or Coated Fabrics Manufacturing | Conditional | 2.2.1 |
| Machinery or Equipment Manufacturing | Outright | 2.2.2 |
| Metal Products Manufacturing - Class B | Outright | 2.2.2 |
| Miscellaneous Products Manufacturing - Class A | Conditional | 2.2.1 |

| Use | Approval | Use-Specific Regulations |
|---|-------------|--------------------------|
| Miscellaneous Products Manufacturing - Class B | Outright | 2.2.2 |
| Motor Vehicle Parts Manufacturing | Outright | 2.2.2 |
| Non-Metallic Mineral Products Manufacturing - Class A | Conditional | 2.2.1 |
| Non-Metallic Mineral Products Manufacturing - Class B | Outright | 2.2.2 |
| Paper Manufacturing | Conditional | 2.2.1 |
| Paper Products Manufacturing | Outright | 2.2.2 |
| Plastic Products Manufacturing | Outright | 2.2.2 |
| Printing or Publishing | Outright | 2.2.2 |
| Rubber Manufacturing | Conditional | 2.2.1 |
| Rubber Products Manufacturing | Outright | 2.2.2 |
| Shoes or Boots Manufacturing | Outright | 2.2.2 |
| Textiles or Knit Goods Manufacturing | Outright | 2.2.2 |
| Tobacco Products Manufacturing | Outright | 2.2.2 |
| Transportation Equipment Manufacturing | Outright | 2.2.2 |
| Vegetable Oil Manufacturing | Conditional | 2.2.1 |
| Wood Products Manufacturing - Class B | Outright | 2.2.2 |
| Office Uses | | |
| General Office | Conditional | 2.2.1 |
| Health Care Office | Conditional | 2.2.1 |
| Parking Uses | | |
| Parking Uses | Conditional | 2.2.1 |
| Retail Uses | | |
| Farmers' Market | Conditional | 2.2.1, 2.2.5 |
| Furniture or Appliance Store | Conditional | 2.2.1 |
| Gasoline Station - Full Serve, but not in sub-area A or B | Outright | 2.2.2 |
| Gasoline Station - Split Island | Conditional | 2.2.1 |
| Public Bike Share | Conditional | 2.2.1 |
| Retail Store | Conditional | 2.2.1, 2.2.6 |
| Vehicle Dealer, but not in sub-area A | Conditional | 2.2.1 |
| Service Uses | | |
| Animal Clinic | Outright | 2.2.2 |
| Auction Hall | Conditional | 2.2.1 |
| Catering Establishment | Outright | 2.2.2 |
| Funeral Home | Conditional | 2.2.1 |

| Use | Approval | Use-Specific Regulations |
|--|--|---|
| Laboratory | Outright | 2.2.2 |
| Laundromat or Dry Cleaning Establishment | Conditional | 2.2.1 |
| Laundry or Cleaning Plant | Outright | 2.2.2 |
| Motor Vehicle Repair Shop | Outright | 2.2.2 |
| Motor Vehicle Wash | Outright | 2.2.2 |
| Photofinishing or Photography Laboratory | Outright | 2.2.2 |
| Photofinishing or Photography Studio, only in sub-area A or B | Outright | 2.2.2 |
| Photofinishing or Photography Studio | Conditional | 2.2.1 |
| Print Shop | Conditional | 2.2.1 |
| Production or Rehearsal Studio | Outright | 2.2.2 |
| Repair Shop - Class A | Outright | 2.2.2 |
| Repair Shop - Class B | Conditional | 2.2.1 |
| Restaurant - Class 1 | Conditional | 2.2.1 |
| School - Vocational or Trade | Outright | 2.2.2 |
| Sign Painting Shop | Outright | 2.2.2 |
| Work Shop | Outright | 2.2.2 |
| Work Griep | o dan igi it | |
| Transportation and Storage Uses | Jangin | |
| · | Conditional | 2.2.1 |
| Transportation and Storage Uses | | |
| Transportation and Storage Uses Aircraft Landing Place | Conditional | 2.2.1 |
| Transportation and Storage Uses Aircraft Landing Place Booming Ground | Conditional Conditional | 2.2.1 2.2.1 |
| Transportation and Storage Uses Aircraft Landing Place Booming Ground Bulk Data Storage | Conditional Conditional Conditional | 2.2.1 2.2.1 2.2.1 |
| Transportation and Storage Uses Aircraft Landing Place Booming Ground Bulk Data Storage Cold Storage Plant | Conditional Conditional Conditional Outright | 2.2.1 2.2.1 2.2.1 2.2.2 |
| Transportation and Storage Uses Aircraft Landing Place Booming Ground Bulk Data Storage Cold Storage Plant Marine Terminal or Berth | Conditional Conditional Conditional Outright Conditional | 2.2.1 2.2.1 2.2.1 2.2.2 2.2.1 |
| Transportation and Storage Uses Aircraft Landing Place Booming Ground Bulk Data Storage Cold Storage Plant Marine Terminal or Berth Mini-Storage Warehouse, but not in sub-area A or B | Conditional Conditional Conditional Outright Conditional Conditional | 2.2.1 2.2.1 2.2.1 2.2.2 2.2.1 2.2.1 |
| Transportation and Storage Uses Aircraft Landing Place Booming Ground Bulk Data Storage Cold Storage Plant Marine Terminal or Berth Mini-Storage Warehouse, but not in sub-area A or B Railway Station or Rail Yard | Conditional Conditional Conditional Outright Conditional Conditional Conditional | 2.2.1 2.2.1 2.2.1 2.2.2 2.2.1 2.2.1 2.2.1 |
| Transportation and Storage Uses Aircraft Landing Place Booming Ground Bulk Data Storage Cold Storage Plant Marine Terminal or Berth Mini-Storage Warehouse, but not in sub-area A or B Railway Station or Rail Yard Packaging Plant | Conditional Conditional Conditional Outright Conditional Conditional Conditional Conditional Outright | 2.2.1 2.2.1 2.2.1 2.2.2 2.2.1 2.2.1 2.2.1 2.2.2 |
| Transportation and Storage Uses Aircraft Landing Place Booming Ground Bulk Data Storage Cold Storage Plant Marine Terminal or Berth Mini-Storage Warehouse, but not in sub-area A or B Railway Station or Rail Yard Packaging Plant Storage Warehouse | Conditional Conditional Conditional Outright Conditional Conditional Conditional Outright Outright Outright | 2.2.1 2.2.1 2.2.2 2.2.1 2.2.1 2.2.1 2.2.1 2.2.2 2.2.2 |
| Transportation and Storage Uses Aircraft Landing Place Booming Ground Bulk Data Storage Cold Storage Plant Marine Terminal or Berth Mini-Storage Warehouse, but not in sub-area A or B Railway Station or Rail Yard Packaging Plant Storage Warehouse Storage Yard | Conditional Conditional Conditional Outright Conditional Conditional Conditional Outright Outright Outright Conditional | 2.2.1 2.2.1 2.2.2 2.2.1 2.2.1 2.2.1 2.2.1 2.2.2 2.2.2 2.2.2 2.2.2 |
| Transportation and Storage Uses Aircraft Landing Place Booming Ground Bulk Data Storage Cold Storage Plant Marine Terminal or Berth Mini-Storage Warehouse, but not in sub-area A or B Railway Station or Rail Yard Packaging Plant Storage Warehouse Storage Yard Taxicab or Limousine Station | Conditional Conditional Conditional Outright Conditional Conditional Conditional Outright Outright Conditional Conditional Conditional | 2.2.1 2.2.1 2.2.2 2.2.1 2.2.1 2.2.1 2.2.2 2.2.2 2.2.2 2.2.1 2.2.1 |
| Transportation and Storage Uses Aircraft Landing Place Booming Ground Bulk Data Storage Cold Storage Plant Marine Terminal or Berth Mini-Storage Warehouse, but not in sub-area A or B Railway Station or Rail Yard Packaging Plant Storage Warehouse Storage Yard Taxicab or Limousine Station Truck Terminal or Courier Depot | Conditional Conditional Conditional Outright Conditional Conditional Conditional Outright Outright Conditional Conditional Conditional Conditional Conditional | 2.2.1 2.2.1 2.2.2 2.2.1 2.2.1 2.2.1 2.2.1 2.2.2 2.2.2 2.2.2 2.2.1 2.2.1 2.2.1 2.2.1 |
| Transportation and Storage Uses Aircraft Landing Place Booming Ground Bulk Data Storage Cold Storage Plant Marine Terminal or Berth Mini-Storage Warehouse, but not in sub-area A or B Railway Station or Rail Yard Packaging Plant Storage Warehouse Storage Yard Taxicab or Limousine Station Truck Terminal or Courier Depot Weighing or Inspection Station | Conditional Conditional Conditional Outright Conditional Conditional Conditional Outright Outright Conditional Conditional Conditional Conditional Conditional Conditional | 2.2.1 2.2.1 2.2.2 2.2.1 2.2.1 2.2.1 2.2.1 2.2.2 2.2.2 2.2.2 2.2.1 2.2.1 2.2.1 2.2.1 2.2.1 |
| Transportation and Storage Uses Aircraft Landing Place Booming Ground Bulk Data Storage Cold Storage Plant Marine Terminal or Berth Mini-Storage Warehouse, but not in sub-area A or B Railway Station or Rail Yard Packaging Plant Storage Warehouse Storage Warehouse Storage Yard Taxicab or Limousine Station Truck Terminal or Courier Depot Weighing or Inspection Station Works Yard | Conditional Conditional Conditional Outright Conditional Conditional Conditional Outright Outright Conditional Conditional Conditional Conditional Conditional Conditional | 2.2.1 2.2.1 2.2.2 2.2.1 2.2.1 2.2.1 2.2.1 2.2.2 2.2.2 2.2.2 2.2.1 2.2.1 2.2.1 2.2.1 2.2.1 |

| Use | Approval | Use-Specific Regulations |
|--|-------------|-----------------------------|
| Radiocommunication Station | Outright | 2.2.2 |
| Recycling Depot | Conditional | 2.2.1 |
| Waste Disposal Facility | Conditional | 2.2.1, 2.2.9 |
| Wholesale Uses | | |
| Cardlock Fuel Station | Conditional | 2.2.1 |
| Junk Yard or Shop, existing as of November 26, 1996 | Conditional | 2.2.1 |
| Lumber and Building Materials Establishment | Conditional | 2.2.1 |
| Wholesaling - Class A | Outright | 2.2.2 |
| Wholesaling - Class B | Conditional | 2.2.1 |
| uncategorized | | |
| Accessory Buildings, customarily ancillary to any use listed in this section 2.1 | Outright | 2.2.2, 2.2.10 |
| Accessory Buildings, customarily ancillary to any use listed in this section 2.1 and not permitted as an outright approval use | Conditional | 2.2.1 |
| Accessory Uses, customarily ancillary to any outright approval use listed in this section 2.1, other than accessory retail use in combination with outright approval wholesale uses listed in this section 2.1 | Outright | 2.2.2, 2.2.11 |
| Accessory Uses, customarily ancillary to any use listed in this section 2.1 and not permitted as an outright approval use | Conditional | 2.2.1 |
| Any other use that is not specifically listed and defined as a use in Section 2 of this by-law | Conditional | 2.2.1, 2.2.12 |
| Any outright approval use listed in this section 2.1 that does not comply with section 2.2.2 of this schedule | Conditional | 2.2.1 |
| Deposition or extraction of material, which alters the configuration of the land | Conditional | 2.2.1 |

2.2 Use-Specific Regulations

- 2.2.1 Conditional approval uses listed in section **2.1** of this schedule:
 - (a) except for transportation and storage uses listed in section **2.1** of this schedule, must not involve the bulk storage, pending ultimate distribution off-site, of: ammunition, explosives, fireworks, flares or matches; coal tar products or derivatives; compressed gas or petroleum, except for gasoline station split island; or radioactive material;
 - (b) must not involve the keeping of live animals, except for retail store;
 - (c) may involve the bulk storage of the following only if they are wholly within a completely enclosed building or suitably contained for distribution off-site: animal oil or fat, fish, fish oil or meal, or

- vegetable oil; fertilizer; flammable liquids or solids; fungicides, herbicides or pesticides; grain, hops or sugar; lime; paint, varnish, oil shellac or turpentine; rags or cotton waste; or toxic or corrosive chemicals or acids; and
- (d) may involve the storage of goods or materials only if they are wholly within a completely enclosed building, unless the yard or portion of the yard containing the goods or materials is enclosed by a suitable fence or wall restricting public access.
- 2.2.2 Outright approval uses listed in section **2.1** of this schedule:
 - (a) must not involve the bulk storage, pending ultimate distribution off-site, of: coal tar products or derivatives; compressed gas or petroleum, except for gasoline station - full serve; explosives, fireworks, ammunition, matches, or flares; or radioactive material;
 - (b) must not involve the keeping of live animals, live poultry or other fowl, except for animal clinic or laboratory;
 - (c) may involve the bulk storage of the following only if they are wholly within a completely enclosed building: fertilizer; fish, fish oil or meal, animal oil or fat, or vegetable oil; flammable liquids or solids; fungicides, herbicides or pesticides; grain, hops or sugar; lime; paint, varnish, oil shellac or turpentine; rags or cotton waste; scrap or junk; or toxic or corrosive chemicals or acids; and
 - (d) except for gasoline station full serve, may involve the storage of goods or materials only if they are wholly within a completely enclosed building.
- 2.2.3 Dwelling unit may be permitted in combination with any use listed in section 2.1 of this schedule if:
 - (a) it is for a caretaker or other person similarly employed; and
 - (b) such dwelling unit is considered to be essential to the operation of the business or establishment.
- 2.2.4 Residential unit associated with and forming an integral part of an artist studio, limited to artist studio class B, may be permitted if:
 - (a) the change of use applies to floor area existing as of February 26, 2013; and
 - (b) additions are limited to a maximum of 10% of the existing floor area.
- 2.2.5 Farmers' market may be permitted if the Director of Planning considers the appropriateness of the use with respect to compatibility with nearby sites, parking, traffic, noise, hours of operation, size of facility and pedestrian amenity.
- 2.2.6 Retail store is limited to:
 - (a) convenience store in combination with a gasoline station full serve or gasoline station split island;
 - (b) retail store for the renting of merchandise in which the exclusive use of at least 50% of the floor area is for the storage of inventory; and

- (c) limited service food establishment, which means the use of premises for the primary purpose of selling, or selling and serving, prepared food to the public during all hours of operation, where:
 - (i) the premises include not more than 16 indoor or outdoor seats for customers consuming food purchased on the premises,
 - (ii) customers may also purchase food for take-out, and
 - (iii) live entertainment is not available.
- 2.2.7 Bulk data storage is not permitted at the ground floor, except for entrances.
- 2.2.8 Public utility is permitted as an outright approval use if it is located on a site that is at least 61.0 m from any R district.
- 2.2.9 Waste disposal facility is limited to the transfer, sorting or recycling of refuse or garbage.
- 2.2.10 Accessory buildings customarily ancillary to any use listed in section **2.1** of this schedule are permitted as an outright approval use if:
 - (a) no accessory building exceeds 3.7 m in height, measured to:
 - (i) the highest point of a flat roof,
 - (ii) the deck line of a mansard roof, or
 - (iii) the mean height between the eaves and the ridge of a gable, hip or gambrel roof, provided that no portion of an accessory building exceeds 4.6 m in building height; and
 - (b) the total floor area of an accessory building, measured to the extreme outer limits of the building, does not exceed 10% of the total site area.
- 2.2.11 Accessory uses customarily ancillary to any outright approval use listed in section 2.1 of this schedule, other than accessory retail use in combination with outright approval wholesale uses listed in section 2.1 of this schedule, are permitted if:
 - (a) the total floor area of all accessory uses does not exceed 33.3% of the gross floor area of the principal and accessory uses combined, unless the accessory use is permitted as an outright approval use pursuant to section 2.1 of this schedule; and
 - (b) the floor area in accessory retail use, other than accessory retail use associated with an artist studio, is separated from the floor area of all other uses by a wall, and the other uses are not accessible to the public.
- 2.2.12 Any other use that is not specifically listed and defined as a use in **Section 2** of this by-law may be permitted as a conditional approval use if the Director of Planning considers the use to be comparable in nature to the uses listed in section **2.1** of this schedule, having regard to the intent of this schedule.

3 DENSITY, FORM AND PLACEMENT REGULATIONS

This section contains density, form and placement regulations organized by use.

3.1 All Uses in Areas Other than Sub-Area B

All uses in all areas of this district, other than sub-area B, are subject to the following regulations.

3.1.1 Density and Floor Area

- 3.1.1.1 The maximum floor space ratio is 3.00, subject to the following allocations:
 - (a) the maximum floor space ratio is 3.00 for:
 - (i) artist studio class B.
 - (ii) manufacturing uses,
 - (iii) service uses, limited to: catering establishment, laboratory, laundry or cleaning plant, motor vehicle repair shop, photofinishing or photography laboratory, production or rehearsal studio, repair shop class A, sign painting shop, and work shop,
 - (iv) transportation and storage uses,
 - (v) utility and communication uses, and
 - (vi) wholesale uses; and
 - (b) the maximum floor space ratio is 1.00 for all other uses combined, except that the floor area for:
 - retail uses, including accessory retail use but not including vehicle dealer, must not exceed
 1,000 m², except that in sub-area A the floor area for accessory retail must not exceed 500 m²,
 - (ii) general office and health care office combined must not exceed the greater of 235 m² or 33.3% of the total gross floor area of all principal and accessory uses combined,
 - (iii) convenience store in combination with a gasoline station full serve or gasoline station split island must not exceed 200 m² per site,
 - (iv) restaurant class 1 must not exceed 300 m², and
 - (v) a lounge use accessory to brewing or distilling must not exceed:
 - (A) 80 m² for any portion of the lounge use located within the principal building, and
 - (B) 80 m² for any portion of the lounge use located outside the principal building.
- 3.1.1.2 Despite section **3.1.1.1** above, the Director of Planning may increase the permitted floor space ratio by an additional floor space ratio of up to 0.35, if:
 - (a) the greater of a floor space ratio of 0.10 or 93 m² of contiguous floor area is provided for artist studio class B;

- (b) the artist studio class B is preserved in the public domain by way of a registered agreement and operated by the City or its delegates; and
- (c) the Director of Planning considers the intent of this schedule, all applicable Council policies and guidelines, and the submission of any advisory group, property owner or tenant.

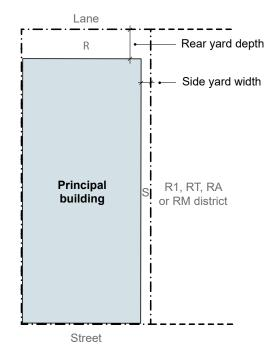
3.1.2 Building Form and Placement

| | Regulations | All Areas Except for Sub-Area B |
|---------|---|------------------------------------|
| 3.1.2.1 | Maximum building height | 18.3 m |
| 3.1.2.2 | Minimum side yard width for a side yard that: | |
| | (a) adjoins a site located in any RM district, without the intervention of a lane | 1.5 m |
| | (b) adjoins a site located in any R1, RT or RA district, without the intervention of a lane | 0.9 m |
| | (c) does not adjoin a site located in an R district | not required |
| 3.1.2.3 | Minimum rear yard depth | 3.1 m |

Building Height and Floor-to-Floor Height

- 3.1.2.4 In sub-area A, except for buildings existing as of October 31, 2017:
 - (a) the floor-to-floor height of the first floor of a building must measure at least 6.1 m; and
 - (b) the floor-to-floor height of any floor above the first floor of a building must measure at least 4.0 m.
- 3.1.2.5 The Director of Planning or Development Permit Board, may increase the maximum building height to a height not exceeding 30.5 m if the Director of Planning or Development Permit Board considers:
 - (a) the relationship of the development with nearby residential districts;
 - (b) the impact of the height, bulk and siting of the building on daylight access and

Diagram: Building placement for principal building



- Rear yard -- Property line
- S Side yard

- visual privacy of developments in nearby residential districts; and
- (c) the intent of this schedule, all applicable Council policies and guidelines, and the submission of any advisory group, property owner or tenant.
- 3.1.2.6 Despite sections **3.1.2.1** and **3.1.2.5** above, the Director of Planning or Development Permit Board may increase the maximum building height to a height not exceeding 36.5 m if the permitted floor space ratio is increased pursuant to section **3.1.1.2** above and the Director of Planning or Development Permit Board considers:
 - (a) the relationship of the development with nearby residential districts;
 - (b) the impact of the height, bulk and siting of the building on daylight access and visual privacy of developments in nearby residential districts; and
 - (c) the intent of this schedule, all applicable Council policies and guidelines, and the submission of any advisory group, property owner or tenant.

Side Yard

3.1.2.7 Despite the minimum side yard width in section **3.1.2.2(c)** above, where a side yard is provided, although not required, the minimum side yard width is 0.9 m.

Rear Yard

- 3.1.2.8 Despite the minimum rear yard depth in section **3.1.2.3** above, where the rear of a site abuts a lane, the required minimum rear yard depth will be decreased by the distance between the rear property line and the ultimate centre line of the lane.
- 3.1.2.9 The Director of Planning may waive the requirement to provide a rear yard if the Director of Planning is satisfied that:
 - (a) the site is located within an area where rear access to the site and adjacent sites is not likely to be required; and
 - (b) the site is sufficiently large to provide adequate open space.

3.2 All Uses in Sub-Area B

All uses in sub-area B of this district are subject to the following regulations.

3.2.1 Density and Floor Area

- 3.2.1.1 The maximum floor space ratio is 3.00, subject to the following allocations:
 - (a) the maximum floor space ratio is 3.00 for:
 - (i) artist studio class B,
 - (ii) manufacturing uses, except for creative products manufacturing,
 - (iii) service uses, limited to: catering establishment, laboratory, laundry or cleaning plant, motor vehicle repair shop, photofinishing or photography laboratory, production or rehearsal studio, repair shop class A, sign painting shop, and work shop,
 - (iv) transportation and storage uses,
 - (v) utility and communication uses, and
 - (vi) wholesale uses:
 - (b) the maximum floor space ratio is 1.00 for creative products manufacturing;
 - (c) the maximum floor space ratio is 1.00 for vehicle dealer, subject to the provision of a minimum floor space ratio of 2.00 of uses listed in section 3.2.1.1(a), which must include a minimum floor space ratio of 1.00 for any of the following uses combined:
 - (i) cultural and recreational uses, limited to artist studio class B,
 - (ii) manufacturing uses, limited to:
 - (A) bakery products manufacturing,
 - (B) brewing or distilling,
 - (C) chemicals or chemical products manufacturing class B,
 - (D) clothing manufacturing,
 - (E) dairy products manufacturing,
 - (F) food or beverage products manufacturing class B,
 - (G) furniture or fixtures manufacturing,
 - (H) jewellery manufacturing,
 - (I) leather products manufacturing,
 - (J) metal products manufacturing class B,

- (K) miscellaneous products manufacturing class A,
- (L) miscellaneous products manufacturing class B,
- (M) non-metallic mineral products manufacturing class B,
- (N) paper products manufacturing,
- (O) plastic products manufacturing,
- (P) printing or publishing,
- (Q) rubber products manufacturing,
- (R) shoes or boots manufacturing,
- (S) textiles or knit goods manufacturing, and
- (T) wood products manufacturing class B,
- (iii) service uses, limited to:
 - (A) catering establishment,
 - (B) motor vehicle repair shop,
 - (C) print shop,
 - (D) repair shop class A,
 - (E) repair shop class B, and
 - (F) sign painting shop, or
- (iv) accessory uses customarily ancillary to any use permitted in this section 3.2.1.1(c); and
- (d) the maximum floor space ratio is 1.00 for all other uses combined:
 - (i) the floor area for all retail uses, including accessory retail but not including vehicle dealer, must not exceed 1,000 m², except that the floor area for accessory retail must not exceed 500 m²,
 - (ii) the floor area for general office and health care office combined must not exceed the greater of 235 m² or 33.3% of the total gross floor area of all principal and accessory uses combined,
 - (iii) the floor area for convenience store in combination with a gasoline station full serve or gasoline station split island must not exceed 200 m² per site,
 - (iv) the floor area for restaurant class 1 must not exceed 300 m², and
 - (v) the floor area for a lounge use accessory to brewing or distilling must not exceed,
 - (A) 80 m² for any portion of the lounge use located within the principal building, and
 - (B) 80 m² for any portion of the lounge use located outside the principal building.

(vi)

- 3.2.1.2 The Director of Planning or Development Permit Board, may increase the total maximum floor space ratio to 4.00, which may not include more than 3.00 floor space ratio of creative products manufacturing, if the Director of Planning or Development Permit Board considers:
 - (a) the provision of a minimum floor space ratio of 1.00 combined for any uses listed in section 3.2.1.1(c) above;
 - (b) the height, bulk, massing, location and overall design of the building and its impact on the site, surrounding buildings and streets;
 - (c) the provision of public open space, landscape, and the impacts of overall design on the general amenity of the area;
 - (d) the impact of the development on traffic in the area;
 - (e) the provision for pedestrian needs; and
 - (f) the intent of this schedule and all applicable Council policies and guidelines.

3.2.2 Building Form and Placement

| Regulations | Sub-Area B |
|--|------------|
| 3.2.2.1 Maximum building height | 18.3 m |
| 3.2.2.2 Minimum front yard depth | 0.6 m |
| 3.2.2.3 Minimum front setback for portions of buildings with a heigh | ıt: |
| (a) exceeding 18.3 m and not exceeding 30.5 m | 3.7 m |
| (b) exceeding 30.5 m | 6.1 m |
| 3.2.2.4 Minimum side yard width | 7.6 m |
| 3.2.2.5 Minimum side setback for portions of buildings with a heigh | t: |
| (a) exceeding 18.3 m and not exceeding 30.5 m | 10.7 m |
| (b) exceeding 30.5 m | 12.2 m |
| 3.2.2.6 Minimum rear yard depth | 3.1 m |
| 3.2.2.7 Maximum building depth | 61.0 m |
| 3.2.2.8 Maximum building width | 61.0 m |

Building Height and Floor-to-Floor Height

- 3.2.2.9 Except for buildings existing as of October 31, 2017:
 - (a) the floor-to-floor height of the first floor of a building must measure at least 6.1 m; and
 - (b) the floor-to-floor height of any floor above the first floor of a building must measure at least 4.0 m.
- 3.2.2.10 The Director of Planning or Development Permit Board may increase the maximum building height to a height not exceeding 36.5 m if the Director of Planning or Development Permit Board considers:
 - (a) the provision of a minimum floor space ratio of 1.00 combined for any uses listed in section 3.2.1.1(c) above;

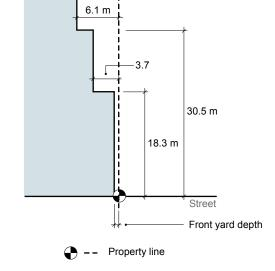


Diagram: Front Setback in Sub-Area B

- (b) the height, bulk, massing, location and overall design of the building and its impact on the site, surrounding buildings and streets;
- (c) the provision of public open space, landscape, and the impacts of overall design on the general amenity of the area;
- (d) the impact of the development on traffic in the area;
- (e) the provision for pedestrian needs; and
- (f) the intent of this schedule and all applicable Council policies and guidelines.

Front Yard and Front Setback

- 3.2.2.11 Despite the minimum front setback in section 3.2.2.3 above:
 - (a) the minimum front setback, measured from the front property line, of any parking area is 1.2 m; and
 - (b) open roof decks may intrude into the setback.
- 3.2.2.12 The Director of Planning may decrease:
 - (a) the minimum front yard depth for portions of the building; or
 - (b) the minimum front setback for portions of the building,

if the Director of Planning considers the intent of this schedule and all applicable Council policies and guidelines.

Side Yard and Side Setback

- 3.2.2.13 Despite the minimum side yard width in section 3.2.2.4 above and the minimum side setback in section 3.2.2.5 above, on a corner site, the exterior side yard and side setback requirements are the same as the front yard and front setback requirements in this section 3.2.
- 3.2.2.14 The Director of Planning may decrease:
 - (a) the minimum side yard width; or
 - (b) the minimum side setback,


if the Director of Planning considers the intent of this schedule and all applicable Council policies and guidelines.

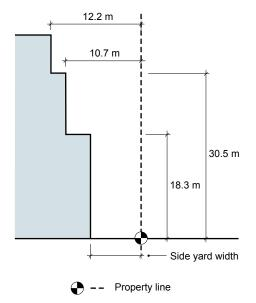
Rear Yard

- 3.2.2.15 Despite the minimum rear yard depth in section 3.2.2.6 above, where the rear of a site abuts a lane, the required minimum rear yard depth will be decreased by the distance between the rear property line and the ultimate centre line of the lane.
- 3.2.2.16 The Director of Planning may waive the requirement to provide a rear yard if the Director of Planning is satisfied that:
 - (a) the site is located within an area where rear access to the site and adjacent sites is not likely to be required; and
 - (b) the site is sufficiently large to provide adequate open space.

Building Depth and Building Width

- 3.2.2.17 If the Director of Planning considers the intent of this schedule and all applicable Council policies and guidelines, the Director of Planning may increase:
 - (a) the maximum building depth where a functional need is demonstrated; or
 - (b) the maximum building width where a functional need is demonstrated.





4 GENERAL REGULATIONS

All uses in this district are subject to the following regulations.

4.1 Computation of Floor Area

- 4.1.1 Computation of floor area must include all floors of all buildings including accessory buildings, both above and below ground level, measured to the extreme outer limits of the building.
- 4.1.2 Computation of floor area must exclude:
 - (a) balconies and decks, and any other appurtenances that the Director of Planning considers similar to the foregoing, provided that the total area of these exclusions does not exceed 12% of the permitted floor area:
 - (b) patios and roof decks, if the Director of Planning considers the impact on privacy and overlook;
 - (c) where floors are used for off-street parking and loading, the taking on or discharging of passengers, bicycle storage, heating and mechanical equipment, or uses that the Director of Planning considers similar to the foregoing, those floors or portions thereof, which are located:
 - (i) at or below base surface, provided that the maximum exclusion for a parking space does not exceed 7.3 m in length, or
 - (ii) above base surface and where developed as off-street parking are contained in an accessory building located in the rear yard, provided that the maximum exclusion for a parking space does not exceed 7.3 m in length;
 - (d) amenity areas for the social and recreational enjoyment of residents and employees, or providing a service to the public, including facilities for general fitness, general recreation and child day care, provided that:
 - (i) the total area being excluded does not exceed the lesser of 20% of the permitted floor space or 100 m², and
 - (ii) in the case of a child day care facility, the Director of Planning is satisfied that there is a need for a child day care facility in the building or in the immediate neighbourhood; and
 - (e) storage area associated with an artist studio class B where the area is provided below the base surface, to a maximum exclusion of 20 m² for each artist studio class B.

4.2 Yards and Setbacks: Measurement

- 4.2.1 For the purposes of calculating the minimum front setback, the height of portions of buildings will be measured from a plane formed by the lines extending horizontally back from the property line at grade.
- 4.2.2 Despite **Section 10** of this by-law, eaves and gutters or other projections, which the Director of Planning considers similar to the foregoing, may project into the minimum side yards to a maximum of 1.0 m measured horizontally.

4.3 Building Depth and Building Width: Measurement

- 4.3.1 Building depth is measured in a straight line parallel to the side property line, from the front exterior wall to the rear exterior wall at street grade.
- 4.3.2 Building width is measured in a straight line parallel to the front property line, from the 2 side exterior walls at grade.

4.4 Daylight Access and Visual Privacy

- 4.4.1 For the purposes of section **3.1.2.5(b)** of this schedule:
 - (a) daylight access can be adequately maintained if there is no shadow impact at 10 a.m., noon and 2 p.m. on September 21 and March 21; and
 - (b) visual privacy can be achieved by separating building facades by 24.4 m.

I-3

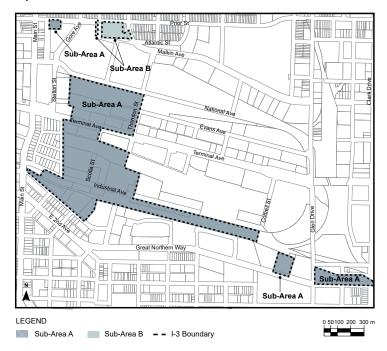
District Schedule

1 INTENT AND OVERVIEW

1.1 Intent

The intent of this schedule is to permit high technology industry, creative products manufacturing, digital entertainment, information and communication technology, and related industry with a significant amount of research and development activity. It is also the intent to permit light industrial uses that are generally compatible with high technology and other industrial uses, and with adjoining residential or commercial districts. Health care offices are encouraged in the area around the St. Paul's Hospital site.

The I-3 district consists of 2 sub-areas, identified as "sub-area A" and "sub-area B" in Map 1: I-3 District Sub-Areas, for the purpose of establishing permitted uses, floor area, building height, yards and setbacks, and building depth and width.



Map 1: I-3 District Sub-Areas

1.2 Overview

The table below provides an overview of outright and conditional approval uses in the I-3 district, categorized by the minimum site area required, where applicable. Applicable density, form and placement regulations in section 3 of this schedule are cross-referenced in the third column.

| Minimum Site Area | Use | Density, Form and Placement Regulations |
|----------------------|------------------------|---|
| | All uses in sub-area A | 3.1 |
| | All uses in sub-area B | 3.2 |

2 USE REGULATIONS

2.1 Outright and Conditional Approval Uses

All outright and conditional approval uses are subject to all other provisions of this by-law, including Section 2, Section 10 and Section 11, and compliance with the regulations of this schedule including section 2.2.

The uses identified in the table below as outright approval uses are permitted in this district and will be issued a permit.

The uses identified in the table below as conditional approval uses may be approved in this district by the Director of Planning or Development Permit Board, with or without conditions, if the Director of Planning or Development Permit Board considers:

- (a) the intent of this schedule and all applicable Council policies and guidelines; and
- (b) the submission of any advisory group, property owner or tenant.

Uses are listed under their general land use category. Applicable use-specific regulations in section 2.2 of this schedule are cross-referenced in the third column. Cross-references to applicable use-specific regulations are provided for information purposes only and do not form part of this by-law.

| Use | Approval | Use-Specific Regulations |
|---|-------------|-----------------------------|
| Agricultural Uses | | |
| Urban Farm - Class B | Conditional | 2.2.1 |
| Cultural and Recreational Uses | | |
| Artist Studio - Class A | Outright | 2.2.2 |
| Artist Studio - Class B, only in sub-area A | Outright | 2.2.2 |
| Artist Studio - Class B | Conditional | 2.2.1 |
| Arts and Culture Event | Outright | 2.2.2 |

| Use | Approval | Use-Specific Regulations |
|--|-------------|-----------------------------|
| Community Centre or Neighbourhood House | Conditional | 2.2.1 |
| Fitness Centre | Conditional | 2.2.1 |
| Hall | Conditional | 2.2.1 |
| Marina | Conditional | 2.2.1 |
| Park or Playground | Conditional | 2.2.1 |
| Dwelling Uses | | |
| Dwelling Unit, only in sub-area B | Conditional | 2.2.1, 2.2.3 |
| Residential Unit associated with and forming an integral part of an Artist Studio, limited to Artist Studio - Class B and only in sub-area B | Conditional | 2.2.1, 2.2.4 |
| Institutional Uses | | |
| Ambulance Station | Conditional | 2.2.1 |
| Child Day Care Facility | Conditional | 2.2.1 |
| Public Authority Use | Conditional | 2.2.1 |
| School - University or College | Conditional | 2.2.1 |
| Social Service Centre | Conditional | 2.2.1 |
| Manufacturing Uses | | |
| Bakery Products Manufacturing | Conditional | 2.2.1 |
| Batteries Manufacturing | Conditional | 2.2.1 |
| Brewing or Distilling | Conditional | 2.2.1 |
| Chemicals or Chemical Products Manufacturing - Class B | Conditional | 2.2.1 |
| Clothing Manufacturing | Conditional | 2.2.1 |
| Creative Products Manufacturing, only in sub-area A | Conditional | 2.2.1 |
| Dairy Products Manufacturing | Conditional | 2.2.1 |
| Electrical Products or Appliances Manufacturing | Outright | 2.2.2 |
| Food or Beverage Products Manufacturing - Class A, existing as of July 20, 1999 | Conditional | 2.2.1 |
| Food or Beverage Products Manufacturing - Class B | Conditional | 2.2.1 |
| Furniture or Fixtures Manufacturing | Conditional | 2.2.1 |
| Ice Manufacturing | Conditional | 2.2.1 |
| Information Communication Technology Manufacturing | Outright | 2.2.2 |
| Jewellery Manufacturing | Conditional | 2.2.1 |
| Leather Products Manufacturing | Conditional | 2.2.1 |
| Machinery or Equipment Manufacturing | Conditional | 2.2.1 |
| Metal Products Manufacturing - Class B | Conditional | 2.2.1 |

| | | Use-Specific |
|---|-------------|------------------------|
| Use | Approval | Regulations |
| Miscellaneous Products Manufacturing - Class A | Conditional | 2.2.1 |
| Miscellaneous Products Manufacturing - Class B | Outright | 2.2.2 |
| Motor Vehicle Parts Manufacturing | Conditional | 2.2.1 |
| Non-Metallic Mineral Products Manufacturing - Class B | Conditional | 2.2.1 |
| Paper Products Manufacturing | Conditional | 2.2.1 |
| Plastic Products Manufacturing | Conditional | 2.2.1 |
| Printing or Publishing | Outright | 2.2.2 |
| Rubber Products Manufacturing | Conditional | 2.2.1 |
| Shoes or Boots Manufacturing | Conditional | 2.2.1 |
| Textiles or Knit Goods Manufacturing | Conditional | 2.2.1 |
| Tobacco Products Manufacturing | Conditional | 2.2.1 |
| Transportation Equipment Manufacturing | Conditional | 2.2.1 |
| Wood Products Manufacturing - Class B | Conditional | 2.2.1 |
| Office Uses | | |
| General Office, limited to digital entertainment and information communication | Outright | 2.2.2 |
| General Office, not permitted as an outright approval use | Conditional | 2.2.1, 2.2.5, 2.2.6 |
| Health Care Office, only in sub-area A | Conditional | 2.2.1, 2.2.6 |
| Parking Uses | | |
| Parking Uses | Conditional | 2.2.1 |
| Retail Uses | | |
| Drug Store, only in sub-area A on sites adjacent to Great Northern Way | Conditional | 2.2.1 |
| Farmers' Market | Conditional | 2.2.1, 2.2.7 |
| Gasoline Station - Full Serve, only in sub-area B | Conditional | 2.2.1 |
| Gasoline Station - Split Island, only in sub-area B | Conditional | 2.2.1 |
| Neighbourhood Grocery Store, only in sub-area A on sites adjacent to Great Northern Way | Conditional | 2.2.1 |
| Public Bike Share | Conditional | 2.2.1 |
| Retail Store, only in sub-area A | Conditional | 2.2.1, 2.2.8 |
| Vehicle Dealer, only in sub-area B | Conditional | 2.2.1, 2.2.9 |
| Service Uses | | |
| Animal Clinic | Conditional | 2.2.1 |
| Catering Establishment | Conditional | 2.2.1 |

| Use | Approval | Use-Specific Regulations |
|--|--|---|
| Laboratory | Outright | 2.2.2 |
| Laundry or Cleaning Plant | Conditional | 2.2.1 |
| Motor Vehicle Repair Shop | Conditional | 2.2.1 |
| Motor Vehicle Wash | Conditional | 2.2.1 |
| Photofinishing or Photography Laboratory | Outright | 2.2.2 |
| Photofinishing or Photography Studio | Conditional | 2.2.1 |
| Print Shop | Conditional | 2.2.1 |
| Production or Rehearsal Studio | Outright | 2.2.2 |
| Repair Shop - Class A | Conditional | 2.2.1 |
| Repair Shop - Class B | Conditional | 2.2.1 |
| Restaurant - Class 1 | Conditional | 2.2.1, 2.2.10 |
| Restaurant - Class 2, only in sub-area A | Conditional | 2.2.1, 2.2.10 |
| School - Arts or Self-Improvement | Conditional | 2.2.1 |
| School - Business | Conditional | 2.2.1 |
| School - Vocational or Trade | Conditional | 2.2.1 |
| Sign Painting Shop | Conditional | 2.2.1 |
| Work Shop | Outright | 2.2.2 |
| Transportation and Storage Uses | | |
| Aircraft Landing Place | Conditional | 2.2.1 |
| Bulk Data Storage, only in sub-area A | Conditional | 2.2.1, 2.2.11 |
| Cold Storage Plant | Conditional | 2.2.1 |
| Marine Terminal or Berth | Conditional | 2.2.1 |
| Mini-Storage Warehouse, only in sub-area B | Conditional | 2.2.1 |
| Packaging Plant | Conditional | 2.2.1 |
| | | |
| Railway Station or Rail Yard | Conditional | 2.2.1 |
| Railway Station or Rail Yard Storage Warehouse | Conditional Conditional | 2.2.1 |
| • | | |
| Storage Warehouse | Conditional | 2.2.1 |
| Storage Warehouse Taxicab or Limousine Station | Conditional Conditional | 2.2.1 2.2.1 |
| Storage Warehouse Taxicab or Limousine Station Truck Terminal or Courier Depot | Conditional Conditional | 2.2.1 2.2.1 |
| Storage Warehouse Taxicab or Limousine Station Truck Terminal or Courier Depot Utility and Communication Uses | Conditional Conditional Conditional | 2.2.1 2.2.1 2.2.1 |
| Storage Warehouse Taxicab or Limousine Station Truck Terminal or Courier Depot Utility and Communication Uses Public Utility | Conditional Conditional Conditional Conditional | 2.2.1 2.2.1 2.2.1 2.2.1 |
| Storage Warehouse Taxicab or Limousine Station Truck Terminal or Courier Depot Utility and Communication Uses Public Utility Radiocommunication Station | Conditional Conditional Conditional Conditional Outright | 2.2.1 2.2.1 2.2.1 2.2.1 2.2.2 |

| Use | Approval | Use-Specific Regulations |
|---|-------------|-----------------------------|
| Wholesaling - Class B | Conditional | 2.2.1 |
| uncategorized | | |
| Accessory Buildings, customarily ancillary to any use listed in this section 2.1 | Outright | 2.2.2, 2.2.12 |
| Accessory Uses, customarily ancillary to any outright approval use listed in this section 2.1 | Outright | 2.2.2, 2.2.13 |
| Accessory Uses, customarily ancillary to any use listed in this section 2.1 and not permitted as an outright approval use | Conditional | 2.2.1 |
| Any other use that is not specifically listed and defined as a use in Section 2 of this by-law | Conditional | 2.2.1, 2.2.14 |
| Any outright approval use listed in this section 2.1 that does not comply with section 2.2.2 of this schedule | Conditional | 2.2.1 |
| Deposition or extraction of material, which alters the configuration of the land | Conditional | 2.2.1 |

2.2 Use-Specific Regulations

- 2.2.1 Conditional approval uses listed in section **2.1** of this schedule:
 - (a) except for gasoline station, parking uses, transportation and storage uses, vehicle dealer, and outdoor eating area in combination with a neighbourhood grocery store, restaurant, or retail store, must be carried on wholly within a completely enclosed building unless appropriate measures are taken, to the satisfaction of the Director of Planning, to eliminate any dangerous, injurious, noxious or otherwise objectionable impact that could adversely affect the surrounding area and adjoining non-industrial districts and, in the case of outdoor eating area, subject to any conditions that the Director of Planning considers necessary, having regard to the area and location of the eating area with respect to adjoining sites, the hours of operation and the intent of this schedule;
 - (b) must not involve the bulk storage, pending ultimate distribution off-site, of: coal tar products or derivatives; compressed gas or petroleum, except for gasoline station full serve and gasoline station split island; explosives, fireworks, ammunition, matches or flares; or radioactive material;
 - (c) must not involve the keeping of live animals, except for animal clinic;
 - (d) may involve the storage of the following only if they are wholly within a completely enclosed building: fish, fish oil or meal, animal oil or fat, or vegetable oil; fertilizer; flammable liquids or solids; fungicides, herbicides or pesticides; grain, hops or sugar; lime; paint, varnish, oil shellac or turpentine; rags or cotton waste; or toxic or corrosive chemicals or acids; and
 - (e) may involve the storage of goods or materials only if they are wholly within a completely enclosed building, unless the yard or portion of the yard containing the goods or materials is enclosed by a suitable fence or wall restricting public access.

- 2.2.2 Outright approval uses listed in section **2.1** of this schedule:
 - (a) except for arts and culture event, production or rehearsal studio, must be carried on wholly within
 a completely enclosed building, except for off-street parking and loading, heating and mechanical
 equipment, or other facilities or equipment which the Director of Planning considers similar to the
 foregoing;
 - (b) must not involve the bulk storage, pending ultimate distribution off-site, of: coal tar products or derivatives; compressed gas or petroleum; explosives, fireworks, ammunition, matches, or flares; or radioactive material;
 - (c) must not involve the keeping of live animals, except for laboratory; and
 - (d) may involve the storage of the following only if they are wholly within a completely enclosed building: fertilizer; fish, fish oil or meal, animal oil or fat, or vegetable oil; flammable liquids or solids; fungicides, herbicides or pesticides; grain, hops or sugar; lime; paint, varnish, oil shellac or turpentine; rags or cotton waste; scrap or junk; or toxic or corrosive chemicals or acids.
- 2.2.3 In sub-area B, dwelling unit may be permitted in combination with any use listed in section 2.1 of this schedule if:
 - (a) it is for a caretaker or other person similarly employed; and
 - (b) such dwelling unit is considered to be essential to the operation of the business or establishment.
- 2.2.4 In sub-area B, residential unit associated with and forming an integral part of an artist studio, limited to artist studio class B, may be permitted if:
 - (a) the change of use applies to floor area existing as of February 26, 2013; and
 - (b) additions are limited to a maximum of 10% of the existing floor area.
- 2.2.5 General office that is not permitted as an outright approval use may not include the offices of accountants, lawyers and notary publics, or real estate, advertising, insurance, travel and ticket agencies.
- 2.2.6 General office that is not permitted as an outright approval use and health care office are not permitted at the ground floor, except for entrances.
- 2.2.7 Farmers' market may be permitted if the Director of Planning considers the appropriateness of the use with respect to compatibility with nearby sites, parking, traffic, noise, hours of operation, size of facility and pedestrian amenity.

- 2.2.8 Retail store is limited to limited service food establishment, which means the use of premises for the primary purpose of selling, or selling and serving, prepared food to the public during all hours of operation, where:
 - (a) the premises include not more than 16 indoor or outdoor seats for customers consuming food purchased on the premises;
 - (b) customers may also purchase food for take-out; and
 - (c) live entertainment is not available.
- 2.2.9 Vehicle dealer is limited to the rental of motor vehicles.
- 2.2.10 Restaurant class 1 or restaurant class 2 may be permitted if the total floor area does not exceed 300 m².
- 2.2.11 Bulk data storage is not permitted at the ground floor, except for entrances.
- 2.2.12 Accessory buildings customarily ancillary to any use listed in section **2.1** of this schedule are permitted as an outright approval use if:
 - (a) no accessory building exceeds 3.7 m in height, measured to:
 - (i) the highest point of a flat roof,
 - (ii) the deck line of a mansard roof, or
 - (iii) the mean height between the eaves and the ridge of a gable, hip or gambrel roof, provided that no portion of an accessory building exceeds 4.6 m in building height;
 - (b) all accessory buildings are located:
 - (i) in the rear yard, and
 - (ii) at least 3.1 m from the ultimate centre line of any rear or flanking lane; and
 - (c) the total floor area of an accessory building, measured to the extreme outer limits of the building, does not exceed 10% of the total site area.
- 2.2.13 Accessory uses customarily ancillary to any outright approval use listed in section **2.1** of this schedule are permitted if:
 - (a) the total floor area of all accessory uses does not exceed 33.3% of the gross floor area of the principal and accessory uses combined, unless the accessory use is permitted as an outright approval use pursuant to section 2.1 of this schedule; and
 - (b) the floor area in accessory retail use, other than accessory retail use associated with an artist studio, is separated from the floor area in all other uses by a wall, and the other uses are not accessible to the public.

2.2.14 Any other use that is not specifically listed and defined as a use in **Section 2** of this by-law may be permitted as a conditional approval use if the Director of Planning considers the use to be comparable in nature to the uses listed in section **2.1** of this schedule, having regard to the intent of this schedule.

3 DENSITY, FORM AND PLACEMENT REGULATIONS

This section contains density, form and placement regulations organized by use.

3.1 All Uses in Sub-Area A

All uses in sub-area A of this district are subject to the following regulations.

3.1.1 Density and Floor Area

- 3.1.1.1 The maximum floor space ratio is 3.00, subject to the following allocations:
 - (a) the maximum floor space ratio is 3.00 for artist studio, manufacturing uses, office uses permitted as outright approval uses, parking uses, service uses permitted as outright approval uses, transportation and storage uses, utility and communication uses, and wholesale uses; and
 - (b) the maximum floor space ratio is 1.00 for all other uses combined, except that the floor area for:
 - (i) retail uses, including accessory retail use, must not exceed 1,000 m²,
 - (ii) office uses permitted as conditional approval uses must not exceed 33% of the total gross floor area of all principal and accessory uses combined, and
 - (iii) a lounge use accessory to brewing or distilling must not exceed:
 - (A) 80 m² for any portion of the lounge use located within the principal building, and
 - (B) 80 m² for any portion of the lounge use located outside the principal building.
- 3.1.1.2 Despite section **3.1.1.1** above, if the Director of Planning considers the intent of this schedule and all applicable Council policies and guidelines, the Director of Planning may increase the permitted floor area by 1 m² per amenity share or per affordable housing share provided to the City at no cost to the City to a maximum additional floor space ratio of 2.00, for the following uses:
 - (a) artist studio, manufacturing uses, service uses permitted as outright approval uses, utility and communication uses, and wholesale uses; and
 - (b) office uses, except that the total floor area may include up to a maximum floor space ratio of 4.00 for office uses, and must include a minimum floor space ratio of 1.00 for any of the following uses combined:
 - (i) cultural and recreational uses, limited to artist studio class B,
 - (ii) manufacturing uses, limited to:
 - (A) bakery products manufacturing,
 - (B) brewing or distilling,
 - (C) chemicals or chemical products manufacturing class B,

- (D) clothing manufacturing,
- (E) dairy products manufacturing,
- (F) food or beverage products manufacturing class B,
- (G) furniture or fixtures manufacturing,
- (H) jewellery manufacturing,
- leather products manufacturing,
- (J) metal products manufacturing class A
- (K) metal products manufacturing class B,
- (L) miscellaneous products manufacturing class A,
- (M) miscellaneous products manufacturing class B,
- (N) non-metallic mineral products manufacturing class B,
- (O) paper products manufacturing,
- (P) printing or publishing,
- (Q) plastic products manufacturing,
- (R) rubber products manufacturing,
- (S) shoes or boots manufacturing,
- (T) textiles or knit goods manufacturing, and
- (U) wood products manufacturing class B,
- (iii) retail uses, limited to farmers' market,
- (iv) service uses, limited to catering establishment, motor vehicle repair shop, print shop, repair shop class A, repair shop class B, and sign painting shop, or
- (v) accessory uses customarily ancillary to any use listed in this section 3.1.1.2.
- 3.1.1.3 Despite section **3.1.1.2** above, the maximum floor space ratio achievable as a result of the provision of amenity shares or affordable housing shares must otherwise comply in all respects with this schedule and this by-law, and consideration will be given to:
 - (a) the height, bulk, massing, location and overall design of the building and its impact on the site, surrounding buildings and streets;
 - (b) the provision of public open space, landscape, and the impact of the overall design on the general amenity of the area;
 - (c) the provision of roads and bike and pedestrian connections as outlined in Council plans and policies;

- (d) the impact of the development on traffic in the area; and
- (e) the provision for pedestrian needs.

3.1.2 Building Form and Placement

| | Regulations | Sub-Area A |
|---------|--|------------|
| 3.1.2.1 | Maximum building height | 18.3 m |
| 3.1.2.2 | Minimum front yard depth | 0.6 m |
| 3.1.2.3 | Minimum front setback for portions of buildings with a height: | |
| | (a) exceeding 18.3 m but not exceeding 30.5 m | 3.7 m |
| | (b) exceeding 30.5 m | 6.1 m |
| 3.1.2.4 | Minimum side yard width | 7.6 m |
| 3.1.2.5 | Minimum side setback for portions of buildings with a height: | |
| | (a) exceeding 18.3 m but not exceeding 30.5 m | 10.7 m |
| | (b) exceeding 30.5 m | 12.2 m |
| 3.1.2.6 | Minimum rear yard depth | 3.1 m |
| 3.1.2.7 | Maximum building depth | 61.0 m |
| 3.1.2.8 | Maximum building width | 61.0 m |

Building Height and Floor-to-Floor Height

- 3.1.2.9 Except for buildings existing as of October 31, 2017:
 - (a) the floor-to-floor height of the first floor of a building must measure at least 6.0 m; and
 - (b) the floor-to-floor height of any floor above the first floor of a building must measure at least 4.0 m.
- 3.1.2.10 The Director of Planning or Development Permit Board may increase the maximum building height to a height not exceeding 30.5 m if the Director of Planning or Development Permit Board considers:
 - (a) the relationship of the development with nearby residential districts;
 - (b) the impact of the height, bulk and siting of the building on daylight access and visual privacy of developments in nearby residential districts; and

- (c) the intent of this schedule, all applicable Council policies and guidelines, and the submission of any advisory group, property owner or tenant.
- 3.1.2.11 Despite section **3.1.2.10** above, the Director of Planning or Development Permit Board may increase the maximum building height to a height not exceeding 45.7 m if the Director of Planning or Development Permit Board considers:
 - (a) the height, bulk, massing, location and overall design of the building and its impact on the site, surrounding buildings and streets;
 - (b) the provision of public open space, landscape, and the impact of the overall design on the general amenity of the area;
 - (c) the impact of the development on traffic in the area; and
 - (d) the provision for pedestrian needs.

Front Yard and Front Setback

- 3.1.2.12 Despite the minimum front setback in section 3.1.2.3 above, the minimum front setback of any parking area is 1.2 m, measured from the front property line.
- 3.1.2.13 Despite the minimum front setback in section3.1.2.3 above, open roof decks may intrude into the setback.

Diagram: Front Setback in Sub-Area A

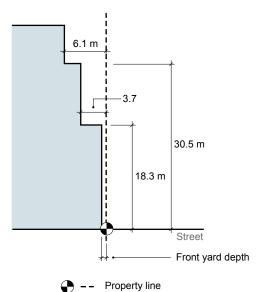
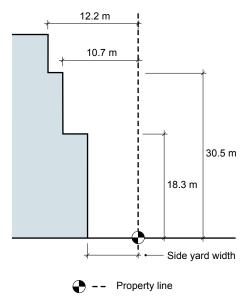


Diagram: Side Yard and Side Setback in Sub-Area A



- 3.1.2.14 The Director of Planning may reduce the front yard or front setback requirement for portions of the building if the Director of Planning considers the intent of this schedule and all applicable Council policies and guidelines and the Director of Planning is satisfied that it provides:
 - (a) massing that is stepped and varied in response to the context; and
 - (b) a more visually interesting form of architectural expression.

Side Yard and Side Setback

- 3.1.2.15 Despite the minimum side yard width in section 3.1.2.4 above and the minimum side setback in section 3.1.2.5 above, in the case of a corner site, the exterior side yard and side setback requirements are the same as the front yard and front setback requirements in this section 3.1.
- 3.1.2.16 The Director of Planning may decrease the side yard or side setback requirement if the Director of Planning considers:
 - (a) the existing street network;
 - (b) loading and vehicular access; and
 - (c) the provision of open space.

Rear Yard

- 3.1.2.17 Despite the minimum rear yard depth in section **3.1.2.6** above, where the rear of a site abuts a lane, the required minimum rear yard depth will be decreased by the distance between the rear property line and the ultimate centre line of the lane.
- 3.1.2.18 The Director of Planning may waive the requirement to provide a rear yard if the Director of Planning is satisfied that:
 - (a) the site is located within an area where rear access to the site and adjacent sites is not likely to be required; and
 - (b) the site is sufficiently large to provide adequate open space.

Building Depth and Building Width

- 3.1.2.19 The Director of Planning may increase the maximum building depth or building width where a functional need is demonstrated, if the Director of Planning considers:
 - (a) the existing street network, loading and vehicular access;
 - (b) the provision of a visually interesting building massing; and
 - (c) the intent of this schedule and all applicable Council policies and guidelines.

3.2 All Uses in Sub-Area B

All uses in sub-area B of this district are subject to the following regulations.

3.2.1 Density and Floor Area

- 3.2.1.1 The maximum floor space ratio is 3.00, subject to the following allocations:
 - (a) the maximum floor space ratio is 3.00 for manufacturing uses, parking uses, service uses permitted as outright approval uses, transportation and storage uses, utility and communication uses, and wholesale uses; and
 - (b) the maximum floor space ratio is 1.00 for all other uses combined, except that the floor area for:
 - (i) retail uses, including accessory retail use, must not exceed 1,000 m²,
 - (ii) office uses permitted as conditional approval uses must not exceed 33% of the total gross floor area of all principal and accessory uses combined, and
 - (iii) a lounge use accessory to brewing or distilling must not exceed:
 - (A) 80 m² for any portion of the lounge use located within the principal building, and
 - (B) 80 m² for any portion of the lounge use located outside the principal building.
- 3.2.1.2 Despite section 3.2.1.1 above, the Director of Planning or Development Permit Board may increase the permitted floor space ratio to a maximum of 3.00 for office uses permitted as outright approval uses, if the Director of Planning or Development Permit Board considers:
 - (a) the relationship of the development to any nearby dwelling uses;
 - (b) the height bulk, location, and overall design of the building and its impact on the site, surrounding buildings, and streets;
 - (c) the provision of roads and bike and pedestrian connections as outlined in Council plans and policies; and
 - (d) the intent of this schedule and all applicable Council policies and guidelines.

3.2.2 Building Form and Placement

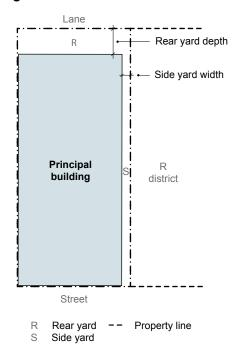
| | Regulations | Sub-Area B |
|---------|---|------------|
| 3.2.2.1 | Maximum building height | 18.3 m |
| 3.2.2.2 | Minimum side yard width for a side yard that: | |
| | (a) adjoins a site located in an R district, without the intervention of a lane | 1.5 m |

| | (b) does not adjoin a site located in an R district | not required |
|---------------------------------|---|--------------|
| 3.2.2.3 Minimum rear yard depth | | 3.1 m |

Building Height

- 3.2.2.4 The Director of Planning or Development Permit Board may increase the maximum building height to a height not exceeding 30.5 m if the Director of Planning or Development Permit Board considers:
 - (a) the relationship of the development with nearby residential districts;
 - (b) the impact of the height, bulk and siting of the building on daylight access and visual privacy of developments in nearby residential districts; and
 - (c) the intent of this schedule, all applicable Council policies and guidelines, and the submission of any advisory group, property owner or tenant.

Diagram: Building placement for principal building



Side Yard

3.2.2.5 Despite the minimum side yard width in section 3.2.2.2(b) above, where a side yard is provided, although not required, the minimum side yard width is 0.9 m.

Rear Yard

- 3.2.2.6 Despite the minimum rear yard depth in section 3.2.2.3 above, where the rear of a site abuts a lane, the required minimum rear yard depth will be decreased by the distance between the rear property line and the ultimate centre line of the lane.
- 3.2.2.7 The Director of Planning may waive the requirement to provide a rear yard if the Director of Planning is satisfied that:
 - (a) the site is located within an area where rear access to the site and adjacent sites is not likely to be required; and
 - (b) the site is sufficiently large to provide adequate open space.

4 GENERAL REGULATIONS

All uses in this district are subject to the following regulations.

4.1 Amenity Shares and Affordable Housing Shares

- 4.1.1 For the purposes of this schedule, amenity has the same meaning set out in **Schedule F: Affordable Housing Share and Amenity Share Cost Schedule** of this by-law.
- 4.1.2 For the purposes of this schedule, the cost of an amenity share or affordable housing share is the amount specified per m² in **Schedule F: Affordable Housing and Amenity Share Cost Schedule** of this by-law for the I-3 zoning district.

4.2 Computation of Floor Area

- 4.2.1 Computation of floor area must include all floors of all buildings including accessory buildings, both above and below ground level, measured to the extreme outer limits of the building.
- 4.2.2 Computation of floor area must exclude:
 - (a) balconies and decks, and any other appurtenances that the Director of Planning considers similar to the foregoing, provided that the total area of these exclusions does not exceed 12% of the permitted floor area:
 - (b) patios and roof decks, if the Director of Planning considers the impact on privacy and overlook;
 - (c) where floors are used for off-street parking and loading, the taking on or discharging of passengers, bicycle storage, heating and mechanical equipment, or uses that the Director of Planning considers similar to the foregoing, those floors or portions thereof, which are located:
 - (i) at or below base surface, provided that the maximum exclusion for a parking space does not exceed 7.3 m in length, or
 - (ii) above base surface and where developed as off-street parking are contained in an accessory building located in the rear yard, provided that the maximum exclusion for a parking space does not exceed 7.3 m in length;
 - (d) amenity areas for the social and recreational enjoyment of residents and employees, or providing a service to the public, including facilities for general fitness, general recreation and child day care, provided that:
 - (i) the total area being excluded does not exceed the lesser of 20% of the permitted floor area or 100 m², and
 - (ii) in the case of a child day care facility, the Director of Planning is satisfied that there is a need for a child day care facility in the building or in the immediate neighbourhood; and

(e) storage area associated with an artist studio - class B where the area is provided below the base surface, to a maximum exclusion of 20 m² for each artist studio - class B.

4.3 Yards and Setbacks: Measurement

4.3.1 For the purposes of calculating the minimum front setback, the height of portions of buildings will be measured from a plane formed by the lines extending horizontally back from the property line at grade.

4.4 Building Depth and Building Width: Measurement

- 4.4.1 Building depth is measured in a straight line parallel to the side property line, from the front exterior wall to the rear exterior wall at street grade.
- 4.4.2 Building width is measured in a straight line parallel to the front property line, from the 2 side exterior walls at grade.

4.5 Daylight Access and Visual Privacy

- 4.5.1 For the purposes of sections 3.1.2.10(b) and 3.2.2.4(b) of this schedule:
 - (a) daylight access can be adequately maintained if there is no shadow impact at 10 a.m., noon and 2 p.m. on September 21 and March 21; and
 - (b) visual privacy can be achieved by separating building facades by 24.4 m.

4.6 External Design

- 4.6.1 Any fence, wall, or landscaping located along the street property line abutting a street but not a lane must facilitate pedestrian interest to the satisfaction of the Director of Planning.
- 4.6.2 All garbage and recycling containers must be enclosed, located, or screened so as not to be visible from the centre line of an abutting street.

I-4

District Schedule

1 INTENT AND OVERVIEW

1.1 Intent

The Railtown Historic Industrial District is one of the city's original industrial districts. The precinct has a distinct industrial character defined by its collection of historic building forms, building material, proximity to the Port of Vancouver and unique street pattern.

The intent of this schedule is to permit industrial and other uses that are generally incompatible when situated in or near residential districts but are beneficial because they provide industrial employment opportunities and serve a useful or necessary function in the city. Creative products manufacturing is a permitted industrial use. A limited number of office uses that are compatible with or complement light industrial uses are also permitted. The retention or conservation of historic buildings and features is encouraged.

1.2 Overview

The table below provides an overview of outright and conditional approval uses in the I-4 district, categorized by the minimum site area required, where applicable. Applicable density, form and placement regulations in section 3 of this schedule are cross-referenced in the third column.

| Minimum Site Area | Use | Density, Form and Placement Regulations |
|----------------------|--|---|
| | All uses in section 2.1 of this schedule | 3.1 |

2 USE REGULATIONS

2.1 Outright and Conditional Approval Uses

All outright and conditional approval uses are subject to all other provisions of this by-law, including Section 2, Section 10 and Section 11, and compliance with the regulations of this schedule including section 2.2.

The uses identified in the table below as outright approval uses are permitted in this district and will be issued a permit.

The uses identified in the table below as conditional approval uses may be approved in this district by the Director of Planning or Development Permit Board, with or without conditions, if the Director of Planning or Development Permit Board considers:

- (a) the intent of this schedule and all applicable Council policies and guidelines; and
- (b) the submission of any advisory group, property owner or tenant.

Uses are listed under their general land use category. Applicable use-specific regulations in section 2.2 of this schedule are cross-referenced in the third column. Cross-references to applicable use-specific regulations are provided for information purposes only and do not form part of this by-law.

| Use | Approval | Use-Specific Regulations | |
|---|-------------|--------------------------|--|
| Cultural and Recreational Uses | | | |
| Artist Studio - Class A, | Outright | 2.2.1 | |
| Artist Studio - Class B, provided that the use must not be combined with a Residential Unit | Outright | 2.2.1 | |
| Artist Studio - Class B, not permitted as an outright approval use | Conditional | | |
| Arts and Culture Event | Outright | 2.2.1 | |
| Park or Playground | Conditional | | |
| Dwelling Uses | | | |
| Dwelling Unit | Conditional | 2.2.2 | |
| Residential Unit associated with and forming an integral part of an Artist Studio, limited to Artist Studio - Class B | Conditional | 2.2.3 | |
| Institutional Uses | | | |
| Ambulance Station | Conditional | | |
| Child Day Care Facility | Conditional | | |
| Public Authority Use | Conditional | | |
| Social Service Centre | Conditional | | |
| Manufacturing Uses | | | |
| Bakery Products Manufacturing | Outright | 2.2.1 | |
| Batteries Manufacturing | Outright | 2.2.1 | |
| Brewing or Distilling | Conditional | | |
| Chemicals or Chemical Products Manufacturing - Class A | Conditional | | |
| Chemicals or Chemical Products Manufacturing - Class B | Outright | 2.2.1 | |
| Clothing Manufacturing | Outright | 2.2.1 | |
| Creative Products Manufacturing | Outright | 2.2.1 | |

| | | Use-Specific |
|---|-------------|--------------|
| Use | Approval | Regulations |
| Dairy Products Manufacturing | Outright | 2.2.1 |
| Electrical Products or Appliances Manufacturing | Outright | 2.2.1 |
| Food or Beverage Products Manufacturing - Class A | Conditional | |
| Food or Beverage Products Manufacturing - Class B | Outright | 2.2.1 |
| Furniture or Fixtures Manufacturing | Outright | 2.2.1 |
| Ice Manufacturing | Outright | 2.2.1 |
| Information Communication Technology Manufacturing | Outright | 2.2.1 |
| Jewellery Manufacturing | Outright | 2.2.1 |
| Leather Products Manufacturing | Outright | 2.2.1 |
| Linoleum or Coated Fabrics Manufacturing | Conditional | |
| Machinery or Equipment Manufacturing | Outright | 2.2.1 |
| Metal Products Manufacturing - Class A | Conditional | |
| Metal Products Manufacturing - Class B | Outright | 2.2.1 |
| Miscellaneous Products Manufacturing - Class A | Conditional | |
| Miscellaneous Products Manufacturing - Class B | Outright | 2.2.1 |
| Motor Vehicle Parts Manufacturing | Outright | 2.2.1 |
| Non-Metallic Mineral Products Manufacturing - Class A | Conditional | |
| Non-Metallic Mineral Products Manufacturing - Class B | Outright | 2.2.1 |
| Paper Products Manufacturing | Outright | 2.2.1 |
| Plastic Products Manufacturing | Outright | 2.2.1 |
| Printing or Publishing | Outright | 2.2.1 |
| Rubber Manufacturing | Conditional | |
| Rubber Products Manufacturing | Outright | 2.2.1 |
| Shoes or Boots Manufacturing | Outright | 2.2.1 |
| Textiles or Knit Goods Manufacturing | Outright | 2.2.1 |
| Tobacco Products Manufacturing | Outright | 2.2.1 |
| Transportation Equipment Manufacturing | Outright | 2.2.1 |
| Vegetable Oil Manufacturing | Conditional | |
| Wood Products Manufacturing - Class A | Conditional | |
| Wood Products Manufacturing - Class B | Outright | 2.2.1 |
| Office Uses | | |
| General Office | Conditional | 2.2.4 |
| Parking Uses | | |
| Parking Uses | Conditional | |

| Use | Approval | Use-Specific Regulations |
|---|-------------|--------------------------|
| Retail Uses | | |
| Farmers' Market | Conditional | 2.2.5 |
| Public Bike Share | Conditional | |
| Retail Store | Conditional | 2.2.6 |
| Service Uses | | |
| Animal Clinic | Outright | 2.2.1 |
| Catering Establishment | Outright | 2.2.1 |
| Laboratory | Conditional | |
| Laundry or Cleaning Plant | Outright | 2.2.1 |
| Motor Vehicle Repair Shop | Outright | 2.2.1 |
| Motor Vehicle Wash | Conditional | |
| Photofinishing or Photography Laboratory | Conditional | |
| Photofinishing or Photography Studio | Conditional | |
| Print Shop | Conditional | |
| Production or Rehearsal Studio | Outright | 2.2.1 |
| Repair Shop - Class A | Outright | 2.2.1 |
| Repair Shop - Class B | Conditional | |
| Restaurant - Class 1 | Conditional | |
| School - Vocational or Trade | Outright | 2.2.1 |
| Sign Painting Shop | Conditional | |
| Work Shop | Outright | 2.2.1 |
| Transportation and Storage Uses | | |
| Cold Storage Plant | Outright | 2.2.1 |
| Packaging Plant | Outright | 2.2.1 |
| Storage Warehouse | Outright | 2.2.1 |
| Storage Yard | Conditional | 2.2.7 |
| Taxicab or Limousine Station | Conditional | |
| Truck Terminal or Courier Depot | Conditional | |
| Weighing or Inspection Station | Conditional | |
| Works Yard | Conditional | |
| Utility and Communication Uses | | |
| Public Utility | Outright | 2.2.1 |
| Public Utility, not permitted as an outright approval use | Conditional | |
| Radiocommunication Station | Outright | 2.2.1 |

| Use | Approval | Use-Specific Regulations |
|--|-------------|-----------------------------|
| Recycling Depot | Conditional | |
| Wholesale Uses | | |
| Lumber and Building Materials Establishment | Conditional | |
| Wholesaling - Class A | Outright | 2.2.1 |
| Wholesaling - Class B | Outright | 2.2.1, 2.2.8 |
| uncategorized | | |
| Accessory Buildings, customarily ancillary to any use listed in this section 2.1 | Outright | 2.2.1, 2.2.9 |
| Accessory Buildings, customarily ancillary to any use listed in this section 2.1 and not permitted as an outright approval use | Conditional | |
| Accessory Uses, customarily ancillary to any outright approval use listed in this section 2.1 | Outright | 2.2.1, 2.2.10 |
| Accessory Uses, customarily ancillary to any conditional approval use listed in this section 2.1 | Conditional | 2.2.11 |
| Any other use that is not specifically listed and defined as a use in Section 2 of this by-law | Conditional | 2.2.12 |
| Any outright approval use listed in this section 2.1 that does not comply with section 2.2.1 of this schedule | Conditional | |
| Deposition or extraction of material, which alters the configuration of the land | Conditional | |

2.2 Use-Specific Regulations

- 2.2.1 Outright approval uses listed in section **2.1** of this schedule must not involve:
 - (a) the bulk storage of: compressed gas, petroleum, coal tar products or derivatives; explosives; fertilizer; fish oil or meal; industrial chemicals; junk; lime; matches; paints; scrap; varnishes; or vegetable oil or fat; or
 - (b) the keeping of live animals, live poultry or other fowl, except for animal clinic.
- 2.2.2 Dwelling unit may be permitted in combination with any use listed in section 2.1 of this schedule if:
 - (a) it is for a caretaker or other person similarly employed; and
 - (b) such dwelling unit is considered to be essential to the operation of the business or establishment.
- 2.2.3 Residential unit associated with and forming an integral part of an artist studio, limited to artist studio class B, may be permitted if:
 - (a) the change of use applies to floor area existing as of May 2, 2017; and

- (b) additions are limited to a maximum of 10% of the existing floor area.
- 2.2.4 General office may not include the offices of accountants, lawyers, notary publics, or real estate, advertising, insurance, travel and ticket agencies.
- 2.2.5 Farmers' market may be permitted if the Director of Planning considers the appropriateness of the use with respect to compatibility with nearby sites, parking, traffic, noise, hours of operation, size of facility and pedestrian amenity.
- 2.2.6 Retail store is limited to:
 - (a) retail store for the renting of merchandise in which the exclusive use of at least 50% of the gross floor area is for the storage of inventory; and
 - (b) limited service food establishment, which means the use of premises for the primary purpose of selling, or selling and serving, prepared food to the public during all hours of operation, where:
 - (i) the premises include not more than 16 indoor or outdoor seats for customers consuming food purchased on the premises,
 - (ii) customers may also purchase food for take-out, and
 - (iii) live entertainment is not available.
- 2.2.7 Storage yard must be enclosed by a suitable fence that is painted and neatly maintained at all times.
- 2.2.8 Wholesaling class B is permitted as an outright approval use if the gross floor area does not exceed 500 m².
- 2.2.9 Accessory buildings customarily ancillary to any use listed in section **2.1** of this schedule are permitted as an outright approval use if:
 - (a) no accessory building exceeds 3.7 m in height, measured to:
 - the highest point of a flat roof,
 - (ii) the deck line of a mansard roof, or
 - (iii) the mean height between the eaves and the ridge of a gable, hip or gambrel roof,
 - provided that no portion of an accessory building exceeds 4.6 m in building height; and
 - (b) the total floor area of all accessory buildings, measured to the extreme outer limits of the building, does not exceed 10% of the total site area.
- 2.2.10 Accessory uses customarily ancillary to any outright approval use listed in section **2.1** of this schedule are permitted, except that:
 - (a) accessory retail use:

- (i) must not be combined with wholesale use,
- (ii) is limited to the lesser of 33.3% of the gross floor area of the principal and accessory uses combined or 500 m², and
- (iii) must be separated from the floor area of all other uses by a wall, other than accessory retail use associated with an artist studio; and
- (b) all uses other than accessory retail use must not be accessible to the public.
- 2.2.11 Accessory uses customarily ancillary to any conditional approval use listed in section **2.1** of this schedule must comply with the provisions in section **2.2.10** above.
- 2.2.12 Any other use that is not specifically listed and defined as a use in **Section 2** of this by-law may be permitted as a conditional approval use if the Director of Planning considers the use to be comparable in nature to the uses listed in section **2.1** of this schedule, having regard to the intent of this schedule.

3 DENSITY, FORM AND PLACEMENT REGULATIONS

This section contains density, form and placement regulations organized by use.

3.1 All Uses

All uses in this district are subject to the following regulations.

3.1.1 Density and Floor Area

- 3.1.1.1 The maximum floor space ratio is 5.00, subject to the following allocations:
 - (a) the maximum floor space ratio is 5.00 for manufacturing uses, transportation and storage uses, wholesaling class A, wholesaling class B, and artist studio class B; and
 - (b) the maximum floor space ratio for production or rehearsal studio, office uses and all other uses combined is 2.50, or 3.00 in a building existing as of May 2, 2017, except that:
 - (i) the maximum floor space ratio for office uses and all other uses combined is 1.00, or 1.50 in a building existing as of May 2, 2017,
 - (ii) the floor area for office uses must not exceed 25% of the gross floor area of all principal and accessory uses combined, or 33.3% in a building existing as of May 2, 2017,
 - (iii) the floor area for retail uses, including accessory retail use, must not exceed 500 m²,
 - (iv) the floor area for restaurant class 1 must not exceed 150 m², and
 - (v) the floor area for a lounge use accessory to brewing or distilling must not exceed:
 - (A) 80 m² for any portion of the lounge use located within the principal building, and
 - (B) 80 m² for any portion of the lounge use located outside the principal building.

3.1.2 Building Form and Placement

| | Regulations | I-4 |
|---------|-------------------------|--------|
| 3.1.2.1 | Maximum building height | 30.5 m |
| 3.1.2.2 | Minimum rear yard depth | 3.1 m |

Rear Yard

3.1.2.3 Despite the minimum rear yard depth in section **3.1.2.2** above, where the rear of a site abuts a lane, the required minimum rear yard depth will be decreased by the distance between the rear property line and the ultimate centre line of the lane.

- 3.1.2.4 The Director of Planning may waive the requirement to provide a rear yard if the Director of Planning is satisfied that:
 - (a) the site is located within an area where rear access to the site and adjacent sites is not likely to be required; and
 - (b) the site is sufficiently large to provide adequate open space.

4 GENERAL REGULATIONS

All uses in this district are subject to the following regulations.

4.1 Computation of Floor Area

- 4.1.1 Computation of floor area must include all floors of all buildings including accessory buildings, both above and below ground level, measured to the extreme outer limits of the building.
- 4.1.2 Computation of floor area must exclude:
 - (a) balconies and decks, and any other appurtenances that the Director of Planning considers similar to the foregoing, provided that the total area of these exclusions does not exceed 12% of the permitted floor area:
 - (b) patios and roof decks, if the Director of Planning considers the impact on privacy and overlook;
 - (c) where floors are used for off-street parking and loading, the taking on or discharging of passengers, bicycle storage, heating and mechanical equipment, or uses that the opinion of the Director of Planning considers similar to the foregoing, those floors or portions thereof, which are located:
 - (i) at or below base surface, provided that the maximum exclusion for a parking space does not exceed 7.3 m in length, or
 - (ii) above base surface and where developed as off-street parking are contained in an accessory building located in the rear yard, provided that the maximum exclusion for a parking space does not exceed 7.3 m in length;
 - (d) amenity areas for the social and recreational enjoyment of employees, or providing a service to the public, including facilities for general fitness, general recreation and child day care, provided that:
 - (i) the total area being excluded does not exceed the lesser of 20% of the permitted floor area or 100 m², and
 - (ii) in the case of a child day care facility, the Director of Planning is satisfied that there is a need for a child day care facility in the building or in the immediate neighbourhood; and
 - (e) storage area associated with an artist studio class B where the area is provided below the base surface, to a maximum exclusion of 20 m² for each artist studio class B.

IC-1

District Schedule

1 INTENT AND OVERVIEW

1.1 Intent

The intent of this schedule is to permit light industrial uses, including those with a significant amount of research and development activity, that are generally compatible with one another and with adjoining residential or commercial districts. Commercial uses compatible with and complementing light industrial uses are also permitted.

The intent of external design regulations for sites on Main Street is to achieve a form of development compatible with the function and character of abutting major streets, and specifically to achieve building continuity along major streets in the district.

1.2 Overview

The table below provides an overview of outright and conditional approval uses in the IC-1 district, categorized by the minimum site area required, where applicable. Applicable density, form and placement regulations in section 3 of this schedule are cross-referenced in the third column.

| Minimum Site Area | Use | Density, Form and Placement Regulations |
|----------------------|--|---|
| | All uses in section 2.1 of this schedule | 3.1 |

2 USE REGULATIONS

2.1 Outright and Conditional Approval Uses

All outright and conditional approval uses are subject to all other provisions of this by-law, including Section 2, Section 10 and Section 11, and compliance with the regulations of this schedule including section 2.2.

The uses identified in the table below as outright approval uses are permitted in these districts and will be issued a permit.

The uses identified in the table below as conditional approval uses may be approved in these districts by the Director of Planning or Development Permit Board, with or without conditions, if the Director of Planning or Development Permit Board considers:

- (a) the intent of this schedule and all applicable Council policies and guidelines; and
- (b) the submission of any advisory group, property owner or tenant.

Uses are listed under their general land use category. Applicable use-specific regulations in section 2.2 of this schedule are cross-referenced in the third column. Cross-references to applicable use-specific regulations are provided for information purposes only and do not form part of this by-law.

| Use | Approval | Use-Specific Regulations |
|---|-------------|-----------------------------|
| Agricultural Uses | | |
| Urban Farm - Class B | Conditional | 2.2.1 |
| Cultural and Recreational Uses | | |
| Artist Studio - Class A, provided that the use must not be combined with a Residential Unit | Outright | 2.2.2 |
| Artist Studio - Class A, not permitted as an outright approval use | Conditional | 2.2.1 |
| Artist Studio - Class B | Conditional | 2.2.1 |
| Arts and Culture Event | Outright | 2.2.2 |
| Club | Conditional | 2.2.1 |
| Fitness Centre | Conditional | 2.2.1 |
| Park or Playground | Conditional | 2.2.1 |
| Dwelling Uses | | |
| Dwelling Unit | Conditional | 2.2.1, 2.2.3 |
| Residential Unit associated with and forming an integral part of an Artist Studio | Conditional | 2.2.1, 2.2.4 |
| Institutional Uses | | |
| Ambulance Station | Conditional | 2.2.1 |
| Public Authority Use | Conditional | 2.2.1 |
| Social Service Centre | Conditional | 2.2.1 |
| Manufacturing Uses | | |
| Bakery Products Manufacturing | Outright | 2.2.2 |
| Batteries Manufacturing | Outright | 2.2.2 |
| Brewing or Distilling | Conditional | 2.2.1 |
| Chemicals or Chemical Products Manufacturing - Class A | Conditional | 2.2.1 |
| Chemicals or Chemical Products Manufacturing - Class B | Outright | 2.2.2 |
| Clothing Manufacturing | Outright | 2.2.2 |

| Use | Approval | Use-Specific |
|---|-------------|-------------------|
| Dainy Bradueta Manufacturing | | Regulations 2.2.2 |
| Dairy Products Manufacturing | Outright | 2.2.2 |
| Electrical Products or Appliances Manufacturing | Outright | |
| Food or Beverage Products Manufacturing - Class A | Conditional | 2.2.1 |
| Food or Beverage Products Manufacturing - Class B | Outright | 2.2.2 |
| Furniture or Fixtures Manufacturing | Outright | 2.2.2 |
| Ice Manufacturing | Outright | 2.2.2 |
| Information Communication Technology Manufacturing | Outright | 2.2.2 |
| Jewellery Manufacturing | Outright | 2.2.2 |
| Leather Products Manufacturing | Outright | 2.2.2 |
| Linoleum or Coated Fabrics Manufacturing | Conditional | 2.2.1 |
| Machinery or Equipment Manufacturing | Conditional | 2.2.1 |
| Metal Products Manufacturing - Class B | Conditional | 2.2.1 |
| Miscellaneous Products Manufacturing - Class A | Conditional | 2.2.1 |
| Miscellaneous Products Manufacturing - Class B | Outright | 2.2.2 |
| Motor Vehicle Parts Manufacturing | Conditional | 2.2.1 |
| Non-Metallic Mineral Products Manufacturing - Class A | Conditional | 2.2.1 |
| Non-Metallic Mineral Products Manufacturing - Class B | Outright | 2.2.2 |
| Paper Products Manufacturing | Outright | 2.2.2 |
| Plastic Products Manufacturing | Outright | 2.2.2 |
| Printing or Publishing | Outright | 2.2.2 |
| Rubber Manufacturing | Conditional | 2.2.1 |
| Rubber Products Manufacturing | Outright | 2.2.2 |
| Shoes or Boots Manufacturing | Outright | 2.2.2 |
| Textiles or Knit Goods Manufacturing | Conditional | 2.2.1 |
| Tobacco Products Manufacturing | Outright | 2.2.2 |
| Transportation Equipment Manufacturing | Conditional | 2.2.1 |
| Vegetable Oil Manufacturing | Conditional | 2.2.1 |
| Wood Products Manufacturing - Class B | Outright | 2.2.2 |
| Office Uses | | |
| General Office | Outright | 2.2.2 |
| Parking Uses | | |
| Parking Uses | Conditional | 2.2.1 |
| Retail Uses | | |
| Farmers' Market | Conditional | 2.2.1, 2.2.5 |

| Use | Approval | Use-Specific |
|--|-------------|-------------------|
| Furniture or Appliance Store | | Regulations 2.2.2 |
| Furniture or Appliance Store | Outright | |
| Gasoline Station - Full Serve | Outright | 2.2.2 |
| Gasoline Station - Split Island | Conditional | 2.2.1 |
| Public Bike Share | Conditional | 2.2.1 |
| Retail Store | Outright | 2.2.2 |
| Vehicle Dealer | Outright | 2.2.2 |
| Service Uses | | |
| Animal Clinic | Outright | 2.2.2 |
| Auction Hall | Conditional | 2.2.1 |
| Catering Establishment | Outright | 2.2.2 |
| Laboratory | Outright | 2.2.2 |
| Laundry or Cleaning Plant | Outright | 2.2.2 |
| Motor Vehicle Repair Shop | Outright | 2.2.2 |
| Motor Vehicle Wash | Outright | 2.2.2 |
| Photofinishing or Photography Laboratory | Outright | 2.2.2 |
| Photofinishing or Photography Studio | Outright | 2.2.2 |
| Print Shop | Outright | 2.2.2 |
| Production or Rehearsal Studio | Outright | 2.2.2 |
| Repair Shop - Class A | Outright | 2.2.2 |
| Repair Shop - Class B | Outright | 2.2.2 |
| Restaurant - Class 1 | Outright | 2.2.2, 2.2.6 |
| School - Arts or Self-Improvement | Outright | 2.2.2 |
| School - Business | Outright | 2.2.2 |
| School - Vocational or Trade | Outright | 2.2.2 |
| Sign Painting Shop | Outright | 2.2.2 |
| Work Shop | Outright | 2.2.2 |
| Transportation and Storage Uses | | |
| Booming Ground | Conditional | 2.2.1 |
| Cold Storage Plant | Outright | 2.2.2 |
| Marine Terminal or Berth | Conditional | 2.2.1 |
| Mini-Storage Warehouse | Conditional | 2.2.1 |
| Packaging Plant | Outright | 2.2.2 |
| Storage Warehouse | Outright | 2.2.2 |
| Storage Yard | Conditional | 2.2.1 |

| | | Use-Specific |
|--|-------------|---------------|
| Use | Approval | Regulations |
| Taxicab or Limousine Station | Conditional | 2.2.1 |
| Truck Terminal or Courier Depot | Conditional | 2.2.1 |
| Weighing or Inspection Station | Conditional | 2.2.1 |
| Works Yard | Conditional | 2.2.1 |
| Utility and Communication Uses | | |
| Public Utility | Conditional | 2.2.1 |
| Radiocommunication Station | Outright | 2.2.2 |
| Recycling Depot | Conditional | 2.2.1 |
| Wholesale Uses | | |
| Cardlock Fuel Station | Conditional | 2.2.1 |
| Lumber and Building Materials Establishment | Outright | 2.2.2 |
| Wholesaling - Class A | Outright | 2.2.2 |
| Wholesaling - Class B | Outright | 2.2.2 |
| uncategorized | | |
| Accessory Buildings, customarily ancillary to any use listed in this section 2.1 | Outright | 2.2.2, 2.2.7 |
| Accessory Uses, customarily ancillary to any outright approval use listed in this section 2.1, other than accessory retail use in combination with outright approval wholesale uses listed in this section 2.1 | Outright | 2.2.2, 2.2.8 |
| Accessory Uses, customarily ancillary to any conditional approval use listed in this section 2.1 | Conditional | 2.2.1, 2.2.9 |
| Accessory Uses, customarily ancillary to any use listed in this section 2.1 and not permitted as an outright approval use or otherwise permitted as a conditional approval use | Conditional | 2.2.1 |
| Any other use that is not specifically listed and defined as a use in Section 2 of this by-law | Conditional | 2.2.1, 2.2.10 |
| Any outright approval use listed in this section 2.1 that does not comply with section 2.2.2(a) of this schedule | Conditional | 2.2.1 |

2.2 Use-Specific Regulations

- 2.2.1 Conditional approval uses listed in section **2.1** of this schedule:
 - (a) except for cardlock fuel station, gasoline station split island, and outdoor eating area in combination with a club, must be carried on wholly within a completely enclosed building unless appropriate measures are taken, to the satisfaction of the Director of Planning, to eliminate any dangerous, injurious, noxious or otherwise objectionable impact that could adversely affect the surrounding area

- and adjoining non-industrial districts and, in the case of outdoor eating area, subject to any conditions that the Director of Planning considers necessary, having regard to the area and location of the eating area with respect to adjoining sites, the hours of operation and the intent of this schedule;
- (b) must not involve the bulk storage, pending ultimate distribution off-site, of: compressed gas, petroleum, coal tar products or derivatives, except for cardlock fuel station and gasoline station - split island; explosives, fireworks, ammunition, matches, or flares; radioactive material; or rags or cotton waste;
- (c) may involve the storage of the following only if they are wholly within a completely enclosed building: fish, fish oil or meal, animal oil or fat, or vegetable oil; fungicides, herbicides or pesticides; grain, hops or sugar; paint, varnish, oil shellac or turpentine; scrap; or toxic or corrosive chemicals or acids;
- (d) may involve the storage of goods or materials only if they are wholly within a completely enclosed building, unless the yard or portion of the yard containing the goods or materials is enclosed by a suitable fence or wall restricting public access; and
- (e) may involve the storage of goods or materials or the placement of machinery or of refuse or garbage receptacles only if they are wholly within a completely enclosed building, unless they are adequately screened from view from any adjacent R district, or any R district across an adjacent street or lane, by evergreen planting, wall, or fence and related landscaping that is acceptable to the Director of Planning.
- 2.2.2 Outright approval uses listed in section **2.1** of this schedule:
 - (a) except for arts and culture event gasoline station full serve, lumber and building materials establishment, and outdoor eating area in combination with a restaurant or retail store, must be carried on wholly within a completely enclosed building, except for off-street parking and loading, heating or mechanical equipment, or other facilities or equipment that the Director of Planning considers similar to the foregoing and, in the case of outdoor eating area, subject to any conditions that the Director of Planning considers necessary, having regard to the area and location of the eating area with respect to adjoining sites, the hours of operation and the intent of this schedule; and
 - (b) must not involve the bulk storage, pending ultimate distribution off-site, of: compressed gas, petroleum, coal tar products or derivatives, except for gasoline station full serve; explosives, fireworks, ammunition, matches, or flares; radioactive material; or rags or cotton waste.
- 2.2.3 Dwelling unit may be permitted in combination with any use listed in section 2.1 of this schedule if:
 - (a) it is for a caretaker or other person similarly employed; and
 - (b) such dwelling unit is considered to be essential to the operation of the business or establishment.
- 2.2.4 Residential unit associated with and forming an integral part of an artist studio may be permitted if:
 - (a) the change of use applies to floor area existing as of February 26, 2013; and
 - (b) additions are limited to a maximum of 10% of the existing floor area.

- 2.2.5 Farmers' market may be permitted if the Director of Planning considers the appropriateness of the use with respect to compatibility with nearby sites, parking, traffic, noise, hours of operation, size of facility and pedestrian amenity.
- 2.2.6 Restaurant class 1 is permitted as an outright approval use if the floor area does not exceed 65 m².
- 2.2.7 Accessory buildings customarily ancillary to any use listed in section **2.1** of this schedule are permitted as an outright approval use if:
 - (a) no accessory building exceeds 3.7 m in height, measured to:
 - (i) the highest point of a flat roof,
 - (ii) the deck line of a mansard roof, or
 - (iii) the mean height between the eaves and the ridge of a gable, hip or gambrel roof,
 - provided that no portion of an accessory building exceeds 4.6 m in building height;
 - (b) an accessory building is located:
 - (i) in the rear yard, and
 - (ii) at least 3.1 m from the ultimate centre line of any rear or flanking lane; and
 - (c) the total floor area of an accessory building, measured to the extreme outer limits of the building, does not exceed 10% of the total site area.
- 2.2.8 Accessory uses customarily ancillary to any outright approval use listed in section 2.1 of this schedule, other than accessory retail use in combination with outright approval wholesale uses listed in section 2.1 of this schedule, are permitted if:
 - (a) the total floor area of all accessory uses does not exceed 33.3% of the gross floor area of the principal and accessory uses combined, unless the accessory use is permitted as an outright approval use pursuant to section 2.1 of this schedule; and
 - (b) the floor area in accessory retail use, other than accessory retail use associated with an artist studio, is separated from the floor area in all other uses by a wall, and the other uses are not accessible to the public.
- 2.2.9 Accessory uses customarily ancillary to any conditional approval use listed in section **2.1** of this schedule must comply with the provisions of section **2.2.8** above.
- 2.2.10 Any other use that is not specifically listed and defined as a use in **Section 2** of this by-law may be permitted as a conditional approval use if the Director of Planning considers the use to be comparable in nature to the uses listed in section **2.1** of this schedule, having regard to the intent of this schedule.

3 DENSITY, FORM AND PLACEMENT REGULATIONS

This section contains density, form and placement regulations organized by use.

3.1 All Uses

All uses in these districts are subject to the following regulations.

3.1.1 Density and Floor Area

- 3.1.1.1 The maximum floor space ratio is 3.00, subject to the following allocations:
 - (a) the maximum floor space ratio is 3.00 for manufacturing uses, transportation and storage uses, and wholesaling class A; and
 - (b) the maximum floor space ratio is 1.00 for all other uses combined, except that:
 - (i) the maximum floor space ratio may be increased to 1.50 for any office use ancillary to a manufacturing use, if:
 - (A) the principal use or uses only includes manufacturing, and
 - (B) the total floor area of all accessory uses does not exceed 50% of the gross floor area of all principal and accessory uses combined,
 - (ii) the floor area for retail uses, including accessory retail use, must not exceed 1000 m², and
 - (iii) the floor area for a lounge use accessory to brewing or distilling must not exceed:
 - (A) 80 m² for any portion of the lounge use located within the principal building, and
 - (B) 80 m² for any portion of the lounge use located outside the principal building.

3.1.2 Building Form and Placement

| | Regulations | IC-1 |
|---------|--|--------------|
| 3.1.2.1 | Maximum building height | 18.3 m |
| 3.1.2.2 | Minimum side yard width for a side yard that: | |
| | (a) adjoins a site located in any R district, without the intervention of a lane | 1.5 m |
| | (b) does not adjoin a site located in an R district | not required |
| 3.1.2.3 | Minimum rear yard depth | 3.1 m |

Building Height

- 3.1.2.4 Despite the maximum building height in section 3.1.2.1 above, in the case of a building or part of a building on Main Street, the maximum building height at the street property line is 12.2 m and:
 - (a) no portion of the building may protrude above an envelope formed by a vertical line at the street property line and a plane formed by an angle of 135 degrees measured from the vertical and having its vertex at the maximum building height permitted at the street property line; and
 - (b) in the case of a corner site, the provisions of section 3.1.2.4(a) above apply at both street property lines.

Side Yard

3.1.2.5 Despite the minimum side yard width in section 3.1.2.2(b) above, where a side yard is provided, although not required, the minimum side yard width is 0.9 m.

Rear Yard

- 3.1.2.6 Despite the minimum rear yard depth in section 3.1.2.3 above, where the rear of a site abuts a lane, the required minimum rear yard depth will be decreased by the distance between the rear property line and the ultimate centre line of the lane.
- 3.1.2.7 The Director of Planning may waive the requirement to provide a rear yard if the Director of Planning is satisfied that the site is located within an area where rear access to the site and adjacent sites is not likely to be required.

Diagram: Building placement for principal building

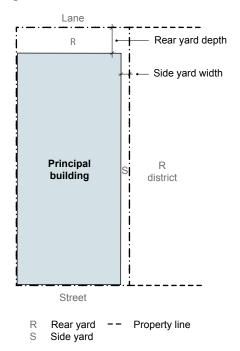
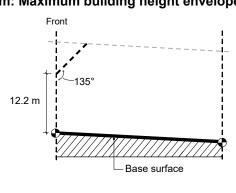
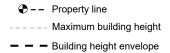


Diagram: Maximum building height envelope





4 GENERAL REGULATIONS

All uses in these districts are subject to the following regulations.

4.1 Computation of Floor Area

- 4.1.1 Computation of floor area must include all floors of all buildings including accessory buildings, both above and below ground level, measured to the extreme outer limits of the building.
- 4.1.2 Computation of floor area must exclude:
 - (a) balconies and decks, and any other appurtenances that the Director of Planning considers similar to the foregoing, provided that the total area of these exclusions does not exceed 12% of the permitted floor area:
 - (b) patios and roof decks, if the Director of Planning considers the impact on privacy and overlook;
 - (c) where floors are used for off-street parking and loading, the taking on or discharging of passengers, bicycle storage, heating and mechanical equipment, or uses that the Director of Planning considers similar to the foregoing, those floors or portions thereof, which are located at or below base surface, provided that the maximum exclusion for a parking space does not exceed 7.3 m in length;
 - (d) amenity areas, including child day care facilities, recreation facilities and meeting rooms accessory to a dwelling use, to a maximum area of 10% of the total permitted floor area; and
 - (e) storage area associated with an artist studio where the area is provided below the base surface, to a maximum exclusion of 20 m² for each artist studio.

4.2 External Design

- 4.2.1 This section 4.2 applies to sites on Main Street.
- 4.2.2 For the purposes of this section **4.2**, the street property line is the property line along an abutting street but not a lane.
- 4.2.3 Building continuity must be achieved at the street property line as follows:
 - (a) no yard is permitted along a street property line, except for a required setback, side or rear yard, and yard established by building line;
 - (b) the first storey must include the main pedestrian entrance and facilities serving the public, such as reception area or lobby and showroom or display area, which must be oriented with maximum visibility to the abutting street or, in the case of a corner site, the widest abutting street;
 - (c) where a building occupies a corner site, architectural features, lighting, signage, and related facade characteristics must be located so as to orient the building to the widest abutting street;

- (d) transparent window area must comprise at least 80% of the exterior wall surface of the first storey along an abutting street and 40% of the exterior wall surface on every upper storey along an abutting street; and
- (e) no portion of the floor of the first storey along an abutting street may be more than 1.0 m above or below grade at the street property line.
- 4.2.4 Garbage and recycling container storage areas, heating and mechanical equipment, and off-street parking and loading facilities must be enclosed, located or screened so as not to be visible from the centre line of an abutting street.
- 4.2.5 Except for gasoline station full-serve, gasoline station split island, cardlock fuel station, and outdoor eating area any use that is not carried on wholly within a completely enclosed building, including parking use, must be set back 1.2 m from the street property line at an abutting street and screened by evergreen planting, a wall or fence with related landscaping, so as not to be visible from the centre line of any abutting street.

IC-2

District Schedule

1 INTENT AND OVERVIEW

1.1 Intent

The intent of this schedule is to permit light industrial uses, including those with a significant amount of research and development activity, that are generally compatible with one another and with adjoining residential or commercial districts. Commercial uses compatible with and complementing light industrial uses are also permitted.

The intent of external design regulations for sites with a front or side yard on Burrard Street is to achieve a form of development compatible with the function and character of abutting major streets, and specifically to achieve building continuity along major streets in the district.

1.2 Overview

The table below provides an overview of outright and conditional approval uses in the IC-2 district, categorized by the minimum site area required, where applicable. Applicable density, form and placement regulations in section 3 of this schedule are cross-referenced in the third column.

| Minimum Site Area | Use | Density, Form and Placement Regulations |
|----------------------|--|---|
| | All uses in section 2.1 of this schedule | 3.1 |

2 USE REGULATIONS

2.1 Outright and Conditional Approval Uses

All outright and conditional approval uses are subject to all other provisions of this by-law, including Section 2, Section 10 and Section 11, and compliance with the regulations of this schedule including section 2.2.

The uses identified in the table below as outright approval uses are permitted in this district and will be issued a permit.

The uses identified in the table below as conditional approval uses may be approved in this district by the Director of Planning or Development Permit Board, with or without conditions, if the Director of Planning or Development Permit Board considers:

- (a) the intent of this schedule and all applicable Council policies and guidelines; and
- (b) the submission of any advisory group, property owner or tenant.

Uses are listed under their general land use category. Applicable use-specific regulations in section 2.2 of this schedule are cross-referenced in the third column. Cross-references to applicable use-specific regulations are provided for information purposes only and do not form part of this by-law.

| Use | Approval | Use-Specific Regulations |
|---|-------------|--------------------------|
| Agricultural Uses | | |
| Urban Farm - Class B | Conditional | 2.2.1 |
| Cultural and Recreational Uses | | |
| Artist Studio - Class A, provided that the use must not be combined with a Residential Unit | Outright | 2.2.2 |
| Artist Studio - Class A, not permitted as an outright approval use | Conditional | 2.2.1 |
| Artist Studio - Class B | Conditional | 2.2.1 |
| Arts and Culture Event | Outright | 2.2.2 |
| Club | Conditional | 2.2.1 |
| Fitness Centre | Conditional | 2.2.1 |
| Park or Playground | Conditional | 2.2.1 |
| Dwelling Uses | | |
| Dwelling Unit | Conditional | 2.2.1, 2.2.3 |
| Residential Unit associated with and forming an integral part of an Artist Studio | Conditional | 2.2.1, 2.2.4 |
| Institutional Uses | | |
| Ambulance Station | Conditional | 2.2.1 |
| Child Day Care Facility | Conditional | 2.2.1 |
| Public Authority Use | Conditional | 2.2.1 |
| Social Service Centre | Conditional | 2.2.1 |
| Manufacturing Uses | | |
| Bakery Products Manufacturing | Outright | 2.2.2 |
| Batteries Manufacturing | Outright | 2.2.2 |
| Brewing or Distilling | Conditional | 2.2.1 |
| Chemicals or Chemical Products Manufacturing - Class A | Conditional | 2.2.1 |
| Chemicals or Chemical Products Manufacturing - Class B | Outright | 2.2.2 |

| Use | Approval | Use-Specific Regulations |
|---|-------------|--------------------------|
| Clothing Manufacturing | Outright | 2.2.2 |
| Creative Products Manufacturing | Conditional | 2.2.1, 2.2.5 |
| Dairy Products Manufacturing | Outright | 2.2.2 |
| Electrical Products or Appliances Manufacturing | Outright | 2.2.2 |
| Food or Beverage Products Manufacturing - Class A | Conditional | 2.2.1 |
| Food or Beverage Products Manufacturing - Class B | Outright | 2.2.2 |
| Furniture or Fixtures Manufacturing | Outright | 2.2.2 |
| Ice Manufacturing | Outright | 2.2.2 |
| Information Communication Technology Manufacturing | Outright | 2.2.2 |
| Jewellery Manufacturing | Outright | 2.2.2 |
| Leather Products Manufacturing | Outright | 2.2.2 |
| Linoleum or Coated Fabrics Manufacturing | Conditional | 2.2.1 |
| Machinery or Equipment Manufacturing | Conditional | 2.2.1 |
| Metal Products Manufacturing - Class B | Conditional | 2.2.1 |
| Miscellaneous Products Manufacturing - Class A | Conditional | 2.2.1 |
| Miscellaneous Products Manufacturing - Class B | Outright | 2.2.2 |
| Motor Vehicle Parts Manufacturing | Conditional | 2.2.1 |
| Non-Metallic Mineral Products Manufacturing - Class A | Conditional | 2.2.1 |
| Non-Metallic Mineral Products Manufacturing - Class B | Outright | 2.2.2 |
| Paper Products Manufacturing | Outright | 2.2.2 |
| Plastic Products Manufacturing | Outright | 2.2.2 |
| Printing or Publishing | Outright | 2.2.2 |
| Rubber Manufacturing | Conditional | 2.2.1 |
| Rubber Products Manufacturing | Outright | 2.2.2 |
| Shoes or Boots Manufacturing | Outright | 2.2.2 |
| Textiles or Knit Goods Manufacturing | Conditional | 2.2.1 |
| Tobacco Products Manufacturing | Outright | 2.2.2 |
| Transportation Equipment Manufacturing | Conditional | 2.2.1 |
| Vegetable Oil Manufacturing | Conditional | 2.2.1 |
| Wood Products Manufacturing - Class B | Outright | 2.2.2 |
| Office Uses | | |
| General Office | Outright | 2.2.2 |
| Parking Uses | | |
| Parking Uses | Conditional | 2.2.1 |

| Use | Approval | Use-Specific Regulations |
|--|-------------|-----------------------------|
| Retail Uses | | · - |
| Farmers' Market | Conditional | 2.2.1, 2.2.6 |
| Furniture or Appliance Store | Outright | 2.2.2 |
| Gasoline Station - Full Serve | Outright | 2.2.2 |
| Gasoline Station - Split Island | Conditional | 2.2.1 |
| Public Bike Share | Conditional | 2.2.1 |
| Retail Store | Outright | 2.2.2 |
| Vehicle Dealer | Outright | 2.2.2 |
| Service Uses | ' | |
| Animal Clinic | Outright | 2.2.2 |
| Auction Hall | Conditional | 2.2.1 |
| Catering Establishment | Outright | 2.2.2 |
| Laboratory | Outright | 2.2.2 |
| Laundry or Cleaning Plant | Outright | 2.2.2 |
| Motor Vehicle Repair Shop | Outright | 2.2.2 |
| Motor Vehicle Wash | Outright | 2.2.2 |
| Photofinishing or Photography Laboratory | Outright | 2.2.2 |
| Photofinishing or Photography Studio | Outright | 2.2.2 |
| Print Shop | Outright | 2.2.2 |
| Production or Rehearsal Studio | Outright | 2.2.2 |
| Repair Shop - Class A | Outright | 2.2.2 |
| Repair Shop - Class B | Outright | 2.2.2 |
| Restaurant - Class 1 | Outright | 2.2.2, 2.2.7 |
| School - Arts or Self-Improvement | Outright | 2.2.2 |
| School - Business | Outright | 2.2.2 |
| School - Vocational or Trade | Outright | 2.2.2 |
| Sign Painting Shop | Outright | 2.2.2 |
| Work Shop | Outright | 2.2.2 |
| Transportation and Storage Uses | | |
| Booming Ground | Conditional | 2.2.1 |
| Cold Storage Plant | Outright | 2.2.2 |
| Marine Terminal or Berth | Conditional | 2.2.1 |
| Mini-Storage Warehouse | Conditional | 2.2.1 |
| Packaging Plant | Outright | 2.2.2 |

| Use | Approval | Use-Specific Regulations |
|--|-------------|--------------------------|
| Storage Warehouse | Outright | 2.2.2 |
| Storage Yard | Conditional | 2.2.1 |
| Taxicab or Limousine Station | Conditional | 2.2.1 |
| Truck Terminal or Courier Depot | Conditional | 2.2.1 |
| Weighing or Inspection Station | Conditional | 2.2.1 |
| Works Yard | Conditional | 2.2.1 |
| Utility and Communication Uses | | |
| Public Utility | Conditional | 2.2.1 |
| Radiocommunication Station | Outright | 2.2.2 |
| Recycling Depot | Conditional | 2.2.1 |
| Wholesale Uses | | |
| Cardlock Fuel Station | Conditional | 2.2.1 |
| Lumber and Building Materials Establishment | Outright | 2.2.2 |
| Wholesaling - Class A | Outright | 2.2.2 |
| Wholesaling - Class B | Outright | 2.2.2 |
| uncategorized | | |
| Accessory Buildings, customarily ancillary to any use listed in this section 2.1 | Outright | 2.2.2, 2.2.8 |
| Accessory Uses, customarily ancillary to any outright approval use listed in this section 2.1, other than accessory retail use in combination with outright approval wholesale uses listed in this section 2.1 | Outright | 2.2.2, 2.2.9 |
| Accessory Uses, customarily ancillary to any conditional approval use listed in this section 2.1 | Conditional | 2.2.1, 2.2.10 |
| Accessory Uses, customarily ancillary to any use listed in this section 2.1 and not permitted as an outright approval use or otherwise permitted as a conditional approval use | Conditional | 2.2.1 |
| Any other use that is not specifically listed and defined as a use in Section 2 of this by-law | Conditional | 2.2.1, 2.2.11 |
| Any outright approval use listed in this section 2.1 that does not comply with section 2.2.2(a) of this schedule | Conditional | 2.2.1 |

2.2 Use-Specific Regulations

2.2.1 Conditional approval uses listed in section **2.1** of this schedule:

- (a) except for cardlock fuel station, gasoline station split island, and outdoor eating area in combination with a club, must be carried on wholly within a completely enclosed building, unless appropriate measures are taken, to the satisfaction of the Director of Planning, to eliminate any dangerous, injurious, noxious or otherwise objectionable impact that could adversely affect the surrounding area and adjoining non-industrial districts and, in the case of outdoor eating area, subject to any conditions that the Director of Planning considers necessary, having regard to the area and location of the eating area with respect to adjoining sites, the hours of operation, and the intent of this schedule;
- (b) must not involve the bulk storage, pending ultimate distribution off-site, of: compressed gas, petroleum, coal tar products or derivatives, except for cardlock fuel station and gasoline station split island; explosives, fireworks, ammunition, matches, or flares; radioactive material; or rags or cotton waste:
- (c) may involve the storage of the following only if they are wholly within a completely enclosed building: fish, fish oil or meal, animal oil or fat, or vegetable oil; fungicides, herbicides or pesticides; grain, hops or sugar; paint, varnish, oil shellac or turpentine; scrap; or toxic or corrosive chemicals or acids;
- (d) may involve the storage of goods or materials only if they are wholly within a completely enclosed building, unless the yard or portion of the yard containing the goods or materials is enclosed by a suitable fence or wall restricting public access; and
- (e) may involve the storage of goods or materials or the placement of machinery or of refuse or garbage receptacles only if they are wholly within a completely enclosed building, unless they are adequately screened from view from any adjacent R district, or any R district across an adjacent street or lane, by evergreen planting, wall, or fence and related landscaping that is acceptable to the Director of Planning.
- 2.2.2 Outright approval uses listed in section **2.1** of this schedule:
 - (a) except for arts and culture event, gasoline station full serve, lumber and building materials establishment, and outdoor eating area in combination with a restaurant or retail store, must be carried on wholly within a completely enclosed building, except for off-street parking and loading, heating or mechanical equipment, or other facilities or equipment that the Director of Planning considers similar to the foregoing and, in the case of outdoor eating area, subject to any conditions that the Director of Planning considers necessary, having regard to the area and location of the eating area with respect to adjoining sites, the hours of operation, and the intent of this schedule; and
 - (b) must not involve the bulk storage, pending ultimate distribution off-site, of: compressed gas, petroleum, coal tar products or derivatives, except for gasoline station full serve; explosives, fireworks, ammunition, matches, or flares; radioactive material; or rags or cotton waste.
- 2.2.3 Dwelling unit may be permitted in combination with any use listed in section 2.1 of this schedule if:
 - (a) it is for a caretaker or other person similarly employed; and
 - (b) such dwelling unit is considered to be essential to the operation of the business or establishment.
- 2.2.4 Residential unit associated with and forming an integral part of an artist studio may be permitted if:

- (a) the change of use applies to floor area existing as of February 26, 2013; and
- (b) additions are limited to a maximum of 10% of the existing floor area.
- 2.2.5 Creative products manufacturing is not permitted on the first storey, or on any storey with its floor level within 2 m above finished grade.
- 2.2.6 Farmers' market may be permitted if the Director of Planning considers the appropriateness of the use with respect to compatibility with nearby sites, parking, traffic, noise, hours of operation, size of facility and pedestrian amenity.
- 2.2.7 Restaurant class 1 is permitted as an outright approval use if the floor area does not exceed 65 m².
- 2.2.8 Accessory buildings customarily ancillary to any use listed in section **2.1** of this schedule are permitted as an outright approval use if:
 - (a) no accessory building exceeds 3.7 m in height, measured to:
 - (i) the highest point of a flat roof,
 - (ii) the deck line of a mansard roof, or
 - (iii) the mean height between the eaves and the ridge of a gable, hip or gambrel roof, provided that no portion of an accessory building exceeds 4.6 m in building height;
 - (b) an accessory building is located:
 - (i) in the rear yard, and
 - (ii) at least 3.1 m from the ultimate centre line of any rear or flanking lane; and
 - (c) the total floor area of an accessory building, measured to the extreme outer limits of the building, does not exceed 10% of the total site area.
- 2.2.9 Accessory uses customarily ancillary to any outright approval use listed in section 2.1 of this schedule, other than accessory retail use in combination with outright approval wholesale uses listed in section 2.1 of this schedule, are permitted if:
 - (a) the total floor area of all accessory uses does not exceed 33.3% of the gross floor area of the principal and accessory uses combined, unless the accessory use is permitted as an outright approval use pursuant to section 2.1 of this schedule; and
 - (b) the floor area in accessory retail use, other than accessory retail use associated with an artist studio, is separated from the floor area in all other uses, and the other uses are not accessible to the public.
- 2.2.10 Accessory uses customarily ancillary to any conditional approval use listed in section **2.1** of this schedule must comply with the provisions of section **2.2.9** above.

2.2.11 Any other use that is not specifically listed and defined as a use in **Section 2** of this by-law may be permitted as a conditional approval use if the Director of Planning considers the use to be comparable in nature to the uses listed in section **2.1** of this schedule, having regard to the intent of this schedule.

3 DENSITY, FORM AND PLACEMENT REGULATIONS

This section contains density, form and placement regulations organized by use.

3.1 All Uses

All uses in these districts are subject to the following regulations.

3.1.1 Density and Floor Area

- 3.1.1.1 The maximum floor space ratio is 3.00, subject to the following allocations:
 - (a) the maximum floor space ratio is 3.00 for
 - (i) manufacturing uses,
 - (ii) transportation and storage uses,
 - (iii) wholesale uses, and
 - (iv) cultural and recreational uses, limited to artist studio class B; and
 - (b) the maximum floor space ratio is 2.50 for all other uses combined, except that the floor area for a lounge use accessory to brewing or distilling must not exceed:
 - (i) 80 m² for any portion of the lounge use located within the principal building, and
 - (ii) 80 m² for any portion of the lounge use located outside the principal building.
- 3.1.1.2 Despite section 3.1.1.1 above, the Director of Planning may increase the permitted floor area above a floor space ratio of 3.00 by 1 m² per amenity share or per affordable housing share provided to the City at no cost to the City, to a maximum additional floor space ratio of 1.50, if:
 - (a) a minimum of 50% of the floor area greater than a floor space ratio of 2.50 is for uses listed in section 3.1.1.1(a) above; and
 - (b) the Director of Planning considers the intent of this schedule and all applicable Council policies and guidelines.
- 3.1.1.3 Despite section 3.1.1.2 above, the maximum floor space ratio achievable as a result of the provision of amenity shares or affordable housing shares must otherwise comply in all respects with this schedule and this by-law.
- 3.1.1.4 Despite sections **3.1.1.1** and **3.1.1.2** above, the Director of Planning may increase the permitted floor space ratio by an additional floor space ratio of 0.50, if:
 - (a) the greater of a floor space ratio of 0.20 or 185 m² of contiguous floor area is provided for artist studio class B;

- (b) the artist studio class B is preserved in the public domain by way of a registered agreement and operated by the City or its delegates; and
- (c) the Director of Planning considers the intent of this schedule, all applicable Council policies and guidelines, and the submission of any advisory group, property owner or tenant.

3.1.2 Building Form and Placement

| | Regulations | IC-2 |
|---------|---|--------------|
| 3.1.2.1 | Maximum building height | 30.5 m |
| 3.1.2.2 | Minimum front yard depth for: | |
| | (a) buildings with a front yard on 1st Avenue, Pine Street, Fir Street north of 4th Avenue, or Fir Street south of the lane between 4th Avenue and 5th Avenue | 0.65 m |
| | (b) buildings with a front yard on 3rd Avenue east of Fir Street | 1.5 m |
| | (c) buildings with a front yard on Burrard Street, Fir Street north of the lane between 4th Avenue and 5th Avenue and south of 4th Avenue, or 5th Avenue east of Fir Street | 2.5 m |
| | (d) all other buildings | not required |
| 3.1.2.3 | Minimum side yard width for: | |
| | (a) buildings with a side yard on Pine Street, Fir Street north of 4th Avenue, or Fir Street south of the lane between 4th Avenue and 5th Avenue | 0.65 m |
| | (b) buildings with a side yard on Burrard Street, or Fir Street north of the lane between 4th Avenue and 5th Avenue and south of 4th Avenue | 2.5 m |
| | (c) buildings with a side yard that adjoins a site located in any R district, without the intervention of a lane | 1.5 m |
| | (d) all other buildings | not required |
| 3.1.2.4 | Minimum rear yard depth | 3.1 m |

Building Height

- 3.1.2.5 Despite the maximum building height in section 3.1.2.1 above, in the case of a building or part of a building with a front or side yard on Burrard Street, the maximum building height at the street property line is 18.3 m, and no portion of the building may protrude above an envelope formed by a vertical line at the street property line and a plane formed by an angle of 135 degrees measured from the vertical and having its vertex at the maximum building height permitted at the street property line.
- 3.1.2.6 The Director of Planning may vary the requirements in section 3.1.2.5 above if the Director of Planning considers the intent of this schedule and all applicable Council policies and guidelines.

Front Yard

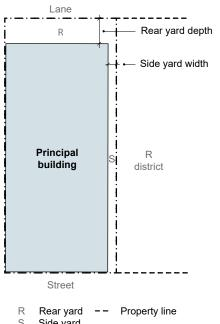
3.1.2.7 The Director of Planning may decrease the minimum front yard depth if the Director of Planning considers the intent of this schedule and all applicable Council policies and quidelines.

Side Yard

- 3.1.2.8 Despite the minimum side yard width in section 3.1.2.3(d) above, where a side yard is provided, although not required, the minimum side yard width is 0.9 m.
- 3.1.2.9 The Director of Planning may decrease the minimum side yard width if the Director of Planning considers the intent of this schedule and all applicable Council policies and guidelines.

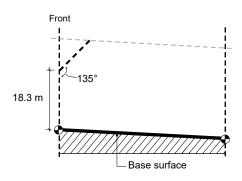
Rear Yard

Diagram: Building placement for principal building



Side yard

Diagram: Maximum building height envelope



-- Property line Maximum building height - Building height envelope

- 3.1.2.10 Despite the minimum rear yard depth in section 3.1.2.4 above, where the rear of a site abuts a lane, the required minimum rear yard depth will be decreased by the distance between the rear property line and the ultimate centre line of the lane.
- 3.1.2.11 The Director of Planning may waive the requirement to provide a rear yard if the Director of Planning is satisfied that the site is located within an area where rear access to the site and adjacent sites is not likely to be required.

4 GENERAL REGULATIONS

All uses in these districts are subject to the following regulations.

4.1 Amenity Shares and Affordable Housing Shares

- 4.1.1 For the purposes of this schedule, amenity has the meaning set out in **Schedule F: Affordable Housing Share and Amenity Share Cost Schedule** of this by-law.
- 4.1.2 For the purposes of this schedule, the cost of an amenity share or affordable housing share is the amount specified per m² in **Schedule F: Affordable Housing and Amenity Share Cost Schedule** of this by-law for the IC-2 zoning district.

4.2 Computation of Floor Area

- 4.2.1 Computation of floor area must include all floors of all buildings including accessory buildings, both above and below ground level, measured to the extreme outer limits of the building.
- 4.2.2 Computation of floor area must exclude:
 - (a) balconies and decks, and any other appurtenances that the Director of Planning considers similar to the foregoing, provided that the total area of these exclusions does not exceed 12% of the permitted floor area:
 - (b) patios and roof decks, if the Director of Planning considers the impact on privacy and overlook;
 - (c) where floors are used for off-street parking and loading, the taking on or discharging of passengers, bicycle storage, heating and mechanical equipment, or uses that the Director of Planning considers similar to the foregoing, those floors or portions thereof, which are located at or below base surface, provided that the maximum exclusion for a parking space does not exceed 7.3 m in length;
 - (d) amenity areas, including child day care facilities, recreation facilities and meeting rooms accessory to a dwelling use, to a maximum area of 10% of the total permitted floor area; and
 - (e) storage area associated with an artist studio where the area is provided below the base surface, to a maximum exclusion of 20 m² for each artist studio.

4.3 External Design

- 4.3.1 This section 4.3 applies to sites with a front or side yard on Burrard Street only.
- 4.3.2 For the purposes of this section **4.3**, the street property line is the property line along an abutting street but not a lane.
- 4.3.3 Building continuity must be achieved at the street property line as follows:

- (a) no yard is permitted along a street property line, except for a required setback, front, side or rear yard, and yard established by building line;
- (b) the first storey must include the main pedestrian entrance and facilities serving the public, such as reception area or lobby and showroom or display area, which must be oriented with maximum visibility to the abutting street or, in the case of a corner site, the widest abutting street;
- (c) where a building occupies a corner site, architectural features, lighting, signage, and related facade characteristics must be located so as to orient the building to the widest abutting street;
- (d) transparent window area must comprise at least 80% of the exterior wall surface of the first storey along an abutting street and 40% of the exterior wall surface on every upper storey along an abutting street; and
- (e) no portion of the floor of the first storey along an abutting street may be more than 1.0 m above or below grade at the street property line.
- 4.3.4 Garbage and recycling container storage areas, heating and mechanical equipment, and off-street parking and loading facilities must be enclosed, located or screened so as not to be visible from the centre line of an abutting street.
- 4.3.5 Except for gasoline station full-serve, gasoline station split island, cardlock fuel station, and outdoor eating area, any use that is not carried on wholly within a completely enclosed building, including parking use, must be set back 1.2 m from the street property line at an abutting street and screened by evergreen planting a wall or fence with related landscaping, so as not to be visible from the centre line of any abutting street.

4.4 Yards: Projections

4.4.1 No portion of underground parking is permitted to project into any required yard except for an access ramp, except that the Director of Planning may vary this requirement if the Director of Planning considers the intent of this schedule and all applicable Council policies and guidelines.

IC-3

District Schedule

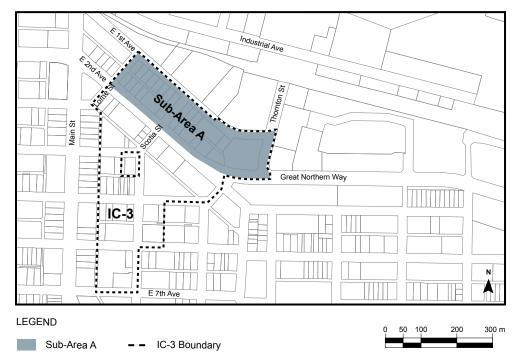
1 INTENT AND OVERVIEW

1.1 Intent

The primary intent of this schedule is to permit a mix of light industrial, cultural, dwelling and related uses that are generally compatible with adjoining residential and commercial districts. Service uses compatible with and complementing light industrial uses and a limited number of office uses are also permitted, but not general retail stores. Acoustic regulations in **Section 10** of this by-law apply to dwelling units close to arterial streets.

Within the False Creek Flats, an area north of Great Northern Way and 2nd Avenue is identified as "sub-area A" in Map 1: IC-3 District Sub-Area A, for the purpose of establishing permitted uses, floor area, building height, and setbacks. In sub-area A, additional discretionary building height and density may also be considered where 20% of the residential floor area is used for social housing or where all of the dwelling units are secured market rental housing.

Without limitation, applicable Council policies and guidelines for consideration include the Brewery Creek IC-3, C-3A, C-2C and RM-4/4N Guidelines, False Creek Flats Urban Design Policies and Guidelines for IC-3 and Downtown District and IC-3 District Policies and Procedures for Low Cost Rental Artist Studios.



Map 1: IC-3 District Sub-Area A

1.2 Overview

The table below provides an overview of outright and conditional approval uses in the IC-3 district, categorized by the minimum site area required, where applicable. Applicable density, form and placement regulations in section 3 of this schedule are cross-referenced in the third column.

| Minimum Site Area | Use | Density, Form and Placement Regulations |
|----------------------|--|---|
| | All uses in section 2.1 of this schedule | 3.1 |

2 USE REGULATIONS

2.1 Outright and Conditional Approval Uses

All outright and conditional approval uses are subject to all other provisions of this by-law, including **Section 2**, **Section 10** and **Section 11**, and compliance with the regulations of this schedule including section **2.2**.

The uses identified in the table below as outright approval uses are permitted in this district and will be issued a permit.

The uses identified in the table below as conditional approval uses may be approved in this district by the Director of Planning or Development Permit Board, with or without conditions, if the Director of Planning or Development Permit Board considers:

- (a) the intent of this schedule and all applicable Council policies and guidelines; and
- (b) the submission of any advisory group, property owner or tenant.

Uses are listed under their general land use category. Applicable use-specific regulations in section 2.2 of this schedule are cross-referenced in the third column. Cross-references to applicable use-specific regulations are provided for information purposes only and do not form part of this by-law.

| Use | Approval | Use-Specific Regulations |
|---|-------------|--------------------------|
| Agricultural Uses | | |
| Urban Farm - Class B | Conditional | 2.2.1 |
| Cultural and Recreational Uses | | |
| Artist Studio - Class A, provided that the use must not be combined with a Residential Unit | Outright | 2.2.2 |
| Artist Studio - Class A, not permitted as an outright approval use | Conditional | 2.2.1 |
| Artist Studio - Class B | Conditional | 2.2.1 |
| Arts and Culture Event | Outright | 2.2.2 |
| Bingo Hall | Conditional | 2.2.1 |
| Casino - Class 1 | Conditional | 2.2.1 |
| Club | Outright | 2.2.2 |
| Community Centre or Neighbourhood House | Conditional | 2.2.1 |
| Fitness Centre | Outright | 2.2.2 |
| Hall | Outright | 2.2.2 |
| Theatre | Outright | 2.2.2 |
| Dwelling Uses | | |
| Dwelling Unit | Conditional | 2.2.1, 2.2.3 |
| Micro Dwelling, only in sub-area A | Conditional | 2.2.1 |
| Mixed-Use Residential Building | Conditional | 2.2.1, 2.2.4, 2.2.5 |
| Residential Unit associated with and forming an integral part of an Artist Studio | Conditional | 2.2.1 |
| Institutional Uses | | |
| Ambulance Station | Conditional | 2.2.1 |
| Child Day Care Facility | Conditional | 2.2.1 |
| Public Authority Use | Conditional | 2.2.1 |
| Social Service Centre | Conditional | 2.2.1 |

| Use | Approval | Use-Specific Regulations |
|--|-------------|-----------------------------|
| Manufacturing Uses | | |
| Bakery Products Manufacturing | Outright | 2.2.2 |
| Batteries Manufacturing | Outright | 2.2.2 |
| Brewing or Distilling | Conditional | 2.2.1 |
| Chemicals or Chemical Products Manufacturing - Class A | Conditional | 2.2.1 |
| Chemicals or Chemical Products Manufacturing - Class B | Outright | 2.2.2 |
| Clothing Manufacturing | Outright | 2.2.2 |
| Dairy Products Manufacturing | Outright | 2.2.2 |
| Electrical Products or Appliances Manufacturing | Outright | 2.2.2 |
| Food or Beverage Products Manufacturing - Class A | Conditional | 2.2.1 |
| Food or Beverage Products Manufacturing - Class B | Outright | 2.2.2 |
| Furniture or Fixtures Manufacturing | Outright | 2.2.2 |
| Ice Manufacturing | Outright | 2.2.2 |
| Information Communication Technology Manufacturing | Outright | 2.2.2 |
| Jewellery Manufacturing | Outright | 2.2.2 |
| Leather Products Manufacturing | Outright | 2.2.2 |
| Linoleum or Coated Fabrics Manufacturing | Conditional | 2.2.1 |
| Machinery or Equipment Manufacturing | Conditional | 2.2.1 |
| Metal Products Manufacturing - Class B | Conditional | 2.2.1 |
| Miscellaneous Products Manufacturing - Class A | Conditional | 2.2.1 |
| Miscellaneous Products Manufacturing - Class B | Outright | 2.2.2 |
| Motor Vehicle Parts Manufacturing | Conditional | 2.2.1 |
| Non-Metallic Mineral Products Manufacturing - Class A | Conditional | 2.2.1 |
| Non-Metallic Mineral Products Manufacturing - Class B | Outright | 2.2.2 |
| Paper Products Manufacturing | Outright | 2.2.2 |
| Plastic Products Manufacturing | Outright | 2.2.2 |
| Printing or Publishing | Outright | 2.2.2 |
| Rubber Manufacturing | Conditional | 2.2.1 |
| Rubber Products Manufacturing | Outright | 2.2.2 |
| Shoes or Boots Manufacturing | Outright | 2.2.2 |
| Textiles or Knit Goods Manufacturing | Conditional | 2.2.1 |
| Tobacco Products Manufacturing | Outright | 2.2.2 |
| Transportation Equipment Manufacturing | Conditional | 2.2.1 |
| Vegetable Oil Manufacturing | Conditional | 2.2.1 |

| | | Use-Specific |
|--|-------------|--------------|
| Use | Approval | Regulations |
| Wood Products Manufacturing - Class B | Outright | 2.2.2 |
| Office Uses | | |
| General Office | Conditional | 2.2.1, 2.2.6 |
| Parking Uses | | |
| Parking Uses | Conditional | 2.2.1 |
| Retail Uses | | |
| Farmers' Market | Conditional | 2.2.1, 2.2.7 |
| Retail Store | Outright | 2.2.2, 2.2.8 |
| Public Bike Share | Conditional | 2.2.1 |
| Service Uses | | |
| Auction Hall | Conditional | 2.2.1 |
| Cabaret | Conditional | 2.2.1 |
| Catering Establishment | Outright | 2.2.2 |
| Laboratory | Outright | 2.2.2 |
| Laundry or Cleaning Plant | Outright | 2.2.2 |
| Motor Vehicle Repair Shop | Outright | 2.2.2 |
| Motor Vehicle Wash | Outright | 2.2.2 |
| Photofinishing or Photography Laboratory | Outright | 2.2.2 |
| Photofinishing or Photography Studio | Outright | 2.2.2 |
| Print Shop | Outright | 2.2.2 |
| Production or Rehearsal Studio | Outright | 2.2.2 |
| Restaurant | Conditional | 2.2.1 |
| School - Arts or Self-Improvement | Conditional | 2.2.1 |
| School - Vocational or Trade | Outright | 2.2.2 |
| Sign Painting Shop | Outright | 2.2.2 |
| Work Shop | Outright | 2.2.2 |
| Transportation and Storage Uses | | |
| Aircraft Landing Place | Conditional | 2.2.1 |
| Cold Storage Plant | Outright | 2.2.2 |
| Packaging Plant | Outright | 2.2.2 |
| Railway Station or Rail Yard | Conditional | 2.2.1 |
| Storage Warehouse | Outright | 2.2.2 |
| Storage Yard | Conditional | 2.2.1 |
| Taxicab or Limousine Station | Conditional | 2.2.1 |

| Use | Approval | Use-Specific Regulations |
|--|-------------|-----------------------------|
| Truck Terminal or Courier Depot | Conditional | 2.2.1 |
| Weighing or Inspection Station | Conditional | 2.2.1 |
| Works Yard | Conditional | 2.2.1 |
| Utility and Communication Uses | | |
| Public Utility | Conditional | 2.2.1 |
| Radiocommunication Station | Outright | 2.2.2 |
| Recycling Depot | Conditional | 2.2.1 |
| Wholesale Uses | | |
| Cardlock Fuel Station | Conditional | 2.2.1 |
| Lumber and Building Materials Establishment | Outright | 2.2.2 |
| Wholesaling - Class A | Outright | 2.2.2 |
| Wholesaling - Class B | Outright | 2.2.2, 2.2.9 |
| Wholesaling - Class B, not permitted as an outright approval use | Conditional | 2.2.1 |
| uncategorized | | |
| Accessory Buildings, customarily ancillary to any use listed in this section 2.1 | Outright | 2.2.2, 2.2.10 |
| Accessory Uses, customarily ancillary to any outright approval use listed in this section 2.1, other than accessory retail use in combination with outright approval wholesale uses listed in this section 2.1 | Outright | 2.2.2, 2.2.11 |
| Accessory Uses, customarily ancillary to any conditional approval use listed in this section 2.1 | Conditional | 2.2.1, 2.2.12 |
| Accessory Uses, customarily ancillary to any use listed in this section 2.1 and not permitted as an outright approval use or otherwise permitted as a conditional approval use | Conditional | 2.2.1 |
| Any other use that is not specifically listed and defined as a use in Section 2 of this by-law | Conditional | 2.2.1, 2.2.13 |
| Any other use that is not specifically listed in this section 2.1 but that was a legally conforming use existing as of October 25, 1988 | Conditional | 2.2.1 |
| Any outright approval use listed in this section 2.1 that does not comply with section 2.2.2(a) of this schedule | Conditional | 2.2.1 |

2.2 Use-Specific Regulations

- 2.2.1 Conditional approval uses listed in section **2.1** of this schedule:
 - (a) except for cardlock fuel station, transportation and storage uses, and outdoor eating area in combination with a restaurant, must be carried on wholly within a completely enclosed building

unless appropriate measures are taken, to the satisfaction of the Director of Planning, to eliminate any dangerous, injurious, noxious or otherwise objectionable impact that could adversely affect the surrounding area and adjoining non-industrial districts and, in the case of outdoor eating area, subject to any conditions that the Director of Planning considers necessary, having regard to the area and location of the eating area with respect to adjoining sites, the hours of operation and the intent of this schedule:

- (b) must not involve the bulk storage, pending ultimate distribution off-site, of: compressed gas, petroleum, coal tar products or derivatives, except for cardlock fuel station; explosives, fireworks, ammunition, matches, or flares; radioactive material; or rags or cotton waste;
- (c) may involve the storage of the following only if they are wholly within a completely enclosed building: fish, fish oil or meal, animal oil or fat, or vegetable oil; fungicides, herbicides or pesticides; grain, hops or sugar; paint, varnish, oil shellac or turpentine; scrap; or toxic or corrosive chemicals or acids;
- (d) may involve the storage of goods or materials only if they are wholly within a completely enclosed building, unless the yard or portion of the yard containing the goods or materials is enclosed by a suitable fence or wall restricting public access; and
- (e) may involve the storage of goods or materials, or the placement of machinery or of refuse or garbage receptacles only if they are wholly within a completely enclosed building, unless they are adequately screened from view from any adjacent R district, or any R district across an adjacent street or lane, by evergreen planting, wall, or fence and related landscaping that is acceptable to the Director of Planning.

2.2.2 Outright approval uses listed in section **2.1** of this schedule:

- (a) except for arts and culture event, retail store and lumber, building materials establishment, and outdoor eating area in combination with a club, must be carried on wholly within a completely enclosed building, except for off-street parking and loading, heating and mechanical equipment, or other facilities or equipment that the Director of Planning considers similar to the foregoing and, in the case of outdoor eating area, subject to any conditions that the Director of Planning considers necessary, having regard to the area and location of the eating area with respect to adjoining sites, the hours of operation and the intent of this schedule; and
- (b) must not involve the bulk storage, pending ultimate distribution off-site, of: compressed gas, petroleum, coal tar products or derivatives; explosives, fireworks, ammunition, matches, or flares; radioactive material; or rags or cotton waste.

2.2.3 Dwelling unit may be permitted if:

- (a) it is in combination with any use listed in section 2.1 of this schedule and:
 - (i) it is for a caretaker or other person similarly employed, and
 - (ii) such dwelling unit is considered to be essential to the operation of the business or establishment; or

- (b) it existed as of and was used continuously since October 25, 1988, provided that any additions to the dwelling unit are limited to the lesser of 10% of the existing floor area or 37 m².
- 2.2.4 Any of the non-dwelling uses listed in section 2.1 of this schedule are permitted in a mixed-use residential building.
- 2.2.5 No portion of the first storey of a mixed-use residential building, to a depth of 10.7 m from the front wall of the building and extending across its full width, may be used for dwelling purposes, other than entrances to the portion containing dwelling uses.
- 2.2.6 General office may not include the offices of accountants, lawyers, notary publics, or real estate, advertising, insurance, travel and ticket agencies.
- 2.2.7 Farmers' market may be permitted if the Director of Planning considers the appropriateness of the use with respect to compatibility with nearby sites, parking, traffic, noise, hours of operation, size of facility and pedestrian amenity.
- 2.2.8 Retail store is limited to the sale of art and hand-crafted products.
- 2.2.9 Wholesaling class B is permitted as an outright approval use if the floor area does not exceed 1,000 m².
- 2.2.10 Accessory buildings customarily ancillary to any use listed in section **2.1** of this schedule are permitted as an outright approval use if:
 - (a) no accessory building exceeds 3.7 m in height, measured to:
 - (i) the highest point of a flat roof,
 - (ii) the deck line of a mansard roof, or
 - (iii) the mean height between the eaves and the ridge of a gable, hip or gambrel roof, provided that no portion of an accessory building exceeds 4.6 m in building height;
 - (b) all accessory buildings are located:
 - (i) in the rear yard, and
 - (ii) at least 3.1 m from the ultimate centre line of any rear or flanking lane; and
 - (c) the total floor area of an accessory building, measured to the extreme outer limits of the building, does not exceed 10% of the total site area.
- 2.2.11 Accessory uses customarily ancillary to any outright approval use listed in section 2.1 of this schedule, other than accessory retail use in combination with outright approval wholesale uses listed in section 2.1 of this schedule, are permitted if:

- (a) the total floor area of all accessory uses does not exceed 33.3% of the gross floor area of the principal and accessory uses combined, unless the accessory use is permitted as an outright approval use pursuant to section 2.1 of this schedule; and
- (b) the floor area in accessory retail use, other than accessory retail use associated with an artist studio, is separated from the floor area of all other uses by a wall, and the other uses are not accessible to the public.
- 2.2.12 Accessory uses customarily ancillary to any conditional approval use listed in section **2.1** of this schedule must comply with the provisions in section **2.2.11** above.
- 2.2.13 Any other use that is not specifically listed and defined as a use in **Section 2** of this by-law may be permitted as a conditional approval use if the Director of Planning considers the use to be comparable in nature to the uses listed in section **2.1** of this schedule, having regard to the intent of this schedule.

3 DENSITY, FORM AND PLACEMENT REGULATIONS

This section contains density, form and placement regulations organized by use.

3.1 All Uses

All uses in this district are subject to the following regulations.

3.1.1 Density and Floor Area

- 3.1.1.1 The maximum floor space ratio is 3.00, subject to the following allocations:
 - (a) the maximum floor space ratio is 3.00 for artist studio (provided that the use is not combined with a residential unit), manufacturing uses, retail store, school, theatre, transportation and storage uses, and wholesaling - class A;
 - (b) the maximum floor space ratio is 2.50 for artist studio in combination with a residential unit associated with and forming an integral part of an artist studio; and
 - (c) the maximum floor space ratio is 1.00 for all other uses combined, except that the floor area for:
 - (i) retail uses, including accessory retail use, must not exceed 1,000 m², and
 - (ii) a lounge use accessory to brewing or distilling must not exceed:
 - (A) 80 m² for any portion of the lounge use located within the principal building, and
 - (B) 80 m² for any portion of the lounge use located outside the principal building.
- 3.1.1.2 For any development where a residential unit associated with and forming an integral part of an artist studio is being provided and is occupied by persons receiving income equal to or less than the income as set out in the current "Housing Income Limits" published by the British Columbia Housing Management Commission, the Director of Planning or Development Permit Board may increase the permitted floor space ratio, subject to prior approval by City Council and the securing of a housing agreement.

In determining the amount of the increase in floor space ratio that may be permitted by this section 3.1.1.2, the Director of Planning or Development Permit Board, with advice from the General Manager of Real Estate and Facilities Management, must consider:

- (a) the cost to the developer of adhering to the conditions of the housing agreement;
- (b) the value of the increased floor area;
- (c) the value of any relaxation of other regulations;
- (d) the impact on liveability and environmental quality of the neighbourhood; and
- (e) the intent of this schedule and all applicable Council policies and guidelines.

- 3.1.1.3 In sub-area A, the Director of Planning may increase the permitted floor space ratio for a mixed-use residential building to a maximum of 4.00, if the Director of Planning considers the intent of this schedule and all applicable Council policies and guidelines and:
 - (a) the floor space ratio for dwelling uses does not exceed 3.50, and for the purposes of this section 3.1.1.3(a), where there is a residential unit associated with and forming an integral part of an artist studio, the artist studio is also considered a dwelling use; and
 - (b) a minimum of 20% of the residential floor area included in the calculation of floor space ratio is used for social housing, or all dwelling units are secured market rental housing.

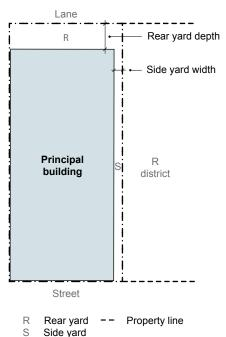
Building Form and Placement 3.1.2

| | Regulations | IC-3 |
|---------|---|--------------|
| 3.1.2.1 | Maximum building height | 18.3 m |
| 3.1.2.2 | Minimum side yard width for a side yard that: | |
| | (a) adjoins a site located in an R district, without the intervention of a lane | 1.5 m |
| | (b) does not adjoin a site located in an R district | not required |
| 3.1.2.3 | Minimum rear yard depth | 3.1 m |

Building Height

- 3.1.2.4 In sub-area A, the Director of Planning may increase the maximum building height for a mixed-use residential building to a height not exceeding 30.5 m, if the Director of Planning considers the intent of this schedule and all applicable Council policies and guidelines, and:
 - (a) a minimum of 20% of the residential floor area included in the calculation of floor space ratio is used for social housing; or
 - (b) all dwelling units are secured market rental housing.

Diagram: Building placement for principal building



Side Yard

3.1.2.5 Despite the minimum side yard width in section **3.1.2.2(b)** above, where a side yard is provided, although not required, the minimum side yard width is 0.9 m.

Rear Yard

- 3.1.2.6 Despite the minimum rear yard depth in section 3.1.2.3 above, where the rear of a site abuts a lane, the required minimum rear yard depth will be decreased by the distance between the rear property line and the ultimate centre line of the lane.
- 3.1.2.7 The Director of Planning may waive the requirement to provide a rear yard if the Director of Planning is satisfied that the site is located within an area where rear access to the site and adjacent sites is not likely to be required.

4 GENERAL REGULATIONS

All uses in this district are subject to the following regulations.

4.1 Computation of Floor Area

4.1.1 Computation of floor area must include:

- (a) all floors of all buildings including accessory buildings, both above and below ground level, measured to the extreme outer limits of the building; and
- (b) in dwelling units and artist studios where the distance from a floor to the floor above, or where there is no floor above, to the top of the roof rafters or deck, exceeds 3.7 m, an amount equal to the area of the floor below the excess height, except that the Director of Planning may exclude additional height in combination with:
 - (i) an undeveloped floor area beneath roof elements that are, in the opinion of the Director of Planning, solely for decorative purposes and to which the only means of access is a hatch, residential lobby or mechanical penthouse, and
 - (ii) venting skylights, opening clerestory windows or other similar features that, in the opinion of the Director of Planning, reduce energy consumption or improve natural light and ventilation.

4.1.2 Computation of floor area must exclude:

- (a) balconies and decks, and any other appurtenances that the Director of Planning considers similar to the foregoing, provided that the total area of these exclusions does not exceed 12% of the permitted floor area;
- (b) patios and roof decks, if the Director of Planning considers the impact on privacy and overlook;
- (c) where floors are used for off-street parking and loading, the taking on or discharging of passengers, bicycle storage, heating and mechanical equipment, or uses that the Director of Planning considers similar to the foregoing, those floors or portions thereof, which are located at or below base surface, provided that the maximum exclusion for a parking space does not exceed 7.3 m in length;
- (d) amenity areas, including child day care facilities, recreation facilities and meeting rooms accessory to a dwelling use, to a maximum floor area of 10% of the total permitted floor area; and
- (e) storage area associated with an artist studio where the area is provided below the base surface, to a maximum exclusion of 20 m² for each artist studio.

4.2 External Design

- 4.2.1 For the purposes of this section **4.2**, the street property line is the property line along an abutting street but not a lane.
- 4.2.2 Building continuity must be achieved at the street property line as follows:

- (a) no yard is permitted along a street property line, except for a required setback, side yard or rear yard, and yard established by building line:
- (b) the first storey must include the main pedestrian entrance and facilities serving the public, such as reception area or lobby and showroom or display area, which must be oriented with maximum visibility to the abutting street or, in the case of a corner site, the widest abutting street;
- (c) where a building occupies a corner site, architectural features, lighting, signage, and related facade characteristics must be located so as to orient the building to the widest abutting street;
- (d) transparent window area must comprise:
 - at least 80% of the exterior wall surface of the first storey along an abutting street, and
 - (ii) at least 40% of the exterior wall surface on every upper storey along an abutting street; and
- (e) no portion of the floor of the first storey along an abutting street may be more than 1.0 m above or below grade at the street property line.
- 4.2.3 Garbage and recycling container storage areas, heating and mechanical equipment, and off-street parking and loading facilities must be enclosed, located or screened so as not to be visible from the centre line of an abutting street.
- 4.2.4 Except for outdoor eating area, any use that is not carried on wholly within a completely enclosed building, including parking use, must be set back 1.2 m from the street property line at an abutting street and screened by evergreen planting, wall, or fence with related landscaping, so as not to be visible from the centre line of any abutting street.

5 RELAXATIONS

Where a need for a cultural facility has been demonstrated to the satisfaction of the Development Permit Board, the Development Permit Board may relax the maximum floor space ratio for any 1 building, which includes 1 or more of such facilities. The Development Permit Board will require that any such facility be preserved in the public domain by way of a registered agreement and operated by the City or its delegates.

In determining the amount of the increase in floor area that may be permitted, the Development Permit Board must consider:

- (a) the construction cost of the facility;
- (b) any costs to the developer of continuing maintenance required for the facility;
- (c) the rental value of the increased floor area;
- (d) the value of any authorized relaxation of other restrictions;
- (e) the opinion of City Council; and
- (f) the intent of this schedule and all applicable Council policies and guidelines.

5.2 If the Director of Planning is satisfied that enforcement of section **4.2.2** will result in unnecessary hardship, and that the form of development will otherwise achieve building continuity, the Director of Planning may relax all or some of the requirements of section **4.2.2**.

M-1

District Schedule

1 INTENT AND OVERVIEW

1.1 Intent

The intent of this schedule is to permit industrial and other uses that are generally incompatible with residential land use but are beneficial in that they provide industrial employment opportunities or serve a useful or necessary function in the city. It is not the intent, however, to permit uses that are potentially dangerous or environmentally incompatible when situated near residential districts.

1.2 Overview

The table below provides an overview of outright and conditional approval uses in the M-1 district, categorized by the minimum site area required, where applicable. Applicable density, form and placement regulations in section 3 of this schedule are cross-referenced in the third column.

| Minimum Site Area | Use | Density, Form and Placement Regulations |
|----------------------|--|---|
| | All uses in section 2.1 of this schedule | 3.1 |

2 USE REGULATIONS

2.1 Outright and Conditional Approval Uses

All outright and conditional approval uses are subject to all other provisions of this by-law, including Section 2, Section 10 and Section 11, and compliance with the regulations of this schedule including section 2.2.

The uses identified in the table below as outright approval uses are permitted in this district and will be issued a permit.

The uses identified in the table below as conditional approval uses may be approved in this district by the Director of Planning or Development Permit Board, with or without conditions, if the Director of Planning or Development Permit Board considers:

- (a) the intent of this schedule and all applicable Council policies and guidelines; and
- (b) the submission of any advisory group, property owner or tenant.

Uses are listed under their general land use category. Applicable use-specific regulations in section 2.2 of this schedule are cross-referenced in the third column. Cross-references to applicable use-specific regulations are provided for information purposes only and do not form part of this by-law.

| Use | Approval | Use-Specific Regulations |
|---|-------------|--------------------------|
| Agricultural Uses | | |
| Urban Farm - Class B | Conditional | 2.2.1 |
| Cultural and Recreational Uses | | |
| Artist Studio - Class A | Outright | 2.2.2 |
| Artist Studio - Class B | Conditional | 2.2.1 |
| Arts and Culture Event | Outright | 2.2.2 |
| Billiard Hall | Conditional | 2.2.1 |
| Bowling Alley | Conditional | 2.2.1 |
| Club | Conditional | 2.2.1 |
| Community Centre or Neighbourhood House | Conditional | 2.2.1 |
| Fitness Centre | Conditional | 2.2.1 |
| Hall | Conditional | 2.2.1 |
| Park or Playground | Conditional | 2.2.1 |
| Rink | Conditional | 2.2.1 |
| Swimming Pool | Conditional | 2.2.1 |
| Theatre | Conditional | 2.2.1 |
| Dwelling Uses | | |
| Dwelling Unit | Conditional | 2.2.1, 2.2.3 |
| Residential Unit associated with and forming an integral part of an Artist Studio, limited to Artist Studio - Class B | Conditional | 2.2.1, 2.2.4 |
| Institutional Uses | | |
| Ambulance Station | Conditional | 2.2.1 |
| Child Day Care Facility | Conditional | 2.2.1 |
| Church | Conditional | 2.2.1 |
| Public Authority Use | Conditional | 2.2.1 |
| School - Elementary or Secondary | Conditional | 2.2.1 |
| School - University or College | Conditional | 2.2.1 |
| Social Service Centre | Conditional | 2.2.1 |

| Use | Approval | Use-Specific Regulations |
|--|-------------|-----------------------------|
| Manufacturing Uses | | |
| Bakery Products Manufacturing | Outright | 2.2.2 |
| Batteries Manufacturing | Outright | 2.2.2 |
| Brewing or Distilling | Conditional | 2.2.1 |
| Chemicals or Chemical Products Manufacturing - Class A | Conditional | 2.2.1 |
| Chemicals or Chemical Products Manufacturing - Class B | Outright | 2.2.2 |
| Clothing Manufacturing | Outright | 2.2.2 |
| Dairy Products Manufacturing | Outright | 2.2.2 |
| Electrical Products or Appliances Manufacturing | Outright | 2.2.2 |
| Food or Beverage Products Manufacturing - Class A | Conditional | 2.2.1 |
| Food or Beverage Products Manufacturing - Class B | Outright | 2.2.2 |
| Furniture or Fixtures Manufacturing | Conditional | 2.2.1 |
| Ice Manufacturing | Outright | 2.2.2 |
| Information Communication Technology Manufacturing | Outright | 2.2.2 |
| Jewellery Manufacturing | Outright | 2.2.2 |
| Leather Products Manufacturing | Outright | 2.2.2 |
| Machinery or Equipment Manufacturing | Conditional | 2.2.1 |
| Metal Products Manufacturing - Class B | Outright | 2.2.2 |
| Miscellaneous Products Manufacturing - Class B | Outright | 2.2.2 |
| Motor Vehicle Parts Manufacturing | Conditional | 2.2.1 |
| Non-Metallic Mineral Products Manufacturing - Class A | Conditional | 2.2.1 |
| Non-Metallic Mineral Products Manufacturing - Class B | Conditional | 2.2.1 |
| Paper Manufacturing | Conditional | 2.2.1 |
| Paper Products Manufacturing | Outright | 2.2.2 |
| Plastic Products Manufacturing | Conditional | 2.2.1 |
| Printing or Publishing | Outright | 2.2.2 |
| Rubber Products Manufacturing | Outright | 2.2.2 |
| Shoes or Boots Manufacturing | Outright | 2.2.2 |
| Textiles or Knit Goods Manufacturing | Outright | 2.2.2 |
| Tobacco Products Manufacturing | Outright | 2.2.2 |
| Transportation Equipment Manufacturing | Outright | 2.2.2 |
| Wood Products Manufacturing - Class B | Conditional | 2.2.1 |
| Office Uses | | |
| General Office | Conditional | 2.2.1, 2.2.5 |

| Use | Approval | Use-Specific Regulations |
|--|-------------|--------------------------|
| Parking Uses | | |
| Parking Uses | Conditional | 2.2.1 |
| Retail Uses | | |
| Farmers' Market | Conditional | 2.2.1, 2.2.6 |
| Furniture or Appliance Store | Conditional | 2.2.1 |
| Gasoline Station - Full Serve | Outright | 2.2.2 |
| Gasoline Station - Split Island | Conditional | 2.2.1 |
| Grocery Store with Liquor Store | Conditional | 2.2.1 |
| Liquor Store | Conditional | 2.2.1 |
| Public Bike Share | Conditional | 2.2.1 |
| Retail Store | Conditional | 2.2.1 |
| Small-Scale Pharmacy | Conditional | 2.2.1 |
| Vehicle Dealer | Conditional | 2.2.1 |
| Service Uses | · | |
| Animal Clinic | Outright | 2.2.2 |
| Auction Hall | Conditional | 2.2.1 |
| Barber Shop or Beauty Salon | Conditional | 2.2.1 |
| Beauty and Wellness Centre | Conditional | 2.2.1 |
| Catering Establishment | Outright | 2.2.2 |
| Drive-Through Service | Conditional | 2.2.1 |
| Funeral Home | Conditional | 2.2.1 |
| Laboratory | Conditional | 2.2.1 |
| Laundromat or Dry Cleaning Establishment | Conditional | 2.2.1 |
| Laundry or Cleaning Plant | Outright | 2.2.2 |
| Motor Vehicle Repair Shop | Outright | 2.2.2 |
| Motor Vehicle Wash | Outright | 2.2.2 |
| Neighbourhood Public House | Conditional | 2.2.1 |
| Photofinishing or Photography Laboratory | Outright | 2.2.2 |
| Photofinishing or Photography Studio | Conditional | 2.2.1 |
| Print Shop | Conditional | 2.2.1 |
| Production or Rehearsal Studio | Outright | 2.2.2 |
| Repair Shop - Class A | Outright | 2.2.2 |
| Repair Shop - Class B | Conditional | 2.2.1 |
| Restaurant - Class 1 | Conditional | 2.2.1 |

| Use | Approval | Use-Specific Regulations |
|--|-------------|--------------------------|
| Restaurant - Drive-In | Conditional | 2.2.1 |
| School - Arts or Self-Improvement | Conditional | 2.2.1 |
| School - Business | Outright | 2.2.2 |
| School - Vocational or Trade | Outright | 2.2.2 |
| Sign Painting Shop | Conditional | 2.2.1 |
| Work Shop | Outright | 2.2.2 |
| Transportation and Storage Uses | | |
| Aircraft Landing Place | Conditional | 2.2.1 |
| Cold Storage Plant | Outright | 2.2.2 |
| Mini-Storage Warehouse | Conditional | 2.2.1 |
| Packaging Plant | Outright | 2.2.2 |
| Railway Station or Rail Yard | Conditional | 2.2.1 |
| Storage Warehouse | Outright | 2.2.2 |
| Storage Yard | Conditional | 2.2.1, 2.2.7 |
| Taxicab or Limousine Station | Conditional | 2.2.1 |
| Truck Terminal or Courier Depot | Conditional | 2.2.1 |
| Weighing or Inspection Station | Conditional | 2.2.1 |
| Works Yard | Conditional | 2.2.1 |
| Utility and Communication Uses | | |
| Public Utility | Outright | 2.2.2, 2.2.8 |
| Public Utility, not permitted as an outright approval use | Conditional | 2.2.1 |
| Radiocommunication Station | Outright | 2.2.2 |
| Recycling Depot | Conditional | 2.2.1 |
| Wholesale Uses | | |
| Cardlock Fuel Station | Conditional | 2.2.1 |
| Lumber and Building Materials Establishment | Conditional | 2.2.1 |
| Wholesaling - Class A | Outright | 2.2.2 |
| Wholesaling - Class B | Conditional | 2.2.1 |
| uncategorized | | |
| Accessory Buildings, customarily ancillary to any use listed in this section 2.1 | Outright | 2.2.2, 2.2.9 |
| Accessory Buildings, customarily ancillary to any use listed in this section 2.1 and not permitted as an outright approval use | Conditional | 2.2.1 |

| Use | Approval | Use-Specific Regulations |
|--|-------------|-----------------------------|
| Accessory Uses, customarily ancillary to any outright approval use listed in this section 2.1, other than accessory retail use in combination with outright approval wholesale uses listed in this section 2.1 | Outright | 2.2.2, 2.2.10 |
| Accessory Uses, customarily ancillary to any use listed in this section 2.1 and not permitted as an outright approval use | Conditional | 2.2.1 |
| Any other use that is not specifically listed and defined as a use in Section 2 of this by-law | Conditional | 2.2.1, 2.2.11 |
| Any outright approval use listed in this section 2.1 that does not comply with the applicable use-specific regulations in section 2.2.2 of this schedule | Conditional | 2.2.1 |
| Deposition or extraction of material, which alters the configuration of the land | Conditional | 2.2.1 |

2.2 Use-Specific Regulations

- 2.2.1 Conditional approval uses listed in section **2.1** of this schedule must not involve:
 - (a) the bulk storage of: compressed gas, petroleum, coal tar products or derivatives, except for gasoline station split island and cardlock fuel station; explosives; fertilizer; fish oil or meal; lime; matches; or vegetable oil or fat; or
 - (b) the keeping of live animals, except for laboratory or retail store.
- 2.2.2 Outright approval uses listed in section **2.1** of this schedule must not involve:
 - (a) the bulk storage of: compressed gas, petroleum, coal tar products or derivatives, except for gasoline station full serve; cotton waste; explosives; fertilizer; fish, fish oil or meal; furniture; industrial chemicals; junk; lime; matches; paints; rags; scrap; varnishes; or vegetable oil or fat; or
 - (b) the keeping of live animals, live poultry or other fowl, except for animal clinic.
- 2.2.3 Dwelling unit may be permitted in combination with any use listed in section 2.1 of this schedule if:
 - (a) it is for a caretaker or other person similarly employed; and
 - (b) such dwelling unit is considered to be essential to the operation of the business or establishment.
- 2.2.4 Residential unit associated with and forming an integral part of an artist studio, limited to artist studio class B, may be permitted if:
 - (a) the change of use applies to floor area existing as of February 26, 2013; and
 - (b) additions are limited to a maximum of 10% of the existing floor area.

- 2.2.5 General office may not include the offices of accountants, lawyers, notary publics, or real estate, advertising, insurance, travel and ticket agencies.
- 2.2.6 Farmers' market may be permitted if the Director of Planning considers the appropriateness of the use with respect to compatibility with nearby sites, parking, traffic, noise, hours of operation, size of facility and pedestrian amenity.
- 2.2.7 Storage yard must be enclosed by a suitable fence that is painted and neatly maintained at all times.
- 2.2.8 Public utility is permitted as an outright approval use if it is located on a site that is at least 61.0 m from any R district.
- 2.2.9 Accessory buildings customarily ancillary to any use listed in section **2.1** of this schedule are permitted as an outright approval use if:
 - (a) no accessory building exceeds 3.7 m in height, measured to:
 - (i) the highest point of a flat roof,
 - (ii) the deck line of a mansard roof, or
 - (iii) the mean height between the eaves and the ridge of a gable, hip or gambrel roof,
 - provided that no portion of an accessory building exceeds 4.6 m in building height; and
 - (b) the total floor area of all accessory buildings, measured to the extreme outer limits of the building, does not exceed 10% of the total site area,

except that the Director of Planning may vary the height, floor area and site area regulations.

- 2.2.10 Accessory uses customarily ancillary to any outright approval use listed in section 2.1 of this schedule, other than accessory retail use in combination with outright approval wholesale uses listed in section 2.1 of this schedule, are permitted if:
 - (a) the total floor area of all accessory uses does not exceed 33.3% of the gross floor area of the principal and accessory uses combined, unless the accessory use is permitted as an outright approval use pursuant to section 2.1 of this schedule; and
 - (b) the floor area in accessory retail use, other than accessory retail use associated with an artist studio, is separated from the floor area of all other uses by a wall, and the other uses are not accessible to the public,

except that the Director of Planning may vary the floor area regulations.

2.2.11 Any other use that is not specifically listed and defined as a use in **Section 2** of this by-law may be permitted as a conditional approval use if the Director of Planning considers the use to be comparable in nature to the uses listed in section **2.1** of this schedule, having regard to the intent of this schedule.

3 DENSITY, FORM AND PLACEMENT REGULATIONS

This section contains density, form and placement regulations organized by use.

3.1 All Uses

All uses in this district are subject to the following regulations.

3.1.1 Density and Floor Area

- 3.1.1.1 The maximum floor space ratio is 5.00, subject to the following allocations:
 - (a) the maximum floor space ratio is 5.00 for manufacturing uses, transportation and storage uses, and wholesaling class A; and
 - (b) the maximum floor space ratio is 1.00 for all other uses combined, except that the floor area for:
 - (i) retail uses, including accessory retail use, must not exceed 1,000 m²,
 - (ii) general office must not exceed the greater of 235 m² or 25% of the total gross floor area of all principal and accessory uses combined, except that floor area for general office exceeding 25% of total gross floor area will be permitted on lots on record in the Land Title Office prior to November 21, 1989, and
 - (iii) a lounge use accessory to brewing or distilling must not exceed:
 - (A) 80 m² for any portion of the lounge use located within the principal building, and
 - (B) 80 m² for any portion of the lounge use located outside the principal building.

3.1.2 Building Form and Placement

| | Regulations | M-1 |
|---------|---|--------------|
| 3.1.2.1 | Maximum building height | 30.5 m |
| 3.1.2.2 | Minimum side yard width for a side yard that: | |
| | (a) adjoins a site located in any RM district, without the intervention of a lane | 1.5 m |
| | (b) adjoins a site located in any R1, RT or RA district, without the intervention of a lane | 0.9 m |
| | (c) does not adjoin a site located in an R district | not required |
| 3.1.2.3 | Minimum rear yard depth | 3.1 m |

Building Height

3.1.2.4 The Director of Planning or the Development Permit Board may permit an increase in the maximum building height.

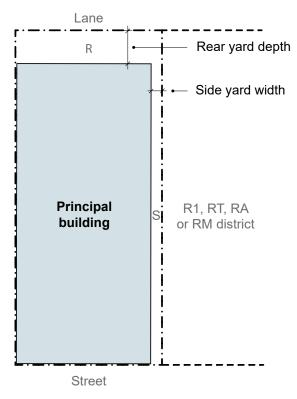
Side Yard

- 3.1.2.5 Despite the minimum side yard width in section 3.1.2.2(b) above, in the case of a corner site, an exterior side yard is not required.
- 3.1.2.6 Despite section 3.1.2.2(c) above, where a side yard is provided, although not required, the minimum side yard depth is 0.9 m.

Rear Yard

- 3.1.2.7 Despite the minimum rear yard depth in section 3.1.2.3 above, where the rear of a site abuts a lane, the required minimum rear yard depth will be decreased by the distance between the rear property line and the ultimate centre line of the lane.
- 3.1.2.8 The Director of Planning may waive the requirement to provide a rear yard if the Director of Planning is satisfied that:

Diagram: Building placement for principal building



- R Rear yard -- Property line
- S Side yard
- (a) the site is located within an area where rear access to the site and adjacent sites is not likely to be required; and
- (b) the site is sufficiently large to provide adequate open space.

4 GENERAL REGULATIONS

All uses in this district are subject to the following regulations.

4.1 Computation of Floor Area

- 4.1.1 Computation of floor area must include all floors of all buildings including accessory buildings, both above and below ground level, measured to the extreme outer limits of the building.
- 4.1.2 Computation of floor area must exclude:
 - (a) balconies and decks, and any other appurtenances that the Director of Planning considers similar to the foregoing, provided that the total area of these exclusions does not exceed 12% of the permitted floor area:
 - (b) patios and roof decks, if the Director of Planning considers the impact on privacy and overlook;
 - (c) where floors are used for off-street parking and loading, the taking on or discharging of passengers, bicycle storage, heating and mechanical equipment, or uses that the Director of Planning considers similar to the foregoing, those floors or portions thereof, which are located:
 - (i) at or below base surface, provided that the maximum exclusion for a parking space does not exceed 7.3 m in length, or
 - (ii) above base surface and where developed as off-street parking are contained in an accessory building located in the rear yard, provided that the maximum exclusion for a parking space does not exceed 7.3 m in length;
 - (d) amenity areas for the social and recreational enjoyment of residents and employees, or providing a service to the public, including facilities for general fitness, general recreation and child day care, provided that:
 - (i) the total area being excluded does not exceed the lesser of 20% of the permitted floor area or 100 m², and
 - (ii) in the case of a child day care facility, the Director of Planning is satisfied that there is a need for a child day care facility in the building or in the immediate neighbourhood; and
 - (e) storage area associated with an artist studio class B where the area is provided below the base surface, to a maximum exclusion of 20 m² for each artist studio class B.

M-1A

District Schedule

1 INTENT AND OVERVIEW

1.1 Intent

The intent of this schedule is to permit industrial and other uses that are generally incompatible with dwelling uses but are beneficial in that they provide industrial employment opportunities or serve a useful or necessary function in the city.

It is the intent, however, to permit these uses in a manner that achieves an acceptable level of compatibility with adjacent residential districts and not to permit uses that are potentially dangerous or environmentally incompatible when situated near residential districts.

1.2 Overview

The table below provides an overview of outright and conditional approval uses in the M-1A district, categorized by the minimum site area required, where applicable. Applicable density, form and placement regulations in section 3 of this schedule are cross-referenced in the third column.

| Minimum | | Density, Form |
|-----------|--|---------------|
| Site Area | Use | and Placement |
| Oite Area | | Regulations |
| | All uses in section 2.1 of this schedule | 3.1 |

2 USE REGULATIONS

2.1 Outright and Conditional Approval Uses

All outright and conditional approval uses are subject to all other provisions of this by-law, including **Section 2**, **Section 10** and **Section 11**, and compliance with the regulations of this schedule including section **2.2**.

The uses identified in the table below as outright approval uses are permitted in this district and will be issued a permit.

The uses identified in the table below as conditional approval uses may be approved in this district by the Director of Planning or Development Permit Board, with or without conditions, if the Director of Planning or Development Permit Board considers:

- (a) the intent of this schedule and all applicable Council policies and guidelines;
- (b) the submission of any advisory group, property owner or tenant;
- (c) the provision of appropriate landscaping; and
- (d) the design character and choice of building material in relation to adjoining residential districts.

Uses are listed under their general land use category. Applicable use-specific regulations in section 2.2 of this schedule are cross-referenced in the third column. Cross-references to applicable use-specific regulations are provided for information purposes only and do not form part of this by-law.

| Use | Approval | Use-Specific Regulations |
|---|-------------|-----------------------------|
| Agricultural Uses | | |
| Urban Farm - Class B | Conditional | 2.2.1 |
| Cultural and Recreational Uses | | |
| Artist Studio - Class A | Conditional | 2.2.1 |
| Artist Studio - Class B | Conditional | 2.2.1 |
| Arts and Culture Event | Conditional | 2.2.1 |
| Billiard Hall | Conditional | 2.2.1 |
| Bowling Alley | Conditional | 2.2.1 |
| Club | Conditional | 2.2.1 |
| Community Centre or Neighbourhood House | Conditional | 2.2.1 |
| Fitness Centre | Conditional | 2.2.1 |
| Hall | Conditional | 2.2.1 |
| Park or Playground | Conditional | 2.2.1 |
| Rink | Conditional | 2.2.1 |
| Swimming Pool | Conditional | 2.2.1 |
| Theatre | Conditional | 2.2.1 |
| Dwelling Uses | | |
| Dwelling Unit | Conditional | 2.2.1, 2.2.2 |
| Residential Unit associated with and forming an integral part of an Artist Studio, limited to Artist Studio - Class B | Conditional | 2.2.1, 2.2.3 |
| Institutional Uses | | |
| Ambulance Station | Conditional | 2.2.1 |
| Child Day Care Facility | Conditional | 2.2.1 |

| Use | Approval | Use-Specific Regulations |
|--|-------------|--------------------------|
| Church | Conditional | 2.2.1 |
| Detoxification Centre | Conditional | 2.2.1 |
| Public Authority Use | Conditional | 2.2.1 |
| School - Elementary or Secondary | Conditional | 2.2.1 |
| School - University or College | Conditional | 2.2.1 |
| Social Service Centre | Conditional | 2.2.1 |
| Manufacturing Uses | | |
| Bakery Products Manufacturing | Conditional | 2.2.1 |
| Batteries Manufacturing | Conditional | 2.2.1 |
| Chemicals or Chemical Products Manufacturing - Class B | Conditional | 2.2.1 |
| Clothing Manufacturing | Conditional | 2.2.1 |
| Dairy Products Manufacturing | Conditional | 2.2.1 |
| Electrical Products or Appliances Manufacturing | Conditional | 2.2.1 |
| Food or Beverage Products Manufacturing - Class B | Conditional | 2.2.1 |
| Furniture or Fixtures Manufacturing | Conditional | 2.2.1 |
| Ice Manufacturing | Conditional | 2.2.1 |
| Information Communication Technology Manufacturing | Conditional | 2.2.1 |
| Jewellery Manufacturing | Conditional | 2.2.1 |
| Leather Products Manufacturing | Conditional | 2.2.1 |
| Machinery or Equipment Manufacturing | Conditional | 2.2.1 |
| Metal Products Manufacturing - Class B | Conditional | 2.2.1 |
| Miscellaneous Products Manufacturing - Class B | Conditional | 2.2.1 |
| Motor Vehicle Parts Manufacturing | Conditional | 2.2.1 |
| Non-Metallic Mineral Products Manufacturing - Class A | Conditional | 2.2.1 |
| Non-Metallic Mineral Products Manufacturing - Class B | Conditional | 2.2.1 |
| Paper Products Manufacturing | Conditional | 2.2.1 |
| Plastic Products Manufacturing | Conditional | 2.2.1 |
| Printing or Publishing | Conditional | 2.2.1 |
| Rubber Products Manufacturing | Conditional | 2.2.1 |
| Shoes or Boots Manufacturing | Conditional | 2.2.1 |
| Textiles or Knit Goods Manufacturing | Conditional | 2.2.1 |
| Tobacco Products Manufacturing | Conditional | 2.2.1 |
| Transportation Equipment Manufacturing | Conditional | 2.2.1 |
| Wood Products Manufacturing - Class B | Conditional | 2.2.1 |

| Use | Approval | Use-Specific Regulations |
|--|-------------|--------------------------|
| Office Uses | | |
| Office Uses | Conditional | 2.2.1 |
| Parking Uses | | |
| Parking Uses | Conditional | 2.2.1 |
| Retail Uses | | |
| Farmers' Market | Conditional | 2.2.1, 2.2.4 |
| Furniture or Appliance Store | Conditional | 2.2.1 |
| Gasoline Station - Full Serve | Conditional | 2.2.1 |
| Gasoline Station - Split Island | Conditional | 2.2.1 |
| Grocery or Drug Store | Conditional | 2.2.1 |
| Grocery Store with Liquor Store | Conditional | 2.2.1 |
| Liquor Store | Conditional | 2.2.1 |
| Public Bike Share | Conditional | 2.2.1 |
| Retail Store | Conditional | 2.2.1 |
| Small-Scale Pharmacy | Conditional | 2.2.1 |
| Vehicle Dealer | Conditional | 2.2.1 |
| Service Uses | | |
| Animal Clinic | Conditional | 2.2.1 |
| Auction Hall | Conditional | 2.2.1 |
| Barber Shop or Beauty Salon | Conditional | 2.2.1 |
| Beauty and Wellness Centre | Conditional | 2.2.1 |
| Catering Establishment | Conditional | 2.2.1 |
| Drive-Through Service | Conditional | 2.2.1 |
| Funeral Home | Conditional | 2.2.1 |
| Laboratory | Conditional | 2.2.1 |
| Laundromat or Dry Cleaning Establishment | Conditional | 2.2.1 |
| Laundry or Cleaning Plant | Conditional | 2.2.1 |
| Motor Vehicle Repair Shop | Conditional | 2.2.1 |
| Motor Vehicle Wash | Conditional | 2.2.1 |
| Neighbourhood Public House | Conditional | 2.2.1 |
| Photofinishing or Photography Laboratory | Conditional | 2.2.1 |
| Photofinishing or Photography Studio | Conditional | 2.2.1 |
| Print Shop | Conditional | 2.2.1 |
| Production or Rehearsal Studio | Conditional | 2.2.1 |

| Use | Approval | Use-Specific Regulations |
|---|-------------|--------------------------|
| Repair Shop - Class A | Conditional | 2.2.1 |
| Repair Shop - Class B | Conditional | 2.2.1 |
| Restaurant - Class 1 | Conditional | 2.2.1 |
| Restaurant - Drive-In | Conditional | 2.2.1 |
| School - Arts or Self-Improvement | Conditional | 2.2.1 |
| School - Business | Conditional | 2.2.1 |
| School - Vocational or Trade | Conditional | 2.2.1 |
| Sign Painting Shop | Conditional | 2.2.1 |
| Work Shop | Conditional | 2.2.1 |
| Transportation and Storage Uses | | |
| Cold Storage Plant | Conditional | 2.2.1 |
| Mini-Storage Warehouse | Conditional | 2.2.1 |
| Packaging Plant | Conditional | 2.2.1 |
| Storage Warehouse | Conditional | 2.2.1 |
| Storage Yard | Conditional | 2.2.1, 2.2.5 |
| Truck Terminal or Courier Depot | Conditional | 2.2.1 |
| Utility and Communication Uses | | |
| Public Utility | Conditional | 2.2.1 |
| Radiocommunication Station | Conditional | 2.2.1 |
| Recycling Depot | Conditional | 2.2.1 |
| Wholesale Uses | | |
| Cardlock Fuel Station | Conditional | 2.2.1 |
| Lumber and Building Materials Establishment | Conditional | 2.2.1 |
| Wholesaling - Class A | Conditional | 2.2.1 |
| Wholesaling - Class B | Conditional | 2.2.1 |
| uncategorized | | |
| Accessory Buildings, customarily ancillary to any use listed in this section 2.1 | Conditional | 2.2.1 |
| Accessory Uses, customarily ancillary to any use listed in this section 2.1 | Conditional | 2.2.1 |
| Any other use that is not specifically listed and defined as a use in Section 2 of this by-law | Conditional | 2.2.1, 2.2.6 |
| Deposition or extraction of material, which alters the configuration of the land | Conditional | 2.2.1 |

2.2 Use-Specific Regulations

- 2.2.1 Conditional approval uses listed in section **2.1** of this schedule must not involve:
 - (a) the bulk storage of: compressed gas, petroleum, coal tar products or derivatives, except for gasoline station full serve, gasoline station split island, and cardlock fuel station; explosives; fertilizer; fish oil or meal; lime; matches; or vegetable oil or fat; or
 - (b) the keeping of live animals, except for animal clinic, laboratory or retail store.
- 2.2.2 Dwelling unit may be permitted in combination with any use listed in section 2.1 of this schedule if:
 - (a) it is for a caretaker or other person similarly employed; and
 - (b) such dwelling unit is considered to be essential to the operation of the business or establishment.
- 2.2.3 Residential unit associated with and forming an integral part of an artist studio, limited to artist studio class B, may be permitted if:
 - (a) the change of use applies to floor area existing as of February 26, 2013; and
 - (b) additions are limited to a maximum of 10% of the existing floor area.
- 2.2.4 Farmers' market may be permitted if the Director of Planning considers the appropriateness of the use with respect to compatibility with nearby sites, parking, traffic, noise, hours of operation, size of facility, and pedestrian amenity.
- 2.2.5 Storage yard must be enclosed by a suitable fence which is painted and neatly maintained at all times.
- 2.2.6 Any other use that is not specifically listed and defined as a use in **Section 2** of this by-law may be permitted if the Director of Planning considers the use to be comparable in nature to the uses listed in section **2.1** of this schedule, having regard to the intent of this schedule.

3 DENSITY, FORM AND PLACEMENT REGULATIONS

This section contains density, form and placement regulations organized by use.

3.1 All Uses

All uses in this district are subject to the following regulations.

3.1.1 Density and Floor Area

3.1.1.1 The maximum floor space ratio is 5.00, except that the floor area for retail uses, including accessory retail use, must not exceed 1,000 m².

3.1.2 Building Form and Placement

| | Regulations | M-1A |
|---------|---|--------------|
| 3.1.2.1 | Maximum building height | 18.3 m |
| 3.1.2.2 | Minimum front yard depth for sites that: | |
| | (a) adjoin a site located in any R district | 3.0 m |
| | (b) do not adjoin a site located in an R district | not required |
| 3.1.2.3 | Minimum side yard width for a side yard that: | |
| | (a) adjoins a site located in any RM district, without the intervention of a lane | 1.5 m |
| | (b) adjoins a site located in any RA, R1 or RT district, without the intervention of a lane | 0.9 m |
| | (c) does not adjoin a site located in an R district | not required |
| 3.1.2.4 | Minimum rear yard depth | 3.1 m |

Front Yard

3.1.2.5 Where a front yard is required, the front yard must be landscaped to the satisfaction of the Director of Planning.

Side Yard

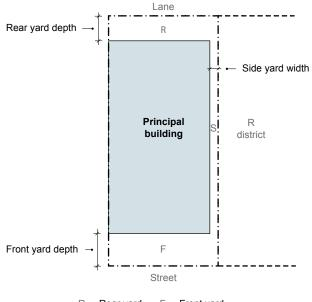
3.1.2.6 Despite the minimum side yard width in section 3.1.2.3(b) above, in the case of a corner site, an exterior side yard is not required.

3.1.2.7 Despite the minimum side yard width in section 3.1.2.3(c) above, where a side yard is provided, although not required, the minimum side yard width is 0.9 m.

Rear Yard

- 3.1.2.8 A rear yard must be landscaped to the satisfaction of the Director of Planning.
- 3.1.2.9 Despite the minimum rear yard depth in section 3.1.2.4 above, where the rear of the site abuts a lane, the minimum rear yard depth will be decreased by the distance between the rear property line and the ultimate centre line of the lane.
- 3.1.2.10 The Director of Planning may waive the requirement to provide a rear yard if the Director of Planning is satisfied that:
 - (a) the site is located within an area where rear access to the site and adjacent sites is not likely to be required; and
 - (b) the site is sufficiently large to provide adequate open space.

Diagram: Building placement for principal building



R Rear yard F Front yard S Side yard -- Property line

4 GENERAL REGULATIONS

All uses in this district are subject to the following regulations.

4.1 Computation of Floor Area

- 4.1.1 Computation of floor area must include all floors of all buildings including accessory buildings, both above and below ground level, measured to the extreme outer limits of the building.
- 4.1.2 Computation of floor area must exclude:
 - (a) balconies and decks, and any other appurtenances that the Director of Planning considers similar to the foregoing, provided that the total area of these exclusions does not exceed 12% of the permitted floor area:
 - (b) patios and roof decks, if the Director of Planning considers the impact on privacy and overlook;
 - (c) where floors are used for off-street parking and loading, the taking on or discharging of passengers, bicycle storage, heating and mechanical equipment, or uses that the Director of Planning considers similar to the foregoing, those floors or portions thereof, which are located:
 - (i) at or below base surface, provided that the maximum exclusion for a parking space does not exceed 7.3 m in length, or
 - (ii) above base surface and where developed as off-street parking are contained in an accessory building located in the rear yard, provided that the maximum exclusion for a parking space does not exceed 7.3 m in length;
 - (d) amenity areas for the social and recreational enjoyment of residents and employees, or providing a service to the public, including facilities for general fitness, general recreation and child day care, provided that:
 - (i) the total area being excluded does not exceed the lesser of 20% of the permitted floor area or 100 m², and
 - (ii) in the case of a child day care facility, the Director of Planning is satisfied that there is a need for a child day care facility in the building or in the immediate neighbourhood; and
 - (e) storage area associated with an artist studio class B where the area is provided below the base surface, to a maximum exclusion of 20 m² for each artist studio class B.

M-1B

District Schedule

1 INTENT AND OVERVIEW

1.1 Intent

The intent of this schedule is to permit industrial and other related uses under conditions designed to minimize conflicts with adjacent or nearby dwelling uses, and to discourage uses that are not related to the industrial sector. While certain commercial and office uses are permitted, the type and scale of non-industrial uses is restricted.

1.2 Overview

The table below provides an overview of outright and conditional approval uses in the M-1B district, categorized by the minimum site area required, where applicable. Applicable density, form and placement regulations in section 3 of this schedule are cross-referenced in the third column.

| Minimum Site Area | Use | Density, Form and Placement Regulations |
|----------------------|--|---|
| | All uses in section 2.1 of this schedule | 3.1 |

2 USE REGULATIONS

2.1 Outright and Conditional Approval Uses

All outright and conditional approval uses are subject to all other provisions of this by-law, including Section 2, Section 10 and Section 11, and compliance with the regulations of this schedule including section 2.2.

The uses identified in the table below as outright approval uses are permitted in this district and will be issued a permit.

The uses identified in the table below as conditional approval uses may be approved in this district by the Director of Planning or Development Permit Board, with or without conditions, if the Director of Planning or Development Permit Board considers:

- (a) the intent of this schedule and all applicable Council policies and guidelines; and
- (b) the submission of any advisory group, property owner or tenant.

Uses are listed under their general land use category. Applicable use-specific regulations in section 2.2 of this schedule are cross-referenced in the third column. Cross-references to applicable use-specific regulations are provided for information purposes only and do not form part of this by-law.

| Use | Approval | Use-Specific Regulations |
|---|-------------|--------------------------|
| Agricultural Uses | | |
| Urban Farm - Class B | Conditional | 2.2.1 |
| Cultural and Recreational Uses | | |
| Artist Studio - Class A | Outright | 2.2.1 |
| Artist Studio - Class B | Conditional | 2.2.1 |
| Arts and Culture Event | Outright | 2.2.1 |
| Dwelling Uses | | |
| Dwelling Unit | Conditional | 2.2.1, 2.2.2 |
| Residential Unit associated with and forming an integral part of an Artist Studio, limited to Artist Studio - Class B | Conditional | 2.2.1, 2.2.3 |
| Institutional Uses | | |
| Ambulance Station | Conditional | 2.2.1 |
| Public Authority Use | Conditional | 2.2.1 |
| Social Service Centre | Conditional | 2.2.1 |
| Manufacturing Uses | | |
| Bakery Products Manufacturing | Outright | 2.2.1 |
| Batteries Manufacturing | Outright | 2.2.1 |
| Chemicals or Chemical Products Manufacturing - Class B | Outright | 2.2.1 |
| Clothing Manufacturing | Outright | 2.2.1 |
| Dairy Products Manufacturing | Outright | 2.2.1 |
| Electrical Products or Appliances Manufacturing | Outright | 2.2.1 |
| Food or Beverage Products Manufacturing - Class B | Outright | 2.2.1 |
| Furniture or Fixtures Manufacturing | Outright | 2.2.1 |
| Ice Manufacturing | Outright | 2.2.1 |
| Information Communication Technology Manufacturing | Outright | 2.2.1 |
| Jewellery Manufacturing | Outright | 2.2.1 |
| Leather Products Manufacturing | Outright | 2.2.1 |
| Machinery or Equipment Manufacturing | Outright | 2.2.1, 2.2.4 |

| Use | Approval | Use-Specific Regulations |
|---|-------------|-----------------------------|
| Machinery or Equipment Manufacturing, not permitted as an outright approval use | Conditional | 2.2.1 |
| Metal Products Manufacturing - Class B | Outright | 2.2.1, 2.2.4 |
| Metal Products Manufacturing - Class B, not permitted as an outright approval use | Conditional | 2.2.1 |
| Miscellaneous Products Manufacturing - Class B | Outright | 2.2.1 |
| Motor Vehicle Parts Manufacturing | Outright | 2.2.1, 2.2.4 |
| Paper Products Manufacturing | Outright | 2.2.1 |
| Plastic Products Manufacturing | Conditional | 2.2.1 |
| Printing or Publishing | Outright | 2.2.1 |
| Rubber Products Manufacturing, limited to tire retreading | Outright | 2.2.1 |
| Rubber Products Manufacturing, not permitted as an outright approval use | Conditional | 2.2.1 |
| Shoes or Boots Manufacturing | Outright | 2.2.1 |
| Textiles or Knit Goods Manufacturing | Outright | 2.2.1, 2.2.4 |
| Textiles or Knit Goods Manufacturing, not permitted as an outright approval use | Conditional | 2.2.1 |
| Tobacco Products Manufacturing | Outright | 2.2.1 |
| Transportation Equipment Manufacturing | Outright | 2.2.1, 2.2.4 |
| Transportation Equipment Manufacturing, not permitted as an outright approval use | Conditional | 2.2.1 |
| Wood Products Manufacturing - Class B | Outright | 2.2.1 |
| Office Uses | | |
| General Office | Conditional | 2.2.1, 2.2.5 |
| Parking Uses | | |
| Parking Uses | Conditional | 2.2.1 |
| Retail Uses | | |
| Farmers' Market | Conditional | 2.2.1, 2.2.6 |
| Gasoline Station - Full Serve | Outright | 2.2.1 |
| Gasoline Station - Split Island | Conditional | 2.2.1 |
| Public Bike Share | Conditional | 2.2.1 |
| Service Uses | | |
| Catering Establishment | Outright | 2.2.1 |
| Laboratory | Conditional | 2.2.1 |
| Laundry or Cleaning Plant | Outright | 2.2.1 |
| Motor Vehicle Repair Shop | Outright | 2.2.1 |

| | | Use-Specific |
|--|-------------|--------------|
| Use | Approval | Regulations |
| Motor Vehicle Wash | Conditional | 2.2.1 |
| Photofinishing or Photography Laboratory | Outright | 2.2.1 |
| Print Shop | Conditional | 2.2.1 |
| Production or Rehearsal Studio | Outright | 2.2.1 |
| Repair Shop - Class A | Outright | 2.2.1 |
| Restaurant - Class 1 | Conditional | 2.2.1, 2.2.7 |
| School - Business | Conditional | 2.2.1 |
| School - Vocational or Trade | Conditional | 2.2.1 |
| Sign Painting Shop | Outright | 2.2.1 |
| Work Shop | Outright | 2.2.1 |
| Transportation and Storage Uses | | |
| Aircraft Landing Place | Conditional | 2.2.1 |
| Cold Storage Plant | Outright | 2.2.1 |
| Mini-Storage Warehouse | Conditional | 2.2.1 |
| Packaging Plant | Outright | 2.2.1 |
| Storage Warehouse | Conditional | 2.2.1 |
| Storage Yard | Conditional | 2.2.1 |
| Truck Terminal or Courier Depot | Conditional | 2.2.1 |
| Weighing or Inspection Station | Conditional | 2.2.1 |
| Works Yard | Conditional | 2.2.1 |
| Utility and Communication Uses | | |
| Public Utility | Conditional | 2.2.1 |
| Radiocommunication Station | Conditional | 2.2.1 |
| Recycling Depot | Conditional | 2.2.1 |
| Wholesale Uses | | |
| Cardlock Fuel Station | Conditional | 2.2.1 |
| Lumber and Building Materials Establishment | Conditional | 2.2.1 |
| Wholesaling - Class A | Outright | 2.2.1 |
| uncategorized | | |
| Accessory Buildings, customarily ancillary to any use listed in this section 2.1 | Outright | 2.2.1, 2.2.8 |
| Accessory Buildings, customarily ancillary to any use listed in this section 2.1 and not permitted as an outright approval use | Conditional | 2.2.1 |
| Accessory Uses, customarily ancillary to any outright approval use listed in this section 2.1 | Outright | 2.2.1, 2.2.9 |

| Use | Approval | Use-Specific Regulations |
|---|-------------|-----------------------------|
| Accessory Uses, customarily ancillary to any use listed in this section 2.1 and not permitted as an outright approval use | Conditional | 2.2.1 |
| Any other use that is not specifically listed and defined as a use in Section 2 of this by-law | Conditional | 2.2.1, 2.2.10 |
| Any other use that is not specifically listed in this section 2.1 but that was a legally conforming use existing as of August 12, 1980 | Conditional | 2.2.1 |
| Deposition or extraction of material, which alters the configuration of the land | Conditional | 2.2.1 |

2.2 Use-Specific Regulations

- 2.2.1 Uses listed in section **2.1** of this schedule:
 - (a) must not involve the bulk storage of: acids; ammunition; animal oil or fat; compressed gas, petroleum, coal tar products or derivatives, except for cardlock fuel station, gasoline station full serve, or gasoline station split island; explosives; fertilizer; fireworks; fish; fish oil or meal; flares; fungicides; grain; hops; industrial chemicals; lime; paint; pesticides; radioactive material; scrap or waste materials; sugar; varnish; vegetable oil or fat; or wax;
 - (b) may involve the storage of goods or materials or the placement of machinery, refuse or garbage receptacles, only if they are within a wholly enclosed building, unless they are adequately screened from view from any adjacent arterial street or R district, or any R district across an adjacent street or lane, by a wall, fence or by landscaping that is acceptable to the Director of Planning;
 - (c) may involve the storage of goods or materials, only if they are within a wholly enclosed building, unless the yard or portion of the yard containing the goods or materials is enclosed by a suitable fence or wall restricting public access and such fencing is neatly maintained at all times; and
 - (d) must not use required parking or loading spaces, manoeuvring aisles and the like for the storage of goods or materials or the placement of machinery or of refuse or garbage receptacles.
- 2.2.2 Dwelling unit may be permitted in combination with any use listed in section 2.1 of this schedule if:
 - (a) it is for a caretaker or other person similarly employed; and
 - (b) such dwelling unit is considered to be essential to the operation of the business or establishment.
- 2.2.3 Residential unit associated with and forming an integral part of an artist studio, limited to artist studio class B, may be permitted if:
 - (a) the change of use applies to floor area existing as of February 26, 2013; and
 - (b) additions are limited to a maximum of 10% of the existing floor area.

- 2.2.4 The following uses are permitted as outright approval uses if they are on a site that is at least 61.0 m from any R district:
 - (a) machinery or equipment manufacturing;
 - (b) metal products manufacturing class B;
 - (c) motor vehicle parts manufacturing;
 - (d) textiles or knit goods manufacturing; and
 - (e) transportation equipment manufacturing.
- 2.2.5 General office may not include the offices of accountants, lawyers, notary publics, or real estate, advertising, insurance, travel and ticket agencies.
- 2.2.6 Farmers' market may be permitted if the Director of Planning considers the appropriateness of the use with respect to compatibility with nearby sites, parking, traffic, noise, hours of operation, size of facility and pedestrian amenity.
- 2.2.7 Restaurant class 1 may be permitted if it caters primarily to the needs of employees in the area and does not exceed a maximum gross floor area of 100 m².
- 2.2.8 Accessory buildings customarily ancillary to any use listed in section **2.1** of this schedule are permitted as an outright approval use if:
 - (a) no accessory building exceeds 3.7 m in height, measured to:
 - (i) the highest point of a flat roof,
 - (ii) the deck line of a mansard roof, or
 - (iii) the mean height between the eaves and the ridge of a gable, hip or gambrel roof,
 - provided that no portion of an accessory building exceeds 4.6 m in building height; and
 - (b) the total floor area of all accessory buildings, measured to the extreme outer limits of the building, does not exceed 10% of the total site area.
- 2.2.9 Accessory uses customarily ancillary to any outright approval use listed in section **2.1** of this schedule are permitted if:
 - (a) the total floor area of all accessory uses does not exceed 25% of the gross floor area of the principal and accessory uses combined; and
 - (b) the floor area in accessory uses that are accessible to the public, other than accessory uses associated with an artist studio, is separated from the floor area of all other uses by a wall.



2.2.10 Any other use that is not specifically listed and defined as a use in **Section 2** of this by-law may be permitted if the Director of Planning considers the use to be comparable in nature to the uses listed in section **2.1** of this schedule, having regard to the intent of this schedule.

3 DENSITY, FORM AND PLACEMENT REGULATIONS

This section contains density, form and placement regulations organized by use.

3.1 All Uses

All uses in this district are subject to the following regulations.

3.1.1 Density and Floor Area

- 3.1.1.1 The maximum floor space ratio is 1.50, except that the floor area for:
 - (a) retail uses, including accessory retail use, must not exceed 1,000 m²; and
 - (b) general office must not exceed the greater of 235 m² or 25% of the total gross floor area of all principal and accessory uses combined, except that floor area for general office exceeding 25% of total gross floor area will be permitted on lots on record in the Land Title Office prior to November 21, 1989.
- 3.1.1.2 The Director of Planning may increase the permitted floor space ratio to a maximum of 2.00 if the Director of Planning considers:
 - (a) the relationship of the development with nearby residential areas;
 - (b) the height, bulk, location and overall design of the building and its impacts on the site, surrounding buildings, streets and views; and
 - (c) the intent of this schedule and all applicable Council policies and guidelines.

3.1.2 Building Form and Placement

| | Regulations | M-1B |
|---------|---|--------------------------|
| 3.1.2.1 | Minimum site area | 6,000 m² |
| 3.1.2.2 | Building height | 12.2 m |
| 3.1.2.3 | Minimum side yard width for: | |
| | (a) sites which front onto a major street requiring a landscaped setback | 10% of the site frontage |
| | (b) sites that adjoin a site located in an R district, without the intervention of a lane | 10% of the site frontage |
| | (c) other sites | not required |
| 3.1.2.4 | Rear yard depth | 3.1 m |

Site Area

- 3.1.2.5 The Director of Planning may decrease the minimum site area requirements with respect to any of the uses permitted in this schedule, if:
 - (a) the minimum site area is not less than 3,100 m², unless comprised of 1 or more smaller parcels on record in the Land Title Office as of August 12, 1980; and
 - (b) the Director of Planning considers the intent of this schedule and all applicable Council policies and guidelines.

Building Height

- 3.1.2.6 The Director of Planning may increase the maximum building height if the Director of Planning considers:
 - (a) the relationship of the development with nearby residential areas;
 - (b) the bulk, location and overall design of the building and its impact on the site, surrounding buildings, streets and views; and
 - (c) the intent of this schedule and all applicable Council policies and guidelines.

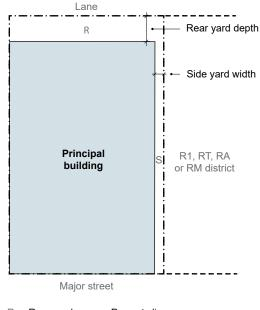
Side Yard

- 3.1.2.7 Despite the minimum side yard width in sections 3.1.2.3(a) and 3.1.2.3(b) above, a side yard need not be less than 1.5 m and need not be greater than 6.1 m.
- 3.1.2.8 Despite the minimum side yard width in section 3.1.2.3(c) above, where a side yard is provided, although not required, the minimum side yard width is 10% of the site frontage, except that a side yard need not be less than 1.5 m and need not be greater than 6.1 m.

Rear Yard

- 3.1.2.9 Despite the minimum rear yard depth in section **3.1.2.4** above, where the rear of the site abuts a lane, the minimum rear yard depth will be decreased by the distance between the rear property line and the ultimate centre line of the lane.
- 3.1.2.10 The Director of Planning may waive the requirement to provide a rear yard if the Director of Planning is satisfied that:

Diagram: Building Placement for Principal Building



- R Rear yard -- Property line
- S Side yard

- (a) the site is located within an area where rear access to the site and adjacent sites is not likely to be required; and
- (b) the site is sufficiently large to provide adequate open space.

4 GENERAL REGULATIONS

All uses in this district are subject to the following regulations.

4.1 Computation of Floor Area

- 4.1.1 Computation of floor area must include all floors of all buildings including accessory buildings, both above and below ground level, measured to the extreme outer limits of the building.
- 4.1.2 Computation of floor area must exclude:
 - (a) balconies and decks, and any other appurtenances that the Director of Planning considers similar to the foregoing, provided that the total area of these exclusions does not exceed 12% of the permitted floor area:
 - (b) patios and roof decks, if the Director of Planning considers the impact on privacy and overlook;
 - (c) where floors are used for off-street parking and loading, the taking on or discharging of passengers, bicycle storage, heating and mechanical equipment, or uses that the Director of Planning considers similar to the foregoing, those floors or portions thereof, which are located:
 - (i) at or below base surface, provided that the maximum exclusion for a parking space does not exceed 7.3 m in length, or
 - (ii) above base surface and where developed as off-street parking are contained in an accessory building located in the rear yard, provided that the maximum exclusion for a parking space does not exceed 7.3 m in length;
 - (d) amenity areas for the social and recreational enjoyment of residents and employees, or providing a service to the public, including facilities for general fitness, general recreation and child day care, provided that:
 - (i) the total area being excluded does not exceed the lesser of 20% of the permitted floor area or 100 m², and
 - (ii) in the case of a child day care facility, the Director of Planning is satisfied that there is a need for a child day care facility in the building or in the immediate neighbourhood; and
 - (e) storage area associated with an artist studio class B where the area is provided below the base surface to a maximum exclusion of 20 m² for each artist studio class B.

M-2

District Schedule

1 INTENT AND OVERVIEW

1.1 Intent

The intent of this schedule is to permit industrial and other uses that are generally incompatible, potentially dangerous, or environmentally incompatible when situated in or near residential districts, but that are beneficial in that they provide industrial employment opportunities or serve a useful or necessary function in the city.

Without limitation, applicable Council policies and guidelines for consideration include the **Non-Industrial Uses (I-2 and M-2) Policies and Guidelines**.

1.2 Overview

The table below provides an overview of outright and conditional approval uses in the M-2 district, categorized by the minimum site area required, where applicable. Applicable density, form and placement regulations in section 3 of this schedule are cross-referenced in the third column.

| Minimum | | Density, Form |
|-----------|--|---------------|
| Site Area | Use | and Placement |
| Oite Area | | Regulations |
| | All uses in section 2.1 of this schedule | 3.1 |

2 USE REGULATIONS

2.1 Outright and Conditional Approval Uses

All outright and conditional approval uses are subject to all other provisions of this by-law, including Section 2, Section 10 and Section 11, and compliance with the regulations of this schedule including section 2.2.

The uses identified in the table below as outright approval uses are permitted in this district and will be issued a permit.

The uses identified in the table below as conditional approval uses may be approved in this district by the Director of Planning or Development Permit Board, with or without conditions, if the Director of Planning or Development Permit Board considers:

- (a) the intent of this schedule and all applicable Council policies and guidelines; and
- (b) the submission of any advisory group, property owner or tenant.

Uses are listed under their general land use category. Applicable use-specific regulations in section 2.2 of this schedule are cross-referenced in the third column. Cross-references to applicable use-specific regulations are provided for information purposes only and do not form part of this by-law.

| Use | Approval | Use-Specific Regulations |
|---|-------------|-----------------------------|
| Agricultural Uses | | |
| Urban Farm - Class B | Conditional | |
| Cultural and Recreational Uses | | |
| Artist Studio - Class A | Outright | 2.2.1 |
| Artist Studio - Class B, provided that the use must not be combined with a Residential Unit | Outright | 2.2.1 |
| Artist Studio - Class B, not permitted as an outright approval use | Conditional | |
| Arts and Culture Event | Outright | 2.2.1 |
| Marina | Conditional | |
| Park or Playground | Conditional | |
| Dwelling Uses | | |
| Dwelling Unit | Conditional | 2.2.2 |
| Residential Unit associated with and forming an integral part of an Artist Studio, limited to Artist Studio - Class B | Conditional | 2.2.3 |
| Institutional Uses | | |
| Ambulance Station | Conditional | |
| Public Authority Use | Conditional | |
| Social Service Centre | Conditional | |
| Manufacturing Uses | | |
| Animal Products Processing | Conditional | |
| Bakery Products Manufacturing | Outright | 2.2.1 |
| Batteries Manufacturing | Outright | 2.2.1 |
| Brewing or Distilling | Outright | 2.2.1 |
| Chemicals or Chemical Products Manufacturing - Class A | Conditional | |
| Chemicals or Chemical Products Manufacturing - Class B | Outright | 2.2.1 |
| Clothing Manufacturing | Outright | 2.2.1 |

| Use | Approval | Use-Specific Regulations |
|---|-------------|--------------------------|
| Dairy Products Manufacturing | Outright | 2.2.1 |
| Electrical Products or Appliances Manufacturing | Outright | 2.2.1 |
| Food or Beverage Products Manufacturing - Class A | Conditional | |
| Food or Beverage Products Manufacturing - Class B | Outright | 2.2.1 |
| Furniture or Fixtures Manufacturing | Outright | 2.2.1 |
| Ice Manufacturing | Outright | 2.2.1 |
| Information Communication Technology Manufacturing | Outright | 2.2.1 |
| Jewellery Manufacturing | Outright | 2.2.1 |
| Leather Products Manufacturing | Outright | 2.2.1 |
| Linoleum or Coated Fabrics Manufacturing | Conditional | |
| Machinery or Equipment Manufacturing | Outright | 2.2.1 |
| Metal Products Manufacturing - Class A | Conditional | |
| Metal Products Manufacturing - Class B | Outright | 2.2.1 |
| Miscellaneous Products Manufacturing - Class A | Conditional | |
| Miscellaneous Products Manufacturing - Class B | Outright | 2.2.1 |
| Motor Vehicle Parts Manufacturing | Outright | 2.2.1 |
| Non-Metallic Mineral Products Manufacturing - Class A | Conditional | |
| Non-Metallic Mineral Products Manufacturing - Class B | Outright | 2.2.1 |
| Paper Manufacturing | Conditional | |
| Paper Products Manufacturing | Outright | 2.2.1 |
| Petroleum Products or Coal Products Manufacturing | Conditional | |
| Plastic Products Manufacturing | Outright | 2.2.1 |
| Printing or Publishing | Outright | 2.2.1 |
| Pulp Manufacturing | Conditional | |
| Rubber Manufacturing | Conditional | |
| Rubber Products Manufacturing | Outright | 2.2.1 |
| Shoes or Boots Manufacturing | Outright | 2.2.1 |
| Textiles or Knit Goods Manufacturing | Outright | 2.2.1 |
| Tobacco Products Manufacturing | Outright | 2.2.1 |
| Transportation Equipment Manufacturing | Outright | 2.2.1 |
| Vegetable Oil Manufacturing | Conditional | |
| Wood Products Manufacturing - Class A | Conditional | |
| Wood Products Manufacturing - Class B | Outright | 2.2.1 |
| Office Uses | | |

| | | Use-Specific |
|---|-------------|--------------|
| Use | Approval | Regulations |
| General Office | Conditional | 2.2.4 |
| Parking Uses | | |
| Parking Uses | Conditional | |
| Retail Uses | | |
| Farmers' Market | Conditional | 2.2.5 |
| Gasoline Station - Full Serve | Outright | 2.2.1 |
| Gasoline Station - Split Island | Conditional | |
| Public Bike Share | Conditional | |
| Retail Store | Conditional | 2.2.6 |
| Vehicle Dealer, in combination with Motor Vehicle Repair Shop | Conditional | |
| Service Uses | | |
| Animal Clinic | Outright | 2.2.1 |
| Catering Establishment | Outright | 2.2.1 |
| Laboratory | Conditional | |
| Laundry or Cleaning Plant | Outright | 2.2.1 |
| Motor Vehicle Repair Shop | Outright | 2.2.1 |
| Motor Vehicle Wash | Conditional | |
| Photofinishing or Photography Laboratory | Conditional | |
| Photofinishing or Photography Studio | Conditional | |
| Print Shop | Conditional | |
| Production or Rehearsal Studio | Outright | 2.2.1 |
| Repair Shop - Class A | Outright | 2.2.1 |
| Repair Shop - Class B | Conditional | |
| Restaurant - Class 1 | Conditional | |
| School - Vocational or Trade | Outright | 2.2.1 |
| Sign Painting Shop | Conditional | |
| Work Shop | Outright | 2.2.1 |
| Transportation and Storage Uses | | |
| Aircraft Landing Place | Conditional | |
| Booming Ground | Conditional | |
| Cold Storage Plant | Outright | 2.2.1 |
| Grain Elevator | Conditional | |
| Marine Terminal or Berth | Conditional | |
| Mini-Storage Warehouse | Conditional | |

| Use | Approval | Use-Specific Regulations |
|--|---|--------------------------|
| Packaging Plant | Outright | 2.2.1 |
| Railway Station or Rail Yard | Conditional | |
| Stockyard | Conditional | |
| Storage Warehouse | Outright | 2.2.1 |
| Storage Yard | Conditional | 2.2.7 |
| Taxicab or Limousine Station | Conditional | |
| Truck Terminal or Courier Depot | Conditional | |
| Weighing or Inspection Station | Conditional | |
| Works Yard | Conditional | |
| Utility and Communication Uses | | |
| Public Utility | Outright | 2.2.1, 2.2.8 |
| Public Utility, not permitted as an outright approval use | Conditional | |
| Radiocommunication Station | Outright | 2.2.1 |
| Recycling Depot | Conditional | |
| Waste Disposal Facility | Conditional | |
| | | |
| Wholesale Uses | | |
| Wholesale Uses Bulk Fuel Depot | Conditional | |
| | Conditional Conditional | |
| Bulk Fuel Depot | | |
| Bulk Fuel Depot Cardlock Fuel Station | Conditional | |
| Bulk Fuel Depot Cardlock Fuel Station Junk Yard or Shop | Conditional Conditional | 2.2.1 |
| Bulk Fuel Depot Cardlock Fuel Station Junk Yard or Shop Lumber and Building Materials Establishment | Conditional Conditional Conditional | 2.2.1 |
| Bulk Fuel Depot Cardlock Fuel Station Junk Yard or Shop Lumber and Building Materials Establishment Wholesaling - Class A | Conditional Conditional Conditional Outright | 2.2.1 |
| Bulk Fuel Depot Cardlock Fuel Station Junk Yard or Shop Lumber and Building Materials Establishment Wholesaling - Class A Wholesaling - Class B | Conditional Conditional Conditional Outright | 2.2.1 |
| Bulk Fuel Depot Cardlock Fuel Station Junk Yard or Shop Lumber and Building Materials Establishment Wholesaling - Class A Wholesaling - Class B uncategorized Accessory Buildings, customarily ancillary to any use listed in this | Conditional Conditional Conditional Outright Conditional | |
| Bulk Fuel Depot Cardlock Fuel Station Junk Yard or Shop Lumber and Building Materials Establishment Wholesaling - Class A Wholesaling - Class B uncategorized Accessory Buildings, customarily ancillary to any use listed in this section 2.1 Accessory Buildings, customarily ancillary to any use listed in this | Conditional Conditional Conditional Outright Conditional Outright | |
| Bulk Fuel Depot Cardlock Fuel Station Junk Yard or Shop Lumber and Building Materials Establishment Wholesaling - Class A Wholesaling - Class B uncategorized Accessory Buildings, customarily ancillary to any use listed in this section 2.1 Accessory Buildings, customarily ancillary to any use listed in this section 2.1 and not permitted as an outright approval use Accessory Uses, customarily ancillary to any outright approval use listed in this section 2.1, other than lounges accessory to brewing or distilling, and accessory retail use in combination with outright | Conditional Conditional Conditional Outright Conditional Outright Conditional | 2.2.1, 2.2.9 |

| Use | Approval | Use-Specific Regulations |
|--|-------------|-----------------------------|
| Any outright approval use listed in this section 2.1 that does not comply with the applicable use-specific regulations in section 2.2.1 of this schedule | Conditional | |
| Deposition or extraction of material, which alters the configuration of the land | Conditional | |

2.2 Use-Specific Regulations

- 2.2.1 Outright approval uses listed in section 2.1 of this schedule must not involve:
 - (a) the bulk storage of: compressed gas, petroleum, coal tar products or derivatives, except for gasoline station - full serve; explosives; fertilizer; fish oil or meal; industrial chemicals; junk; lime; matches; paints; scrap; varnishes; or vegetable oil or fat; or
 - (b) the keeping of live animals, live poultry or other fowl, except for animal clinic.
- 2.2.2 Dwelling unit may be permitted in combination with any use listed in section 2.1 of this schedule if:
 - (a) it is for a caretaker or other person similarly employed; and
 - (b) such dwelling unit is considered to be essential to the operation of the business or establishment.
- 2.2.3 Residential unit associated with and forming an integral part of an artist studio, limited to artist studio class B, may be permitted if:
 - (a) the change of use applies to floor area existing as of February 26, 2013; and
 - (b) additions are limited to a maximum of 10% of the existing floor area.
- 2.2.4 General office may not include the offices of accountants, lawyers, notary publics, or real estate, advertising, insurance, travel and ticket agencies.
- 2.2.5 Farmers' market may be permitted if the Director of Planning considers the appropriateness of the use with respect to compatibility with nearby sites, parking, traffic, noise, hours of operation, size of facility and pedestrian amenity.
- 2.2.6 Retail store is limited to:
 - (a) convenience store in combination with a gasoline station full serve or gasoline station split island;
 - (b) retail store for the renting of merchandise in which the exclusive use of at least 50% of the floor area is for the storage of inventory; and

- (c) limited service food establishment, which means the use of premises for the primary purpose of selling, or selling and serving, prepared food to the public during all hours of operation, where:
 - (i) the premises include not more than 16 indoor or outdoor seats for customers consuming food purchased on the premises,
 - (ii) customers may also purchase food for take-out, and
 - (iii) live entertainment is not available.
- 2.2.7 Storage yard must be enclosed by a suitable fence that is painted and neatly maintained at all times.
- 2.2.8 Public utility is permitted as an outright approval use if it is located on a site at least 61.0 m from any R district.
- 2.2.9 Accessory buildings customarily ancillary to any use listed in section **2.1** of this schedule are permitted as an outright approval use if:
 - (a) no accessory building exceeds 3.7 m in height, measured to:
 - the highest point of a flat roof,
 - (ii) the deck line of a mansard roof, or
 - (iii) the mean height between the eaves and the ridge of a gable, hip or gambrel roof, provided that no portion of an accessory building exceeds 4.6 m in building height; and
 - (b) the total floor area of all accessory buildings, measured to the extreme outer limits of the building, does not exceed 10% of the total site area,

except that the Director of Planning may vary the height, floor area and site area regulations.

- 2.2.10 Accessory uses customarily ancillary to any outright approval use listed in section 2.1 of this schedule, other than lounges accessory to brewing or distilling, and accessory retail use in combination with outright approval wholesale uses listed in section 2.1 of this schedule, are permitted if:
 - (a) the total floor area of all accessory uses does not exceed 33.3% of the gross floor area of the principal and accessory uses combined, unless the accessory use is permitted as an outright approval use pursuant to section 2.1 of this schedule; and
 - (b) the floor area in accessory retail use, other than accessory retail use associated with an artist studio, is separated from the floor area of all other uses by a wall, and the other uses are not accessible to the public,

except that Director of Planning may vary the floor area regulations.

2.2.11 Any other use that is not specifically listed and defined as a use in **Section 2** of this by-law may be permitted as a conditional approval use if the Director of Planning considers the use to be comparable in nature to the uses listed in section **2.1** of this schedule, having regard to the intent of this schedule.

3 DENSITY, FORM AND PLACEMENT REGULATIONS

This section contains density, form and placement regulations organized by use.

3.1 All Uses

All uses in this district are subject to the following regulations.

3.1.1 Density and Floor Area

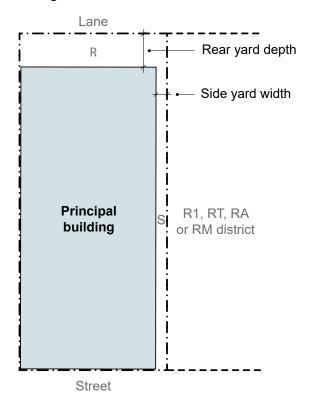
- 3.1.1.1 The maximum floor space ratio is 5.00, subject to the following allocations:
 - (a) the maximum floor space ratio is 5.00 for manufacturing uses, transportation and storage uses, and wholesaling class A; and
 - (b) the maximum floor space ratio is 1.00 for all other uses combined, except that the floor area for:
 - (i) retail uses, including accessory retail use, must not exceed 1,000 m², except that for convenience store in combination with a gasoline station full serve or gasoline station split island, the floor area must not exceed 200 m² per site,
 - (ii) general office must not exceed the greater of 235 m² or 25% of the total gross floor area of all principal and accessory uses combined,
 - (iii) restaurant class 1 must not exceed 300 m², and
 - (iv) a lounge use accessory to brewing or distilling must not exceed:
 - (A) 80 m² for any portion of the lounge use located within the principal building, and
 - (B) 80 m² for any portion of the lounge use located outside the principal building.

3.1.2 Building Form and Placement

| | Regulations | M-2 |
|---------|---|--------------|
| 3.1.2.1 | Maximum building height | 30.5 m |
| 3.1.2.2 | Minimum side yard width for a side yard that: | |
| | (a) adjoins a site located in any RM district, without the intervention of a lane | 1.5 m |
| | (b) adjoins a site located in any R1, RT or RA district, without the intervention of a lane | 0.9 m |
| | (c) does not adjoin a site located in an R district | not required |
| 3.1.2.3 | Minimum rear yard depth | 3.1 m |

- 3.1.2.4 Building Height
- 3.1.2.5 The Director of Planning or the Development Permit Board may increase the maximum building height in section 3.1.2.1 above.
- 3.1.2.6 Side Yard
- 3.1.2.7 Despite the minimum side yard width in section 3.1.2.2(b) above, in the case of a corner site, an exterior side yard is not required.
- 3.1.2.8 Despite the minimum side yard width in section 3.1.2.2(c) above, where a side yard is provided, although not required, the minimum side yard depth is 0.9 m.
- 3.1.2.9 Rear Yard
- 3.1.2.10 Despite the minimum rear yard depth in section 3.1.2.3 above, where the rear of a site abuts a lane, the required minimum rear yard depth will be decreased by the distance between the rear property line and the ultimate centre line of the lane.

Diagram: Building placement for principal building



- R Rear yard -- Property line
- S Side yard
- 3.1.2.11 The Director of Planning may waive the requirement to provide a rear yard if the Director of Planning is satisfied that:
 - (a) the site is located within an area where rear access to the site and adjacent sites is not likely to be required; and
 - (b) the site is sufficiently large to provide adequate open space.

4 GENERAL REGULATIONS

All uses in this district are subject to the following regulations.

4.1 Computation of Floor Area

- 4.1.1 Computation of floor area must include all floors of all buildings including accessory buildings, both above and below ground level, measured to the extreme outer limits of the building.
- 4.1.2 Computation of floor area must exclude:
 - (a) balconies and decks, and any other appurtenances that the Director of Planning considers similar to the foregoing, provided that the total area of these exclusions does not exceed 12% of the permitted floor area:
 - (b) patios and roof decks, if the Director of Planning considers the impact on privacy and overlook;
 - (c) where floors are used for off-street parking and loading, the taking on or discharging of passengers, bicycle storage, heating and mechanical equipment, or uses that the Director of Planning considers similar to the foregoing, those floors or portions thereof, which are located:
 - (i) at or below base surface, provided that the maximum exclusion for a parking space does not exceed 7.3 m in length, or
 - (ii) above base surface and where developed as off-street parking are contained in an accessory building located in the rear yard, provided that the maximum exclusion for a parking space does not exceed 7.3 m in length;
 - (d) amenity areas for the social and recreational enjoyment of residents and employees, or providing a service to the public, including facilities for general fitness, general recreation and child day care, provided that:
 - (i) the total area being excluded does not exceed the lesser of 20% of the permitted floor area or 100 m², and
 - (ii) in the case of a child day care facility, the Director of Planning is satisfied that there is a need for a child day care facility in the building or in the immediate neighbourhood; and
 - (e) storage area associated with an artist studio class B where the area is provided below the base surface, to a maximum exclusion of 20 m² for each artist studio class B.

MC-1 and MC-2

Districts Schedule

1 INTENT AND OVERVIEW

1.1 Intent

The intent of this schedule is to reinforce the mixed-use nature of this area, with dwelling, commercial and light industrial uses permitted. Emphasis is placed on building design that furthers compatibility among uses and contributes to area character and pedestrian interest. The MC-2 district differs from the MC-1 district in limiting dwelling uses in areas adjacent to a heavy impact industrial district. Acoustic regulations in **Section 10** of this by-law apply to dwelling units close to arterial streets.

Within the False Creek Flats, a portion of the MC-1 district north of Malkin Avenue is identified as "sub-area A" in Map 1: MC-1 District Sub-Area A, for the purpose of establishing permitted uses, building height, setbacks and floor area. In sub-area A, additional discretionary building height and density may also be considered to achieve new secured market rental housing to provide a transition between the residential area north of Atlantic and Prior Streets and the employment-focused area of the False Creek Flats to the south.

Without limitation, applicable Council policies and guidelines for consideration include the MC-1 and MC-2 Guidelines for Cedar Cottage, Hudson Street, East Hastings (Clark to Semlin) and False Creek Flats (Malkin-Atlantic-Prior) Areas.

Prior St

Prior St

Sub-Area A

Sub-Area A

Sub-Area A

- MC-1 Boundary

Map 1: MC-1 District Sub-Area A

1.2 Overview

The table below provides an overview of outright and conditional approval uses in the MC-1 and MC-2 districts, categorized by the minimum site area required, where applicable. Applicable density, form and placement regulations in section 3 of this schedule are cross-referenced in the third column.

| Minimum Site Area | Use | Density, Form and Placement Regulations |
|----------------------|--|---|
| | All uses in section 2.1 of this schedule | 3.1 |

2 USE REGULATIONS

2.1 Outright and Conditional Approval Uses

All outright and conditional approval uses are subject to all other provisions of this by-law, including Section 2, Section 10 and Section 11, and compliance with the regulations of this schedule including section 2.2.

The uses identified in the table below as outright approval uses are permitted in these districts and will be issued a permit.

The uses identified in the table below as conditional approval uses may be approved in these districts by the Director of Planning or Development Permit Board, with or without conditions, if the Director of Planning or Development Permit Board considers:

- (a) the intent of this schedule and all applicable Council policies and guidelines; and
- (b) the submission of any advisory group, property owner or tenant.

Uses are listed under their general land use category. Applicable use-specific regulations in section 2.2 of this schedule are cross-referenced in the third column. Cross-references to applicable use-specific regulations are provided for information purposes only and do not form part of this by-law.

| Use | Approval | Use-Specific Regulations |
|--|-------------|--------------------------|
| Agricultural Uses | | |
| Urban Farm - Class B | Conditional | 2.2.1 |
| Cultural and Recreational Uses | | |
| Artist Studio - Class A, provided that the use must not be combined with a Residential Unit | Outright | 2.2.2, 2.2.3 |
| Artist Studio - Class A, not permitted as an outright approval use and only in the MC-1 district | Conditional | 2.2.1 |
| Artist Studio - Class B | Conditional | 2.2.1 |
| Arts and Culture Event | Outright | 2.2.2, 2.2.3 |
| Billiard Hall | Conditional | 2.2.1 |
| Bowling Alley | Conditional | 2.2.1 |
| Club | Conditional | 2.2.1 |
| Community Centre or Neighbourhood House | Conditional | 2.2.1 |
| Fitness Centre | Conditional | 2.2.1 |
| Hall | Conditional | 2.2.1 |
| Library | Outright | 2.2.2, 2.2.3 |
| Museum or Archives | Outright | 2.2.2, 2.2.3 |
| Park or Playground | Conditional | 2.2.1 |
| Rink | Conditional | 2.2.1 |
| Swimming Pool | Conditional | 2.2.1 |
| Theatre | Conditional | 2.2.1 |
| Zoo or Botanical Garden | Conditional | 2.2.1 |
| Dwelling Uses | | |
| Dwelling Unit, only in the MC-2 district | Conditional | 2.2.1, 2.2.4 |

| Use | Approval | Use-Specific Regulations |
|---|-------------|--------------------------|
| Mixed-Use Residential Building, only in the MC-1 district | Conditional | 2.2.1, 2.2.5, 2.2.6 |
| Multiple Conversion Dwelling, resulting from the conversion of a building existing prior to June 18, 1956, only in the MC-1 district | Conditional | 2.2.1, 2.2.7 |
| Multiple Dwelling, only in the MC-1 district but not in sub-area A | Conditional | 2.2.1 |
| Residential Unit associated with and forming an integral part of an Artist Studio, only in the MC-1 district | Conditional | 2.2.1 |
| Residential Unit associated with and forming an integral part of an Artist Studio, limited to Artist Studio - Class B and only in the MC-2 district | Conditional | 2.2.1, 2.2.8 |
| Seniors Supportive or Assisted Housing, only in the MC-1 district | Conditional | 2.2.1 |
| Institutional Uses | | |
| Ambulance Station | Conditional | 2.2.1 |
| Child Day Care Facility | Conditional | 2.2.1 |
| Church | Conditional | 2.2.1 |
| Community Care Facility - Class A | Conditional | 2.2.1 |
| Community Care Facility - Class B | Conditional | 2.2.1 |
| Detoxification Centre | Conditional | 2.2.1 |
| Group Residence | Conditional | 2.2.1 |
| Public Authority Use | Conditional | 2.2.1 |
| School - Elementary or Secondary | Conditional | 2.2.1 |
| School - University or College | Conditional | 2.2.1 |
| Social Service Centre | Conditional | 2.2.1 |
| Manufacturing Uses | | |
| Bakery Products Manufacturing | Outright | 2.2.2, 2.2.3 |
| Chemicals or Chemical Products Manufacturing - Class B | Outright | 2.2.2, 2.2.3 |
| Clothing Manufacturing | Outright | 2.2.2, 2.2.3 |
| Dairy Products Manufacturing | Outright | 2.2.2, 2.2.3 |
| Electrical Products or Appliances Manufacturing | Outright | 2.2.2, 2.2.3 |
| Food or Beverage Products Manufacturing - Class A | Conditional | 2.2.1 |
| Food or Beverage Products Manufacturing - Class B | Outright | 2.2.2, 2.2.3 |
| Furniture or Fixtures Manufacturing | Outright | 2.2.2, 2.2.3 |
| Ice Manufacturing | Outright | 2.2.2, 2.2.3 |
| Information Communication Technology Manufacturing | Outright | 2.2.2, 2.2.3 |
| Jewellery Manufacturing | Outright | 2.2.2, 2.2.3 |

| Use | Approval | Use-Specific Regulations |
|---|--|--|
| Leather Products Manufacturing | Outright | 2.2.2, 2.2.3 |
| Metal Products Manufacturing - Class B | Conditional | 2.2.1 |
| Miscellaneous Products Manufacturing - Class B | Outright | 2.2.2, 2.2.3 |
| Non-Metallic Mineral Products Manufacturing - Class B | Outright | 2.2.2, 2.2.3 |
| Paper Products Manufacturing | Outright | 2.2.2, 2.2.3 |
| Plastic Products Manufacturing | Outright | 2.2.2, 2.2.3 |
| Printing or Publishing | Outright | 2.2.2, 2.2.3 |
| Shoes or Boots Manufacturing | Outright | 2.2.2, 2.2.3 |
| Textiles or Knit Goods Manufacturing | Conditional | 2.2.1 |
| Tobacco Products Manufacturing | Outright | 2.2.2, 2.2.3 |
| Wood Products Manufacturing - Class B | Conditional | 2.2.1 |
| Office Uses | | |
| Financial Institution | Outright | 2.2.2, 2.2.3 |
| General Office | Outright | 2.2.2, 2.2.3 |
| Health Care Office | Outright | 2.2.2, 2.2.3 |
| Health Enhancement Centre | Conditional | 2.2.1 |
| Parking Uses | | |
| Parking Area | Conditional | 2.2.1 |
| Retail Uses | | |
| Farmers' Market | Conditional | 2.2.1, 2.2.9 |
| Furniture and Appliance Store | Conditional | |
| | | 2.2.1 |
| Gasoline Station - Full Serve | Conditional | 2.2.1 |
| Gasoline Station - Full Serve Gasoline Station - Split Island | | |
| | Conditional | 2.2.1 |
| Gasoline Station - Split Island | Conditional Conditional | 2.2.1 |
| Gasoline Station - Split Island Grocery or Drug Store, except for Small-Scale Pharmacy | Conditional Conditional Outright | 2.2.1 2.2.1 2.2.2, 2.2.3 |
| Gasoline Station - Split Island Grocery or Drug Store, except for Small-Scale Pharmacy Grocery Store with Liquor Store | Conditional Conditional Outright Conditional | 2.2.1 2.2.1 2.2.2, 2.2.3 2.2.1 |
| Gasoline Station - Split Island Grocery or Drug Store, except for Small-Scale Pharmacy Grocery Store with Liquor Store Liquor Store | Conditional Conditional Outright Conditional Conditional | 2.2.1 2.2.1 2.2.2, 2.2.3 2.2.1 2.2.1 |
| Gasoline Station - Split Island Grocery or Drug Store, except for Small-Scale Pharmacy Grocery Store with Liquor Store Liquor Store Pawnshop | Conditional Conditional Outright Conditional Conditional Conditional | 2.2.1 2.2.2, 2.2.3 2.2.1 2.2.1 2.2.1 |
| Gasoline Station - Split Island Grocery or Drug Store, except for Small-Scale Pharmacy Grocery Store with Liquor Store Liquor Store Pawnshop Public Bike Share | Conditional Conditional Outright Conditional Conditional Conditional Conditional | 2.2.1 2.2.2, 2.2.3 2.2.1 2.2.1 2.2.1 2.2.1 2.2.1 |
| Gasoline Station - Split Island Grocery or Drug Store, except for Small-Scale Pharmacy Grocery Store with Liquor Store Liquor Store Pawnshop Public Bike Share Retail Store | Conditional Conditional Outright Conditional Conditional Conditional Conditional Conditional Conditional | 2.2.1 2.2.2, 2.2.3 2.2.1 2.2.1 2.2.1 2.2.1 2.2.1 2.2.2 |
| Gasoline Station - Split Island Grocery or Drug Store, except for Small-Scale Pharmacy Grocery Store with Liquor Store Liquor Store Pawnshop Public Bike Share Retail Store Secondhand Store | Conditional Conditional Outright Conditional Conditional Conditional Conditional Conditional Conditional Conditional Conditional | 2.2.1 2.2.2, 2.2.3 2.2.1 2.2.1 2.2.1 2.2.1 2.2.1 2.2.2 2.2.2 |
| Gasoline Station - Split Island Grocery or Drug Store, except for Small-Scale Pharmacy Grocery Store with Liquor Store Liquor Store Pawnshop Public Bike Share Retail Store Secondhand Store Small-Scale Pharmacy | Conditional Conditional Outright Conditional | 2.2.1 2.2.2, 2.2.3 2.2.1 2.2.1 2.2.1 2.2.1 2.2.1 2.2.2 2.2.1 2.2.1 |

| Use | Approval | Use-Specific |
|--|-------------|-------------------|
| Auction Hall | Conditional | Regulations 2.2.1 |
| Barber Shop or Beauty Salon | Outright | 2.2.1 |
| Beauty and Wellness Centre | Outright | 2.2.2, 2.2.3 |
| Bed and Breakfast Accommodation | Outright | 2.2.2, 2.2.3 |
| | | |
| Catering Establishment Funeral Home | Outright | 2.2.2, 2.2.3 |
| | Conditional | 2.2.1 |
| Laboratory | Outright | 2.2.2 |
| Laundromat or Dry Cleaning Establishment | Outright | 2.2.2, 2.2.3 |
| Laundry or Cleaning Plant | Outright | 2.2.2, 2.2.3 |
| Motor Vehicle Repair Shop | Outright | 2.2.2, 2.2.3 |
| Motor Vehicle Wash | Outright | 2.2.2, 2.2.3 |
| Neighbourhood Public House | Conditional | 2.2.1 |
| Photofinishing or Photography Laboratory | Outright | 2.2.2, 2.2.3 |
| Photofinishing or Photography Studio | Outright | 2.2.2, 2.2.3 |
| Print Shop | Outright | 2.2.2, 2.2.3 |
| Production or Rehearsal Studio | Outright | 2.2.2, 2.2.3 |
| Repair Shop - Class A | Outright | 2.2.2, 2.2.3 |
| Repair Shop - Class B | Outright | 2.2.2, 2.2.3 |
| Restaurant - Class 1 | Outright | 2.2.2, 2.2.3 |
| School - Arts or Self-Improvement | Outright | 2.2.2, 2.2.3 |
| School - Business | Outright | 2.2.2, 2.2.3 |
| School - Vocational or Trade | Outright | 2.2.2, 2.2.3 |
| Sign Painting Shop | Outright | 2.2.2, 2.2.3 |
| Work Shop | Outright | 2.2.2, 2.2.3 |
| Transportation and Storage Uses | | |
| Cold Storage Plant | Conditional | 2.2.1 |
| Mini-Storage Warehouse | Conditional | 2.2.1 |
| Storage Warehouse | Conditional | 2.2.1 |
| Taxicab or Limousine Station | Conditional | 2.2.1 |
| Works Yard | Conditional | 2.2.1 |
| Utility and Communication Uses | | |
| Public Utility | Conditional | 2.2.1 |
| Radiocommunication Station | Conditional | 2.2.1 |
| Recycling Depot | Conditional | 2.2.1 |

| Use | Approval | Use-Specific Regulations |
|---|-------------|--------------------------|
| Wholesale Uses | | |
| Lumber and Building Materials Establishment | Conditional | 2.2.1 |
| Wholesaling - Class A | Conditional | 2.2.1 |
| Wholesaling - Class B | Conditional | 2.2.1 |
| uncategorized | | |
| Accessory Buildings, customarily ancillary to any use listed in this section 2.1 | Outright | 2.2.2, 2.2.3, 2.2.10 |
| Accessory Uses, customarily ancillary to any outright approval use listed in this section 2.1 | Outright | 2.2.2, 2.2.3, 2.2.11 |
| Accessory Uses, customarily ancillary to any conditional approval use listed in this section 2.1 | Conditional | 2.2.1, 2.2.12 |
| Any other use that is not specifically listed and defined as a use in Section 2 of this by-law | Conditional | 2.2.1, 2.2.13 |
| Deposition or extraction of material, which alters the configuration of the land | Conditional | 2.2.1 |

2.2 Use-Specific Regulations

- 2.2.1 Conditional approval uses listed in section **2.1** of this schedule:
 - (a) must not involve the bulk storage of: acids; ammunition, explosives, fireworks, flares or matches; animal oil or fat, fish, fish oil or meal, or vegetable oil or fat; compressed gas, petroleum, coal tar products or derivatives, except for gasoline station full serve or gasoline station split island; cotton waste; fertilizer; fungicides, herbicides or pesticides; grain, hops or sugar; industrial chemicals; junk; lime; paints or varnishes; radioactive materials; rags; scrap or waste materials; or wax;
 - (b) may involve the storage of the following only if they are wholly within a completely enclosed building: animal oil or fat, fish, fish oil or meal, or vegetable oil or fat; fungicides, herbicides or pesticides; grain, hops or sugar; paints, oil shellac, turpentine or varnishes; scrap or waste materials; or toxic or corrosive chemicals or acids;
 - (c) must be carried on wholly within a completely enclosed building, except for the following:
 - (i) display of flowers, plants, fruits and vegetables,
 - (ii) farmers' market,
 - (iii) gasoline station full serve,
 - (iv) gasoline station split island,
 - (v) lumber and building materials establishment,

- (vi) neighbourhood public house,
- (vii) outdoor eating area in combination with a club, subject to any conditions that the Director of Planning considers necessary, having regard to the area and location of the eating area with respect to adjoining sites, the hours of operation and the intent of this schedule,
- (viii) parking and loading facilities,
- (ix) public bike share,
- (x) transportation and storage uses,
- (xi) urban farm class B, and
- (xii) vehicle dealer,

except that the Director of Planning may vary this regulation to permit the outdoor display of retail goods, and the Director of Planning may impose any conditions that the Director of Planning considers necessary, having regard to the type of merchandise, the area and location of the display with respect to adjoining sites, the hours of operation, and the intent of this schedule and all applicable Council policies and guidelines; and

- (d) must not involve the storage or placement of goods, materials, machinery, or garbage or recycling containers outside a building, unless they are:
 - (i) enclosed by a suitable fence or wall restricting public access, and
 - (ii) adequately screened from view from any adjacent R district, or any R district across an adjacent street or lane, by evergreen planting, wall, or fence or related landscaping that is acceptable to the Director of Planning; and
- (e) must not be carried on outside a building, despite sections **2.2.1(c)** and **2.2.1(d)** above, unless appropriate measures are taken to the satisfaction of the Director of Planning to minimize any noxious or otherwise objectionable impacts that could adversely affect the surrounding area.
- 2.2.2 Outright approval uses listed in section **2.1** of this schedule:
 - (a) must not involve the bulk storage of: acids; ammunition, explosives, fireworks, flares or matches; animal oil or fat, fish, fish oil or meal, or vegetable oil or fat; compressed gas, petroleum, coal tar products or derivatives, except for gasoline station full serve or gasoline station split island; cotton waste; fertilizer; fungicides, herbicides or pesticides; grain, hops or sugar; industrial chemicals; junk; lime; paints or varnishes; radioactive materials; rags; scrap or waste materials; or wax;
 - (b) may involve the storage of the following only if they are wholly within a completely enclosed building: animal oil or fat, fish, fish oil or meal, or vegetable oil or fat; fungicides, herbicides or pesticides; grain, hops or sugar; paints, oil shellac, turpentine or varnishes; scrap or waste material; or toxic or corrosive chemicals or acids;
 - (c) must be carried on wholly within a completely enclosed building, except for the following:
 - (i) arts and culture event,

- (ii) display of flowers, plants, fruits and vegetables,
- (iii) gasoline station full serve,
- (iv) gasoline station split island,
- (v) lumber and building materials establishment,
- (vi) neighbourhood public house,
- (vii) outdoor eating area in combination with a grocery or drug store, or retail store, subject to any conditions that the Director of Planning considers necessary, having regard to the area and location of the eating area with respect to adjoining sites, the hours of operation and the intent of this schedule,
- (viii) parking and loading facilities,
- (ix) restaurant,
- (x) transportation and storage uses, and
- (xi) vehicle dealer,

except that the Director of Planning may vary this regulation to permit the outdoor display of retail goods, and the Director of Planning may impose any conditions that the Director of Planning considers necessary, having regard to the type of merchandise, the area and location of the display with respect to adjoining sites, the hours of operation, and the intent of this schedule and all applicable Council policies and guidelines; and

- (d) must not involve the storage or placement of goods, materials, machinery, or garbage or recycling containers outside a building, unless they are enclosed by a minimum 1.8 m high fence, wall or evergreen planting, to restrict public access and screen from public view.
- 2.2.3 Outright approval uses listed in section 2.1 of this schedule, other than dwelling uses, must not involve the keeping of live animals, except for animal clinic, laboratory or retail store.
- 2.2.4 Dwelling unit may be permitted in combination with any use listed in section 2.1 of this schedule if:
 - (a) it is for a caretaker or other person similarly employed; and
 - (b) such dwelling unit is considered to be essential to the operation of the business or establishment.
- 2.2.5 Any of the non-dwelling uses listed in section **2.1** of this schedule are permitted in a mixed-use residential building.
- 2.2.6 Mixed-use residential building may be permitted if:
 - (a) dwelling uses are not permitted on the first storey of a building, within a depth of 10.7 m from the front wall of the building and extending across its full width, other than entrances to the portion containing dwelling uses; and

- (b) the Director of Planning considers the design and liveability of the dwelling units.
- 2.2.7 Multiple conversion dwelling, resulting from the conversion of a building existing prior to June 18, 1956, may be permitted if:
 - (a) the Director of Planning considers the quality and liveability of the resulting dwelling units, the suitability of the building for conversion in terms of age and size, and the impact of the conversion on adjacent properties; and
 - (b) it contains no housekeeping or sleeping units.
- 2.2.8 In the MC-2 district, residential unit associated with and forming an integral part of an artist studio, limited to artist studio class B, may be permitted if:
 - (a) the change of use applies to floor area existing as of February 26, 2013; and
 - (b) additions are limited to a maximum of 10% of the existing floor area.
- 2.2.9 Farmers' market may be permitted if the Director of Planning considers the appropriateness of the use with respect to compatibility with nearby sites, parking, traffic, noise, hours of operation, size of facility and pedestrian amenity.
- 2.2.10 Accessory buildings customarily ancillary to any use listed in section **2.1** of this schedule are permitted as an outright approval use if:
 - (a) no accessory building exceeds 3.7 m in height, measured to:
 - (i) the highest point of a flat roof,
 - (ii) the deck line of a mansard roof, or
 - (iii) the mean height between the eaves and the ridge of a gable, hip or gambrel roof,
 - provided that no portion of an accessory building exceeds 4.6 m in building height;
 - (b) all accessory buildings are located:
 - (i) in the rear yard, and
 - (ii) at least 3.1 m from the ultimate centre line of any rear or flanking lane; and
 - (c) the total floor area of all accessory buildings, measured to the extreme outer limits of the building, does not exceed 15% of the total site area.

except that the Director of Planning may vary the maximum height, floor area and location regulations, provided that the varied height does not exceed 12.2 m and the varied floor area does not exceed 33.3% of the gross floor area of the principal and accessory uses combined.

2.2.11 Accessory uses customarily ancillary to any outright approval listed in section 2.1 of this schedule are permitted if the total floor area of all accessory uses is not greater than 25% of the gross floor area of

the principal and accessory uses combined, except that the Director of Planning may vary the floor area regulations provided that the varied floor area does not exceed 33.3% of the gross floor area of the principal and accessory uses combined.

- 2.2.12 Accessory uses customarily ancillary to any conditional approval use listed in section **2.1** of this schedule must comply with the provisions in section **2.2.11** above.
- 2.2.13 Any other use that is not listed and defined as a use in **Section 2** of this by-law may be permitted as a conditional approval use if the Director of Planning considers the use to be comparable in nature to the uses listed in section **2.1** of this schedule, having regard for the intent of this schedule.

3 DENSITY, FORM AND PLACEMENT REGULATIONS

This section contains density, form and placement regulations organized by use.

3.1 All Uses

All uses in these districts are subject subject to the following regulations.

3.1.1 Density and Floor Area

- 3.1.1.1 The maximum floor space ratio is 0.75.
- 3.1.1.2 Despite section **3.1.1.1** above, if the Director of Planning considers the intent of this schedule and all applicable Council policies and guidelines, and the submissions of any advisory group, neighbourhood property owner or tenant, the Director of Planning may increase the permitted floor space ratio in sub-area A to a maximum of 2.50, provided that the maximum floor space ratio is 1.50 for:
 - (a) cultural and recreational uses;
 - (b) institutional uses;
 - (c) manufacturing uses, transportation and storage uses, utility and communication uses, and wholesale uses, combined;
 - (d) office uses;
 - (e) parking uses;
 - (f) service uses; and
 - (g) any other use approved in accordance with section 2.2.13 of this schedule.
- 3.1.1.3 Despite section **3.1.1.1** above, if the Director of Planning considers the intent of this schedule and all applicable Council policies and guidelines, and the submission of any advisory group, neighbourhood property owner or tenant, the Director of Planning may increase the permitted floor space ratio in sub-area A for dwelling uses, provided that either:
 - (a) all of the residential floor area is developed as social housing; or
 - (b) all of the dwelling units are developed as secured market rental housing,

to a maximum additional floor space ratio of 1.80, provided that a minimum 0.70 floor space ratio of any cultural and recreational uses, manufacturing uses, transportation and storage uses, utility and communication uses, or wholesale uses is provided.

3.1.1.4 Despite section **3.1.1.1** above, if the Director Planning considers the intent of this schedule and all applicable Council policies and guidelines, and the submission of any advisory group, neighbourhood property owner or tenant, the Director of Planning may increase the permitted floor space ratio in the

MC-1 district, excluding sub-area A, and in the MC-2 district to a maximum of 2.50, subject to the following allocations:

- (a) the maximum floor space ratio is 1.50 for:
 - (i) cultural and recreational uses,
 - (ii) institutional uses,
 - (iii) manufacturing uses, transportation and storage uses, utility and communication uses, and wholesale uses, combined,
 - (iv) office uses,
 - (v) parking uses,
 - (vi) service uses, and
 - (vii) any other use approved in accordance with section 2.2.13 of this schedule;
- (b) in the MC-1 district, excluding sub-area A, the maximum floor space ratio is 1.50 for dwelling uses, except that the Director of Planning may increase the maximum floor space ratio for dwelling uses to a maximum of 1.80 and, for the purposes of this section 3.1.1.4(b), where there is a residential unit associated with and forming an integral part of an artist studio, the artist studio is also considered a dwelling use;
- (c) in the MC-2 district, the maximum floor space ratio is 1.00 for dwelling uses; and
- (d) the maximum floor area for retail uses is 1,300 m².

3.1.2 Building Form and Placement

| | Regulations | MC-1 and MC-2 | |
|---------|---|---|--|
| 3.1.2.1 | Maximum building height | 12.2 m | |
| 3.1.2.2 | Front yard and front setback | not permitted | |
| 3.1.2.3 | Side yard | not required | |
| 3.1.2.4 | Minimum rear yard depth | 3.1 m | |
| 3.1.2.5 | Minimum rear setback for portions of buildings: | | |
| | (a) containing dwelling uses | | |
| | (b) at the second storey, other than open roof gardens at the second storey floor level | 7.6 m from the rear property line across the full width of the building | |
| | (c) at the third storey | | |

| Regulations | MC-1 and MC-2 |
|------------------------------------|---|
| (d) at the fourth storey and above | 9.1 m from the rear property line across the full width of the site |

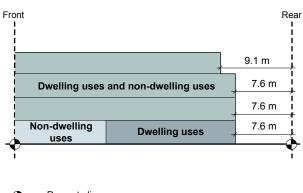
Building Height

- 3.1.2.6 The Director of Planning or the Development Permit Board may increase the maximum building height to a height not exceeding 13.8 m, if the Director of Planning or the Development Permit Board considers:
 - (a) the intent of this schedule and all applicable Council policies and guidelines; and
 - (b) the submission of any advisory group, property owner or tenant.

Front Yard and Front Setback

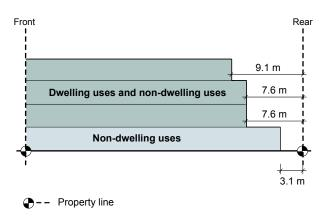
- 3.1.2.7 Despite section **3.1.2.2** above, a setback of 1.2 m from the front property line is required for any parking area.
- 3.1.2.8 Despite section **3.1.2.2** above, the Director of Planning may:
 - (a) permit a front yard or front setback where a pedestrian or shopping courtyard or other features benefitting pedestrian character are provided;
 - (b) permit a front setback to improve the liveability of dwelling uses or community care facilities or group residences located above grade; and
 - (c) require a front setback from Heatley Avenue or Atlantic Street for sites in the MC-1 district, to provide a transition to dwelling units fronting on either of those streets,

Diagram: Mixed-use residential building with dwelling on the first storey



Property line

Diagram: Mixed-use residential building with no dwelling on the first storey



if the Director of Planning considers the intent of this schedule and all applicable Council policies and guidelines, and the submission of any advisory group, property owner or tenant.

Side Yard and Side Setback

- 3.1.2.9 Despite section **3.1.2.3** above, on a corner site, a setback of 1.2 m from the side property line abutting the flanking street is required for any parking area.
- 3.1.2.10 Despite the minimum side yard width in section **3.1.2.3** above, where a side yard is provided, although not required, the minimum side yard width is 0.9 m.

Rear Yard and Rear Setback

- 3.1.2.11 Despite the minimum rear yard depth in section **3.1.2.4** above, where the rear of a site abuts a lane, the required minimum rear yard depth will be decreased by the distance between the rear property line and the ultimate centre line of the lane.
- 3.1.2.12 Despite the minimum rear setback in section **3.1.2.5** above, where the rear of a site abuts a lane, the required minimum rear setback will be decreased by the distance between the rear property line and the ultimate centre line of the lane.

4 GENERAL REGULATIONS

All uses in these districts are subject to the following regulations.

4.1 Computation of Floor Area

- 4.1.1 Computation of floor area must include all floors of all buildings including accessory buildings, both above and below ground level, measured to the extreme outer limits of the building.
- 4.1.2 Computation of floor area must exclude:
 - (a) balconies and decks, and any other appurtenances that the Director of Planning considers similar to the foregoing, provided that the total area of these exclusions does not exceed 12% of the permitted floor area:
 - (b) patios and roof decks, if the Director of Planning considers the impact on privacy and overlook;
 - (c) where floors are used for off-street parking and loading, the taking on or discharging of passengers, bicycle storage, heating and mechanical equipment, or uses that the Director of Planning considers similar to the foregoing, those floors or portions thereof, which are located:
 - (i) at or below base surface, provided that the maximum exclusion for a parking space does not exceed 7.3 m in length, or
 - (ii) above base surface and where developed as off-street parking are contained in an accessory building located in the rear yard, provided that the maximum exclusion for a parking space does not exceed 7.3 m in length;
 - (d) amenity areas, including child day care facilities, recreation facilities and meeting rooms, accessory to a dwelling use, to a maximum area of 10% of the total permitted floor area, provided that for child day care facilities the Director of Planning is satisfied that there is a need for a child day care facility in the immediate neighbourhood; and
 - (e) all residential storage area above or below base surface, except that if the residential storage area above base surface exceeds 3.7 m² per dwelling unit, there will be no exclusion for any residential storage area above base surface for that unit.
- 4.1.3 The Director of Planning may permit enclosed residential balconies to be excluded from the computation of floor space ratio, if the Director of Planning considers the intent of this schedule and all applicable Council policies and guidelines, and approves the design of any balcony enclosure, except that:
 - (a) the total area of all open and enclosed balcony or deck exclusions must not exceed 8% of the permitted residential floor area; and
 - (b) no more than 50% of the excluded balcony floor area may be enclosed.

4.2 Horizontal Angle of Daylight

- 4.2.1 Each habitable room must have at least 1 window on an exterior wall of a building.
- 4.2.2 For the purposes of section **4.2.1** above, habitable room means any room except a bathroom or a kitchen.
- 4.2.3 Each exterior window must be located so that a plane or planes extending from the window and formed by an angle of 50 degrees, or 2 angles with a sum of 70 degrees, will encounter no obstruction over a distance of 24.0 m.
- 4.2.4 The plane or planes referred to in section **4.2.3** above must be measured horizontally from the centre of the bottom of each window.
- 4.2.5 An obstruction referred to in section **4.2.3** above means:
 - (a) any part of the same building excluding permitted projections; or
 - (b) the largest building permitted on any adjoining site.
- 4.2.6 The Director of Planning may vary the horizontal angle of daylight requirement if:
 - (a) the Director of Planning considers the intent of this schedule and all applicable Council policies and guidelines; and
 - (b) the minimum distance of unobstructed view is at least 3.7 m.

HA-1 and **HA-1A**

Districts Schedule

1 INTENT AND OVERVIEW

1.1 Intent

The Chinatown Historic Area is one of the city's original communities. It is a distinct community, which was established in response to the cultural and social needs of its Chinese population, primarily from Guangdong Province. The resulting "Chinatown Architecture" combined 19th century building patterns from Guangdong Province - which were influenced by early contact with European, primarily Portuguese and Italian, cultures - with the local adaptions of Victorian forms. The significant buildings of this period were built between the Great Fire of 1886 and the beginning of the Great Depression in 1929 and many are protected heritage properties. Chinatown has traditionally accommodated a variety of uses from retail to residential to light industrial with a degree of tolerance not found in all parts of the city.

The intent of this schedule is to encourage the preservation and rehabilitation of the significant early buildings of Chinatown, while recognizing that the evolving activities that make this district an asset to the city need to be accommodated contextually. The schedule may permit a range of uses provided that reasonable, but not rigorous, concerns for compatibility are met.

To achieve this intent, this schedule provides the basic development controls that regulate land uses and building form. The HA-1 district corresponds to the boundaries of the protected heritage properties and the National Historic Site on Pender Street and the HA-1A district is the remainder of Chinatown.

Without limitation, applicable Council policies and guidelines for consideration include the **Chinatown HA-1 Design Policies** and the **Chinatown HA-1A Design Policies**.

1.2 Overview

The table below provides an overview of outright and conditional approval uses in the HA-1 and HA-1A districts, categorized by the minimum site area required, where applicable. Applicable density, form and placement regulations in section 3 of this schedule are cross-referenced in the third column.

| Minimum Site Area | Use | Density, Form and Placement Regulations |
|----------------------|--|---|
| | All uses in section 2.1 of this schedule | 3.1 |

2 USE REGULATIONS

2.1 Outright and Conditional Approval Uses

All outright and conditional approval uses are subject to all other provisions of this by-law, including **Section 2**, **Section 10** and **Section 11**, and compliance with the regulations of this schedule including section **2.2**.

The uses identified in the table below as outright approval uses are permitted in these districts and will be issued a permit.

The uses identified in the table below as conditional approval uses may be approved in these districts by the Director of Planning or Development Permit Board, with or without conditions, if the Director of Planning or Development Permit Board considers:

- (a) the intent of this schedule and all applicable Council policies and guidelines; and
- (b) the submission of any advisory group, property owner or tenant.

Uses are listed under their general land use category. Applicable use-specific regulations in section 2.2 of this schedule are cross-referenced in the third column. Cross-references to applicable use-specific regulations are provided for information purposes only and do not form part of this by-law.

| Use | Approval | Use-Specific Regulations |
|---|-------------|-----------------------------|
| Agricultural Uses | | |
| Greenhouse | Conditional | 2.2.1, 2.2.2, 2.2.3 |
| Urban Farm - Class B | Conditional | 2.2.1, 2.2.2 |
| Cultural and Recreational Uses | | |
| Arcade | Conditional | 2.2.1, 2.2.2, 2.2.4 |
| Artist Studio - Class A | Outright | 2.2.1 |
| Artist Studio - Class B | Conditional | 2.2.1, 2.2.2 |
| Arts and Culture Event | Outright | 2.2.1 |
| Billiard Hall | Conditional | 2.2.1, 2.2.2, 2.2.3 |
| Bingo Hall | Conditional | 2.2.1, 2.2.2 |
| Bowling Alley | Conditional | 2.2.1, 2.2.2, 2.2.5 |
| Casino - Class 1 | Conditional | 2.2.1, 2.2.2 |
| Club | Outright | 2.2.1 |
| Community Centre or Neighbourhood House | Outright | 2.2.1 |
| Fitness Centre | Outright | 2.2.1 |

| Use | Approval | Use-Specific Regulations | |
|--|--|--|--|
| Hall | Conditional | 2.2.1, 2.2.2, 2.2.6 | |
| Library | Outright | 2.2.1 | |
| Museum or Archives | Outright | 2.2.1 | |
| Park or Playground | Conditional | 2.2.2, 2.2.7 | |
| Rink | Conditional | 2.2.1, 2.2.2, 2.2.3 | |
| Swimming Pool | Conditional | 2.2.1, 2.2.2, 2.2.8 | |
| Theatre | Conditional | 2.2.1, 2.2.2, 2.2.6 | |
| Dwelling Uses | | | |
| Dwelling Uses, other than Micro Dwelling and Seniors Supportive or Assisted Housing | Outright | 2.2.9 | |
| Micro Dwelling | Conditional | 2.2.2, 2.2.10 | |
| Residential Unit associated with and forming an integral part of an Artist Studio, limited to Artist Studio - Class B | Conditional | 2.2.2, 2.2.10 | |
| Seniors Supportive or Assisted Housing | Conditional | 2.2.2, 2.2.10 | |
| Institutional Uses | | | |
| Institutional Uses | | | |
| Ambulance Station | Conditional | 2.2.1, 2.2.2, 2.2.11 | |
| | Conditional Outright | 1 | |
| Ambulance Station | | 2.2.11 | |
| Ambulance Station Child Day Care Facility | Outright | 2.2.11 | |
| Ambulance Station Child Day Care Facility Church | Outright Outright | 2.2.11 2.2.1 2.2.1 | |
| Ambulance Station Child Day Care Facility Church Community Care Facility - Class A | Outright Outright Outright | 2.2.11 2.2.1 2.2.1 2.2.1 2.2.1, 2.2.2, | |
| Ambulance Station Child Day Care Facility Church Community Care Facility - Class A Hospital | Outright Outright Outright Conditional | 2.2.11 2.2.1 2.2.1 2.2.1 2.2.1, 2.2.2, 2.2.11 2.2.1, 2.2.2, | |
| Ambulance Station Child Day Care Facility Church Community Care Facility - Class A Hospital Public Authority Use | Outright Outright Outright Conditional Conditional | 2.2.11 2.2.1 2.2.1 2.2.1 2.2.1, 2.2.2, 2.2.11 2.2.1, 2.2.2, 2.2.11 | |
| Ambulance Station Child Day Care Facility Church Community Care Facility - Class A Hospital Public Authority Use School - Elementary or Secondary | Outright Outright Outright Conditional Conditional Outright | 2.2.11 2.2.1 2.2.1 2.2.1 2.2.1, 2.2.2, 2.2.11 2.2.1, 2.2.2, 2.2.11 2.2.1 | |
| Ambulance Station Child Day Care Facility Church Community Care Facility - Class A Hospital Public Authority Use School - Elementary or Secondary School - University or College | Outright Outright Outright Conditional Conditional Outright Outright | 2.2.11 2.2.1 2.2.1 2.2.1 2.2.1, 2.2.2, 2.2.11 2.2.1, 2.2.2, 2.2.11 2.2.1 2.2.1 2.2.1 2.2.1 | |
| Ambulance Station Child Day Care Facility Church Community Care Facility - Class A Hospital Public Authority Use School - Elementary or Secondary School - University or College Social Service Centre | Outright Outright Outright Conditional Conditional Outright Outright | 2.2.11 2.2.1 2.2.1 2.2.1 2.2.1, 2.2.2, 2.2.11 2.2.1, 2.2.2, 2.2.11 2.2.1 2.2.1 2.2.1 2.2.1 | |
| Ambulance Station Child Day Care Facility Church Community Care Facility - Class A Hospital Public Authority Use School - Elementary or Secondary School - University or College Social Service Centre Manufacturing Uses | Outright Outright Outright Conditional Conditional Outright Outright Conditional | 2.2.11 2.2.1 2.2.1 2.2.1 2.2.1, 2.2.2, 2.2.11 2.2.1, 2.2.2, 2.2.11 2.2.1 2.2.1 2.2.1 2.2.1 2.2.1 2.2.1 2.2.1 | |

| Use | Approval | Use-Specific Regulations |
|--|-------------|--------------------------|
| Electrical Products or Appliances Manufacturing | Conditional | 2.2.1, 2.2.2, 2.2.13 |
| Food or Beverage Products Manufacturing - Class B | Conditional | 2.2.1, 2.2.2, 2.2.13 |
| Furniture or Fixtures Manufacturing | Conditional | 2.2.1, 2.2.2, |
| Jewellery Manufacturing | Outright | 2.2.1 |
| Leather Products Manufacturing | Conditional | 2.2.1, 2.2.2, 2.2.13 |
| Miscellaneous Products Manufacturing - Class B | Conditional | 2.2.1, 2.2.2, 2.2.13 |
| Non-Metallic Mineral Products Manufacturing - Class B | Conditional | 2.2.1, 2.2.2, 2.2.13 |
| Plastic Products Manufacturing | Conditional | 2.2.1, 2.2.2, 2.2.13 |
| Printing or Publishing | Outright | 2.2.1 |
| Shoes or Boots Manufacturing | Outright | 2.2.1 |
| Textiles or Knit Goods Manufacturing | Outright | 2.2.1 |
| Tobacco Products Manufacturing | Conditional | 2.2.1, 2.2.2, 2.2.13 |
| Wood Products Manufacturing - Class B | Conditional | 2.2.1, 2.2.2, 2.2.13 |
| Office Uses | | |
| Financial Institution | Outright | 2.2.1, 2.2.14 |
| General Office | Outright | 2.2.1 |
| Health Care Office | Outright | 2.2.1 |
| Health Enhancement Centre | Outright | 2.2.1 |
| Parking Uses | | |
| Parking Uses | Conditional | 2.2.2, 2.2.15 |
| Retail Uses | | |
| Cannabis Store | Conditional | 2.2.1, 2.2.2 |
| Farmers' Market | Conditional | 2.2.2, 2.2.16 |
| Furniture or Appliance Store | Outright | 2.2.1 |
| Gasoline Station - Split Island, existing as of December 6, 1994 | Conditional | 2.2.2, 2.2.17 |
| Grocery or Drug Store | Outright | 2.2.1 |
| Pawnshop | Conditional | 2.2.1, 2.2.2, 2.2.18 |

| | | Use-Specific |
|--|-------------|-------------------------|
| Use | Approval | Regulations |
| Public Bike Share | Conditional | 2.2.2 |
| Retail Store | Outright | 2.2.1 |
| Secondhand Store | Conditional | 2.2.1, 2.2.2, 2.2.18 |
| Small-Scale Pharmacy | Conditional | 2.2.1, 2.2.2 |
| Vehicle Dealer | Conditional | 2.2.1, 2.2.2, 2.2.19 |
| Service Uses | | |
| Auction Hall | Outright | 2.2.1 |
| Barber Shop or Beauty Salon | Outright | 2.2.1 |
| Beauty and Wellness Centre | Outright | 2.2.1 |
| Bed and Breakfast Accommodation | Outright | 2.2.1 |
| Cabaret | Conditional | 2.2.1, 2.2.2, 2.2.20 |
| Catering Establishment | Outright | 2.2.1 |
| Hotel | Conditional | 2.2.1, 2.2.2, 2.2.21 |
| Laboratory | Outright | 2.2.1 |
| Laundromat or Dry Cleaning Establishment | Outright | 2.2.1 |
| Laundry or Cleaning Plant | Conditional | 2.2.1, 2.2.2, 2.2.22 |
| Neighbourhood Public House | Conditional | 2.2.2, 2.2.20 |
| Photofinishing or Photography Laboratory | Outright | 2.2.1 |
| Photofinishing or Photography Studio | Outright | 2.2.1 |
| Print Shop | Outright | 2.2.1 |
| Production or Rehearsal Studio | Outright | 2.2.1 |
| Repair Shop - Class B | Outright | 2.2.1 |
| Restaurant - Class 1 | Outright | |
| Restaurant - Class 2 | Conditional | 2.2.2, 2.2.20 |
| School - Arts or Self-Improvement | Outright | 2.2.1 |
| School - Business | Outright | 2.2.1 |
| School - Vocational or Trade | Outright | 2.2.1 |
| Short Term Rental Accommodation | Conditional | 2.2.1, 2.2.2 |
| Sign Painting Shop | Conditional | 2.2.1, 2.2.2, 2.2.23 |
| Wedding Chapel | Conditional | 2.2.1, 2.2.2 |

| Use | Approval | Use-Specific Regulations | |
|---|-------------|---------------------------------|--|
| Transportation and Storage Uses | | | |
| Cold Storage Plant | Conditional | 2.2.1, 2.2.2, 2.2.15 | |
| Mini-Storage Warehouse | Conditional | 2.2.1, 2.2.2, 2.2.15 | |
| Packaging Plant | Conditional | 2.2.1, 2.2.2, 2.2.15 | |
| Storage Warehouse | Conditional | 2.2.1, 2.2.2, 2.2.15 | |
| Taxicab or Limousine Station | Conditional | 2.2.1, 2.2.2, 2.2.15 | |
| Truck Terminal or Courier Depot | Conditional | 2.2.1, 2.2.2, 2.2.15 | |
| Utility and Communication Uses | | | |
| Public Utility, existing as of December 6, 1994 | Conditional | 2.2.1, 2.2.2, 2.2.24 | |
| Radiocommunication Station | Outright | 2.2.1 | |
| Recycling Depot | Conditional | 2.2.1, 2.2.2, 2.2.25 | |
| Wholesale Uses | | | |
| Lumber and Building Materials Establishment | Conditional | 2.2.1, 2.2.2, 2.2.26 | |
| Wholesaling - Class A | Conditional | 2.2.1, 2.2.2, 2.2.11 | |
| Wholesaling - Class B | Conditional | 2.2.1, 2.2.2, 2.2.11 | |
| uncategorized | | | |
| Accessory Uses, customarily ancillary to any use listed in this section 2.1, other than the sale of liquor accessory to a hotel | Outright | 2.2.1, 2.2.27 | |
| Accessory Uses comprising the sale of liquor accessory to a hotel | Conditional | 2.2.1, 2.2.2 | |
| Any other use that is not specifically listed and defined as a use in Section 2 of this by-law | Conditional | 2.2.1, 2.2.2, 2.2.10, 2.2.28 | |
| Live-Work Use | Conditional | 2.2.1, 2.2.2, 2.2.29 | |

2.2 Use-Specific Regulations

2.2.1 All non-dwelling uses listed in section **2.1** of this schedule must be carried on wholly within a completely enclosed building, other than the following:

- (a) arts and culture event;
- (b) display of flowers, plants, fruits and vegetables;
- (c) gas station split island;
- (d) farmers' market;
- (e) neighbourhood public house;
- (f) outdoor eating area in combination with a cabaret, club, grocery or drug store, or retail store, subject to any conditions that the Director of Planning considers necessary, having regard to the area and location of the eating area with respect to adjoining sites, the hours of operation and the intent of this schedule;
- (g) park or playground;
- (h) parking and loading facilities;
- (i) public bike share; and
- (j) restaurant and refreshment facilities,

except that the Director of Planning may vary this regulation to permit the outdoor display of retail goods, and the Director of Planning may impose any conditions that the Director of Planning considers necessary, having regard to the type of merchandise, the area and location of the display with respect to adjoining sites, the hours of operation, the intent of this schedule and all applicable Council policies and guidelines, and the submission of any advisory group, property owner or tenant.

- 2.2.2 Conditional approval uses listed in section 2.1 of this schedule must not involve the bulk storage of: chemicals, paints or varnishes; cotton waste; fish, fish oil or meal; junk; petroleum, bitumen or tar products or derivatives, or similar flammable products or materials; rags; scrap; or vegetable oil or fat.
- 2.2.3 Greenhouse, billiard hall and rink may be permitted if the Director of Planning or Development Permit Board considers the appropriateness of the use with respect to compatibility with surrounding uses and size.
- 2.2.4 Arcade may be permitted if the Director of Planning or Development Permit Board considers the appropriateness of the use with respect to compatibility with surrounding uses, size, noise control and hours of operation.
- 2.2.5 Bowling alley may be permitted if the Director of Planning or Development Permit Board considers the appropriateness of the use with respect to compatibility with surrounding uses, size, and noise and vibration control.
- 2.2.6 Hall and theatre may be permitted if the Director of Planning or Development Permit Board considers the appropriateness of the use with respect to compatibility with surrounding uses, number existing, hours of operation, social and policing impacts, noise control, size of liquor facilities, parking, and taxi and bus ingress and egress.

- 2.2.7 Park or playground may be permitted if the Director of Planning or Development Permit Board considers the appropriateness of the use with respect to the continuity of pedestrian interest, social and policing impacts, and the durability of materials.
- 2.2.8 Swimming pool may be permitted if the Director of Planning or Development Permit Board considers the appropriateness of the use with respect to compatibility with surrounding uses, noise control, parking, and taxi and bus ingress and egress.
- 2.2.9 Dwelling uses, other than micro dwelling and seniors supportive or assisted housing, are permitted as outright approval uses if:
 - (a) residential unit associated with and forming an integral part of an artist studio is limited to artist studio class A; and
 - (b) except for residential unit associated with and forming an integral part of an artist studio, a minimum of 25% of the total number of dwelling units contain 2 or more bedrooms, except that the Development Permit Board may vary this condition where dwelling uses are developed as 100% social housing.
- 2.2.10 All floors of a conditional approval dwelling use or live-work use must be at least 2.0 m above street grade along a fronting or flanking street, except for entrances.
- 2.2.11 Ambulance station, hospital, public authority use, wholesaling class A and wholesaling class B may be permitted if the Director of Planning or Development Permit Board considers the appropriateness of the use with respect to compatibility with surrounding uses, pedestrian amenity and vehicular ingress and egress.
- 2.2.12 Social service centre may be permitted if the Director of Planning or Development Permit Board considers the appropriateness of the use with respect to compatibility with surrounding uses, pedestrian amenity, and provision of services primarily for the occupants of dwelling uses within or immediately adjacent to the HA-1 and HA-1A districts.
- 2.2.13 Any manufacturing use that is a conditional approval use in section 2.1 of this schedule may be permitted if the Director of Planning or Development Permit Board considers the appropriateness of the use with respect to compatibility with surrounding uses, pedestrian amenity, vehicular ingress and egress, location, safety, noise, vibrations, size and odours.
- 2.2.14 Financial institution is permitted as an outright approval use if it occupies a floor that is at least 3.0 m above grade or, in the case of a floor at or near grade, was in existence as of December 6, 1994.
- 2.2.15 Parking uses, cold storage plant, mini-storage warehouse, packaging plant, storage warehouse, taxicab or limousine station, and truck terminal or courier depot may be permitted if the Director of Planning or Development Permit Board considers the appropriateness of the use with respect to compatibility with surrounding uses, pedestrian amenity, vehicular ingress and egress and size.

- 2.2.16 Farmers' market may be permitted if the Director of Planning or Development Permit Board considers the appropriateness of the use with respect to compatibility with nearby sites, parking, traffic, noise, hours of operation, size of facility and pedestrian amenity.
- 2.2.17 Gasoline station split island, existing as of December 6, 1994, may be permitted if the Director of Planning or Development Permit Board considers the appropriateness of the use with respect to pedestrian amenity and vehicular ingress and egress.
- 2.2.18 Pawnshop and secondhand store may be permitted if the Director of Planning or Development Permit Board considers the appropriateness of the use with respect to compatibility with surrounding uses, pedestrian amenity, number existing, social and policing impacts, hours of operation and vehicular ingress and egress.
- 2.2.19 Vehicle dealer may be permitted if the Director of Planning or Development Permit Board considers the appropriateness of the use with respect to compatibility with surrounding uses, pedestrian amenity, vehicular ingress and egress, size and impact on character of area.
- 2.2.20 Cabaret, neighbourhood public house and restaurant class 2 may be permitted if the Director of Planning or Development Permit Board considers the appropriateness of the use with respect to compatibility with surrounding uses, number existing, hours of operation, social and policing impacts and noise control.
- 2.2.21 Hotel may be permitted if the Director of Planning or Development Permit Board considers the appropriateness of the use with respect to size of liquor facilities, noise control, parking, loading, and taxi and bus ingress and egress.
- 2.2.22 Laundry or cleaning plant may be permitted if the Director of Planning or Development Permit Board considers the appropriateness of the use with respect to compatibility with surrounding uses, noise control and vehicular impacts.
- 2.2.23 Sign painting shop may be permitted if the Director of Planning or Development Permit Board considers the appropriateness of the use with respect to compatibility with surrounding uses.
- 2.2.24 Public utility, existing as of December 6, 1994, may be permitted if the Director of Planning or Development Permit Board considers the appropriateness of the use with respect to pedestrian amenity and vehicular ingress and egress.
- 2.2.25 Recycling depot may be permitted if the Director of Planning or Development Permit Board considers the appropriateness of the use with respect to compatibility with surrounding uses, pedestrian amenity, vehicular ingress and egress, size and hours of operation.
- 2.2.26 Lumber and building materials establishment may be permitted if the Director of Planning or Development Permit Board considers the appropriateness of the use with respect to compatibility with surrounding uses, pedestrian amenity, vehicular ingress and egress, safety, size and impact on character of area.
- 2.2.27 Accessory uses customarily ancillary to any use listed in section **2.1** of this schedule, other than the sale of liquor accessory to a hotel, are permitted as an outright approval use if:

- (a) the total floor area of all accessory uses does not exceed 25% of the gross floor area of the principal use, unless permitted as an outright approval use pursuant to section **2.1** of this schedule; and
- (b) all accessory uses are located within the principal building.
- 2.2.28 Any other use that is not specifically listed and defined as a use in **Section 2** of this by-law may be permitted if the Director of Planning considers the use to be comparable in nature to the uses listed in section **2.1** of this schedule, having regard to the intent of this schedule.
- 2.2.29 Any development permit issued for live-work use must stipulate as permitted uses:
 - (a) dwelling unit;
 - (b) general office, health care office, barber shop or beauty salon, photofinishing or photography studio, or artist studio class A; and
 - (c) dwelling unit in combination with any use listed in 2.2.29(b) above.

3 DENSITY, FORM AND PLACEMENT REGULATIONS

This section contains density, form and placement regulations organized by use.

3.1 All Uses

All uses in these districts are subject to the following regulations.

3.1.1 Density and Floor Area

- 3.1.1.1 The maximum floor space ratio is:
 - (a) in the HA-1 district:
 - (i) 4.80 for all uses combined,
 - (ii) 2.95 for dwelling uses, provided that the floor space ratio for non-dwelling uses is at least 1.50; and
 - (b) in the HA-1A district:
 - (i) 5.35 for all uses combined,
 - (ii) 3.50 for dwelling uses, provided that the floor space ratio for non-dwelling uses is at least 1.50,

if the Director of Planning or Development Permit Board considers: the bulk, location, and overall design of the building and its impact on the site, surrounding buildings and streets; the relationship of the development to any designated heritage building; the design and liveability of any dwelling units; the impact of an addition on the heritage value of any designated heritage building or building listed on the Vancouver Heritage Register; the intent of this schedule and all applicable Council policies and guidelines; and the submission of any advisory group, property owner or tenant.

3.1.1.2 The Development Permit Board may vary the maximum floor space ratio for dwelling uses in section 3.1.1.1 above, where the dwelling uses in the proposed development are developed as 100% social housing.

3.1.2 Building Form and Placement

| | Regulations | HA-1 | HA-1A |
|---------|--|--|--|
| 3.1.2.1 | Maximum unit frontage for any ground floor shopfront | 7.6 m | 15.3 m |
| 3.1.2.2 | Maximum site width | 15.3 m or the existing width of the lot as of October 15, 2018 | 22.9 m or the existing width of the lot as of October 15, 2018 |
| 3.1.2.3 | Maximum building height | 15.2 and 5 storeys | 21.3 m and 6 storeys |

| | Regulations | HA-1 | HA-1A |
|-------------------|--|---------------|-------|
| 3.1.2.4 | Required front yard depth | 0.4 | 5 m |
| 3.1.2.5 Side yard | | not permitted | |
| 3.1.2.6 | 3.1.2.6 Minimum rear yard depth and rear setback for portions of a building: | | |
| | (a) containing non-dwelling uses only | 1.0 |) m |
| | (b) containing dwelling uses | 7.0 |) m |

Frontage

3.1.2.7 The Director of Planning may increase the maximum unit frontage if the Director of Planning considers the intent of this schedule and all applicable Council policies and guidelines and the submission of any advisory group, property owner or tenant.

Building Height

- 3.1.2.8 Subject to the considerations in section 3.1.2.9 below, the Director of Planning or Development Permit Board may increase the maximum building height:
 - (a) in the HA-1 district, to a maximum of 22.8 m and 7 storeys; and
 - (b) in the HA-1A district, to a maximum of 27.4 m and 8 storeys,

provided that no portion below the third storey of a building is used for dwelling uses, except for entrances and amenity spaces that serve the residential portion.

3.1.2.9 The Director of Planning or Development
 Permit Board may increase the maximum
 building height in accordance with section
 3.1.2.8 above if the Director of Planning or
 Development Permit Board considers:

Diagram: Unit frontage

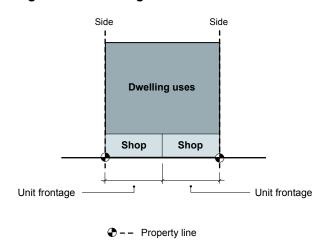
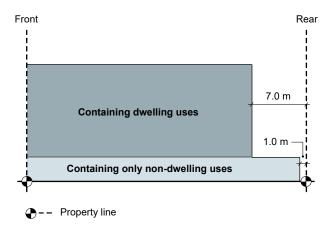


Diagram: Rear yard and rear setback for a building containing only non-dwelling uses on the first floor



(a) the bulk, location, and overall design of the building and its impact on the site, surrounding buildings and streets;

- (b) the relationship of the development to any designated heritage building;
- (c) the design and liveability of any dwelling units;
- (d) the impact of an addition on the heritage value of any designated building that is listed on the Vancouver Heritage Register;
- (e) the intent of this schedule and all applicable Council policies and guidelines; and
- (f) the submission of any advisory group, property owner or tenant.
- 3.1.2.10 The Development Permit Board may vary the conditions for dwelling uses in section 3.1.2.8 above, where the dwelling uses in the proposed development are developed as 100% social housing.
- 3.1.2.11 The Director of Planning or Development Permit Board may exclude from the maximum building height:
 - (a) building cornices and parapets to a maximum height of 2.2 m; and
 - (b) vertical decorative elements such as flagpoles and finials,

if the Director of Planning or Development Permit Board considers the intent of this schedule and all applicable Council policies and guidelines.

- 3.1.2.12 A mezzanine floor located above ground, but below the second storey, will not be counted as a storey if:
 - (a) the floor area of the mezzanine does not exceed 60% of the site area; and
 - (b) the habitable floor area does not contain a dwelling use, or any accessory uses that are ancillary to a dwelling use.

Front Yard

- 3.1.2.13 Despite the required front yard depth in section 3.1.2.4 above, the following may project into the front yard:
 - (a) architectural articulation on a building; or
 - (b) decoration of the front facade of a building.
- 3.1.2.14 The Director of Planning or Development Permit Board may allow a portion of the building to be recessed above the second storey for the purposes of:
 - (a) providing passageways to interior courtyards;
 - (b) providing recessed balconies above the ground floor;
 - (c) reducing the visual impact on the public realm of the uppermost storeys of the building, provided that the recess is at least 3.0 m behind the principal facade;
 - (d) rooftop mechanical equipment;
 - (e) increasing residential units' exposure to natural light; and

(f) providing a covered area in front of a building entrance,

if the Director of Planning or Development Permit Board considers: the massing and overall design of the building and its impact on the site, surrounding buildings, block face and character of the area; the intent of this schedule and all applicable Council policies and guidelines; and the submission of any advisory group, property owner or tenant.

Side Yard and Side Setbacks

- 3.1.2.15 Where a side property line abuts a street, lane or dedicated public park, the Director of Planning or Development Permit Board may allow portions of the building to be recessed from the side property line, at grade or above, for the purposes of:
 - (a) providing passageways to interior courtyards;
 - (b) providing recessed balconies above the ground floor;
 - (c) reducing the visual impact on the public realm of the uppermost storeys of the building, provided that the recess is at least 3.0 m behind the principal facade;
 - (d) rooftop mechanical equipment;
 - (e) increasing dwelling units' exposure to natural light; and
 - (f) providing a covered area in front of a building entrance,

if the Director of Planning or Development Permit Board considers: the massing and overall design of the building and its impact on the site, surrounding buildings, block face and character of the area; the intent of this schedule and all applicable Council policies and guidelines; and the submission of any advisory group, property owner or tenant.

- 3.1.2.16 The Director of Planning or Development Permit Board may allow setbacks for the purpose of creating a light well or providing open space at grade, provided that:
 - (a) no portion is closer than 4.0 m to a street facade;
 - (b) any window looking directly into the light well is set back a minimum of 3.0 m from an existing building or the maximum size building permitted on any adjacent site; and
 - (c) the Director of Planning or Development Permit Board considers:
 - (i) the massing and overall design of the building and its impact on the site, surrounding buildings, block face and character of the area,
 - (ii) the intent of this schedule and all applicable Council policies and guidelines, and
 - (iii) the submission of any advisory group, property owner or tenant.

Rear Yard and Rear Setback

3.1.2.17 The Director of Planning may decrease the minimum rear yard depth and rear setback if the Director of Planning considers the intent of this schedule and all applicable Council policies and guidelines, and the submission of any advisory group, property owner or tenant.

4 GENERAL REGULATIONS

All uses in these districts are subject to the following regulations.

4.1 Computation of Floor Area

4.1.1 Computation of floor area must include:

- (a) all floors of all buildings, both above and below ground level, measured to the extreme outer limits of the building;
- (b) floor area, located at or above grade, that is used to access off-street parking and loading spaces in the form of an access ramp, elevator or uses which the Director of Planning or Development Permit Board considers similar to the foregoing; and
- (c) all interior residential floor area where the distance from a floor to the floor above, or where there is no floor above, the top of the roof structure, exceeds 3.7 m, to an amount equal to the area of the floor below the excess height, except that the Director of Planning may exclude an area designed with venting skylights, opening clerestory windows or other similar features if:
 - (i) in the opinion of the Director of Planning, the area is designed to reduce energy consumption or improve natural light and ventilation, and
 - (ii) the excluded area does not exceed 1% of the permitted floor area.

4.1.2 Computation of floor area must exclude:

- balconies and decks, and any other appurtenances that the Director of Planning or Development
 Permit Board considers similar to the foregoing, provided that the total area of these exclusions does
 not exceed 12% of the permitted floor area;
- (b) patios and roof decks, if the Director of Planning considers the impact on privacy and overlook;
- (c) where floors are used for off-street parking and loading, the taking on or discharging of passengers, bicycle storage, heating and mechanical equipment or uses that the Director of Planning considers similar to the foregoing, those floors or portions thereof, which are located below the base surface, provided that the maximum exclusion for a parking space does not exceed 7.3 m in length; and
- (d) all residential storage area above or below base surface, except that if the residential storage area above base surface exceeds 3.7 m² per dwelling unit, there will be no exclusion for any of the residential storage area above base surface for that unit.
- 4.1.3 The Director of Planning may permit the following to be excluded from the computation of floor area:
 - (a) interior public space, including breezeways, courtyards and other similar spaces, if:
 - (i) the excluded area does not exceed 10% of the permitted floor area,
 - (ii) the excluded area is secured by covenant and right-of-way in favour of the City which sets out public access and use, and

- (iii) the Director of Planning considers the intent of this schedule and all applicable Council policies and guidelines;
- (b) indoor amenity areas, including child day care facilities and non-profit recreation facilities, to a maximum floor area of the lesser of 10% of the total permitted floor area or 1,000 m², if, in the case of child day care facilities, the Director of Planning is satisfied that there is a need for a child day care facility in the immediate neighbourhood;
- (c) floors used for off-street loading spaces located at base surface, to a maximum floor area of 26 m², if the Director of Planning considers the intent of this schedule and all applicable Council policies and guidelines; and
- (d) floors used for off-street parking of shared vehicles located at base surface, to a maximum floor space ratio of 0.07, if the Director of Planning considers the intent of this schedule and all applicable Council policies and guidelines.

4.2 Side Width: Measurement

4.2.1 Site width must be measured along the front property line.

4.3 Rear Yard and Rear Setback: Measurement

4.3.1 Rear yard and rear setback must be measured from the rear property line across the full width of the building.

4.4 Horizontal Angle of Daylight

- 4.4.1 Each habitable room must have at least 1 window on an exterior wall of a building.
- 4.4.2 For the purposes of section 4.4.1 above, habitable room means any room except a bathroom or kitchen.
- 4.4.3 Each exterior window must be located so that a plane or planes extending from the window and formed by an angle of 50 degrees, or 2 angles with a sum of 70 degrees, will encounter no obstruction over a distance of 20.0 m.
- 4.4.4 The plane or planes referred to in section **4.4.3** above must be measured horizontally from the centre of the bottom of each window.
- 4.4.5 An obstruction referred to in section 4.4.3 above means:
 - (a) any part of the same building excluding permitted projections; or
 - (b) the largest building permitted on any adjoining site.
- 4.4.6 The Director of Planning may vary the horizontal angle of daylight requirement if:

- (a) the Director of Planning considers all applicable Council policies and guidelines;
- (b) the minimum distance of unobstructed view is at least 2.4 m; and
- (c) the building is listed on the Heritage Register or, in the opinion of the Director of Planning, the building has sufficient heritage value or heritage character to justify its conservation.

4.5 External Design

- 4.5.1 All new buildings and alterations or additions to existing buildings require the approval of the Director of Planning or Development Permit Board for the design of buildings or alterations to elevations facing streets, lanes, and adjacent buildings. The Director of Planning or Development Permit Board may approve the design of such buildings, alterations or additions provided that consideration is given to:
 - (a) the impact of new visible exterior surfaces on the architectural and historically significant characteristics of the existing building on site or adjacent buildings;
 - (b) the extent to which the alterations to existing buildings are consistent with documented evidence of the original design or an earlier exterior treatment of historical significance to the building;
 - (c) whether the alterations to historically significant characteristics of an existing building are necessary to accommodate a change of use permitted in the schedule;
 - (d) whether the alterations to historically significant characteristics of an existing building are necessary to advance public health and safety;
 - (e) the intent of this schedule and all applicable Council policies and guidelines; and
 - (f) the submission of any advisory group, property owner or tenant.

5 RELAXATIONS

- 5.1 The Development Permit Board may relax the conditions for dwelling uses in section **2.2.9** of this schedule for:
 - the conservation of a building listed on the Vancouver Heritage Register or a building that, in the opinion of the Director of Planning, has sufficient heritage value or heritage character to justify its conservation; or
 - (b) the renovation of existing low cost housing units for persons receiving assistance with the intent to maintain these units with the same tenure.
- 5.2 Subject to the requirements in section 5.3 below, the Director of Planning or Development Permit Board may relax the floor space ratio regulations of section 3.1.1.1(b) of this schedule, for the HA-1A district, where, due to conditions peculiar either to the site or the proposed development, literal enforcement would result in unnecessary hardship in the following cases:
 - (a) the retention of a designated heritage building or a building listed on the Vancouver Heritage Register;

- (b) development on a site constrained by adjacent buildings listed on the Vancouver Heritage Register; or
- (c) development on a site smaller than 374 m², or on a site with a site depth that is less than 37.2 m.
- 5.3 The Director of Planning or Development Permit Board may relax the floor area regulations of section 3.1.1.1(b) of this schedule, for the HA-1A district, in accordance with section 5.2 above, provided that:
 - (a) the maximum height does not exceed 21.3 m;
 - (b) the maximum floor space ratio for all uses combined does not exceed 4.40;
 - (c) the maximum floor space ratio for dwelling uses does not exceed 3.25;
 - (d) the minimum floor space ratio for non-dwelling uses is at least 0.80; and
 - (e) the Director of Planning or Development Permit Board considers:
 - the bulk, location, and overall design of the building and its impact on the site, surrounding buildings and streets,
 - (ii) the relationship of the development to any designated heritage building,
 - (iii) the design and liveability of any dwelling units,
 - (iv) the impact of an addition on the heritage value of any designated heritage building or building listed on the Vancouver Heritage Register,
 - (v) the intent of this schedule and all applicable Council policies and guidelines, and
 - (vi) the submission of any advisory group, property owner or tenant.

HA-2

District Schedule

1 INTENT AND OVERVIEW

1.1 Intent

The Gastown Historic Area is the site of the old Granville Townsite, and it is from this area that the City of Vancouver developed and grew. The intent of this schedule is to recognize the area's special status and to ensure the maintenance of Gastown's "turn of the century" historical and architectural character.

1.2 Overview

The table below provides an overview of outright and conditional approval uses in the the HA-2 district, categorized by the minimum site area required, where applicable. Applicable density, form and placement regulations in section 3 of this schedule are cross-referenced in the third column.

| Minimum Site Area | Use | Density, Form and Placement Regulations |
|----------------------|--|---|
| | All uses in section 2.1 of this schedule | 3.1 |

2 USE REGULATIONS

2.1 Outright and Conditional Approval Uses

All outright and conditional approval uses are subject to all other provisions of this by-law, including **Section 2**, **Section 10** and **Section 11**, and compliance with the regulations of this schedule including section **2.2**.

The uses identified in the table below as outright approval uses are permitted in this district and will be issued a permit.

The uses identified in the table below as conditional approval uses may be approved in this district by the Director of Planning or Development Permit Board, with or without conditions, if the Director of Planning or Development Permit Board considers:

(a) the intent of this schedule and all applicable Council policies and guidelines; and

(b) the submission of any advisory group, property owner or tenant.

Uses are listed under their general land use category. Applicable use-specific regulations in section 2.2 of this schedule are cross-referenced in the third column. Cross-references to applicable use-specific regulations are provided for information purposes only and do not form part of this by-law.

| Use | Approval | Use-Specific Regulations |
|----------------------------------|-------------|--------------------------|
| Agricultural Uses | | |
| Urban Farm - Class B | Conditional | 2.2.1 |
| Cultural and Recreational Uses | | |
| Artist Studio | Conditional | 2.2.1 |
| Arts and Culture Event | Outright | 2.2.2, 2.2.3, 2.2.4 |
| Fitness Centre | Conditional | 2.2.1 |
| Hall | Conditional | 2.2.1 |
| Library | Conditional | 2.2.1 |
| Museum or Archives | Conditional | 2.2.1 |
| Park or Playground | Conditional | 2.2.1 |
| Swimming Pool | Conditional | 2.2.1 |
| Theatre | Conditional | 2.2.1 |
| Zoo or Botanical Garden | Conditional | 2.2.1 |
| Dwelling Uses | | |
| Dwelling Uses | Conditional | |
| Institutional Uses | | |
| Child Day Care Facility | Conditional | 2.2.1 |
| Church | Conditional | 2.2.1 |
| Public Authority Use | Conditional | 2.2.1 |
| School - Elementary or Secondary | Conditional | 2.2.1 |
| School - University or College | Conditional | 2.2.1 |
| Social Service Centre | Conditional | 2.2.1 |
| Manufacturing Uses | | |
| Bakery Products Manufacturing | Conditional | 2.2.1 |
| Clothing Manufacturing | Conditional | 2.2.1 |
| Jewellery Manufacturing | Conditional | 2.2.1 |
| Office Uses | | |
| Office Uses | Conditional | 2.2.1 |

| Use | Approval | Use-Specific Regulations |
|--|-------------|--------------------------|
| Parking Uses | | |
| Parking Uses | Conditional | |
| Retail Uses | | |
| Cannabis Store | Conditional | 2.2.1 |
| Farmers' Market | Conditional | 2.2.5 |
| Furniture or Appliance Store | Conditional | 2.2.1 |
| Grocery or Drug Store | Outright | 2.2.2, 2.2.3, 2.2.4 |
| Grocery or Drug Store, not permitted as an outright approval use | Conditional | 2.2.1 |
| Grocery Store with Liquor Store | Conditional | 2.2.1 |
| Liquor Store | Conditional | 2.2.1 |
| Public Bike Share | Conditional | |
| Retail Store | Outright | 2.2.2, 2.2.3, 2.2.4 |
| Retail Store, not permitted as an outright approval use | Conditional | 2.2.1 |
| Small-Scale Pharmacy | Conditional | 2.2.1 |
| Vehicle Dealer | Conditional | 2.2.1 |
| Service Uses | | |
| Auction Hall | Conditional | 2.2.1 |
| Barber Shop or Beauty Salon | Conditional | 2.2.1 |
| Beauty and Wellness Centre | Conditional | 2.2.1 |
| Bed and Breakfast Accommodation | Conditional | 2.2.1 |
| Cabaret | Conditional | 2.2.1 |
| Catering Establishment | Conditional | 2.2.1 |
| Hotel | Conditional | 2.2.1 |
| Laundromat or Dry Cleaning Establishment | Conditional | 2.2.1 |
| Laundry or Cleaning Plant | Conditional | 2.2.1 |
| Neighbourhood Public House | Conditional | |
| Photofinishing or Photography Laboratory | Conditional | 2.2.1 |
| Photofinishing or Photography Studio | Conditional | 2.2.1 |
| Print Shop | Conditional | 2.2.1 |
| Production or Rehearsal Studio | Conditional | 2.2.1 |
| Repair Shop - Class B | Conditional | 2.2.1 |
| Restaurant - Class 1 | Outright | 2.2.3, 2.2.4 |

| Use | Approval | Use-Specific Regulations |
|---|-------------|--------------------------|
| Restaurant - Class 1, not permitted as an outright approval use | Conditional | |
| Restaurant - Class 2 | Conditional | |
| School - Arts or Self-Improvement | Conditional | 2.2.1 |
| School - Business | Conditional | 2.2.1 |
| School - Vocational or Trade | Conditional | 2.2.1 |
| Short Term Rental Accommodation | Conditional | 2.2.1 |
| Sign Painting Shop | Conditional | 2.2.1 |
| Wedding Chapel | Conditional | 2.2.1 |
| Utility and Communication Uses | | |
| Public Utility | Conditional | 2.2.1 |
| Wholesale Uses | | |
| Lumber and Building Materials Establishment | Conditional | 2.2.1 |
| Wholesaling - Class A | Conditional | 2.2.1 |
| Wholesaling - Class B | Conditional | 2.2.1 |
| uncategorized | | |
| Accessory Buildings, customarily ancillary to any use listed in this section 2.1 | Conditional | 2.2.1 |
| Accessory Uses, customarily ancillary to any use listed in this section 2.1 | Conditional | 2.2.1 |
| Any other use that is not specifically listed and defined as a use in Section 2 of this by-law | Conditional | 2.2.1, 2.2.6 |
| Deposition or extraction of material, which alters the configuration of the land | Conditional | 2.2.1 |
| Live-Work Use | Conditional | 2.2.1, 2.2.7 |

2.2 Use-Specific Regulations

- 2.2.1 All non-dwelling conditional approval uses listed in section 2.1 of this schedule must be carried on wholly within a completely enclosed building, other than the following:
 - (a) display of flowers, plants, fruits and vegetables;
 - (b) farmers' market;
 - (c) neighbourhood public house;
 - (d) outdoor eating area in combination with a grocery or drug store, or retail store, subject to any conditions that the Director of Planning considers necessary, having regard to the area and location of the eating area with respect to adjoining sites, the hours of operation and the intent of this schedule;

- (e) parking and loading facilities;
- (f) public bike share; and
- (g) restaurant,

except that the Director of Planning may vary these conditions for restaurant and refreshment facilities and retail uses, and the Director of Planning may impose any conditions that the Director of Planning considers necessary, if the Director of Planning considers the intent of this schedule and all applicable Council policies and guidelines, and the submission of any advisory group.

- 2.2.2 All non-dwelling outright approval uses listed in section 2.1 of this schedule must be carried on wholly within a completely enclosed building, other than the following:
 - (a) arts and culture event;
 - (b) display of flowers, plants, fruits and vegetables;
 - (c) outdoor eating area in combination with a cabaret, grocery or drug store, or retail store, subject to any conditions that the Director of Planning considers necessary, having regard to the area and location of the eating area with respect to adjoining sites, the hours of operation and the intent of this schedule;
 - (d) parking and loading facilities; and
 - (e) restaurant and refreshment facilities,

except that the Director of Planning may vary these conditions for restaurant and refreshment facilities and retail uses, and the Director of Planning may impose any conditions that the Director of Planning considers necessary, if the Director of Planning considers the intent of this schedule and all applicable Council policies and guidelines, and the submission of any advisory group.

- 2.2.3 For outright approval uses, despite the provisions of **Section 4** of this by-law, any and all proposed alterations or changes to the exterior treatment or appearance of any building or structure or change of use requires the approval of the Director of Planning after consultation with any Council approved advisory group for the area.
- 2.2.4 All outright approval uses are limited to:
 - (a) the ground floor only, which does not include a basement;
 - (b) a maximum gross floor area of 500 m²; and
 - (c) a maximum frontage of 10.7 m.
- 2.2.5 Farmers' market may be permitted if the Director of Planning or Development Permit Board considers the appropriateness of the use with respect to compatibility with nearby sites, parking, traffic, noise, hours of operation, size of facility and pedestrian amenity.

- 2.2.6 Any other use that is not specifically listed and defined as a use in **Section 2** of this by-law may be permitted if the Director of Planning considers the use to be comparable in nature to the uses listed in section **2.1** of this schedule, having regard to the intent of this schedule.
- 2.2.7 For live-work use, any development permit issued must stipulate as permitted uses:
 - (a) dwelling unit;
 - (b) general office, health care office, barber shop or beauty salon, photofinishing or photography studio, or artist studio class A; and
 - (c) dwelling unit in combination with any use listed in 2.2.7(b) above.

3 DENSITY, FORM AND PLACEMENT REGULATIONS

This section contains density, form and placement regulations organized by use.

3.1 All Uses

All uses in this district are subject to the following regulations.

3.1.1 Density and Floor Area

3.1.1.1 There is no maximum floor space ratio in this district.

3.1.2 Building Form and Placement

| Regulations | | HA-2 |
|-------------|-------------------------|--------|
| 3.1.2.1 | Minimum building height | 12.2 m |
| 3.1.2.2 | Maximum building height | 22.9 m |

Building Height

- 3.1.2.3 The Director of Planning or Development Permit Board may increase or decrease the maximum or minimum building height if the Director of Planning or Development Permit Board consults with any Council approved advisory group for the area and considers:
 - (a) the height, bulk and location of the building and its impact on the site, surrounding buildings and streets, and existing views;
 - (b) the impact of overall design on the general amenity of the area; and
 - (c) the intent of this schedule.

4 GENERAL REGULATIONS

All uses in this district are subject to the following regulations.

4.1 Horizontal Angle of Daylight

- 4.1.1 Each habitable room must have at least 1 window on an exterior wall of a building.
- 4.1.2 For the purposes of section **4.1.1** above, habitable room means any room except a bathroom or kitchen.
- 4.1.3 Each exterior window must be located so that a plane or planes extending from the window and formed by an angle of 50 degrees, or 2 angles with a sum of 70 degrees, will encounter no obstruction over a distance of 24.0 m.
- 4.1.4 The plane or planes referred to in section **4.1.3** above must be measured horizontally from the centre of the bottom of each window.
- 4.1.5 An obstruction referred to in section **4.1.3** above means:
 - (a) any part of the same building excluding permitted projections; or
 - (b) the largest building permitted on any adjoining site.
- 4.1.6 The Director of Planning may vary the horizontal angle of daylight requirement if:
 - (a) the Director of Planning considers all applicable Council policies and guidelines;
 - (b) the minimum distance of unobstructed view is at least 2.4 m; and
 - (c) the building is listed on the Heritage Register or, in the opinion of the Director of Planning, the building has sufficient heritage value or heritage character to justify its conservation.

HA-3

District Schedule

1 INTENT AND OVERVIEW

1.1 Intent

The Yaletown Historic Area is a compact warehouse district developed in the early 1900s. Its special character is created by the collection of buildings, constructed of heavy timber, brick and concrete, and the narrow streets. The massing of buildings, built property line to property line, together with the similarities of style and exterior finishes give Yaletown its unique, homogeneous character.

The intent of this schedule is to encourage the conversion and renovation of existing warehouse buildings and the construction of compatible new buildings, to produce a more contemporary mix of commercial, industrial and dwelling uses, and to introduce more activity-oriented uses into this area. Emphasis is placed on requiring the external design of buildings to follow the proportions, rhythm and details of the predominant circa 1900 architectural features, whether renovating or constructing a new building.

1.2 Overview

The table below provides an overview of outright and conditional approval uses in the HA-3 district, categorized by the minimum site area required, where applicable. Applicable density, form and placement regulations in section 3 of this schedule are cross-referenced in the third column.

| Minimum Site Area | Use | Density, Form and Placement Regulations |
|----------------------|--|---|
| | All uses in section 2.1 of this schedule | 3.1 |

2 USE REGULATIONS

2.1 Outright and Conditional Approval Uses

All outright and conditional approval uses are subject to all other provisions of this by-law, including **Section 2**, **Section 10** and **Section 11**, and compliance with the regulations of this schedule including section **2.2**.

The uses identified in the table below as outright approval uses are permitted in this district and will be issued a permit.

The uses identified in the table below as conditional approval uses may be approved in this district by the Director of Planning or Development Permit Board, with or without conditions, if the Director of Planning or Development Permit Board considers:

- (a) the intent of this schedule and all applicable Council policies and guidelines; and
- (b) the submission of any advisory group, property owner or tenant.

Uses are listed under their general land use category. Applicable use-specific regulations in section 2.2 of this schedule are cross-referenced in the third column. Cross-references to applicable use-specific regulations are provided for information purposes only and do not form part of this by-law.

| Use | Approval | Use-Specific Regulations |
|---|-------------|--------------------------|
| Agricultural Uses | | |
| Urban Farm - Class B | Conditional | 2.2.1, 2.2.2 |
| Cultural and Recreational Uses | | |
| Arcade | Conditional | 2.2.1, 2.2.2, 2.2.3 |
| Artist Studio - Class A | Outright | 2.2.1, 2.2.2, 2.2.4 |
| Artist Studio - Class B | Conditional | 2.2.1, 2.2.2 |
| Arts and Culture Event | Outright | 2.2.1, 2.2.2, 2.2.4 |
| Billiard Hall | Outright | 2.2.1, 2.2.2, 2.2.4 |
| Bowling Alley | Outright | 2.2.1, 2.2.2, 2.2.4 |
| Club | Outright | 2.2.1, 2.2.2, 2.2.4 |
| Community Centre or Neighbourhood House | Outright | 2.2.1, 2.2.2, 2.2.4 |
| Fitness Centre | Outright | 2.2.1, 2.2.2, 2.2.4 |
| Hall | Outright | 2.2.1, 2.2.2, 2.2.4 |
| Library | Outright | 2.2.1, 2.2.2, 2.2.4 |
| Museum or Archives | Outright | 2.2.1, 2.2.2, 2.2.4 |
| Park or Playground | Conditional | 2.2.2, 2.2.5 |

| Use | Approval | Use-Specific Regulations |
|---|-------------|-----------------------------|
| Rink | Outright | 2.2.1, 2.2.2, 2.2.4 |
| Swimming Pool | Outright | 2.2.1, 2.2.2, 2.2.4 |
| Theatre | Outright | 2.2.1, 2.2.2, 2.2.4 |
| Zoo or Botanical Garden | Conditional | 2.2.1, 2.2.2, 2.2.6 |
| Dwelling Uses | | |
| Dwelling Uses, other than Seniors Supportive or Assisted Housing | Outright | 2.2.2, 2.2.4, 2.2.7 |
| Residential Unit associated with and forming an integral part of an Artist Studio, limited to Artist Studio - Class B | Conditional | 2.2.2 |
| Seniors Supportive or Assisted Housing | Conditional | 2.2.2 |
| Institutional Uses | | |
| Ambulance Station | Conditional | 2.2.1, 2.2.2, 2.2.8 |
| Child Day Care Facility | Conditional | 2.2.1, 2.2.2, 2.2.9 |
| Church | Outright | 2.2.1, 2.2.2, 2.2.4 |
| Community Care Facility - Class B | Conditional | 2.2.1, 2.2.2 |
| Detoxification Centre | Conditional | 2.2.1, 2.2.2, 2.2.9 |
| Group Residence | Conditional | 2.2.1, 2.2.2 |
| Hospital | Conditional | 2.2.1, 2.2.2, 2.2.10 |
| Public Authority Use | Conditional | 2.2.1, 2.2.2, 2.2.11 |
| School - Elementary or Secondary | Conditional | 2.2.1, 2.2.2, 2.2.12 |
| School - University or College | Outright | 2.2.1, 2.2.2, 2.2.4 |
| Social Service Centre | Outright | 2.2.1, 2.2.2, 2.2.4 |
| Manufacturing Uses | | |
| Bakery Products Manufacturing | Outright | 2.2.1, 2.2.2, 2.2.4 |
| Chemicals or Chemical Products Manufacturing - Class B | Outright | 2.2.1, 2.2.2, 2.2.4 |

| Use | Approval | Use-Specific Regulations |
|---|-------------|--------------------------|
| Clothing Manufacturing | Outright | 2.2.1, 2.2.2, 2.2.4 |
| Dairy Products Manufacturing | Outright | 2.2.1, 2.2.2, 2.2.4 |
| Electrical Products or Appliances Manufacturing | Outright | 2.2.1, 2.2.2, 2.2.4 |
| Food or Beverage Products Manufacturing - Class B | Outright | 2.2.1, 2.2.2, 2.2.4 |
| Furniture or Fixtures Manufacturing | Outright | 2.2.1, 2.2.2, 2.2.4 |
| Jewellery Manufacturing | Outright | 2.2.1, 2.2.2, 2.2.4 |
| Leather Products Manufacturing | Outright | 2.2.1, 2.2.2, 2.2.4 |
| Metal Products Manufacturing - Class B | Outright | 2.2.1, 2.2.2, 2.2.4 |
| Miscellaneous Products Manufacturing - Class B | Outright | 2.2.1, 2.2.2, 2.2.4 |
| Paper Products Manufacturing | Outright | 2.2.1, 2.2.2, 2.2.4 |
| Plastic Products Manufacturing | Outright | 2.2.1, 2.2.2, 2.2.4 |
| Printing or Publishing | Outright | 2.2.1, 2.2.2, 2.2.4 |
| Shoes or Boots Manufacturing | Outright | 2.2.1, 2.2.2, 2.2.4 |
| Textiles or Knit Goods Manufacturing | Outright | 2.2.1, 2.2.2, 2.2.4 |
| Tobacco Products Manufacturing | Outright | 2.2.1, 2.2.2, 2.2.4 |
| Wood Products Manufacturing - Class B | Outright | 2.2.1, 2.2.2, 2.2.4 |
| Office Uses | | |
| Office Uses | Outright | 2.2.1, 2.2.2, 2.2.4 |
| Parking Uses | | |
| Parking Uses | Outright | 2.2.2, 2.2.4 |
| Retail Uses | | |
| Cannabis Store | Conditional | 2.2.1, 2.2.2 |
| Farmers' Market | Conditional | 2.2.2, 2.2.13 |

| Use | Approval | Use-Specific Regulations |
|--|-------------|--------------------------|
| Furniture or Appliance Store | Outright | 2.2.1, 2.2.2, 2.2.4 |
| Grocery or Drug Store | Outright | 2.2.2, 2.2.4 |
| Grocery Store with Liquor Store | Conditional | 2.2.1, 2.2.2, 2.2.3 |
| Liquor Store | Conditional | 2.2.1, 2.2.2, 2.2.3 |
| Pawnshop | Conditional | 2.2.1, 2.2.2, 2.2.14 |
| Public Bike Share | Conditional | 2.2.2 |
| Retail Store | Outright | 2.2.2, 2.2.4 |
| Secondhand Store | Conditional | 2.2.1, 2.2.2, 2.2.14 |
| Small-Scale Pharmacy | Conditional | 2.2.1, 2.2.2 |
| Vehicle Dealer | Outright | 2.2.1, 2.2.2, 2.2.4 |
| Service Uses | | |
| Auction Hall | Conditional | 2.2.1, 2.2.2 |
| Barber Shop or Beauty Salon | Outright | 2.2.1, 2.2.2, 2.2.4 |
| Beauty and Wellness Centre | Outright | 2.2.1, 2.2.2, 2.2.4 |
| Bed and Breakfast Accommodation | Conditional | 2.2.1, 2.2.2 |
| Catering Establishment | Outright | 2.2.1, 2.2.2, 2.2.4 |
| Hotel | Outright | 2.2.1, 2.2.2, 2.2.4 |
| Laboratory | Outright | 2.2.1, 2.2.2, 2.2.4 |
| Laundromat or Dry Cleaning Establishment | Outright | 2.2.1, 2.2.2, 2.2.4 |
| Neighbourhood Public House | Conditional | 2.2.2, 2.2.15 |
| Photofinishing or Photography Studio | Outright | 2.2.1, 2.2.2, 2.2.4 |
| Print Shop | Outright | 2.2.1, 2.2.2, 2.2.4 |
| Production or Rehearsal Studio | Outright | 2.2.1, 2.2.2, 2.2.4 |
| Repair Shop - Class A | Outright | 2.2.1, 2.2.2, 2.2.4 |

| Use | Approval | Use-Specific Regulations | | |
|---|-------------|--------------------------------|--|--|
| Repair Shop - Class B | Outright | 2.2.1, 2.2.2, 2.2.4 | | |
| Restaurant - Class 1 | Outright | 2.2.2, 2.2.4 | | |
| Restaurant - Class 2 | Conditional | 2.2.1, 2.2.2, 2.2.15 | | |
| School - Arts or Self-Improvement | Outright | 2.2.1, 2.2.2, 2.2.4 | | |
| School - Business | Outright | 2.2.1, 2.2.2, 2.2.4 | | |
| School - Vocational or Trade | Outright | 2.2.1, 2.2.2, 2.2.4 | | |
| Short Term Rental Accommodation | Conditional | 2.2.1, 2.2.2 | | |
| Sign Painting Shop | Outright | 2.2.1, 2.2.2, 2.2.4 | | |
| Wedding Chapel | Conditional | 2.2.1, 2.2.2 | | |
| Transportation and Storage Uses | | | | |
| Mini-Storage Warehouse | Conditional | 2.2.1, 2.2.2 | | |
| Packaging Plant | Outright | 2.2.1, 2.2.2, 2.2.4 | | |
| Storage Warehouse | Outright | 2.2.1, 2.2.2, 2.2.4 | | |
| Utility and Communication Uses | | | | |
| Public Utility | Conditional | 2.2.1, 2.2.2, 2.2.11 | | |
| Radiocommunication Station | Outright | 2.2.1, 2.2.2, 2.2.4 | | |
| Wholesale Uses | | | | |
| Lumber and Building Materials Establishment | Outright | 2.2.1, 2.2.2, 2.2.4 | | |
| Wholesaling - Class A | Outright | 2.2.1, 2.2.2, 2.2.4 | | |
| Wholesaling - Class B | Outright | 2.2.1, 2.2.2, 2.2.4 | | |
| uncategorized | | | | |
| Accessory Uses, customarily ancillary to any use listed in this section 2.1, other than the sale of liquor accessory to a hotel | Outright | 2.2.1, 2.2.2, 2.2.4, 2.2.16 | | |
| Accessory Uses comprising the sale of liquor accessory to a hotel | Conditional | 2.2.1, 2.2.2 | | |
| Any other use that is not specifically listed and defined as a use in Section 2 of this by-law | Conditional | 2.2.1, 2.2.2, 2.2.17 | | |

2.2 Use-Specific Regulations

- 2.2.1 All non-dwelling uses listed in section 2.1 of this schedule must be carried on wholly within a completely enclosed building, other than the following:
 - (a) arts and culture event;
 - (b) grocery store or drug store;
 - (c) farmers' market;
 - (d) neighbourhood public house;
 - (e) outdoor eating area in combination with a club, grocery or drug store, or restaurant class 2, subject to any conditions that the Director of Planning considers necessary, having regard to the area and location of the eating area with respect to adjoining sites, the hours of operation and the intent of this schedule:
 - (f) park or playground;
 - (g) parking and loading facilities;
 - (h) public bike share;
 - (i) restaurant class 1; and
 - (i) retail store.
- 2.2.2 No use listed in section **2.1** of this schedule may involve the bulk storage of: compressed gas; cotton waste; explosives; fertilizer; fish, fish oil or meal; industrial chemicals; paints, varnishes; junk; lime; matches; petroleum, bitumen or tar products or derivatives, or other similar flammable products or materials; rags; scrap; or vegetable oil or fat.
- 2.2.3 Arcade, grocery store with liquor store, and liquor store may be permitted if the Director of Planning or Development Permit Board considers the appropriateness of the use with respect to compatibility with surrounding uses.
- 2.2.4 For outright approval uses, no portion of a parking garage at the level of a street, sidewalk or loading dock may be used for parking, except for vehicular access points or driveways, for a depth of at least 9.1 m from any building face, and this setback area may only be developed with commercial or industrial uses.
- 2.2.5 Park or playground may be permitted if the Director of Planning or Development Permit Board considers the appropriateness of the use with respect to safety and the impact on the character of the area.
- 2.2.6 Zoo or botanical garden may be permitted if the Director of Planning or Development Permit Board considers the appropriateness of the use with respect to the impact on the character of the area.
- 2.2.7 Dwelling uses, other than seniors supportive or assisted housing, are permitted as outright approval uses if:

- (a) residential unit associated with and forming an integral part of an artist studio is limited to artist studio class A; and
- (b) no portion of the first storey of a building is used for residential purposes, except for entrances to the residential portion and accessory uses to the residential portion including storage, locker and laundry areas, and communal recreation facilities.
- 2.2.8 Ambulance station may be permitted if the Director of Planning or Development Permit Board considers the appropriateness of the use with respect to vehicular circulation and accessibility.
- 2.2.9 Child day care facility and detoxification centre may be permitted if the Director of Planning or Development Permit Board considers the appropriateness of the use with respect to location and safety.
- 2.2.10 Hospital may be permitted if the Director of Planning or Development Permit Board considers the appropriateness of the use with respect to parking and vehicular circulation and accessibility.
- 2.2.11 Public authority use and public utility may be permitted if the Director of Planning or Development Permit Board considers the appropriateness of the use with respect to the category of the facility.
- 2.2.12 School elementary or secondary may be permitted if the Director of Planning or Development Permit Board considers the appropriateness of the use with respect to safety for children.
- 2.2.13 Farmers' market may be permitted if the Director of Planning or Development Permit Board considers the appropriateness of the use with respect to compatibility with nearby sites, parking, traffic, noise, hours of operation, size of facility and pedestrian amenity.
- 2.2.14 Pawnshop and secondhand store may be permitted if the Director of Planning or Development Permit Board considers the appropriateness of the use with respect to compatibility with surrounding uses, pedestrian amenity, number existing, social and policing impacts, hours of operation and vehicular ingress and egress.
- 2.2.15 Neighbourhood public house and restaurant class 2 may be permitted if the Director of Planning or Development Permit Board considers the appropriateness of the use with respect to parking, vehicular circulation and compatibility with surrounding uses.
- 2.2.16 Accessory uses customarily ancillary to any of the uses listed in section 2.1 of this schedule, other than the sale of liquor accessory to a hotel, are permitted as an outright approval use if:
 - (a) the total floor area of all accessory uses does not exceed 25% of the gross floor area of the principal use, unless permitted as an outright approval use pursuant to section 2.1 of this schedule; and
 - (b) all accessory uses are located within the principal building.
- 2.2.17 Any other use that is not specifically listed and defined as a use in **Section 2** of this by-law may be permitted if the Director of Planning considers the use to be comparable in nature to the uses listed in section **2.1** of this schedule, having regard to the intent of this schedule.

3 DENSITY, FORM AND PLACEMENT REGULATIONS

This section contains density, form and placement regulations organized by use.

3.1 All Uses

All uses in this district are subject to the following regulations.

3.1.1 Density and Floor Area

- 3.1.1.1 The maximum floor space ratio is 5.00, except that:
 - (a) for a building existing on June 10, 1986, the floor space ratio must not exceed the greater of 5.00 or the floor space ratio existing on June 10, 1986;
 - (b) the floor space ratio for dwelling uses must not exceed 3.00, and for the purposes of this section 3.1.1.1(b), where there is a residential unit associated with and forming an integral part of an artist studio, the artist studio is also considered a dwelling use; and
 - (c) the floor space ratio for non-dwelling uses must be at least 1.50 in the case of:
 - (i) new construction,
 - (ii) an addition to an existing building that increases the residential floor area: or
 - (iii) a change of use in an existing building that increases the residential floor area.
- 3.1.1.2 For the purposes of calculating floor space ratio in section **3.1.1.1** above, each square metre of parking garage above grade counts as 0.7 m².

3.1.2 Building Form and Placement

| | Regulations | HA-3 |
|---------|-------------------------|--|
| 3.1.2.1 | Maximum building height | the greater of 21.4 m or the building height existing on June 10, 1986 |
| 3.1.2.2 | Front yard | not permitted |
| 3.1.2.3 | Side yard | not permitted |
| 3.1.2.4 | Rear yard | not permitted |

4 GENERAL REGULATIONS

All uses in this district are subject to the following regulations.

4.1 Computation of Floor Area

- 4.1.1 Computation of floor area must include all floors of all buildings, both above and below ground level, measured to the extreme outer limits of the buildings.
- 4.1.2 Computation of floor area must exclude:
 - (a) balconies and decks, and any other appurtenances that the Director of Planning considers similar to the foregoing;
 - (b) patios and roof decks, if the Director of Planning considers the impact on privacy and overlook;
 - (c) areas of floors used for accessory off-street parking and loading, the taking on or discharging of passengers, bicycle storage, heating and mechanical equipment, or uses that the Director of Planning considers similar to the foregoing;
 - (d) elevator shafts, lockers, common laundry rooms and entrance lobbies, ancillary storage located below grade and basements or cellars in existing buildings;
 - (e) amenity areas, including child day care facilities, recreation facilities and meeting rooms, provided that the areas are open to and primarily for the use of residents and employees, to a maximum area not exceeding the lesser of 20% of the total permitted floor area or 1,000 m; and
 - (f) all residential storage area above or below base surface, except that if the residential storage area above base surface exceeds 3.7 m² per dwelling unit, there will be no exclusion for any of the residential storage area above base surface for that unit.

4.2 Horizontal Angle of Daylight

- 4.2.1 Each habitable room must have at least 1 window on an exterior wall of a building.
- 4.2.2 For the purposes of section 4.2.1 above, habitable room means any room except a bathroom or kitchen.
- 4.2.3 Each exterior window must be located so that a plane or planes extending from the window and formed by an angle of 50 degrees, or 2 angles with a sum of 70 degrees, will encounter no obstruction over a distance of 24.0 m.
- 4.2.4 The plane or planes referred to in section **4.2.3** above must be measured horizontally from the centre of the bottom of each window.
- 4.2.5 An obstruction referred to in section 4.2.3 above means:
 - (a) any part of the same building excluding permitted projections; or
 - (b) the largest building permitted on any adjoining site.

- 4.2.6 The Director of Planning may vary the horizontal angle of daylight requirement if:
 - (a) the Director of Planning considers all applicable Council policies and guidelines;
 - (b) the minimum distance of unobstructed view is at least 2.4 m; and
 - (c) the building is listed on the Heritage Register or, in the opinion of the Director of Planning, the building has sufficient heritage value or heritage character to justify its conservation.

4.3 External Design

- 4.3.1 Building facades must be characterized by the following:
 - exterior finishing materials of masonry, excluding tile and concrete block, except that lintels, window components, and architectural features may be of other materials, as determined by the Director of Planning;
 - (b) 1 natural earth-tone colour or white as the main colour, with lintels, window components and architectural features which may be of 1 other colour compatible with the main colour and existing streetscape character or of other colours, as determined by the Director of Planning; and
 - (c) the lower 4 storeys must be built to the property line while the remaining storeys may terrace back from the property lines.
- 4.3.2 Windows must be characterized by the following:
 - (a) wood frames or alternatives of a compatible frame profile, in terms of width and thickness, resulting in a similar visual appearance;
 - (b) consistent window elements repeated on each facade, where each element must comprise several glass panes in character with the existing pattern, except that the main floor may have a differing pattern of repetition;
 - (c) where balconies are provided, the doors must maintain the same spacing pattern as the windows on that facade;
 - (d) for renovations or additions to buildings existing on or before June 10, 1986, new windows must approximately replicate existing windows on that building;
 - (e) for new construction, windows must approximately replicate windows existing as of June 10, 1986 on any 1 of the buildings in this district listed in the Vancouver Heritage Register; and
 - (f) any proposals varying from the above, as may be determined by the Director of Planning.
- 4.3.3 Roofs must be flat except that shallow-pitched roofs may be permitted, as may be determined by the Director of Planning.
- 4.3.4 Mechanical equipment must be enclosed and set back so as not to be visible from street level.

- 4.3.5 Balconies on external walls must be recessed.
- 4.3.6 Main building entrances must be accentuated by any 1 of or combination of the following:
 - (a) awnings made of fabric or metal;
 - (b) planters;
 - (c) lighting; or
 - (d) any proposals varying from the above, as may be determined by the Director of Planning.
- 4.3.7 Decorative architectural elements may be required to be retained on renovations or additions and may be required to be provided on new construction including any 1 or more of the following:
 - (a) window and door decoration;
 - (b) parapets;
 - (c) cornices; or
 - (d) any proposals varying from the above, as may be determined by the Director of Planning.

CD-1 (Comprehensive Development)

District Schedule

1 USES PERMITTED

- 1.1 Where an area is zoned CD-1 (Comprehensive Development) District and Council has approved the form of development, the Development Permit Board may approve the issuance of permits for the uses listed in the by-law designating the district, subject to such conditions as it may decide, provided however:
 - (a) the development is consistent with the intent and purpose of this by-law and any applicable official development plan; and
 - (b) legal instruments are provided, where necessary, to ensure that all features related to each individual development are used, operated and maintained in accordance with the development as approved.
- 1.2 Sections 2 to 13 of this by-law apply to each area zoned CD-1 unless the CD-1 by-law for an area states expressly that one or more particular sections do not apply.

[A list of CD-1 by-laws enacted by City Council can be found on the CD-1 webpage.]



(BCPED) B.C. Place/Expo District

By-Law No. 5744

A By-law to Amend By-law No. 3575, being the Zoning and Development By-law.

(Amended 1986 10 28 -- No. 6054)

THE COUNCIL OF THE CITY OF VANCOUVER, in open meeting assembled, enacts as follows:

- 1. The "Zoning and District Plan" annexed to By-law No. 3575 as Schedule D is hereby amended according to the plan marginally numbered Z-290A and attached to this By-law as Schedule A, and in accordance with the explanatory legends, notations and references inscribed thereon, so that the boundaries and districts shown on the Zoning District Plan are varied, amended or substituted to the extent shown on Schedule A of this By-law, and Schedule A of this By-law is hereby incorporated as an integral part of Schedule D of By-law No. 3575.
- 2.1 The area shown outlined in black on the said plan is rezoned to a Comprehensive Development District to be known and described as "B.C. Place/Expo District (BCPED)", and the only uses permitted within the said area and the only uses for which development permits may be issued are:
 - (a) residential uses:
 - (b) institutional uses;
 - (c) industrial uses;
 - (d) marinas;
 - (e) commercial uses;
 - (f) commercial-recreational uses;
 - (g) parks and open spaces;
 - (h) cultural and recreational uses, limited to arts and culture event, museum or archives, park or playground and stadium or arena;
 - (i) Urban Farm Class B;

and customarily ancillary uses thereto, subject to the form of development being in conformity with such conditions and regulations as may be prescribed by any Official Development Plan, By-law or applicable



policies and guidelines adopted by Council, and such other conditions not inconsistent therewith which the Development Permit Board in its discretion may prescribe.

- 2.2 Despite Section 2.1, uses will be further limited in several of the sub-areas shown in Figure 1, as follows:
 - (a) sub-area 6(a) will be limited to residential, recreational, park and open spaces uses and customarily ancillary uses;
 - (b) in sub-area 6(c) retail and service uses to a maximum of 1 400 m² (15,070 sq. ft.) will be permitted within an area shown hatched in **Figure 2** described, for greater particularity, as an area extending 46.0 m (151 ft.) along the west side of Pat Quinn Way immediately south of Pacific Boulevard, to a depth of 31.0 m (102 ft.), and all of sub-area 6(c) will be limited to residential and recreational uses and customarily ancillary uses;
 - (c) sub-area 9 will be limited to park and recreational uses and customarily ancillary uses.

Figure 1 - False Creek North Sub-areas:

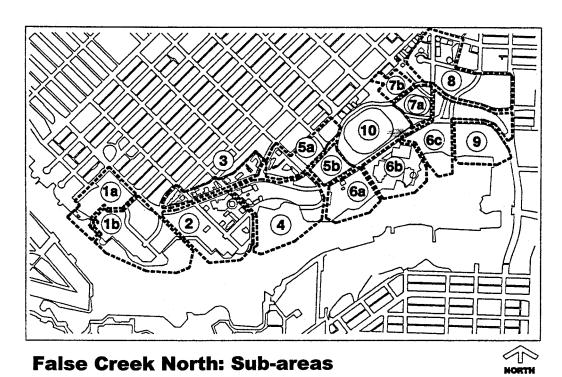
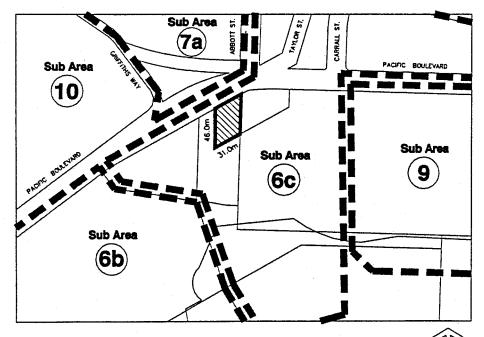






Figure 2 - Area 6(c): Retail and Service Uses



Area 6(c): Area for Retail and Service Uses

- 3. Any person wishing to carry out any development in the said district shall submit such plans and specifications as may be required by the Director of Planning together with a development permit application.
- 4. No development permit shall be issued for any development unless such permit shall have received the approval of the Development Permit Board.
- 5. This By-law comes into force and takes effect on the date of its passing.

DONE AND PASSED in open Council this 21st day of February, 1984.

(signed) Michael Harcourt, Mayor (signed) R. Henry, City Clerk

See also False Creek North Official Development Plan and Southeast Granville Slopes Official Development Plan



(CWD) Central Waterfront District

By-Law No. 5260

A By-law to Amend By-law No. 3575, being the Zoning and Development By-law.

THE COUNCIL OF THE CITY OF VANCOUVER in open meeting assembled enacts as follows:

- 1. The plan attached to and forming an integral part of By-law No. 3575 and designated as the "Zoning District Plan" and marked as Schedule "D" to said By-law is hereby amended according to the plan marginally numbered Z-225A annexed to this By-law and marked as Schedule "D" hereto, and in accordance with the explanatory legend, notations, references and boundaries designated, described, delimited and specified in particularity shown upon said plan annexed hereto; and the various boundaries and districts shown upon the plan hereto annexed respectively are an amendment of and in substitution for the respective districts, designated and marked on said Schedule "D" of said By-law No. 3575 insofar as the same are changed, modified or varied thereby, and the said Schedule "D" annexed to said By-law No. 3575 shall be deemed to be and is hereby declared to be amended accordingly, and the said Schedule "D" attached to this By-law is hereby declared to be and shall form an integral part of said plan marked as Schedule "D" to said By-law No. 3575, as if originally incorporated therein, and shall be interpreted accordingly.
- 2. The area shown outlined in black on the said plan is rezoned a Comprehensive Development District to be known and described as "Central Waterfront District (CWD)".
- 3. The only uses permitted within the said areas and the only uses for which development permits may be issued are:
 - (a) port uses:
 - (b) transportation uses;
 - (c) marine uses;
 - (d) commercial uses;
 - (e) institutional uses;
 - (f) industrial uses (light);
 - (g) parks and open spaces;
 - (h) public uses and facilities;



(i) Urban Farm - Class B;

and other similar use or uses customarily ancillary to such uses, subject to the form, location and any special characteristics being in conformity with any Official Development Plan, By-law or applicable policies and guidelines adopted by Council, and subject to such other conditions not inconsistent therewith which the Development Permit Board in its discretion may prescribe.

- 4. Any person wishing to carry out any development in the said district shall submit such plans and specifications as may be required by the Director of Planning.
- 5. No development permit shall be issued for any development unless such permit shall have received the approval of the Development Permit Board, unless otherwise approved by the Director of Planning pursuant to section 4.3 of this by-law.
- 6. This By-law shall come into force and take effect on and after the date of the passing hereof. DONE AND PASSED in open Council this 19th day of June, 1979.

(Sgd) John J. Volrich, Mayor (Sgd) R. Henry, City Clerk

See also Central Waterfront Official Development Plan and Coal Harbour Official Development Plan

(DD) Downtown District

By-law No. 4911

A By-law to Amend By-law No. 3575, Being the Zoning and Development By-law.

THE COUNCIL OF THE CITY OF VANCOUVER in open meeting assembled enacts as follows:

- 1. The plan attached to and forming an integral part of By-law No. 3575 and designated as the "Zoning District Plan" and marked as Schedule "D" to said By-law is hereby amended according to the plan marginally numbered Z-178 annexed to this By-law and marked as Schedule "D" hereto, and in accordance with the explanatory legend, notations, references and boundaries designated, described, delimited and specified in particularity shown upon said plan annexed hereto; and the various boundaries and districts shown upon the plan hereto annexed respectively are an amendment of and in substitution for the respective districts, designated and marked on said Schedule "D" of said By-law No. 3575 insofar as the same are changed, modified or varied thereby, and the said Schedule "D" annexed to said By-law No. 3575 shall be deemed to be and is hereby declared to be amended accordingly, and the said Schedule "D" attached to this By-law is hereby declared to be and shall form an integral part of said plan marked as Schedule "D" to said By-law No. 3575, as if originally incorporated therein, and shall be interpreted accordingly.
- 2. The two areas shown outlined in black on the said plan are rezoned a Comprehensive Development District to be known and described as "Downtown District (DD)".
- 3. The only uses permitted within the said areas and the only uses for which development permits may be issued, as prescribed in detail in the Official Development Plan By-law No. 4912, are:
 - (a) commercial uses, including a body-rub parlour;
 - (b) residential uses;
 - (c) institutional uses;
 - (d) industrial uses (light);
 - (e) parks and open spaces;
 - (f) public uses and facilities;
 - (g) Urban Farm Class B;

and other similar use or uses customarily ancillary to such uses, subject to the form, location and any special characteristics being in conformity with any Official Development Plan, By-law or applicable policies



- and guidelines adopted by Council, and subject to such other conditions not inconsistent therewith which the Development Permit Board in its discretion may prescribe.
- 4. Any person wishing to carry out any development in the said district shall submit such plans and specifications as may be required by the Director of Planning.
- 5. No development permit shall be issued for any development unless such permit shall have received the approval of the Development Permit Board, unless otherwise approved by the Director of Planning pursuant to section 4.3 of this by-law.
- 6. This By-law shall come into force and take effect on and after the date of the passing hereof. DONE AND PASSED in open Council this 4th day of November, 1975.

(Sgd) Arthur Phillips, Mayor (Sgd) Douglas H. Little, City Clerk

See also Downtown District Official Development Plan



(DEOD) Downtown Eastside/ Oppenheimer District

By-Law No. 5529

A By-law to Amend By-law No. 3575, being the Zoning and Development By-law.

THE COUNCIL OF THE CITY OF VANCOUVER in open meeting assembled, enacts as follows:

- 1. The "Zoning and District Plan" annexed to By-law No. 3575 as Schedule "D" is hereby amended accordingly to the plan marginally numbered Z-256 and attached to this By-law as Schedule "A", and in accordance with the explanatory legends, notations and references inscribed thereon, so that the boundaries and districts shown on the Zoning District Plan are varied, amended or substituted to the extent shown on Schedule "A" of this By-law and Schedule "A" of this By-law is hereby incorporated as an integral part of Schedule "D" of By-law No. 3575.
- 2. The area shown outlined in black on the said plan is rezoned to a Comprehensive Development District to be known and described as "Downtown Eastside/Oppenheimer District (DEOD)".
- 3. The only uses permitted with in the said area and the only uses for which development permits may be issued are set out in the Downtown Eastside/Oppenheimer Official Development Plan and generally include:
 - (a) residential uses:
 - (b) commercial uses;
 - (c) industrial uses (light);
 - (d) parks and open spaces;
 - (e) public uses and facilities;
 - (f) Urban Farm Class B; and
 - (g) other uses comparable or accessory to such uses;

subject to the form, location and any special characteristics being in conformity with any Official Development Plan, By-law or applicable policies and guidelines adopted by Council, and subject to such other conditions not inconsistent therewith which the Development Permit Board in its discretion may prescribe.



- 4. Any person wishing to carry out any development in the said district shall submit such plans and specifications as may be required by the Director of Planning.
- 5. No development permit shall be issued for any development unless such permit shall have received the approval of the Development Permit Board, unless otherwise approved by the Director of Planning pursuant to section **4.3** of this by-law.
- 6. This By-law comes into force and takes effect on the date of its passing.

DONE AND PASSED in open Council this 20th day of April, 1982.

(Sgd) Ald. May Brown, Deputy Mayor (Sgd) R. Henry, City Clerk

See also Downtown Eastside/Oppenheimer Official Development Plan



FCCDD (False Creek Comprehensive Development District)

By-Law No. 4783

Being a Zoning Amendment By-law

THE COUNCIL OF THE CITY OF VANCOUVER in open meeting assembled enacts as follows:

- 1. The plan attached to and forming an integral part of By-law No. 3575 and designated as the "Zoning District Plan" and marked Schedule "D" to said By-law is hereby amended according to the plan marginally numbered Z-162A annexed to this By-law and marked as Schedule "D" hereto and in accordance with the explanatory legend, notations, references and boundaries designated, described, delimited and specified in particularity shown upon said plan annexed hereto; and the various boundaries and districts shown upon the plan hereto annexed respectively are an amendment of and in substitution for the respective districts, designated and marked on said Schedule "D" of the said By-law No. 3575 insofar as the same are changed, modified or varied thereby, and the said Schedule "D" annexed to said By-law No. 3575 shall be deemed to be and is hereby declared to be amended accordingly and the said Schedule "D" attached to this By-law is hereby declared to be and shall form an integral part of said plan marked as Schedule "D" to said By-law No. 3575, as if originally incorporated therein, and shall be interpreted accordingly.
- 2. The area shown outlined in black on the said plan is rezoned a Comprehensive Development District to be known and described as "False Creek Comprehensive Development District (FCCDD)", and the only uses permitted within the said area and the only uses for which development permits may be issued are:
 - (a) residential uses;
 - (b) institutional uses;
 - (c) industrial uses;
 - (d) marinas:
 - (e) commercial uses;
 - (f) commercial-recreational uses;
 - (g) parks and open spaces;
 - (h) arts and culture event;
 - (i) Urban Farm-Class A;



and customary and ancillary uses thereto, subject to the form of development being in conformity with such conditions and regulations as may be prescribed by any Official Development Plan By-law, and such other conditions and regulations not inconsistent therewith which the Development Permit Board in its discretion may prescribe.

- 3. Any person wishing to carry out any development in the said district shall submit such plans and specifications as may be required by the Director of Planning, together with a development permit application.
- 4. No development permit shall be issued for any development unless such permit shall have received the approval of the Development Permit Board.
- 5. In considering any application for a development permit, the Development Permit Board shall have regard to any specific area development plans that may from time to time be adopted by Council after a public hearing thereon.
- 6. This By-law shall come into force and take effect on and after the date of the passing hereof. DONE AND PASSED in open Council this 9th day of July, 1974.

(Sgd) Arthur Phillips, Mayor (Sgd) Douglas H. Little, City Clerk

See also False Creek Official Development Plan



By-law No. 4924

THE COUNCIL OF THE CITY OF VANCOUVER, in open meeting assembled, enacts as follows:

- 7. The plan attached to and forming an integral part of By-law No. 3575 and designated as the "Zoning District Plan" and marked as Schedule "D" to the said By-law as the same was amended by By-law No. 4783 and the plan marginally numbered Z-162A annexed to the said By-law No. 4783 are hereby amended in the manner following:
 - (a) the area shown outlined in black on the said plan Z-162A and marked "1" is hereby enlarged by adding thereto the area shown outlined in black and marked "1" on the plan marginally numbered Z-173D annexed to this By-law and forming part hereof; and
 - (b) the area shown outlined in black on the said plan Z-162A and marked "2" is hereby enlarged by adding thereto the area shown outlined in black and marked "2" on the plan marginally numbered Z-173D annexed to this By-law and forming part hereof;

and the various boundaries shown upon the plan hereto annexed respectively are an amendment of the boundaries shown upon the aforesaid plan Z-162A and Schedule "D" of By-law No. 3575 as amended by By-law No. 4783 and are in substitution for the respective districts designated and marked on the said Schedule "D" of By-law No. 3575 insofar as the same are changed, modified or varied thereby, and the said Schedule "D" annexed to the said By-law No.3575 shall be deemed to be and is hereby declared to be amended accordingly, and the said plan Z-173D attached to this By-law is hereby declared to be and shall form an integral part of plan Z-162 attached to and incorporated in By-law No. 4783 and Schedule "D" of By-law No. 3575 (as amended by By-law No. 4783) as if originally incorporated therein and shall be interpreted accordingly.

8. This By-law shall come into force and take effect on and after the date of the passing hereof. DONE AND PASSED in open Council this 16th day of December, 1975.

(Sgd) Arthur Phillips, Mayor (Sgd) Douglas H. Little, City Clerk

First Shaughnessy District Schedule

By-Law No. 5543

A By-law to Amend By-law No. 3575, being the Zoning and Development By-law.

THE COUNCIL OF THE CITY OF VANCOUVER in open meeting assembled, enacts as follows:

1 INTENT

The intent of this schedule is to protect the distinct estate character of First Shaughnessy by conserving protected heritage property and maintaining the single detached character of First Shaughnessy while allowing increased dwelling unit density with multiple conversion dwellings, infill buildings, coach houses and secondary suites. Renovations and additions should be compatible with, subordinate to, and distinguishable from existing buildings. For all development, emphasis is on sensitive site planning, compatible building scale, flexible and varied outcomes of built form and high quality design, materials, and construction.

Development in First Shaughnessy must also comply with the following related documents:

- (a) the First Shaughnessy Heritage Conservation Area Design Guidelines in the Heritage Conservation Area Official Development Plan ("First Shaughnessy Design Guidelines");
- (b) the Heritage By-law; and
- (c) the Heritage Procedure By-law.

2 DEFINITIONS

In this schedule:

"Coach House" means an ancillary dwelling unit that is located:

- (a) in an accessory building that complies with section 3.2.A; and
- (b) on a site with a single detached house, single detached house with secondary suite or multiple conversion dwelling; and

"conserved" and "conserving" means protecting, preserving, or enhancing the heritage character or heritage value of heritage property or a heritage conservation area, retaining the heritage character or heritage value of heritage property or a heritage conservation area and extending the physical life of protected heritage property by preservation, rehabilitation or restoration in accordance with the **First Shaughnessy Design Guidelines**.

3 CONDITIONAL APPROVAL USES

- 3.1 The Director of Planning may approve any of the uses listed in section **3.2** of this section and may impose conditions of approval if the Director of Planning first considers:
 - (a) the First Shaughnessy Design Guidelines in the Heritage Conservation Area Official Development Plan;
 - (b) the intent of this schedule;
 - (c) all applicable Council policies and guidelines; and
 - (d) the submission of any advisory group, property owner or tenant.

3.2 Uses

3.2.A

- Accessory Building customarily ancillary to any of the uses listed in this schedule, if:
 - (a) the accessory building does not exceed 4.5 m in height measured to the highest point of the roof, if a flat roof, or to the mean height level between the eaves and the ridge of a gable or hip roof, and no portion of the accessory building exceeds 6.1 m in height;
 - (b) the accessory building is located no less than 3 m from a flanking street and 1.5 m from an interior property line;
 - (c) the floor area of all accessory buildings for off-street parking on the site does not exceed 80.77 m²; and
 - (d) an accessory building on a corner site which has located at its rear, a site which fronts the street flanking the corner site, has a setback of at least 7.3 m from the flanking street.
- Accessory Uses customarily ancillary to any of the uses listed in this section, except that vehicle parking is not permitted in a principal building, unless:
 - (a) the parking was in existence on September 29, 2015; or
 - (b) in the case of a principal building that is protected heritage property:
 - there is unnecessary hardship due to the slope or configuration of the site, or it would be
 necessary to alter or remove features that have heritage character or heritage value worthy of
 conservation, in order to accommodate parking in an accessory building, and
 - (ii) the parking is below finished grade; or
 - (c) in the case of a principal building that is not protected heritage property:

- there is unnecessary hardship due to the slope or configuration of the site, or it would be
 necessary to alter or remove features that have heritage character or heritage value worthy of
 conservation, in order to accommodate parking in an accessory building,
- (ii) the site does not have lane access, and
- (iii) the parking is below finished grade.

3.2.D

Deposition or extraction of material so as to alter the configuration of the land.

3.2.DW [Dwelling]

- Coach House, if:
 - (a) the site area is less than 1 672 m²;
 - (b) the site contains a principal building that is protected heritage property that is conserved;
 - (c) the floor area, including stairs, is no less than 37 m² and no more than 63.7 m², and computation of floor area may exclude:
 - (i) floor area with a ceiling height of less than 1.2 m, and
 - (ii) entries, porches and verandahs that conform with section 4.7.4(f);
 - (d) the dwelling unit is located in the partial storey of an accessory building, except that up to 5.5 m² of floor area may be located on the main floor inside the accessory building for a vestibule, stair and storage;
 - (e) there is no more than one bathroom;
 - (f) the bathroom is located on the partial storey of the accessory building; and
 - (g) the principal roof has a minimum slope of 12:12.
- Single Detached House.
- Single Detached House with Secondary Suite.
- Infill Single Detached House and Infill Duplex if the site:
 - (a) is a parcel that existed on September 29, 2015; and
 - (b) contains a principal building that is protected heritage property that is conserved.
- Multiple Conversion Dwelling:
 - (a) if the conversion is of a principal building that is protected heritage property that is conserved;
 - (b) if the minimum site area is 1 394 m², except that the site area may be less than 1 394 m² if the floor area of the principal building, including the basement, is no less than 465 m² on September 29, 2015 and there are no more than two dwelling units created in the principal building; and

- (c) the average floor area for the dwelling units is no less than 167 m² and the floor area of each dwelling unit is no less than 93 m².
- Seniors Supportive or Assisted Housing.

3.2.1

- Child Day Care Facility.
- Church existing as of March 8, 2016.
- Community Care Facility.
- Group Residence.

3.2.0

- Office for a consulate, on a site that abuts West 16th Avenue, King Edward Avenue, or Granville Street.
- 3.2.P
- Public Authority Use.
- Public Utility.
- 3.2.R
- Farmers' Market.
- 3.2.S
- Bed and Breakfast Accommodation.
- Short Term Rental Accommodation.

4 REGULATIONS

4.1 All uses approved under this schedule are subject to the regulations in this schedule.

4.2 Site Coverage and Building Footprint

- 4.2.1 Unless otherwise provided in this schedule, the maximum permitted site coverage is 35% of the site area.
- 4.2.2 Despite the provisions of section **4.2.1**, the maximum permitted site coverage for a site with an infill building or buildings must be calculated in accordance with the following table:

| Number of Infill Buildings | Maximum Site Coverage |
|----------------------------|-----------------------|
| 1 | 30% |
| 2 or more | 25% |

- 4.2.4 In this schedule, "footprint" means the projected area of the extreme outer limits of the principal building measured at the basement level, excluding:
 - (a) entries, porches and verandahs and
 - (b) a portion of the building located at the first storey that has:
 - (i) a total area not exceeding 37 m²,
 - (ii) a height no greater than 1 storey, and
 - (iii) a depth that is the lesser of 6.0 m and 35% of the building depth.
- 4.2.5 The maximum building footprint must be calculated in accordance with the following formula:

- 4.2.6 The permitted floor area of each storey must not exceed the footprint calculated in accordance with section 4.2.4, except that the building footprint must not exceed 557 m².
- 4.2.7 The Director of Planning may permit an increase in the maximum permitted building footprint in section 4.2.4 if the Director of Planning first considers:
 - (a) all applicable Council policies and guidelines;
 - (b) the submissions of any advisory group, property owner or tenant;
 - (c) the height, bulk, location and overall design of the building or buildings and the effect on the site, surrounding buildings, neighbouring sites, streets and views;
 - (d) the amount of open space; and
 - (e) the preservation of the heritage character and heritage value of the area; and

the increase does not exceed 20% of the maximum building footprint in this schedule.

4.3 Height

- 4.3.1 Height must be measured from a hypothetical surface determined by joining the existing grades at the intersections of the hypothetical lines defining the front and rear yards and the side property lines, except that if, in the opinion of the Director of Planning, the hypothetical surface is not compatible with the existing grades of adjoining sites or with the general topography of the area, the Director of Planning may require that height be measured general topography of the area, the Director of Planning may require that height be measured from base surface.
- 4.3.2 A principal building must have no less than 2 storeys and no more than 2 1/2 storeys.

- 4.3.3 The floor elevation of the first storey of a principal building must be at least 1.4 m above finished grade, except that the Director of Planning may permit a floor elevation less than 1.4, if:
 - (a) the Director of Planning first considers all applicable Council policies and guidelines and the site context; and
 - (b) the proposed design of the principal building meets the First Shaughnessy Design Guidelines.
- 4.3.4 A principal building must be no more than 10.7 m in height.
- 4.3.5 Despite section **4.3.4**, the Director of Planning may permit an increase in the height of a principal building to a maximum of 13.7 m, if the Director of Planning considers the effect of the additional height on neighbouring sites with respect to massing, shadowing and overlook, and all applicable Council policies and guidelines, and:
 - (a) the roof has no flat portions;
 - (b) the roof has a minimum slope of 8:12;
 - (c) the roof is a gable or hip roof; and
 - (d) the proposed design of the principal building meets the First Shaughnessy Design Guidelines.
- 4.3.6 An infill building must have no more than 2 storeys.
- 4.3.7 An infill building must be no more than 7.6 m in height.

4.4 Front Yard

- 4.4.1 The minimum depth of the front yard is 25% of the depth of the site.
- 4.4.2 Despite the provisions of section **4.4.1** of this schedule and section **10.8** of this by-law, basement floor area underneath entries, porches and verandahs may project into the minimum front yard to a maximum of 1.8 m measured horizontally.

4.5 Side Yard

- 4.5.1 The minimum width of each side yard is:
 - (a) 20% of the site width on a site with a frontage of 22.86 m or more; and
 - (b) 15% of the site width on a site with a frontage of less than 22.86 m.
- 4.5.2 An infill dwelling must be no less than 4.5 m from a side property line, except that:
 - (a) the Director of Planning may permit a lesser setback for an existing accessory building that is converted to residential use; and



(b) the Director of Planning may require a greater setback if, in the opinion of the Director of Planning, it is necessary to protect the privacy or liveability of a neighbouring site or building.

4.6 Rear Yard

- 4.6.1 A rear yard must have a minimum depth of 12.19 m, measured from the rear property line.
- 4.6.2 An infill dwelling must be set back no less than 4.5 m from the rear property line, except that:
 - (a) the Director of Planning may permit a lesser setback for an existing building that is converted to residential use; and
 - (b) the Director of Planning may require a greater setback if, in the opinion of the Director of Planning, it is necessary to protect the privacy or liveability of a neighbouring site or building.

4.7 Floor Area and Density

- 4.7.1 Floor space ratio for protected heritage property must not exceed:
 - (a) 0.45 for protected heritage property that is conserved; and
 - (b) for infill buildings, a maximum of 0.30 of the infill site area as determined by the following calculation:
 - (i) where the gross floor area of the basement, first and second storey of the principal building is equal to or less than 543 m², the infill site area is the total site area minus 1 208 m², and
 - (ii) where the gross floor area of the basement, first and second storey of the principal building is more than 543 m², the infill site area is calculated in accordance with the following formula, where "x" equals the gross floor area of the basement, first and second storey of the principal building, measured in m²:

site area for infill floor space ratio calculation =
$$\frac{\text{total site}}{\text{area}} - \frac{\text{x}}{0.45}$$

except that:

- (iii) the maximum floor area for an infill building is the lesser of 279 m² and 50% of the gross floor area of the basement, first and second storey of the principal building.
- 4.7.2 Floor space ratio for all development other than protected heritage property must not exceed 0.25 plus 139 m², to a maximum permitted floor area of 910.44 m².
- 4.7.3 Computation of floor area must include:
 - (a) all floors having a minimum ceiling height of 1.2 m, including earthen floor, both above and below ground level, to be measured to the extreme outer limits of the building;

- (b) stairways, fire escapes, elevator shafts and other features that the Director of Planning considers similar, to be measured by their cross-sectional areas and included in the measurements for each floor at which they are located; and
- (c) where the distance from a floor to the floor above, or where there is no floor above, to the top of roof joists exceeds 3.7 m, an amount equal to the area of the floor below the excess height, except that the Director of Planning may exclude an area designed with venting skylights, opening clerestory windows or other similar features if:
 - in the opinion of the Director of Planning, the area is designed to reduce energy consumption or improve natural light and ventilation, and
 - (ii) the area does not exceed 1% of the permitted floor area.

4.7.4 Computation of floor area may exclude:

- (a) balconies, decks, and other appurtenances that in the opinion of the Director of Planning, are similar to the foregoing if the total area of these exclusions does not exceed 8% of the permitted floor area;
- (b) areas of undeveloped floors located above the highest storey or half-storey, or adjacent to a half-storey with a ceiling height of less than 1.2 m, and to which there is no permanent means of access other than a hatch;
- (c) where floors or portions of floors, not exceeding 7.3 m in length, are located in an accessory building or infill building, and are used for off street parking or loading;
- (d) basements in principal buildings where the floor elevation of the first storey is located at least 1.4 m above finished grade and the basement does not extend beyond the outermost walls of the first storey, including entries, porches and verandahs, except that this exclusion will only apply to that part of basements used for parking in principal buildings if:
 - there is unnecessary hardship due to the slope or configuration of the site, or because it would be necessary to alter or remove features that have heritage character or heritage value worthy of conservation, in order to accommodate parking in an accessory building,
 - (ii) the site has no lane access, and
 - (iii) the exclusion does not exceed 80.77 m²;
- (e) basements or cellars in protected heritage property, except that this exclusion will only apply to that part of basements or cellars used for parking in protected heritage property if:
 - (i) there is unnecessary hardship due to the slope or configuration of the site, or because it would be necessary to alter or remove features that have heritage character or heritage value worthy of conservation, in order to accommodate parking in an accessory building, and
 - (ii) the exclusion does not exceed 80.77 m²;
- (f) entries, porches and verandahs, or covered porches above the first storey, provided that:

- (i) the entry, porch or verandah is open or protected by guards that do not exceed the required minimum height, and
- (ii) the total area being excluded does not exceed 20% of the floor area being provided;
- (g) unconditioned floor areas with a ceiling height or height to the underside of joists of less than 2.0 m, located below the floors of entries, porches and verandahs complying with section 4.7.4(f), to which there is no access from the interior of the building; and
- (h) for protected heritage property that is conserved, the floor area of a Coach House to a maximum of 63.7 m².
- 4.7.5 The Director of Planning may vary the requirements of section **4.7.3(c)** if, in the opinion of the Director of Planning:
 - (a) the resulting building massing does not overshadow or adversely affect the site or neighbouring sites;
 - (b) the excluded floor area enhances the design, liveability, and architectural expression of the building; and
 - (c) the excluded floor area enhances the heritage character and heritage value of the area; and the total excluded area does not exceed 37 m².

4.8 Storm Water Storage and Impermeability

- 4.8.1 This section applies to a permit for any development that:
 - (a) increases the impermeable area of a site existing as of May 11, 1982, by more than 1% of the site area; or
 - (b) creates a community care facility, group residence, multiple conversion dwelling, infill single detached house or infill duplex.
- 4.8.2 The Director of Planning must not issue a permit referred to in section **4.8.1**, unless the property owner has first entered into a storm water storage agreement, to the satisfaction of the Director of Legal Services and the City Engineer, to:
 - (a) construct a storm water storage system on the site that is designed and certified by a professional engineer to meet the following criteria:
 - (i) a minimum storage capacity equal to the volume of water that would be present if water 15 mm deep covered the entire site, and
 - (ii) equipped with a device to restrict the maximum storm water flow from the site into the public sewer to 17.5 litres per second per hectare of site area;
 - (b) maintain the storm water storage system at the expense of the owner;
 - (c) grant a statutory right of way and equitable charge to the City; and

(d) release and indemnify the City from all liability related to the storm water storage system.

4.9 Reserved

to

4.14

4.15 Dwelling Unit Density

4.15.1 The permitted number of dwelling units for multiple conversion dwellings is in accordance with the following table, except that a dwelling unit in a Coach House is excluded from the calculation of the permitted number of dwelling units:

| Number of Dwelling Units | Minimum Site Area Required in sq. ft. | Minimum Site Area Required in m² |
|-----------------------------|--|-------------------------------------|
| 2 | 15 000 | 1 394 |
| 3 | 30 000 | 2 878 |
| 4 | 40 000 | 3 716 |
| 4 | 50 000 | 4 645 |

4.15.2 The permitted number of dwelling units for infill dwellings is in accordance with the following table:

| Number of | Minimum Site Area | Minimum Site Area |
|-----------------------|---------------------|----------------------------|
| Dwelling Units | Required in sq. ft. | Required in m ² |
| 1 | 18 000 | 1 672 |
| 2 | 30 000 | 2 878 |
| 3 | 40 000 | 3 716 |
| 4 | 50 000 | 4 645 |

- 4.15.3 Despite sections **4.15.1** and **4.15.2**, the Director of Planning may increase the permitted number of dwelling units by one additional dwelling unit, if the Director of Planning first considers:
 - (a) all applicable Council policies and guidelines;
 - (b) the submissions of any advisory group, property owner or tenant;
 - (c) the effect of any additional on-site parking on mature trees, existing gardens and landscape design; and
 - (d) the effect of the additional unit on the protected heritage property.

4.16 Building Depth

4.16.1 The building depth must not exceed 40% of the depth of the site, measured in a straight line parallel to the side property line, from the required front yard to the required rear yard, except that where an existing

- building encroaches into the required front yard, the distance must be measured from the front exterior wall rather than the required front yard.
- 4.16.2 Projections into the front and rear yards that are permitted under section **4.4.2** of this schedule and sections **10.8.1(b)** and **10.8.3** of this by-law must not be included in the calculation of building depth.
- 4.16.3 The Director of Planning may permit an increase in the maximum permitted building depth requirements in section **4.16** if the Director of Planning first considers:
 - (a) all applicable Council policies and guidelines;
 - (b) the submissions of any advisory group, property owner or tenant;
 - (c) the height, bulk, location and overall design of the building or buildings and the effect on the site, surrounding buildings, neighbouring sites, streets and views;
 - (d) the amount of open space; and
 - (e) the preservation of the heritage character and heritage value of the area; and

the increase does not exceed 50% of the building depth requirements in this schedule.

5 RELAXATION OF REGULATIONS

- 5.1 The Director of Planning may relax the front, side, and rear yard requirements in sections **4.4**, **4.5**, and **4.6** if, in the opinion of the Director of Planning, there is unnecessary hardship due to the configuration of the site and the Director of Planning first considers:
 - (a) all applicable Council policies and guidelines;
 - (b) the submissions of any advisory group, property owner or tenant;
 - (c) the height, bulk, location and overall design of the building or buildings and the effect on the site, surrounding buildings, neighbouring sites, streets and views;
 - (d) the amount of open space; and
 - (e) the preservation of the heritage character and heritage value of the area; and

the relaxation does not exceed 60% of the front, side, or rear yard requirements in this schedule.

- The Director of Planning may relax any regulation in this schedule, apart from those regulations regarding use or density, with respect to protected heritage property that is conserved, if, in the opinion of the Director of Planning, the protected heritage property is conserved and the proposed development will make a contribution to conserving heritage property, except that, before granting a relaxation under this section, the Director of Planning must consider:
 - (a) the submissions of any advisory group, property owner or tenant; and
 - (b) the intent of this schedule and all applicable Council policies and guidelines.



See also Heritage Conservation Area Official Development Plan

Schedule C

Streets Requiring Landscaped Setbacks

This is Schedule "C" to By-law No. 3575, being the "Zoning and Development By-law".

The following are the streets, lanes or other areas, or portions thereof lying between the specified intersections for which landscaped setbacks are prescribed for the abutting or adjoining sites, as the case may be, by section 10.7 of By-law No. 3575, being the "Zoning and Development By-law", together with the minimum depths of such setbacks, measured from the ultimate street line or lane line, as determined by the City Engineer, or site boundary, as the case may be.

| Street, Lane or Other Area | Depth of Setback |
|---|---------------------|
| Argyle Street, west side, from S.E. Marine Drive to Kent Avenue North | 3.6 m |
| Ash Street, east side, from 71st Avenue to 401.8 m northerly | 3.6 m |
| Bentall Street, east side, from Grandview Highway to Cornett Road extension | 3.6 m |
| Broadway and Lougheed Highway, north side, from Skeena Street to Boundary Road | 12.1 m |
| Broadway and Lougheed Highway, south side, from Lillooet Street to Boundary Road | 8.5 m |
| Broadway and Lougheed Highway, south side, from Slocan Street to Lillooet Street | 12.1 m |
| Boundary Road, west side, from Lougheed Highway to Charles Street | 12.1 m |
| Boundary Road, west side, from Lougheed Highway to Grandview Highway | 12.1 m |
| Central Valley Greenway, north side, from Lillooet Street to Boundary Road | 3.6 m |
| East 11th Avenue, south side, from Skeena Street to a point 152.5 m east of the easterly limit of Skeena Street | 3.6 m |
| Grandview Highway, north side from: | |
| Renfrew Street to Bentall Street | 12.1 m |
| Bentall Street to Natal Street | 9.0 m |

| Street, Lane or Other Area | Depth of Setback |
|--|---------------------|
| Natal Street to Boundary Road | 12.1 m |
| Grant Street, north side, from McLean Drive to a point 160.24 feet west of the westerly limit of Odlum Drive | 1.8 m |
| Marine Drive, south side, from: | |
| Cambie Street to Crompton Street | 12.1 m |
| Laurel Street, northeasterly to the lane lying south of S.W. Marine Drive and 70th Avenue and west of Ash Street | 12.1 m |
| Borden Street to Argyle Street | 12.1 m |
| McLean Drive, west side, from: | |
| Grandview Highway to 3rd Avenue | 3.6 m |
| Grant Street to William Street | 3.6 m |
| Napier Street, south side, from the westerly limit of Odlum Drive to a point 107 feet westerly thereof | 1.8 m |
| Natal Street, west side, from Grandview Highway to Cornett Road extension | 3.6 m |
| Odlum Drive, west side, from Napier Street to William Street | 1.8 m |
| Parker Street, north side, from McLean Drive to a point 107 feet west of the westerly limit of Odlum Drive | 1.8 m |
| Quebec Street, west side, from 1st Avenue to the boundary of the BCPED Zoning District | 3.0 m |
| Renfrew Street, east side, from Broadway to a point 520 feet south | 3.6 m |
| Raymur Avenue, east side, from the northerly boundary of Union Street to the southerly boundary of East Pender Street | 6.0 m |
| Rupert Street, east side, from Grandview Highway to 112.99 m north of Grandview Highway | 3.6 m |
| Skeena Street, east side, from East 11th Avenue to a point 143.3 m south of the easterly limit of Skeena Street | 3.6 m |
| Skeena Street, east side, from Lougheed Highway to 5th Avenue | 3.6 m |
| Terminal Avenue, north side, from a point 17.6 m east of the easterly boundary of Thornton Park, eastward to a point in line with the northerly extension of the western boundary of Cottrell Street | 3.0 m |
| Terminal Avenue, south side, from a point 2,060 feet east of the eastern boundary of Station Street, eastward to the western boundary of Cottrell Street | 6.0 m |
| William Street, south side, from McLean Drive to Odlum Drive | 1.8 m |

| Street, Lane or Other Area | Depth of Setback |
|---|---------------------|
| 3rd Avenue, south side, from the westerly boundary of McLean Drive to the easterly boundary of the lane east of Clark Drive | 1.8 m |
| 7th Avenue, north side, from Keith Drive to Clark Drive | 3.6 m |

Schedule D

[See Back Cover for Diagrammatic Representation of Schedule "D" - Zoning District Plan]

Schedule E

Building Lines

This is Schedule "E" to By-law No. 3575, being the "Zoning and Development By-law".

Introduction

This schedule contains three parts. Reference should be made to all three parts to ascertain the precise building line requirements which may apply to any particular street.

Parts I and II of this schedule set forth the existing streets or lanes or portions of streets or lanes lying between the specified intersections for which building lines are prescribed by **Section 8**, together with a description of the building lines so prescribed.

Part III of this schedule establishes building lines for the maintenance of open space for parcels on the north side of Point Grey Road and Cameron Avenue between Alma and Balsam Streets.

Part I

| Streets or Lanes | Distance from the Centre Line of the Street or Lane Measured at Right Angles thereto |
|---|---|
| Alma Street, west side, north of 12th Avenue to 4th Avenue | 40 feet |
| Alma Street, east side, from the lane north of 4th Avenue to Broadway | 40 feet |
| Arbutus Street, both sides, from 16th Avenue to 37th Avenue (See also Part II of this schedule) | 50 feet |
| Blenheim Street, both sides, south of 16th Avenue | 40 feet |
| Burrard Street, both sides, from 1st Avenue to the lane south of Broadway (See also Part II of this schedule) | 40 feet |
| Cambie Street, west side, from 16th Avenue to King Edward Avenue (See also Part II of this schedule) | 50 feet |
| Dunbar Street, both sides, from King Edward Avenue to Marine Drive | 40 feet |
| Fraser Street, both sides, from King Edward Avenue to one block south of S.E. Marine Drive | 40 feet |

| Streets or Lanes | Distance from the Centre Line of the Street or Lane Measured at Right Angles thereto |
|---|---|
| Granville Street, both sides, from 16th Avenue to S.W. Marine Drive | 50 feet |
| Joyce Street, both sides, from Wellington St., to 342.5 feet south of Vanness Avenue (see also Part II of this schedule) | 40 feet |
| Marine Drive, S.E., north side, from the intersection of 64th Avenue and Marine Drive to Sophia Street, and from Poplar Street to Chester Street | 40 feet |
| Marine Drive, S.E., south side, from Poplar Street to Chester Street | 40 feet |
| Marine Drive, S.W., both sides, from Ash Street to west boundary of City except that portion of Marine Drive S.W., from the west boundary of Granville Street to the southerly limit of the intersection of Cornish Street, Marine Drive, S.W. and West 70th Avenue | 50 feet |
| Oak Street, both sides, from Park Drive to S.W. Marine Drive | 40 feet |
| Oak Street, west side, from 160.55 feet south of Laurier Avenue to 27th Avenue | 50 feet |
| Park Drive, both sides, from Granville Street to Oak Street | 40 feet |
| Victoria Drive, both sides, from 19th Avenue to the Fraser River | 40 feet |
| Yukon Street, both sides, from 2nd Avenue to 12th Avenue | 37 feet |
| Broadway, both sides, from Alma Street to Highbury Street | 40 feet |
| 49th Avenue, both sides, from Marguerite Street to S.W. Marine Drive | 40 feet |

Part II

Arbutus Street, east side, from Broadway to 16th Avenue (see also Part I of this schedule)

A building line on the easterly side of Arbutus Street which building line is more particularly described as follows:

Commencing at a point on the northerly limit of 16th Avenue, which point is distant 3.150 m measured easterly along the said northerly limit of 16th Avenue from the westerly limit of the West Half of Lot 19, Block 465, D.L. 526, Plan 3557; thence northwesterly in a straight line to a point on the northerly limit of the lane lying parallel to and immediately to the north of 16th Avenue, which point is distant 13.746 m measured easterly along the said northerly limit of the lane from the original easterly limit of Arbutus Street; commencing again at a point on the northerly limit of 13th Avenue, which point is perpendicularly distant 2.134 m easterly from the said original easterly limit of Arbutus

Street; thence northerly following in a line parallel to and 2.134 m perpendicularly distant easterly from the said original easterly limit of Arbutus Street, to intersection with the southerly limit of 10th Avenue; commencing again at a point on the northerly limit of 10th Avenue which said point is distant 2.500 m measured easterly along the said northerly limit of 10th Avenue from the said original easterly limit of Arbutus Street; thence northeasterly in a straight line to a point on the southerly limit of the lane lying parallel to and immediately to the north of 10th Avenue, which said point is distant 3.450 m measured easterly along the said southerly limit of the lane from the said original easterly limit of Arbutus Street; commencing again at a point on the northerly limit of the said lane lying parallel to and immediately to the north of 10th Avenue, which point is 3.900 m perpendicularly distant easterly from the said original easterly limit of Arbutus Street; thence northerly parallel to and 3.900 m perpendicularly distant easterly from the said original easterly limit of Arbutus Street to a point, which point is distant 4.000 m measured southerly along the said parallel line from its intersection with the southerly limit of Broadway; thence northeasterly to a point on the southerly limit of Broadway, which point is distant 8.900 m measured easterly along the said southerly limit of Broadway from the said original easterly limit of Arbutus Street.

Arbutus Street, west side, from 10th Avenue to 15th Avenue (see also Part I of this schedule)

A building line on the westerly side of Arbutus Street which building line is more particularly described as follows:

Commencing at a point on the northerly limit of 15th Avenue, which point is situate 3.048 m perpendicularly distant westerly from the original westerly limit of Arbutus Street; thence northerly, parallel to and 3.048 m perpendicularly distant westerly from the said original westerly limit to Arbutus Street, to intersection with the southerly limit of 10th Avenue.

Boundary Road, west side, from 29th Avenue to S.E. Marine Drive

A building line on the west side of Boundary Road, which building line is more particularly described as follows:

Commencing at a point on the southerly limit of 29th Avenue, distant 67 feet westerly, measured from and at right angles to the east boundary of the City of Vancouver; thence southerly, parallel to and 67 feet distant westerly measured from and at right angles to the said east boundary of the City of Vancouver, to the southerly limit of Price Street; thence southerly in a straight line to a point on the northerly limit of Monmouth Street, distant 37 feet westerly, measured from and at right angles to the said east boundary of the City of Vancouver; commencing again at a point on the southerly limit of Monmouth Street, distant 33 feet westerly, measured from and at right angles to the said east boundary of the City of Vancouver; thence southerly, parallel to and 33 feet distant westerly, measured from and at right angles to the said east boundary of the City of Vancouver to the southerly boundary of Lot 10, Block 1, North Half of the Southeast Quarter of District Lot 339; thence southerly, in a straight line, to a point on the northerly limit of 52nd Avenue, distant 91 feet westerly, measured from and at right angles to the said east boundary of the City of Vancouver; commencing again at a point on the southerly limit of 52nd Avenue, distant 99 feet westerly, measured from and at right angles to the said east boundary of the City of Vancouver; parallel to and

99 feet distant westerly, measured from and at right angles to the said east boundary of the City of Vancouver, to the northerly limit of S.E. Marine Drive.

Broadway, north side, from Cambie Street to Quebec Street

A building line on the northerly side of Broadway which building line is more particularly described as follows:

For Blocks Twenty-three (23) and Twenty-two (22), respectively, of District Lot Three Hundred and Two (302), lying between the easterly limit of Cambie Street and the westerly limit of Alberta Street, the building line is the straight line joining the survey monument situate approximately 10 feet northerly and 7 feet westerly from the southwest corner of the aforesaid Block Twenty-three (23) with the survey monument situate approximately 11 feet northerly and 7 feet westerly from the southwest corner of the adjacent Block Twenty-one (21) of District Lot Three Hundred and Two (302). In Block Twenty-one (21) of District Lot Three Hundred and Two (302) lying between the easterly limit of Alberta Street and the westerly limit of Columbia Street, the building line is the straight line joining the said survey monument, situate approximately 11 feet northerly and 7 feet westerly from the southwest corner of the said Block Twenty-one (21), with the survey monument situate approximately 9 feet northerly and 7 feet easterly from the southeast corner of the said Block Twenty-one (21).

For Blocks Forty-eight (48), Forty-nine (49) and Fifty (50), respectively, of District Lot Two Hundred "A" (200A), lying between the easterly limit of Columbia Street and the westerly limit of Quebec Street, the building line is the straight line joining the aforesaid survey monument situate approximately 9 feet northerly and 7 feet easterly from the southeast corner of Block Twenty-one (21) of District Lot Three Hundred and Two (302) with the survey monument situate approximately 9 feet northerly and 7 feet easterly from the southeast corner of the said Block Fifty (50). On and after the passing of this by-law it will be unlawful for any person either as owner or contractor to erect or cause to be erected any building or part of a building on any of the above described blocks south of the said building line hereby established.

Broadway, south side, from Cambie Street to Quebec Street

A building line on the southerly side of Broadway which building line is more particularly described as follows:

For Block Three Hundred and Six "A" (306A) and Block "L", respectively, of District Lot Five Hundred and Twenty-six (526) and for Lot One (1), Block Twenty-four (24), District Lot Three Hundred and Two (302) lying between the easterly limit of Cambie Street and the westerly limit of Alberta Street, the building line is that line following easterly from Cambie Street along the northerly boundary of the said blocks, until the said boundary is intersected by a line drawn parallel to and at a distance of 86 feet, measured southerly from and at right angles to the corresponding building line hereinbefore described for the northerly side of that portion of Broadway adjacent to Blocks Twenty-three (23) and Twenty-two (22), respectively, of District Lot Three Hundred and Two (302); thence following easterly along the said parallel line to the westerly limit of Alberta Street.

For the portion of Block Twenty-four (24) of District Lot Three Hundred and Two (302) lying between the easterly limit of Alberta Street and the westerly limit of Columbia Street, the building line is a line

drawn parallel to and at a distance of 86 feet measured southerly from and at right angles to the corresponding building line hereinbefore described for the northerly side of that portion of Broadway adjacent to Block Twenty-one (21) of District Lot Two Hundred "A" (200A). For Blocks Twenty-five (25), Twenty-six (26) and Twenty-seven (27), respectively, of District Lot Three Hundred and Two (302) lying between the easterly limit of Columbia Street and the westerly limit of Quebec Street, the building line is a line drawn parallel to and at a distance southerly of 86 feet measured from and at right angles to the corresponding building line hereinbefore described for the northerly side of that portion of Broadway, adjacent to Blocks Forty-eight (48) and Forty-nine (49) and Fifty (50), respectively, of District Lot Two Hundred "A" (200A).

On and after the passing of this by-law it will be unlawful for any person either as owner or contractor to erect or cause to be erected any building or part of a building on any of the above described blocks north of the said building line hereby established. All the provisions of the preceding section hereof will also apply to and include buildings for the erection of which permits have already been applied for or granted, but the erection of or work on which has not been commenced at the date of the passing of this by-law.

Building lines established by this by-law are shown and indicated by lines coloured red upon the plan marginally numbered W 105 for purposes of identification, which plan is attached hereto and is declared to form an integral part of this by-law.

Survey monuments referred to in sections 1 and 3 of this by-law and indicated by notations and symbols upon the plan as properly established by survey upon the ground, will govern the precise location of the building lines hereby established, any conflict of dimensions notwithstanding.

Broadway, north side, from Main Street to Scotia Street

A building line on the northerly side of Broadway which is more particularly described as follows:

For Block Fifty-two (52), District Lot Two Hundred "A" (200A), a straight line from a point in the easterly limit of Main Street 8 feet northerly from the northerly limit of Broadway to the westerly limit of Kingsway at a point 4.5 feet northerly from the northerly limit of Broadway. For Block Fifty-three (53), District Lot Two Hundred "A" (200A) a straight line drawn parallel to and 10 feet perpendicular distant northerly from the northerly limit of Broadway and the productions thereof between the easterly limit of Kingsway and the westerly limit of Scotia Street.

On and after the passing of this by-law it will be unlawful for any person either as owner or contractor to erect or cause to be erected any building or part of a building on any of the above-described blocks north of the said building line hereby established. All the provisions of the preceding section hereof will also apply to and include buildings for the erection of which permits have already been applied for or granted, but the erection of or work on which has not been commenced at the date of the passing of this by-law.

Building lines established by this by-law are shown and indicated by lines coloured red upon the plan marginally numbered LF 8131 for purposes of identification, which plan is attached hereto and is declared to form an integral part of this by-law."

Burrard Street, east side from the lane south of Broadway to the north side of 16th Avenue (see also Part I of this schedule)

A building line on the east side of Burrard Street from the lane south of Broadway to the north side of 16th Avenue, which building line is more particularly described as follows:

Commencing at a point on the northerly boundary of Lot 20, Block 348, District Lot 526, Plan 1949, which point is situated 7 feet perpendicularly distant easterly from the westerly boundary of the said lot; thence southerly in a straight line to a point on the southerly boundary of Lot 20, Block 468, District Lot 526, Plan 3557, which point is situated 7 feet perpendicularly distant easterly from the westerly boundary of the said Lot 20, Block 468, District Lot 526.

Burrard Street, west side, from the lane south of Broadway to the north side of 16th Avenue (see also Part I of this schedule)

A building line on the west side of Burrard Street from the lane south of Broadway to the north side of 16th Avenue which building line is more particularly described as follows:

Commencing at a point on the northerly boundary of Lot 11, Block 347, District Lot 526, Plan 1949, which point is situated 80 feet perpendicularly distant westerly from the building line hereinbefore described for the east side of Burrard Street; thence southerly and parallel to the said building line for the east side of Burrard Street, to the southerly boundary of Lot 11, Block 467, District Lot 526, Plan 3557.

Cambie Street, east side, from 5th Avenue to 7th Avenue

A building line on the easterly side of Cambie Street which building line is more particularly described as follows:

Commencing at a point one (1) foot east of the northwesterly corner of Lot 1, Block 12, District Lot 302, Plan 5832, the same being the southeasterly corner of 5th Avenue; thence southerly in a straight line to a point in the northerly limit of 6th Avenue 10 feet easterly from the southwesterly corner of Lot 16 of said Block 12; thence southerly in a straight line to a point in the northerly limit of 7th Avenue 10 feet easterly from the southwesterly limit of Lot B, Block 17, of said District Lot 302.

Cambie Street west side, south of 8th Avenue

A line joining a point in the northerly limit of Lot 10, Block 340, D.L. 526, 10 feet west of the northeast corner of said Lot 10 to a point in the southerly limit of Lot 11, Block 340, D.L. 526, 10 feet west of the southeast corner of Lot 11.

Cambie Street, east side, from Broadway to 15th Avenue

A building line on the easterly side of Cambie Street which building line is more particularly described as follows:

Commencing at a point in the southerly limit of Broadway 10 feet easterly from the northwesterly corner of Lot 1, Block 360A, District Lot 526, Plan 1277; thence southerly in a line drawn parallel to and 10 feet perpendicularly distant easterly from the easterly limit of Cambie Street to the northerly limit of 15th Avenue.

Cambie Street, west side, from Broadway to 16th Avenue

A building line on the westerly side of Cambie Street which building line is more particularly described as follows:

Commencing at a point in the southerly limit of Broadway 10 feet westerly from the northeasterly corner of Lot 11, Block 360, District Lot 526, Plan 590; thence southerly in a line drawn parallel to and 10 feet perpendicularly distant westerly from the westerly limit of Cambie Street to the northerly limit of 16th Avenue.

Cambie Street, east side, from 15th Avenue to 17th Avenue (See also Part I of this Scshedule)

A building line on the east side of Cambie Street extending from the southerly limit of 15th Avenue to the northerly limit of 17th Avenue, which building line is more particularly described as follows:

Commencing at a point in the southerly boundary of Lot 9, Block 501, D.L. 526 distant 10 feet east of the southwest corner of said Lot 9; thence northerly in a straight line to a point in the northerly boundary of Lot 1, Block 501, D.L. 526 distant 10 feet east of the northwest corner of said Lot 1; thence continuing northerly in the most immediately preceding described course to a point in the southerly boundary of Lot 16 except the north 50 feet, Block E, D.L. 526; thence northerly in a straight line to a point in the northerly boundary of the north 50 feet of Lot 16, Block E, D.L. 526 distant 10 feet east of the northwest corner of the said north 50 feet of Lot 16; thence northerly in a straight line to a point in the northerly boundary of Lot 1, Block E, D.L. 526 distant 10 feet east of the northwest corner of said Lot 1.

Cambie Street, east side, from 17th Avenue to King Edward Avenue

A building line on the easterly side of Cambie Street which building line is more particularly described as follows:

A line drawn parallel to and 100 feet perpendicularly distant easterly from the established building line for the west side of Cambie Street and extending from the southerly limit of 17th Avenue to the northerly limit of King Edward Avenue.

Cambie Street, west side, from south side of 71st Avenue to north side of Kent Avenue North

A building line on the westerly side of Cambie Street which building line is more particularly described as follows:

A line drawn parallel to and 33 feet perpendicularly distant westerly from the easterly limit of Lots A and B, Block 6, north of right-of-way, District Lot 311, and extending from the northerly limit of said Lot B to the southerly limit of said Lot A.

East side Clarendon Street and Elliott Street from a point opposite the lane south of 38th Avenue to the north side of 54th Avenue

A line drawn parallel to and 86 feet perpendicularly distant easterly on the tangent portions and concentric with and 86 feet radial distant easterly on the curve portions, from the building line described for the west side of Clarendon and Elliott Streets. Extending from a point in the easterly production of the southerly limit of the lane south of 38th Avenue to the northerly limit of 54th Avenue.

West side Clarendon Street and Elliott Street from the lane south of 38th Avenue to the north side of 54th Avenue

Commencing at a point in the southerly limit of the lane south of 38th Avenue 10 feet perpendicularly distant westerly from the easterly limit of Lot 16, Block 11, District Lot 394.

Thence southerly in a straight line to a point in the east 34 feet of Lot 12C, Block 14, District Lot 394, which point is 10 feet perpendicularly distant westerly from the westerly limit of the said east 34 feet of Lot 12C, 250 feet northerly from the southerly limit of Amended Lot 11C, Block 14.

Thence southerly 338.18 feet, in the arc of a tangential circular curve to the left, whose radius is 1,586 feet.

Thence southerly 292.36 feet, in the arc of a reverse circular curve to the right, whose radius is 1500 feet, to a point 10 feet perpendicularly distant westerly from the westerly limit of Clarendon Street.

Thence southerly tangential to the ending of the said reverse curve in a straight line to a point 10 feet perpendicularly distant westerly from the westerly limit of Clarendon Street, at a distance of 252.47 feet northerly from the northerly limit of 45th Avenue.

Thence southerly 304.33 feet in the arc of a tangential circular curve, to the left, whose radius is 834.69 feet.

Thence southeasterly in a line tangential to the ending of the previously mentioned curve, 58.52 feet to the beginning of a tangential curve.

Thence southeasterly 296.41 feet, in the arc of a circular curve to the right, whose radius is 748.69 feet, to a point 20 feet perpendicularly distant westerly from the westerly limit of Clarendon Street produced northerly at 46th Avenue.

Thence southerly, in a straight line, tangential to the previously described curve, to a point in the northerly limit of 49th Avenue, 13.23 feet westerly from the westerly limit of Elliott Street.

Thence southerly in a straight line to a point in the southerly limit of 51st Avenue, 10 feet perpendicularly distant westerly from the westerly limit of Elliott Street.

Thence southerly in a straight line to a point in the northerly limit of 54th Avenue, 10 feet perpendicularly distant westerly from the westerly limit of Elliott Street.

Davie Street, north side, from Burrard Street to Jervis Street

A building line commencing at a point on the westerly limit of Burrard Street, distant 7 feet northerly, measured along the said westerly limit from its intersection with the northerly limit of Davie Street; thence westerly in a straight line to a point on the easterly limit of Jervis Street, distant 7 feet northerly measured along the said easterly limit from its intersection with the northerly limit of Davie Street.

Davie Street, south side, from Burrard Street to Jervis Street

A building line commencing at a point on the westerly limit of Burrard Street, distant 7 feet southerly, measured along the said westerly limit from its intersection with the northerly limit of Davie Street; thence westerly in a straight line to a point on the easterly limit of Jervis Street, distant 7 feet southerly measured along the said easterly limit from its intersection with the northerly limit of Davie Street.

Duchess Street, west side, from Kingsway to Ward Street

A building line on the westerly side of Duchess Street which building line is more particularly described as follows:

Commencing at the intersection of a line drawn parallel to and 66 feet perpendicularly distant westerly from the easterly limit of Duchess Street and the northerly limit of Kingsway; thence northerly 486.71 feet following in a line drawn parallel to and 66 feet perpendicularly distant westerly from the easterly limit of Duchess Street; thence northerly in the arc of a tangential curve to the right whose radius is 368.36 feet to intersection with the southerly limit of Ward Street.

Dundas Street, south side, from Semlin Drive to Nanaimo Street

A building line on the southerly side of Dundas Street which building line is more particularly described as follows:

Commencing at a point in the westerly limit of Lot One (1), Block Twenty-six (26), District Lot One Hundred and Eighty-four (184), Plan 178, which point is 14 feet southerly from the northwesterly corner of said Lot One (1); thence easterly in a straight line to intersection with the easterly limit of Lot Eight (8), said Block Twenty-six (26), at a point 14 feet southerly from the northeasterly corner of said Lot Eight (8), thence easterly in a straight line to intersection with the westerly limit of Lot One (1), Block Twenty-four (24), District Lot One Hundred and Eighty-four (184), Plan 178, at a point 14 feet southerly from the northwesterly corner of said Lot One (1); thence easterly in a straight line to intersection with the easterly limit of Lot Eight (8), said Block Twenty-four (24), at a point 7 feet southerly from the northeasterly corner of said Lot Eight (8); thence easterly in a straight line to intersection with the easterly limit of Lot Six (6), Block Twenty-three (23), District Lot One Hundred and Eighty-four (184), Plan 178, at a point 7 feet southerly from the northeasterly corner of said Lot 6.

Dundas Street, north side, from Templeton Drive to Nanaimo Street

A building line on the northerly side of Dundas Street which building line is more particularly described as follows:

A line drawn parallel to and 80 feet perpendicularly distant northerly from the hereinbefore described building line for the south side of Dundas Street extending from the easterly limit of Templeton Drive to the westerly limit of Nanaimo Street.

Dunsmuir Street, south side, from Richards Street to the easterly limit of Dunsmuir Street

Commencing at a point on the easterly limit of Richards Street, distant 10 feet southerly, measured along the said easterly limit from its intersection with the southerly limit of Dunsmuir Street; thence easterly in a straight line to a point on the easterly limit of Hamilton Street, distant 10 feet southerly, measured along the said easterly limit of Hamilton Street from its intersection with the southerly limit of Dunsmuir Street; thence easterly in a straight line to a point on the easterly limit of Beatty Street, distant 10 feet southerly measured along the said easterly limit of Beatty Street from its intersection with the southerly limit of Dunsmuir Street; thence continuing easterly along the production easterly of the last mentioned course to intersection with the easterly limit of the North Portion of Block 49, District Lot 541.

Dunsmuir Street, north side, from Richards Street to the easterly limit of Dunsmuir Street

That line drawn parallel to and 86 feet perpendicularly distant northerly from the corresponding building line hereinbefore described for the southerly side of Dunsmuir Street.

Fir Street, east side, from Broadway to Marpole Avenue

A building line on the east side of Fir Street from the south side of Broadway to the north side of Marpole Avenue, which building line is more particularly described as follows:

Commencing at a point in the northerly boundary of Block 350, District Lot 526, Plan 590, which point is situated 7 feet perpendicularly distant easterly from the westerly boundary of said Block 350, thence southerly in a straight line to a point in the easterly production of the southerly boundary of Lot 10, Block 349, District Lot 526, Plan 590, which said point is situated 7 feet perpendicularly distant easterly from the westerly boundary of said Block 350,

District Lot 526, Plan 590; thence southerly in a straight line to a point in the northerly boundary of Lot 1, Block 490, District Lot 526, Plan 4502, which said point is situated 7 feet perpendicularly distant easterly from the westerly boundary of said Lot 1, Block 490, District Lot 526; thence southerly parallel to and 7 feet perpendicularly distant easterly from the westerly boundary of said Lot 1, Block 490, to a point in the southerly boundary of said Lot 1, Block 490; thence southerly to a point in the northerly boundary of Lot 10 in the said Block 490, which point is situated 7 feet perpendicularly distant easterly from the westerly boundary of said Lot 10; thence southerly and southeasterly 7 feet perpendicularly distant northeasterly from the westerly boundary of said Lot 10, to a point in the easterly boundary of said Lot 10, thence southerly distant northeasterly from the southerly boundary and the southeasterly production thereof of Lot 9 of said Block 490 to Marpole Avenue.

Georgia Street, south side, from Chilco Street to Bidwell Street

A building line on the southerly side of Georgia Street which building line is more particularly described as follows:

Commencing at the intersection of the northwesterly limit of Lot 13, Block 65, District Lot 185, Plan 92, and a line drawn parallel to and 11.5 feet perpendicularly distant southwesterly from the northeasterly limit of Lots 1 to 13, Block 65 and Lots 8 to 14, Block 55, District Lot 185, Plan 92; thence southeasterly following in the said line drawn parallel to the northeasterly limit of Lots 1 to 13, said Block 65, and Lots 8 to 14, said Block 55, to intersection with a line drawn parallel to and 30 feet perpendicularly distant northwesterly from the southeasterly limit of Lot 8, said Block 55; thence southerly in a straight line to a point in the southeasterly limit of Lot 8, said Block 55, 51.5 feet southwesterly from the most easterly corner of said Lot 8.

Georgia Street, south side, from Bidwell Street to Cardero Street

A building line on the southerly side of Georgia Street which building line is more particularly described as follows:

Commencing at a point in the northwesterly limit of Lot 7, Block 55, District Lot 185, Plan 92, 11.5 feet southwesterly from the most northerly corner of said Lot 7; thence southeasterly in a straight line to a point in the southeasterly limit of Lot A, Block 55, District Lot 185, Plan 6706, 11.5 feet southwesterly from the most easterly corner of said Lot A.

Hastings Street, north side, from Cassiar Street to Boundary Road

A building line on the northerly side of Hastings Street which building line is more particularly described as follows:

Commencing at a point in the easterly limit of Lot A of Block 46, T.H.S.L., Plan 17717, 1.2 m northerly from the southerly limit of said Lot A; thence westerly, in a straight line to intersection with the westerly limit of Lot A of Block 46, T.H.S.L., Plan EPP27624, at a point 0.59 m northerly from the southerly limit of said Lot A; commencing again at a point in the easterly limit of Lot A (BN199299) of Block 47, T.H.S.L., Plan 3419, 1.2 m northerly from the southerly limit of said Lot A; thence westerly, in a straight line to intersection with the westerly limit of Lot B of Block 47, T.H.S.L., Plan 18237, 1.2 m northerly from the southerly limit of said Lot B; thence southerly along said westerly limit of Lot B to a point 1.2 m northerly from the southerly limit of Lot A of Block 47, T.H.S.L. Plan 18237; thence westerly, in a straight line to intersection with the westerly limit of Lot 24 of Block 47, T.H.S.L., Plan 4160, 1.2 m northerly from the southerly limit of said Lot 24; commencing again at a point in the easterly limit of Lot 12, south half of Block 48, T.H.S.L., Plan 363, 1.2 m northerly from the southerly limit of said Lot 12; thence westerly in a straight line, parallel to the southerly limit of the south half of Block 48, Plan 363 to intersection with the southwesterly limit of Lot A of the south half of Block 48, T.H.S.L., Plan 22411.

Hemlock Street, west side, from 5th Avenue to 15th Avenue

A building line on the west side of Hemlock Street from the south side of 5th Avenue to the north side of 15th Avenue, which building line is more particularly described as follows:

Commencing at a point in the northerly boundary of Lot 17, Block 271, District Lot 526, Plan 590, which said point is situated 7 feet perpendicularly distant westerly from the easterly boundary of said Lot 17; thence southerly in a straight line to a point in the southerly boundary of Lot 19, Block 351,

District Lot 526, Plan 590, which said point is situated 7 feet perpendicularly distant westerly from the easterly boundary of said Lot 19; thence southerly in a straight line to a point in the southerly boundary of Lot 19, Block 351, District Lot 526, Plan 590, which said point is situated 7 feet perpendicularly distant westerly from the easterly boundary of said Lot 19; thence southerly in a straight line to a point in the southerly boundary of Lot B of Lots 17 and 18, Block 451, District Lot 526, Plan 4970, which said point is situated 7 feet perpendicularly distant westerly from the easterly boundary of said Lot B.

Hemlock Street, east side from 5th Avenue to Broadway

A building line on the east side of Hemlock Street from the easterly production of the northerly boundary of Block 271, District Lot 526, Plan 590, to the northerly side of Broadway, which building line is more particularly described as follows:

That line drawn parallel to and 80 feet perpendicularly distant easterly from the corresponding building line hereinbefore described for the west side of Hemlock Street.

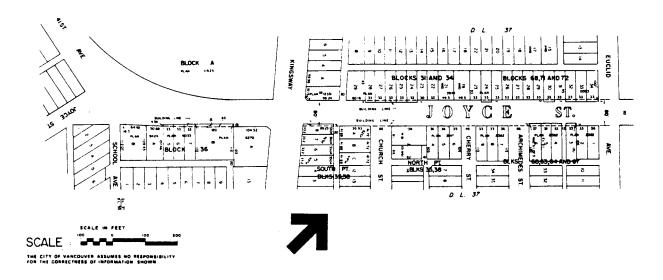
Joyce Street between Euclid Street and 41st Avenue [See also Part I of this schedule]

A building line on the east and west sides of Joyce Street is hereby established in accordance with the plan shown below:

Plan Showing Building Line on Joyce Street.

West Side: Euclid Avenue to Kingsway


East Side: Euclid Avenue to School Avenue



Kent Avenue North from Crompton Street to Kerr Street

A building line on Kent Avenue North which building line is more particularly described as follows:

A line drawn parallel to and 33 feet perpendicularly distant northerly on the tangent portions and concentric with and 33 feet radially distant northerly on the curve portions from the northerly limit of



the Vancouver and Lulu Island Railway Right-of-Way as shown on Explanatory Plans 5814, 5811, and Plan accompanying application under title 362883L; extending from the easterly limit of Crompton Street to the westerly limit of Kerr Street.

Kent Avenue South from Ash Street to Boundary Road

A building line on Kent Avenue South which building line is more particularly described as follows:

A line drawn parallel to and 33 feet perpendicularly distant southerly on the tangent portions and concentric with and 33 feet radially distant southerly on the curve portions, from the southerly limit of the Vancouver and Lulu Island Railway Right-of-Way as shown on Explanatory Plans 5387, 5314, 5508, 5814, 5811, and Plans accompanying application under titles 362883L and 362776L; extending from the easterly limit of Ash Street to the westerly limit of Boundary Road, save and except that portion lying between the easterly limit of Lot A, Blocks V and W, District Lot 327, Plan 18761, and the westerly limit of Block V in Highway Plan H116, District Lot 327, Plan 3402, and also save and except that portion of Kent Avenue South lying between Kerr Street and Kinross Street.

Knight Street, west side, from the southerly limit of 15th Avenue to the northerly limit of 61st Avenue

A building line on the west side of Knight Street extending from the southerly limit of 15th Avenue to the northerly limit of 61st Avenue, which building line is more particularly described as follows:

Commencing at a point on the southerly limit of 15th Avenue, the said point being the intersection of a line drawn parallel to and 7 feet perpendicularly distant westerly from the westerly limit of Knight Street with the said southerly limit of 15th Avenue; thence southerly in a straight line to a point on the northerly limit of 20th Avenue, 7 feet perpendicularly distant westerly from the westerly limit of Knight Street; thence southerly in a straight line to a point on the northerly limit of Kingsway 7 feet perpendicularly distant westerly from the westerly limit of Knight Street; thence southerly in a straight line to a point on the northerly limit of 23rd Avenue, distant 6.30 feet westerly, measured along the said northerly limit from its intersection with the westerly limit of Knight Street; thence southerly in a straight line to a point on the northerly limit of King Edward Avenue, distant 5.01 feet westerly, measured along the said northerly limit from its intersection with the westerly limit of Knight Street; thence southerly in a straight line to a point on the southerly limit of King Edward Avenue, distant 5.18 feet westerly measured along the said southerly limit from its intersection with the westerly limit of Knight Street; thence southerly in a straight line to the northeasterly corner of Lot 27, Block 2, of Block 18, District Lots 391 and 392; amended Plan 1368; thence southerly in a straight line to a point on the northerly limit of 29th Avenue, 7 feet perpendicularly distant westerly from the westerly limit of Knight Street; thence southerly in a straight line to the intersection of the southerly limit of 29th Avenue with the westerly limit of Knight Street; amended Plan 2534; thence southerly in a straight line to a point on the northerly limit of 33rd Avenue 7 feet perpendicularly distant westerly from the westerly limit of Knight Street;

Commencing again at the northeasterly corner of Lot 15, Block 6, District Lot 700; amended Plan 1522; thence southerly in a straight line parallel to and 7 feet perpendicularly distant westerly from the westerly limit of Knight Street, to the southerly boundary of District Lot 700; thence southerly in a straight line to a point on the northerly limit of 41st Avenue, 7 feet perpendicularly distant westerly from the westerly limit of Knight Street:

Commencing again at the intersection of the southerly limit of 49th Avenue with the westerly limit of Knight Street; amended Plan 1645; thence southerly in a straight line to the intersection of the northerly limit of 51st Avenue with the westerly limit of Knight Street; amended Plan 1645; thence southerly in a straight line to the intersection of the northerly limit of 54th Avenue with the westerly limit of Knight Street; amended Plan 1645;

Commencing again at the northeasterly corner of Lot 62, Blocks 29, 30 and 31, District Lot 200; Explanatory Plan 3945; thence southerly in a straight line to the intersection of the northerly limit of 57th Avenue with the westerly limit of Knight Street; amended Plan 1770; thence southerly in a straight line to the intersection of the northerly limit of 59th Avenue with the westerly limit of Knight Street; Plan 7942; thence southerly in a straight line to the intersection of the northerly limit of 61st Avenue with the westerly limit of Knight Street; amended Plan 3155.

Knight Street, east side, from the southerly limit of 15th Avenue to the northerly limit of 61st Avenue

A building line on the east side of Knight Street extending from the southerly limit of 15th Avenue to the northerly limit of 61st Avenue, which building line is more particularly described as follows:

That line drawn parallel to and 80 feet perpendicularly distant easterly from the corresponding building lines hereinbefore described for the westerly side of Knight Street.

Nelson Street, north side, between Cambie Street and Beatty Street

A building line on the northeasterly side of Nelson Street southeasterly from Cambie Street, which building line is more particularly described as follows:

Commencing at a point in the northwesterly limit of Parcel "H" (Reference Plan 2152), District Lots 541 and 5603, Plan 6108, 10.94 m northeasterly from the most westerly corner of said Parcel "H", said point being a point of tangency;

Thence southerly and easterly following in the arc of a 7 m radius, circular curve to the left 11 m;

Thence southeasterly, 36.458 m more or less to a point in the southeasterly limit of said Parcel "H", 4.077 m northeasterly from the most southerly corner of said Parcel "H".

Oak Street, west side, south from Laurier Avenue

A building line on the westerly side of Oak Street which building line is more particularly described as follows:

Commencing at a point in the southerly limit of Lot 4A, Block 73, District Lot 526, Plan 4502, 3.048 m westerly from the southeasterly corner of said Lot 4A; thence northerly in a straight line to intersection with a line drawn parallel to and 1.83 m perpendicularly distant westerly from the easterly limit of said Lot 4A at a point 19.57 m northerly from the southerly limit of said Lot 4A; thence northerly following in the said parallel line to intersection with the northerly limit of said Lot 4A.

Pacific Street, north side, between Howe Street and Thurlow Street

A building line on the north side of Pacific Street which building line is more particularly described as follows:

Commencing at a point in the northerly limit of Pacific Street 60.1 feet distant west from the westerly limit of Howe Street; thence westerly in a straight line to a point 12 feet perpendicularly distant north of the northerly limit of Pacific Street and 47 feet perpendicularly distant east of the easterly limit of Hornby Street; thence westerly in a straight line to a point in the easterly limit of Hornby Street 12 feet perpendicularly distant north of the northerly limit of Pacific Street; commencing again at a point in the westerly limit of Burrard Street 18.05 feet northerly of the northerly limit of Pacific Street; thence westerly in a straight line to the southwesterly corner of the west one-half of Lot 16, Block 13, District Lot 185, Plan 92.

Pender Street, north side from Cardero Street to Burrard Street

A building line on the northerly side of that portion of Pender Street extending from the intersection of Pender Street with Georgia Street, at or near Cardero Street, to Burrard Street, which building line is more particularly described as follows:

Commencing at a point on the northerly limit of Georgia Street 39.93 feet distant easterly, measured along the said northerly limit from intersection of the same with the easterly limit of Cardero Street; thence easterly in a straight line to a point situate 7 feet perpendicularly distant northerly from the northerly limit of Pender Street measured from the intersection of the said northerly limit of Pender Street with the westerly limit of Thurlow Street; thence easterly in a straight line to a point on the westerly boundary of Lot 18, Block 1, D.L. 185, Group 1, New Westminster District, situate 7 feet perpendicularly distant northerly from the adjacent northerly limit of Pender Street; thence easterly in a straight line to the southeasterly corner of the said Lot 18, which corner is situated on the northerly limit of Pender Street; thence easterly following the northerly limit of Pender Street to its intersection with the westerly limit of Burrard Street.

Pender Street, south side, from Burrard Street to Nicola Street

A building line on the southerly side of that portion of Pender Street extending from the westerly limit of Burrard Street to the easterly limit of Nicola Street, which building line is more particularly described as follows:

Commencing at a point on the westerly limit of Burrard Street, distant 10 feet southerly measured along the said westerly limit from its intersection with the southerly limit of Pender Street; thence westerly along a line parallel to the said southerly limit to a point distant 78.61 feet, measured westerly along the said line from its intersection with the said westerly limit of Burrard Street; thence westerly in the arc of a tangential curve to the left of radius 235.26 feet to a point tangential with a line drawn parallel to and 80 feet perpendicularly distant southerly from the corresponding building line hereinbefore described for that section of the northerly side of Pender Street lying between Thurlow Street and the westerly boundary of Lot 18, Block 1, District Lot 185, Group 1, New Westminster District; thence westerly parallel to and 80 feet perpendicularly distant southerly from the corresponding building line hereinbefore described for the northerly side of Pender Street to the easterly limit of Nicola Street, except that portion lying between the easterly and westerly limits of PID: 026-628-295, Lot A, Block 30, District Lot 185, Group 1, New Westminster District, Plan BCP22818.

Powell Street, south side, from Campbell Avenue to Semlin Drive

A building line on the south side of Powell Street extending from the easterly limit of Campbell Avenue to the westerly limit of Semlin Drive, which building line is more particularly described as follows:

Commencing at a point in the westerly limit of Lot 1, Block 49, District Lot 181, 28.97 feet southerly from the northwesterly corner of said Lot 1; thence easterly in a straight line to the intersection of a line drawn 41 feet perpendicularly distant southerly from a point in the northerly limit of Lot 8, Block 49, District Lot 181, 10.59 feet westerly from the northeasterly corner of said Lot 8; thence easterly in a straight line drawn parallel to the southerly limit of Powell Street to a point 10.20 feet easterly from the easterly limit of Lot 20, except the north 7 feet now a road, Block 49, District Lot 181; thence northeasterly in a straight line to a point 10 feet westerly in said straight line from a point in the easterly limit of Lot 8, except portion included in Reference Plan 4641, now a road, Block 48, District Lot 181, 18.56 feet southerly from the northerly limit of said portion of Lot 8; thence southeasterly in a straight line to a point in the easterly limit of said portion of Lot 8 at a point 28.56 feet southerly from the northerly limit of said portion of Lot 8; commencing again at a point in the westerly limit of Lot 17, Block 2, Subdivision K, District Lot 182, 45.83 feet southerly from the northwesterly corner of said Lot 17; thence northeasterly in a straight line to the northeasterly corner of Lot 27 except the north 7 feet now a road, Block 2, Subdivision A, District Lot 182; thence easterly in a straight line to the northeasterly corner of Lot A, Block 3, Subdivision A, District Lot 182; thence easterly in a straight line to a point 36.8 feet easterly from the westerly limit of Lot 33, Block 5, Subdivision B, District Lot 182, measured in a line drawn parallel to and 7 feet perpendicularly distant southerly from the northerly limit of said Lot 33; thence easterly in a straight line passing through the northeasterly corner of Lot 5, Block 3, Subdivision C, District Lot 183 to a point 80 feet perpendicularly distant southerly from the southerly limit of Block 18, Subdivision D and East ½ of C, District Lot 183, said point being in the perpendicular to the said southerly limit of Block 18 through the southwesterly corner of said Block 18; thence easterly in a straight line to intersection of the westerly limit of Commercial Drive with a line drawn parallel to and 7 feet perpendicularly distant southerly from the northerly limit of Lot 13 except the north 7 feet. Block 17, Subdivision D, District Lot 183, thence easterly in a straight line to intersection of the westerly limit of Salsbury Drive with a line drawn parallel to and 7 feet perpendicularly distant southerly from the northerly limit of Lot 11 except the north 7 feet, Block 2, Subdivision D, District Lot 183; thence easterly in a straight line to intersection of the easterly limit of Salsbury Drive with a line drawn parallel to and 7 feet perpendicularly distant southerly from the northerly limit of Lot 1 except the north 7 feet, Block 2, Subdivision E, District Lot 183; thence easterly in a straight line to intersection of the westerly limit of Victoria Drive with a line drawn parallel to and 7 feet perpendicularly distant southerly from the northerly limit of Lot B of Lots 10 to 13, Block 2, Subdivision E, District Lot 183; thence easterly in a straight line to intersection of the easterly limit of Victoria Drive with a line drawn parallel to and 14 feet perpendicularly distant southerly from the northerly limit of Lot 1, Block 27, District Lot 184; thence easterly in a straight line to the northeasterly corner of Lot 8 except the north 14 feet, Block 27, District Lot 184.

Powell Street, north side, from Glen Drive to Woodland Drive

A building line on the northerly side of Powell Street extending from the westerly limit of Glen Drive to the westerly limit of Woodland Drive, which building line is more particularly described as follows:

Commencing at the intersection of the northerly limit of Powell Street with the northerly production of the westerly limit of Glen Drive; thence easterly in a straight line following in the southerly limit of the C.P.R. Right-of-Way to intersection with the westerly production of a line drawn parallel to and 7 feet perpendicularly distant northerly from the southerly limit of Lots 28 to 32, Block 2, Subdivision A, District Lot 182; thence easterly in a straight line following in the westerly production of the line drawn parallel to and 7 feet perpendicularly distant northerly from the southerly limit of Lots 28 to 32, Block 2, Subdivision A, District Lot 182 to intersection with the easterly limit of Lot 28, Block 2, Subdivision A, District Lot 182; thence easterly following in that line drawn parallel to and 80 feet perpendicularly distant northerly from the building line hereinbefore described for the southerly side of Powell Street.

Robson Street, north side, from Burrard Street to Cambie Street

A building line commencing at a point on the easterly limit of Burrard Street, distant 7 feet northerly, measured along the said easterly limit from its intersection with the northerly limit of Robson Street; thence easterly in a straight line to a point on the easterly limit of Granville Street, distant 7 feet northerly, measured along the said easterly limit of Granville Street from its intersection with the northerly limit of Robson Street; thence easterly in a straight line to a point on the westerly limit of Hamilton Street, distant 7 feet northerly, measured along the said westerly limit of Hamilton Street, from its intersection with the northerly limit of Robson Street, thence continuing easterly along the production easterly of the last mentioned course to intersection with the easterly limit of Hamilton Street, thence easterly in a straight line to the point of intersection of the westerly limit of Cambie Street with the northerly limit of Robson Street.

Robson Street, south side, from Burrard Street to Cambie Street

A building line on the southerly side of that portion of Robson Street extending from the easterly limit of Burrard Street to the westerly limit of Cambie Street, which building line is more particularly described as being drawn parallel to and 80 feet perpendicularly distant southerly from the corresponding building line hereinbefore described for the northerly side of Robson Street.

Robson Street, north side, from Burrard Street to Jervis Street

A building line commencing at a point on the westerly limit of Burrard Street, distant 7 feet northerly, measured along the said westerly limit from its intersection with the northerly limit of Robson Street; thence westerly in a straight line to a point on the easterly limit of Jervis Street, distant 7 feet northerly measured along the said easterly limit from its intersection with the northerly limit of Robson Street.

Robson Street, south side, from Burrard Street to Jervis Street

A building line on the southerly side of that portion of Robson Street extending from the westerly limit of Burrard Street to the easterly limit of Jervis Street, which building line is more particularly described as being drawn parallel to and 80 feet perpendicularly distant southerly from the corresponding building line hereinbefore described for the northerly side of Robson Street.

Robson Street, north side, from Jervis Street to Denman Street

A building line commencing at a point on the westerly limit of Jervis Street, distant 7 feet northerly, measured along the said westerly limit from its intersection with the northerly limit of Robson Street; thence

westerly in a straight line to a point on the easterly limit of Cardero Street, distant 7 feet northerly, measured along the said easterly limit from its intersection with the northerly limit of Robson Street; thence westerly to a point on the westerly limit of Cardero Street, distant 7 feet northerly, measured along the said westerly limit from its intersection with the northerly limit of Robson Street; thence westerly in a straight line to a point on the easterly limit of Denman Street, distant 7 feet northerly, measured along the said easterly limit from its intersection with the northerly limit of Robson Street.

Robson Street, south side, from Jervis Street to Denman Street

A building line on the southerly side of that portion of Robson Street extending from the westerly limit of Jervis Street to the easterly limit of Denman Street, which building line is more particularly described as being drawn parallel to and 80 feet perpendicularly distant southerly from the corresponding building line hereinbefore described for the northerly side of Robson Street.

6th Avenue, north side, from Clark Drive to Glen Drive

A building line on the northerly side of 6th Avenue which building line is more particularly described as follows:

Commencing at the intersection of the westerly limit of Clark Drive and a line drawn parallel to and 99 feet perpendicularly distant northerly from the southerly limit of 6th Avenue; thence westerly in a straight line drawn parallel to and 99 feet perpendicularly distant northerly from the southerly limit of 6th Avenue to a point 317.9 feet westerly limit of Keith Drive; thence westerly in the arc of a tangential curve to the right whose radius is 951 feet to intersection with the easterly limit of Glen Drive.

37th Avenue, north side, from Fraser Street to Inverness Street

A building line on the northerly side of 37th Avenue which building line is more particularly described as follows:

Commencing at a point on the easterly side of Fraser Street 17 feet northerly from the southwesterly corner of Lot 18, Block 2, District Lots 668 to 670, Plan 1209; thence easterly in a line drawn parallel to and 17 feet perpendicularly distant northerly from the northerly limit of 37th Avenue to the westerly limit of Inverness Street.

39th Avenue, north side, from Yew Street easterly

A building line on the north side of 39th Avenue from Yew Street easterly, which building line is more particularly described as follows:

A line drawn parallel to and 18 feet perpendicularly distant northerly from the southerly limit of Lot 1, south portion of Block 8, Block 17, District Lot 526, extending from the westerly limit to the easterly limit of said Lot 1.

41st Avenue, south side, from Marine Drive to Wales Street

A building line commencing at the westerly end of the tangential portion of the southerly limit of 41st Avenue, at or near Marine Drive, S.W.; thence easterly in a straight line to a point on the westerly limit of Dunbar Street, 17 feet perpendicularly distant, southerly from the southerly limit of 41st Avenue; thence easterly in a straight line to a point on the westerly limit of Collingwood Street, 17 feet perpendicularly distant southerly from the southerly limit of 41st Avenue; thence easterly in a straight line to a point on the easterly limit of Blenheim Street, 17 feet perpendicularly distant southerly from the southerly limit of 41st Avenue; thence easterly in a straight line to a point on the easterly limit of Trafalgar Street, produced southerly, 17 feet perpendicularly distant southerly from the southerly limit of 41st Avenue; thence easterly in a straight line to a point on the easterly limit of Vine Street, 17 feet perpendicularly distant southerly from the southerly limit of 41st Avenue; thence easterly in a straight line to a point on the westerly limit of West Boulevard, 17 feet perpendicularly distant southerly from the southerly limit of 41st Avenue; thence easterly in a straight line to a point on the easterly limit of East Bouleyard. 10 feet perpendicularly distant southerly from the southerly limit of 41st Avenue; thence easterly in a straight line to a point on the easterly limit of Angus Drive, 10 feet perpendicularly distant southerly from the southerly limit of 41st Avenue; thence easterly in a straight line to a point on the westerly limit of Granville Street. 10 feet perpendicularly distant southerly from the southerly limit of 41st Avenue; thence easterly in a straight line to a point on the easterly limit of Granville Street, 10 feet perpendicularly distant southerly from the southerly limit of 41st Avenue: thence easterly in a straight line to a point on the westerly limit of Hudson Street, 10 feet perpendicularly distant southerly from the southerly limit of 41st Avenue; thence easterly in a straight line to the intersection of the easterly limit of Selkirk Street with the southerly limit of 41st Avenue; thence easterly in a straight line to the intersection of the westerly limit of Cambie Street with the southerly limit of 41st Avenue; thence easterly in a straight line to the intersection of the easterly limit of Cambie Street with the southerly limit of 41st Avenue: thence easterly in a straight line to the intersection of the westerly limit of Columbia Street with the southerly limit of 41st Avenue; thence easterly in a straight line to the intersection of the easterly limit of Ontario Street with the southerly limit of 41st Avenue; thence easterly in a straight line to a point on the westerly limit of Main Street 17 feet perpendicularly distant southerly from the southerly limit of 41st Avenue; thence easterly in a straight line to the intersection of the easterly limit of Main Street with the southerly limit of 41st Avenue; thence easterly in a straight line to a point on the easterly limit of Prince Edward Street, 17 feet perpendicularly distant southerly from the southerly limit of 41st Avenue; thence easterly in a straight line to a point on the easterly limit of Fraser Street, 17 feet perpendicularly distant southerly from the southerly limit of 41st Avenue; thence easterly in a straight line to a point on the westerly limit of Ross Street, 17 feet perpendicularly distant southerly from the southerly limit of 41st Avenue; thence easterly in a straight line to the intersection of the westerly limit of Inverness Street with the southerly limit of 41st Avenue; thence easterly in a straight line to the intersection of the westerly limit of Fleming Street with the southerly limit of 41st Avenue: thence easterly in a straight line to a point on the westerly limit of Commercial Drive, 17 feet perpendicularly distant southerly from the southerly limit of 41st Avenue; thence easterly in a straight line to a point on the westerly limit of Beatrice Street, 17 feet perpendicularly distant southerly from the southerly limit of 41st Avenue; commencing again at a point on the easterly boundary of Lot 11, North Half, West 20 acres, D.L. 719, which point is 17 feet perpendicularly distant southerly from the southerly limit of 41st Avenue; thence easterly in a straight line to a point on the easterly limit of Gladstone Street, 17 feet perpendicularly distant southerly from the southerly limit of 41st Avenue; thence easterly in a straight line to the intersection of the westerly limit of Clarendon Street with the southerly limit of 41st Avenue; thence easterly in a straight line to a point on the westerly limit of Wales Street, 17 feet perpendicularly distant southerly from the southerly limit of 41st Avenue.

41st Avenue, north side, from Marine Drive to Wales Street

That line drawn parallel to and 100 feet perpendicularly distant northerly from the corresponding building line hereinbefore described for the southerly side of 41st Avenue.

70th Avenue, north side, from Cornish Street to S.W. Marine Drive at or near Ash Street


A building line on the north side of 70th Avenue and on a portion of the north side of S.W. Marine Drive, which building line is more particularly described as follows:

Commencing at a point on the easterly limit of Cornish Street, distant 17 feet northerly, measured from and at right angles to the original northerly limit of 70th Avenue; thence easterly in a straight line, parallel to the said northerly limit of 70th Avenue, to a point in the westerly limit of the lane lying parallel to and next easterly from Cornish Street; thence easterly in a straight line to a point on the westerly limit of Granville Street at its intersection with the northerly boundary of Lot 6 of Lots 1 and 2, of the Subdivision of the East Part Block 6 and of South half Block 7, District Lot 325; commencing again at the point of intersection of the northerly limit of 70th Avenue with the easterly limit of Granville Street; thence easterly along the said northerly limit of 70th Avenue to the point of intersection of the same with the eastern limit of the lane parallel to and next easterly from Granville Street; thence easterly in a straight line to a point in the easterly limit of the lane parallel to and next westerly from Cartier Street, which point is distant 17 feet northerly measured from and at right angles to the northerly limit of 70th Avenue; thence easterly in a straight line to a point on the westerly limit of Oak Street, distant 17 feet northerly measured from and at right angles to the northerly limit of 70th Avenue; thence easterly in a straight line to a point in the westerly limit of Heather Street, distant 17 feet northerly, measured from and at right angles to the northerly limit of 70th Avenue; commencing again at the point of intersection of the northerly limit of 70th Avenue with the easterly limit of Heather Street, thence easterly along the said northerly limit of 70th Avenue to the point of intersection with the easterly boundary of Lot 16, Block 22, Subdivision D, District Lots 319, 324, and Part of District Lot 323; thence easterly in a straight line to a point in the westerly boundary of Lot 18 in the said Block 22, which point is distant 4 feet northerly, measured along the said boundary, from the northerly limit of 70th Avenue; thence easterly in a straight line to a point on the easterly boundary of the said Lot 18, distant 10 feet northerly, measured along the said boundary from the northerly limit of 70th Avenue; thence northeasterly in a straight line to a point on the westerly limit of Ash Street, distant 20 feet northerly, measured along the said westerly limit from its intersection with the northerly limit of S.W. Marine Drive.

70th Avenue, south side, from S.W. Marine Drive at Cornish Street to S.W. Marine Drive at or near Ash Street

A building line on the south side of 70th Avenue, which building line is more particularly described as follows:

Commencing at a point on the easterly limit of that portion of S.W. Marine Drive which runs southerly from 70th Avenue at Cornish Street, which point is distant 17 feet southerly, measured from and at right angles to the southerly limit of 70th Avenue; thence easterly and parallel to the said southerly limit of 70th Avenue, to a point on the westerly limit of the lane parallel to and next easterly from the aforesaid portion of S.W. Marine Drive; thence easterly in a straight line to a point on the easterly limit



of Granville Street, distant 39 feet southerly, measured along the said easterly limit from the southerly limit of 70th Avenue; thence easterly in a straight line to a point on the easterly limit of French Street, distant 17 feet measured southerly from and at right angles to the southerly limit of 70th Avenue; thence easterly and parallel to the said southerly limit of 70th Avenue to the westerly limit of Cartier Street; commencing again at a point on the easterly limit of Cartier Street distant 100 feet southerly measured from and at right angles to the building line hereinbefore described for the corresponding portion of the northerly side of 70th Avenue; thence easterly and parallel to the said building line for the northerly side of 70th Avenue, to the westerly limit of Heather Street; thence easterly in a straight line to the northwest corner of Lot 14, Block 3, District Lot 311.

Building lines for lane purposes between 8th Avenue and Broadway, from 150 feet east of the easterly limit of Birch Street to a point west of Ash Street

The building lines are the lines drawn 10 feet perpendicularly distant on both sides of the following described centre lines which said centre lines are midway between the south property line of 8th Avenue and the north property line of Broadway:

Commencing at a point 150 feet east of the easterly limit of Birch Street; thence easterly to the westerly limit of Alder Street; commencing again at a point 150 feet east of the easterly limit of Oak Street; thence easterly to the westerly limit of Laurel Street; commencing again at the easterly limit of Laurel Street; thence easterly to a point 150 feet west of the westerly limit of Willow Street; thence easterly from the easterly limit of Willow Street to the production northerly of the easterly limit of Lot 13, Block 338, District Lot 526; commencing again at the westerly limit of Heather Street; thence easterly to the production northerly of the easterly limit of Lot 15, Block 339, District Lot 526.

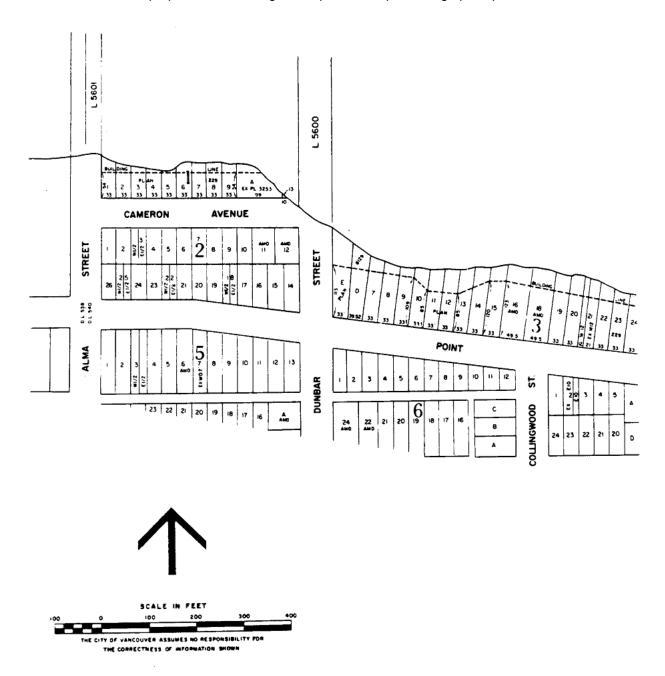
Part III

The following lands are subject to a building line for the maintenance of open space which is described in words or phrases, or by maps or plans and the words endorsed thereon:

(1) the northerly portions of the lands described in the plan annexed to this schedule and marked "Plan A".

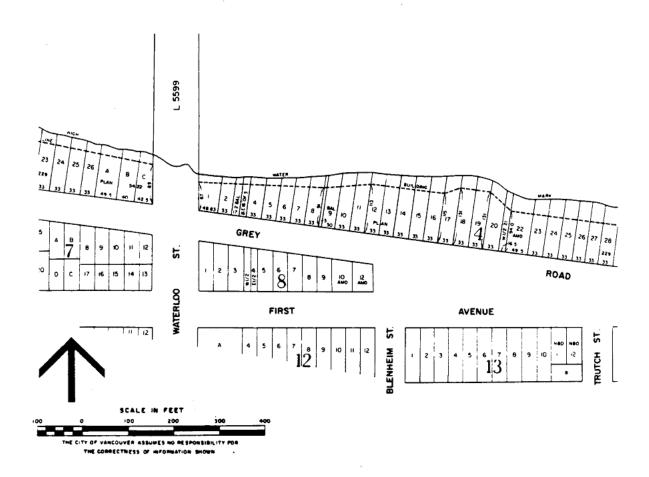
Plan "A"

Plan establishing a building line on certain parcels of land on the north side of Point Grey Road between Alma Street and Balsam Street for the purpose of controlling development and preserving open space to the north of such line.

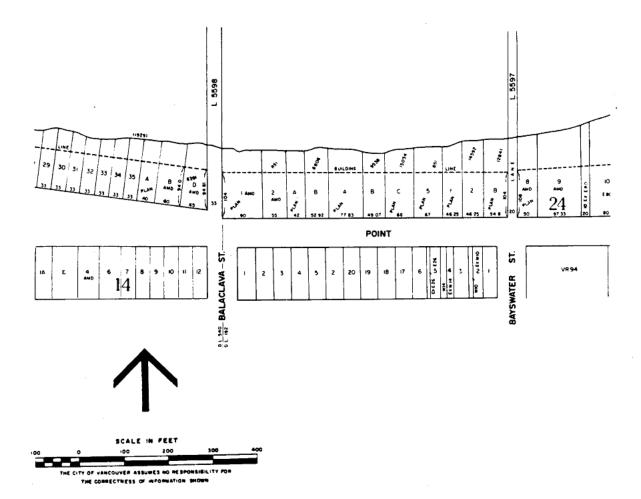


Plan "A" (cont'd.)

Plan establishing a building line on certain parcels of land on the north side of Point Grey Road between Alma Street and Balsam Street for the purpose of controlling development and preserving open space to the north of such line.

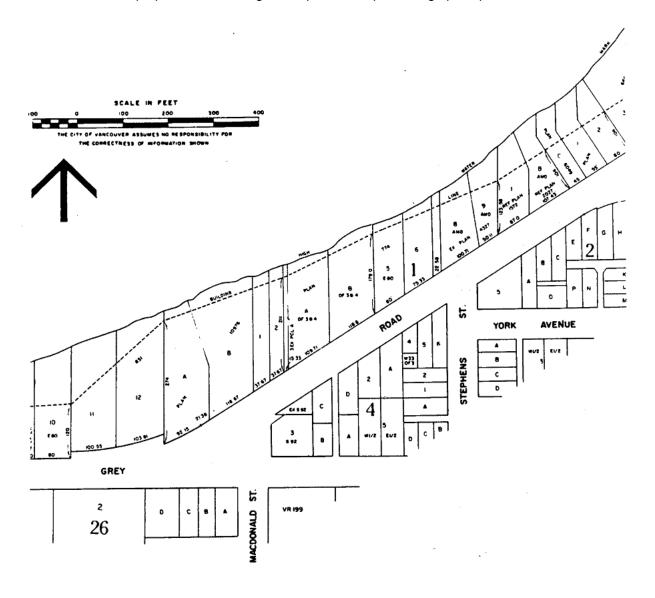


Plan "A" (cont'd.)

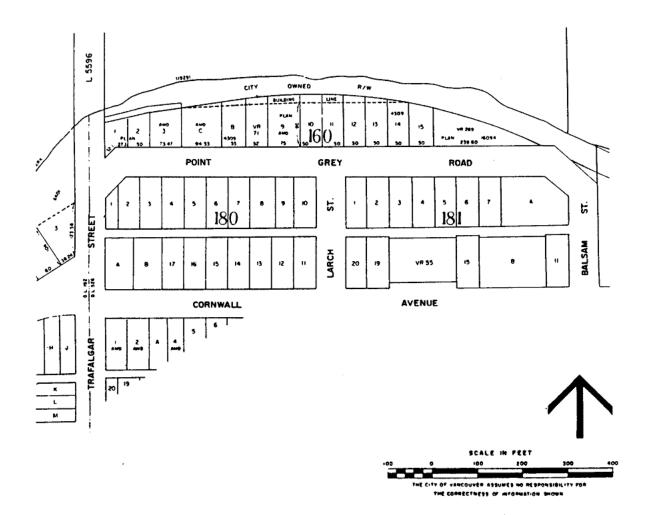


Plan "A" (cont'd.)

Plan establishing a building line on certain parcels of land on the north side of Point Grey Road between Alma Street and Balsam Street for the purpose of controlling development and preserving open space to the north of such line.



Plan "A" (cont'd.)



Schedule F

Affordable Housing and Amenity Share Cost Schedule

This is Schedule "F" to By-law No. 3575, being the "Zoning and Development By-law".

| Zoning District | Affordable Housing or Amenity Share Cost |
|--|--|
| R1-1 (site area from 306 m² up to but not including 464 m² and site frontage from 10.0 m up to but not including 13.4 m) | Sub-area A - \$32.29 per m ² Sub-area B - \$32.29 per m ² Sub-area C - \$32.29 per m ² |
| R1-1 (site area from 464 m² up to but not including 557 m² and site frontage from 13.4 m up to but not including 15.1 m) | Sub-area A - \$699.65 per m² Sub-area B - \$538.20 per m² Sub-area C - \$322.92 per m² |
| R1-1 (site area from 557 m² up to but not including 623 m² and site frontage from 15.1 m up to but not including 17.1 m) | Sub-area A - \$699.65 per m ² Sub-area B - \$538.20 per m ² Sub-area C - \$322.92 per m ² |
| R1-1 (site area of 623 m² or greater and site frontage of 17.1 m or greater) | Sub-area A - \$1,506.95 per m ² Sub-area B - \$1,076.39 per m ² Sub-area C - \$753.47 per m ² |
| RM-8 and RM-8N (Marpole) | \$235.08 per m ² |
| RM-8A and RM-8AN (Cambie Corridor) | 914.93 per m² |
| RM-8A and RM-8AN (Grandview-Woodland) | \$39.48 per m ² |
| RM-9 and RM-9N (Marpole) | \$782.30 per m ² |
| RM-9A and RM-9AN (Norquay) | \$229.15 per m ² |
| RM-9BN (Joyce-Collingwood) | \$41.37 per m ² |
| RM-10 and RM-10N (Joyce-Collingwood) | \$176.28 per m ² |
| RM-11 and RM-11N (Grandview-Woodland) | \$39.48 per m² |

| Zoning District | Affordable Housing or Amenity Share Cost |
|-------------------------------|---|
| RM-12N (Grandview-Woodland | \$39.48 per m² |
| I-1 | \$123.65 per m ² |
| (Mount Pleasant) I-1A | (to a max FSR of 4.5 above 3.0 FSR) \$123.65 per m ² |
| (Mount Pleasant) | (to a max FSR of 5.0 above 3.0 FSR) |
| I-1B | Level 1 - \$123.65 per m ² (to a max FSR of 5.0 above 3.0 FSR) |
| (Mount Pleasant) | Level 2 - \$557.30 per m ² (to a max FSR of 6.0 above 5.0 FSR) |
| I-3 (False Creek Flats) | \$123.65 per m ² |
| IC-2 | \$123.65 per m ² |
| (Burrard Slopes) | (to a max FSR of 4.5 above 3.0 FSR) |
| FC-2 (False Creek Flats) | \$1,506.95 per m ² |

Amenities

For the purposes of this schedule, "amenity" means 1 or more of the following, if they are made generally accessible to the public:

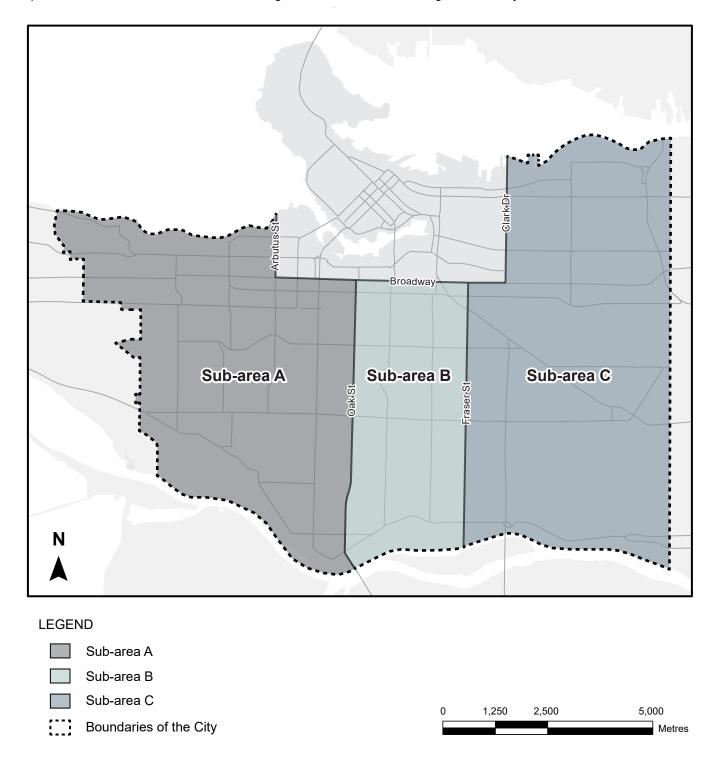
- (a) child day care facility;
- (b) community centre or neighbourhood house;
- (c) cultural facility;
- (d) library;
- (e) park or playground;
- (f) public authority use;
- (g) rink;
- (h) social service centre;
- (i) swimming pool;
- (j) transportation and public realm infrastructure.

R1-1 Share Costs and Sub-areas

For the purposes of this schedule, if an R1-1 site does not meet both the site area and the site frontage conditions set out in the table above, then the amount applied to the site will be the cost that applies to the site area or site frontage condition met by the site that results in the lower Affordable Housing or Amenity Share cost.

For the purposes of this schedule, sub-areas A, B and C of the R1-1 Zoning District are identified in Map 1: Sub-areas A, B and C for R1-1 Zoning District Affordable Housing and Amenity Share Costs:

Map 1: Sub-areas A, B and C for R1-1 Zoning District Affordable Housing and Amenity Share Costs



Explanatory Note Regarding Annual Rate Adjustments

In May 2016, Council adopted the DCL annual inflationary rate adjustment system for making annual adjustments to Amenity Share Contributions (Density Bonus Contributions). The annual inflation index is based on a blend of annual property value inflation (BC assessment net property values for the City of Vancouver) and annual construction cost inflation (Statistics Canada non-residential construction price index for Vancouver) and calculated using public, third-party data. The formula used to calculate the inflationary rate adjustment is as follows:

ANNUAL INFLATION ADJUSTMENT OF AMENITY SHARE COST AND AFFORDABLE HOUSING SHARE COST = (ANNUAL CONSTRUCTION INFLATION x 0.83) + (ANNUAL PROPERTY VALUE INFLATION x 0.17)

Rates are adjusted in accordance with this formula annually. The rate adjustment will be presented in a Report to Council every July, with new rates effective and enforceable on September 30 of every year.

To view the Council adopted inflation index, refer to the City website at: https://vancouver.ca/home-property-development/annual-inflation-index.aspx

Schedule G

Heritage Amenity Share Cost Schedule

This is Schedule "G" to By-law No. 3575, being the "Zoning and Development By-law".

| Zoning District | Amenity Share Cost |
|-------------------------------------|--------------------|
| RM-5, RM-5A, RM-5B, RM-5C and RM-5D | \$925 per m² |
| C-3A | \$925 per m² |
| C-5, C-5A and C-6 | \$925 per m² |

Schedule H

Stipulated Rents at initial occupancy for secured market rental housing

This is Schedule "H" to By-law No. 3575, being the "Zoning and Development By-law."

| | Targeted Rents in Below Market Units (35% of all units) | Income Level Served in Below Market Units |
|--------|---|--|
| Studio | \$950 | \$33,000 – \$46,000 |
| 1-Bed | \$1200 | \$41,000 – \$58,000 |
| 2-Bed | \$1600 | \$55,000 – \$77,000 |
| 3-Bed | \$2000 | \$69,000 - \$96,000 |

Note: Income levels served assume 25% to 35% of income is spent on rent.