RT-2

District Schedule

1 INTENT AND OVERVIEW

1.1 Intent

The intent of this schedule is primarily to permit duplexes and to conditionally permit low density multiple dwelling development.

Without limitation, applicable Council policies and guidelines for consideration include the RT-2 Multiple Dwelling Guidelines and Multiple Conversion Dwelling Guidelines (RT-1 and RT-2 Districts).

1.2 Overview

The table below provides an overview of the outright and conditional approval uses in the RT-2 district, categorized by the minimum site area required, where applicable. Applicable density, form and placement regulations in section 3 of this schedule are cross-referenced in the third column.

Minimum Site Area	Use	Density, Form and Placement Regulations
668 m²	Multiple Dwelling	3.1
445 m²	Duplex	3.2
	Seniors Supportive or Assisted Housing	3.1
	Other uses in section 2.1 of this schedule	3.2

2 USE REGULATIONS

2.1 Outright and Conditional Approval Uses

All outright and conditional approval uses are subject to all other provisions of this by-law, including **Section 2**, **Section 10** and **Section 11**, and compliance with the regulations of this schedule including section **2.2**.

The uses identified in the table below as outright approval uses are permitted in this district and will be issued a permit.

The uses identified in the table below as conditional approval uses may be approved in this district by the Director of Planning, with or without conditions, if the Director of Planning considers:

- (a) the intent of this schedule and all applicable Council policies and guidelines; and
- (b) the submission of any advisory group, property owner or tenant.

Uses are listed under their general land use category. Applicable use-specific regulations in section 2.2 of this schedule are cross-referenced in the third column. Cross-references to applicable use-specific regulations are provided for information purposes only and do not form part of this by-law.

Use	Approval	Use-Specific Regulations
Agricultural Uses		
Urban Farm - Class A	Conditional	
Cultural and Recreational Uses		
Club	Conditional	2.2.1
Community Centre or Neighbourhood House	Conditional	
Library, in combination with Community Centre	Conditional	
Park or Playground	Conditional	
Dwelling Uses		
Duplex	Outright	
Mixed-Use Residential Building	Conditional	2.2.2
Multiple Conversion Dwelling, containing 2 dwelling units	Outright	2.2.3
Multiple Conversion Dwelling, not permitted as an outright approval use and resulting from the conversion of a building existing on the site as of June 18, 1956	Conditional	2.2.4
Multiple Dwelling	Conditional	
Seniors Supportive or Assisted Housing	Conditional	
Single Detached House	Outright	
Single Detached House with Secondary Suite	Conditional	
Institutional Uses		
Ambulance Station	Conditional	
Child Day Care Facility	Conditional	
Church	Conditional	
Community Care Facility - Class A	Outright	2.2.5
Community Care Facility - Class B	Conditional	
Group Residence	Conditional	
Hospital	Conditional	
Public Authority Use, essential in this district	Conditional	

Use	Approval	Use-Specific Regulations
School - Elementary or Secondary	Conditional	
Office Uses		
Temporary Sales Office	Conditional	
Parking Uses		
Parking Area, ancillary to a principal use on an adjacent site	Conditional	
Retail Uses		
Farmers' Market	Conditional	2.2.6
Neighbourhood Grocery Store	Conditional	
Public Bike Share	Conditional	
Service Uses		
Bed and Breakfast Accommodation	Conditional	
Short Term Rental Accommodation	Conditional	
Utility and Communication Uses		
Public Utility	Conditional	
uncategorized		
Accessory Buildings, customarily ancillary to any use listed in this section 2.1	Outright	2.2.7
Accessory Buildings, customarily ancillary to any use listed in this section 2.1 and not permitted as an outright approval use	Conditional	
Accessory Uses, customarily ancillary to any outright approval use listed in this section 2.1	Outright	
Accessory Uses, customarily ancillary to any conditional approval use listed in this section 2.1	Conditional	
Deposition or extraction of material, which alters the configuration of the land	Conditional	

2.2 Use-Specific Regulations

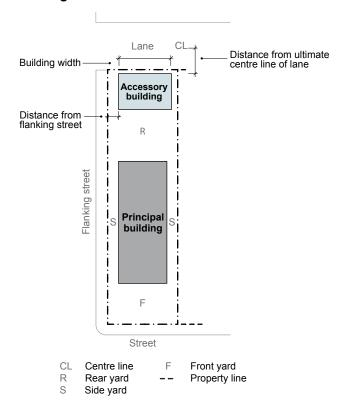
- 2.2.1 Club may be permitted if no commercial activities are carried on and the use does not adversely impact adjacent dwelling uses.
- 2.2.2 The only non-dwelling use permitted in a mixed-use residential building is neighbourhood grocery store.
- 2.2.3 Multiple conversion dwelling containing 2 dwelling units is permitted as an outright approval use if:
 - (a) there are no additions to the building;
 - (b) no housekeeping or sleeping units are created; and

- (c) no development permit is issued until the requisite permits required by other by-laws that relate to design, construction and safety of buildings are issuable.
- 2.2.4 Multiple conversion dwelling that is not permitted as an outright approval use, resulting from the conversion of a building existing on the site as of June 18, 1956, may be permitted as a conditional approval use if:
 - (a) the Director of Planning considers the quality and liveability of the resulting units, the suitability of the building for conversion in terms of age and size, and the impact of the conversion on adjacent properties and the character of the area; and
 - (b) where the multiple conversion dwelling contains more than 2 dwelling units, there are no additions to the building.
- 2.2.5 Community care facility class A is subject to the regulations, variations and relaxations that apply to single detached house.
- 2.2.6 Farmers' market may be permitted if the Director of Planning considers the appropriateness of the use with respect to compatibility with nearby sites, parking, traffic, noise, hours of operation, size of facility and pedestrian amenity.
- 2.2.7 Accessory buildings customarily ancillary to any use listed in section 2.1 of this schedule, are permitted as an outright approval use if:
 - (a) no accessory building exceeds 3.7 m in height, measured to:
 - (i) the highest point of a flat roof,
 - (ii) the deck line of a mansard roof, or
 - (iii) the mean height between the eaves and the ridge of a gable, hip or gambrel roof,

provided that no portion of an accessory building exceeds 4.6 m in building height;

- (b) all accessory buildings are located:
 - (i) in the rear yard,
 - (ii) at least 3.1 m from the ultimate centre line of any rear or flanking lane, and
 - (iii) at least 1.5 m from a flanking street;

Diagram: Building placement for accessory building



- (c) the total floor area of all accessory buildings, measured to the extreme outer limits of the building, does not exceed 35% of the required minimum rear yard, or 48 m², whichever is the greater; and
- (d) the combined building width for all accessory buildings does not exceed 80% of the width of the site at the rear property line.

3 DENSITY, FORM AND PLACEMENT REGULATIONS

This section contains density, form and placement regulations organized by use.

3.1 Multiple Dwelling and Seniors Supportive or Assisted Housing

Multiple dwelling and seniors supportive or assisted housing are subject to the following regulations.

3.1.1 Density and Floor Area

3.1.1.1 The maximum floor space ratio is 0.75.

3.1.2 Building Form and Placement

	Regulations	RT-2
3.1.2.1	Minimum site area for multiple dwelling	668 m²
3.1.2.2	Maximum building height	9.2 m
3.1.2.3	Minimum front yard depth	7.3 m
3.1.2.4	Minimum side yard width where the site width:	
	(a) does not exceed 15.0 m	10% of the site width
	(b) exceeds 15.0 m	1.5 m
3.1.2.5	Minimum rear yard depth	10.7 m
3.1.2.6	Maximum site coverage for all buildings	40% of the site area

Building Height

3.1.2.7 Despite the maximum building height in section **3.1.2.2** above, a building must not have more than 2 storeys plus a cellar or 1 storey plus a basement.

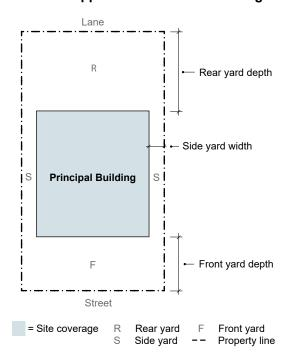
Rear Yard

3.1.2.8 Despite the minimum rear yard depth in section **3.1.2.5** above, where the rear of a site abuts a lane, the required minimum rear yard depth will be decreased by the distance between the rear property line and the ultimate centre line of the lane.

Site Coverage

- 3.1.2.9 Despite the maximum site coverage in section 3.1.2.6 above, where no principal building exceeds 6.1 m or 1 storey plus a cellar in building height, the maximum site coverage is 55% of the site area.
- 3.1.2.10 Maximum site coverage includes coverage of the site by all buildings, surface parking, manoeuvring aisles, driveways, loading areas and other vehicular facilities.

Diagram: Building placement for multiple dwelling and senior supportive or assisted housing



3.2 Other Uses

Duplex and all other uses not regulated by section 3.1 of this schedule are subject to the following regulations.

3.2.1 Density and Floor Area

3.2.1.1 The maximum floor space ratio is 0.60.

3.2.2 Building Form and Placement

	Regulations	RT-2
3.2.2.1	Minimum site area for duplex	445 m²
3.2.2.2	Maximum building height	9.2 m
3.2.2.3	Minimum front yard depth	7.3 m
3.2.2.4	Minimum side yard width where the site width:	
	(a) does not exceed 15.0 m	10% of the site width
	(b) exceeds 15.0 m	1.5 m
3.2.2.5	Minimum rear yard depth	10.7 m
3.2.2.6	Maximum site coverage for all buildings	45% of the site area

Site Area

3.2.2.7 The Director of Planning may decrease the minimum site area if the lot was on record in the Land Title Office prior to September 7, 1965, and has a site area of not less than 353 m².

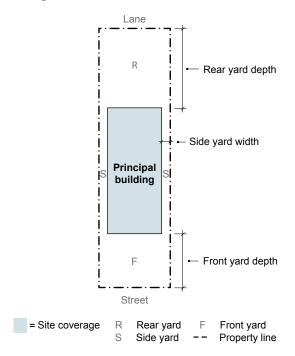
Building Height

3.2.2.8 Despite the maximum building height in section **3.2.2.2** above, a building must not have more than 2 storeys plus a cellar or 1 storey plus a basement.

Rear Yard

3.2.2.9 Despite the minimum rear yard depth in section 3.2.2.5 above, where the rear of a site abuts a lane, the minimum required rear yard depth will be decreased by the distance between the rear property line and the ultimate centre line of the lane.

Diagram: Building placement for principal building



4 GENERAL REGULATIONS

All uses in this district are subject to the following regulations.

4.1 Computation of Floor Area

- 4.1.1 Computation of floor area must include:
 - (a) all floors, including earthen floor, measured to the extreme outer limits of the building including accessory buildings; and
 - (b) stairways, fire escapes, elevator shafts, and other features that the Director of Planning considers similar to the foregoing, measured by their gross cross-sectional areas and included in the measurements for each floor at which they are located.
- 4.1.2 Computation of floor area must exclude:
 - (a) balconies and decks, and any other appurtenances that the Director of Planning considers similar to the foregoing, provided that the total area of these exclusions does not exceed 8% of the permitted floor area:
 - (b) patios and roof decks, if the Director of Planning considers the impact on privacy and overlook;
 - (c) where floors are used for off-street parking and loading, the taking on or discharging of passengers, bicycle storage in multiple conversion dwellings containing 3 or more dwelling units or in multiple dwellings, or uses that the Director of Planning considers similar to the foregoing, those floors or portions thereof, which are located:
 - (i) at or below base surface, provided that the maximum exclusion for a parking space does not exceed 7.3 m in length, or
 - above base surface and where developed as off-street parking are contained in an accessory building located in the rear yard, provided that the maximum exclusion for a parking space does not exceed 7.3 m in length;
 - (d) child day care facilities to a maximum floor area of 10% of the permitted floor area, if the Director of Planning is satisfied that there is a need for a child day care facility in the immediate neighbourhood;
 - (e) areas of undeveloped floors that are located:
 - (i) above the highest storey or partial storey, and to which there is no permanent means of access other than a hatch, or
 - (ii) adjacent to a storey or partial storey with a ceiling height of less than 1.2 m;
 - (f) floors located at or below finished grade with a ceiling height of less than 1.2 m;
 - (g) entries, porches and verandahs, and covered porches above the first storey, if:
 - (i) the side facing the street or rear property line is open or protected by guards that do not exceed the required minimum height, and

- (ii) the total area of these exclusions, when combined with the balcony and deck exclusions under section **4.1.2(a)** above, does not exceed 13% of the permitted floor area; and
- (h) unconditioned floor areas with a ceiling height or height to the underside of joists of less than 2.0 m, located below the floors of entries, porches and verandahs complying with section 4.1.2(g) above, to which there is no access from the interior of the building.

4.2 Yards: Measurement

4.2.1 Where a building line has been established pursuant to section **8.1.2** of this by-law, such building line will be deemed to be the southerly boundary of any required rear yard on lands described in "Plan A" of Part III of **Schedule E** of this by-law, despite any dimension contained herein.

4.3 Site Coverage

4.3.1 The maximum site coverage for any portion of the site used as parking area is 30% except where the principal use of the site is a parking area.

4.4 Horizontal Angle of Daylight

- 4.4.1 Each habitable room must have at least 1 window on an exterior wall of a building.
- 4.4.2 For the purposes of section 4.4.1 above, habitable room means any room except a bathroom or kitchen.
- 4.4.3 Each exterior window must be located so that a plane or planes extending from the window and formed by an angle of 50 degrees, or 2 angles with a sum of 70 degrees, will encounter no obstruction over a distance of 24.0 m.
- 4.4.4 The plane or planes referred to in section **4.4.3** above must be measured horizontally from the centre of the bottom of each window.
- 4.4.5 An obstruction referred to in section **4.4.3** above means:
 - (a) any part of the same building excluding permitted projections; or
 - (b) the largest building permitted on any adjoining site.
- 4.4.6 The Director of Planning may vary the horizontal angle of daylight requirement if:
 - (a) the Director of Planning considers all applicable Council policies and guidelines; and
 - (b) the minimum distance of unobstructed view is not less than 3.7 m.